

Republic of Lebanon - Council for Development and Reconstruction

Road and Employment Project (REP)

Environmental and Social Management Plan (ESMP)

LOT 2: Caza of Chouf

October 2020 Final





Table of Contents

Table of Contents	1
List of Tables	
List of Figures	5
Abbreviations and Acronyms	6
EXECUTIVE SUMMARY	
ملخص تنفيذي	
Introduction	
1.1 Project Background	
1.2 Project Rationale	
1.1. Report Objectives	
1.2. Methodology	
1.2.1. Collection of Environmental and Social Baseline information	
1.2.2. Methodology for Stakeholders Engagement	
2. Existing Policies, Legal and Administrative Framework	
2.1. Applicable Legal and Regulatory Framework	
2.2. Institutional Framework	
2.3. Environmental Standards	
2.4. World Bank Policies and Guidelines	
2.4.1. Safeguard Policies	
2.4.2. Access to Information2.4.3. Consultations and Disclosure Policy	
2.4.9. Useful Guidelines and Manuals	
2.5. Gap Analysis	
2.6. International treaties and conventions	
3. Description of the Proposed Project	
3.1. Roads Location and Classification	46
3.1.1. Chouf R4 (El-Moghairiyeh – Mazboud – Chehime – El-Berjaine)	
3.1.2. Chouf R5a (Batloune – Kfar Nabrakh – Ain Ouzain – El-Jdeide)	
3.1.3. Chouf R6a (Ain Zhalta – Brih and Mteile – El-Fouara – Kfar Nabrakh – Maasser Beit	
3.1.4. Chouf R7 (Kfar Nabrakh – Wadi El-Sit)	
3.2. Project Activities	
3.2.1. Chouf R4 3.2.2. Chouf R5a	
3.2.3. Chouf R6a	
3.2.4. Chouf R7	
3.3. Contractor's Equipment and Materials	59
3.4. Site Rehabilitation Staffing	59
3.5. Site Facilities & Infrastructure	60
4. Description of the Environment and Social Context	61

4.1. Pł	vision Environment	61
4.1. PI 4.1.1.	ysical Environment	
4.1.1.	Geology	
4.1.3.	Hydrogeology	
4.1.4.	Climate and Meteorology	
4.1.5.	Air quality and Noise	
	ological Environment and Land use/Land Cover	
4.2.1.	Field Survey	
4.2.2.	Evaluation Criteria	
4.2.3. 4.2.4.	Results Summary of Results	
	-	
	cio-Economic Condition	
4.3.1.	Summary of Relevant Caza Background	
4.3.2.	Road Sensitive Receptors	
4.3.3.	Traffic Survey	
5. Potent	al Environmental and Social Impacts	
5.1. Po	tential Positive Impacts during Rehabilitation	
5.1.1.	Potential Positive Social Impacts	
5 0 0		00
	tential Negative Impacts during Rehabilitation	
5.2.1.	Potential Negative Environmental Impacts	
5.2.3.	Potential Negative Social Impacts during Rehabilitation	
5.3. Po	tential Positive Impacts during Operation	
5.3.2.	Potential Positive Environmental Impacts	
5.3.3.	Potential Positive Social Impacts	
54 D	-	
	tential Negative Impacts during Operation	
5.4.2.	Potential Negative Environmental Impacts	100
5.5. Su	mmary of Potential Environmental Impacts	102
5.6. Su	mmary of Potential Social Impacts	105
6. Mitiga	tion of Environmental and Social Impacts	
	vironmental Mitigation Measures during Rehabilitation	
6.2.2.	8	
6.2.2. 6.2.3.	Water and Soil Quality Air Quality	
6.2.3. 6.2.4.	An Quanty	
6.2. 4 .	Biodiversity	
6.2.6.	Existing Infrastructure	
6.2.7.	Visual Amenity	
6.2.8.	Resources Consumption	
6.2.9.	Health and Safety	
6.3. EI		
	vironmental Mitigation Measures during Operation	114
6.3. E1 6.3.2. 6.3.3.	wironmental Mitigation Measures during Operation	114 114
6.3.2.	Water and Soil Quality	114 114 115
6.3.2. 6.3.3.	Wironmental Mitigation Measures during Operation Water and Soil Quality Air Quality Acoustic Environment	 114 114 115 115
6.3.2. 6.3.3. 6.3.4.	Water and Soil Quality	114 114 115 115 115
6.3.2. 6.3.3. 6.3.4. 6.3.5.	Wironmental Mitigation Measures during Operation Water and Soil Quality Air Quality Acoustic Environment Biodiversity	114 114 115 115 115 115 116
6.3.2. 6.3.3. 6.3.4. 6.3.5. 6.3.6. 6.3.7.	Avironmental Mitigation Measures during Operation Water and Soil Quality Air Quality Acoustic Environment Biodiversity Energy Consumption Public and Workers Health and Safety	114 114 115 115 115 115 116 116
6.3.2. 6.3.3. 6.3.4. 6.3.5. 6.3.6. 6.3.7.	vironmental Mitigation Measures during Operation Water and Soil Quality Air Quality Air Quality Acoustic Environment Biodiversity Energy Consumption Public and Workers Health and Safety cial Mitigation measures during rehabilitation	114 114 115 115 115 116 116 116
6.3.2. 6.3.3. 6.3.4. 6.3.5. 6.3.6. 6.3.7. 6.4. So	Avironmental Mitigation Measures during Operation Water and Soil Quality Air Quality Acoustic Environment Biodiversity Energy Consumption Public and Workers Health and Safety	114 115 115 115 115 116 116 116 116

	6.5.	Soc	cial Mitigation Measures during Operation	120
7.	En	viron	mental and Social Management and Monitoring Plan	121
•	7.1.	Ins	titutional Setup and Capacity Building	121
	7.1.		Training	122
	7.2.	Mi	tigation Plans	123
	7.2.	1.	Environmental and Social Mitigation Plans	123
	7.3.	-	nitoring Plan	
	7.3. 7.3.		Monitoring Plan Implementation	
	7.3.		Documentation and Reporting Guidelines for Health and Safety Plan during Rehabilitation	
8.			ation, Disclosure and GRM	
8	8.1.	Pul	blic Consultation	149
8	8.2.	Gri	ievance Redress Mechanism (GRM)	
	8.2. 8.2.		GRM for Surrounding Communities	
	0.2.		GRM for Workers	
9.	Сог	nclus	sion	156
Rę	feren	ices		158
An	nex.	•••••		160
An	nex 1	1: Fi	gures and Tables Related to Chapter 4	160
			sessment Methodology	
			oad Signs, Markings, Lights, and Barricades to be Used during Rehabili	
An	nex -	4: Ca	ode of Conduct	215
An	nex s	5: Ca	omplaint Register Form	217
			ublic Consultation: Notes, Presentation, Invitation Letters, and Attendance	
An	nex l	7 Arc	cheological Chance Find Procedures	230

List of Tables

Table 2-1 National Applicable Legal Framework	
Table 2-2 National Institutions in relation to REP project	
Table 2-3 The allowable contaminants concentration for wastewater when discharged into	
different bodies	
Table 2-4 Maximum allowable limits for outdoor air pollutants 36	
Table 2-5 Sound pressure limits according to MoE Decision 52/1, 1996	
Table 2-6 Noise exposure limits	7
Table 2-7 Lebanese noise guidelines for different zones (MoE 52/1, 1996) 37	
Table 2-8 Comparison of ambient air quality standards between Lebanese and WB standard	
Table 2-9 Comparison of allowable noise level standards between Lebanese and WE	
standards	
Table 2-10 Comparison of allowable wastewater discharge levels standards between Lebanese and WB standards 41	
Table 2-11 International Treaties and Conventions in relation to REP. 43	2
Table 2-12 Labors conventions	
Table 3-1 Roads to be rehabilitated within Chouf Caza (refer to Figure 3-1 for road map	
classification)	Р 4
Table 3-2 American Association of State Highway and Transportation Officials AASHTC	
2018	
Table 3-4 Existing road condition survey – Chouf R4 section 1	
Table 3-5 Existing road condition survey – Chouf R4 section 2	
Table 3-6 Existing road condition survey – Chouf R4 section 3 49	
Table 3-7 Existing road condition survey – Chouf R5a	
Table 3-8 Existing road condition survey – Chouf R6a	
Table 3-9 Existing road condition survey – Chouf R7	
Table 3-10 Contractor's Equipment to be used	
Table 3-11 Quantities of main materials to be used during the whole period of the	
rehabilitation works	
Table 3-12 Contractor's Personnel 59	
Table 4-1 Mean sea level elevations of Chouf roads 61	
Table 4-2 Geological outcrops exposed along Chouf roads 62	
Table 4-3 Legend of the hydrogeology maps shown successively in Figure M until Figure	
R (in Annex 1)	
Table 4-4 Ambient air quality in $\mu g/m^3$ for Chouf R4	7
Table 4-5 Ambient air quality in μ g/m ³ for of Chouf R5a (cells 3,4,5), R6a (cells 1,2,3,4)	
and R7 (cell 3)	
Table 4-6 Main Habitats encountered along Chouf R4	
Table 4-7 Main Habitats encountered along Chouf R5a	
Table 4-8 Main Habitats encountered along Chouf R6a	
Table 4-9 Main Habitats encountered along Chouf R777	
Table 4-10 Relevant sensitive receptors encountered along and near roads in Chouf Caza	
Table 5-1 Emission factors for construction equipment (Ahn, Pan, et.al, 2010))
Table 5-2 Sources of acoustic pollution during road operation 101	
Table 5-3 Summary of potential negative environmental impacts during rehabilitation. 102	2
Table 5-4 Summary of potential negative environmental impacts during operation 104	

Table 5-5 Summary of positive environmental impacts during operation	. 104
Table 5-6 Summary of potential positive and negative social impacts during rehabilit	ation
	. 105
Table 5-7 Summary of potential positive social impacts during operation	. 105
Table 7-1 Environmental and social Management Plan in Rehabilitation Phase	. 123
Table 7-2 Environmental and Social Management Plan in Operation Phase	. 136
Table 7-3 Key performance indicators for the monitoring plan	. 140
Table 7-4 Environmental and Social Monitoring Plan in Rehabilitation Phase	. 142
Table 7-5 Environmental and Social Monitoring Plan in Operation Phase	. 146
Table 8-1 List of Contacted Local NGOs	. 150
Table 8-2: Consulted International NGOs and their Activities	. 151

List of Figures

Figure 1-1 Lot 2– Roads Key Plan Drawing (Chouf roads)	29
Figure 3-1 Classification of road segments of Chouf roads	
Figure 3-2 Work stations with road rehabilitation activities along Chouf R4 alignments.	
Figure 3-3 Work stations with road rehabilitation activities along Chouf R5a alignment	
Figure 3-4 Work stations with road rehabilitation activities along Chouf R6a and Chouf I	
alignments	56
Figure 4-1 Air quality cells for Chouf R4 falling in cells 1, 2, and 3.	67
Figure 4-2 Ambient air quality cells of Chouf R5a, R6a, and R7 alignments	
Figure 4-30live Groves (Chouf R4 S1)	73
Figure 4-4 Degraded Woodlands (Chouf R4 S1)	73
Figure 4-5 Wild pine patch and Cutivated trees (Chouf R4 S1)	73
Figure 4-6 Maquis ecosystem (Chouf R4 S2)	73
Figure 4-7 Wooded lands (Chouf R4 S3)	73
Figure 4-8 Olive Groves (Chouf R4 S3)	73
Figure 4-9Fruit Orchard and Umbrella pine trees boarding Chouf R5a	75
Figure 4-10 Residential units bordering Chouf R5a	75
Figure 4-11 Woodlot	
Figure 4-12 Agricultural terraces and Umbrella pine trees bordering Chouf R6a	76
Figure 4-13 Fruit Orchards and poplar tress bordering Chouf R6a	76
Figure 4-14 Oak maquis and Olive groves	77
Figure 4-15 Degraded woodlands	77
Figure 4-16 Mosque	83
Figure 4-17 Residential buildings and shops	84
Figure 4-18 Residential area and shops	84
Figure 4-19 Arcadia College	
Figure 4-20 Residential areas and shops	84
Figure 4-21 Saint Elias Church	85
Figure 4-22 Residential Building	85
Figure 4-23 Residential unit	85
Figure 7-1 Institutional setup 12	
Figure 8-1 Schematic illustration of the GRM	53

Abbreviations and Acronyms

CDR	Council for Development and Reconstruction
CoC	Code of Conduct
CoM	Council of Ministers
DLIPS	Department of Labour Inspection, Prevention and Safety
EHS	Environment Health and Safety
ESMP	Environmental and Social Management Plan
EIA	Environmental Impact Assessment
EMoP	Environmental Monitoring Plan
ESMF	Environmental and Social Management Framework
EU	European Union
FHH	Female Headed Household
GBV	Gender Based Violence
GDP	Gross Domestic Product
GOL	Government of Lebanon
GRM	Grievance Redress Mechanism
IFC	International Finance Cooperation
IUCN	International Union for Conservation of Nature and Natural Resources
ILO	International Labour Organization
LULC	Land Use Land Cover Map
MoA	Ministry of Agriculture
MOE	Ministry of Environment
MoIM	Ministry of Interior and Municipalities
MoL	Ministry of Labour
MOPH	Ministry of Public Health
MOPWT	Ministry of Public Works and Transportation
MoSA	Ministry of Social Affairs
NGOs	Non-Governmental Organizations
OP	Operational Plan
OHS	Occupational Health and Safety
PAPs	Project Affected Persons
PDO	Project Development Objective
PHS	Public Health and Safety
PIU	Project Implementation Unit
PM	Particulate Matter
PRL	Palestinian Refugee in Lebanon
PRS	Palestinian Refugee displaced from Syria
REP	Roads and Employment Project
SAP	Safeguards Action Plan
SEA	Sexual Exploitation and Abuse
SH	Sexual Harassment.
UNESCO	United Nations Educational, Scientific and Cultural Organization
WB	World Bank
WBG	World Bank Group
WEF	World Economic Forum
WWTP	Waste Water Treatment Plant

EXECUTIVE SUMMARY

Introduction

Lebanon Roads and Employment Project (REP) funded by the World Bank (WB) aims to improve the roads conditions and traffic safety by rehabilitation of road networks in Lebanon, especially in rural lagging regions, and to create job opportunities for displaced Syrians and Lebanese citizens through the labor-intensive works of rehabilitation.

The project works will be executed on the main road network which is under the jurisdiction of the Ministry of Public Works and Transportation (MoPWT). In this context, the Lebanese Council for Development and Reconstruction (CDR) will implement Lebanon REP on behalf of the government/MoPWT.

Considering that the anticipated civil works will result in environmental and social impacts, an Environmental and Social Management Plan (ESMP) shall be prepared under the requirements of OP4.01 that classifies the project as Category B to limit potential implications. Accordingly, Dar Al Handasah Nazih Taleb & Partners developed in this report a specific ESMP for Chouf Caza.

The objective of the ESMP is to identify and assess the potential environmental and social impacts of REP and consult relevant stakeholders to prepare a management plan that includes mitigation measures for the expected social and environmental risks and a monitoring plan, as well as to define responsibilities in the operationalization of the ESMP.

Project Description

The project covers classified roads in 25 Cazas throughout Lebanon with an expected total length of 835 km. Four of the proposed roads fall in Chouf Caza. The land acquisition did not occur during the design of any road under study.

This ESMP is specific to four selected roads for rehabilitation in Chouf with a total length of around 37.65 km.

- <u>Chouf Road 4 (Chouf R4)</u>: consists of three sections or alignments that have a combined length of 16.80 km.
- Section 1 starts at El-Moghairiyeh, passes through Mazboud, and ends in Chehime.
- Section 2 is located within Chehime
- Section 3 starts at Chehime and ends in El-Berjaine
- <u>Chouf Road 5a (Chouf R5a)</u>: consists of a single alignment with a total length of 5.90 km. It starts at Batloune, passes through Kfar Nabrakh and Ain Ouzain, and ends in El-Jdeide.
- <u>Chouf Road 6a (Chouf R6a):</u> consists of a single alignment with a total length of 12.80 km. It starts at Ain Zhalta, passes through Brih and Mteile, El-Fouara, and Kfar Nabrakh, and ends in Maasser Beit Eddine.
- <u>Chouf Road 7 (Chouf R7)</u>: consists of a single alignment with a total length of 2.15 km. It starts at Kfar Nabrakh and ends in Wadi El-Sit.

Road upgrading activities are limited to maintenance, minor construction, as well as to traffic management and regulation. In the case of Chouf Caza, rehabilitation activities to be performed vary between Chouf R4, Chouf R5a, Chouf R6a, and Chouf R7 depending on the current state of each surveyed road. In summary, activities to be performed in Chouf Caza include pavement works (complete reconstruction when needed and milling and overlay for roads that are in better condition); improvement and installation of drainage facilities, installation of safety barriers, marking and signing, and fixing and addition of lighting poles. The rehabilitation works for Chouf roads will involve 193 workers and require a total of 18 months.

During the execution of rehabilitation activities, activities, roads will not be closed or shutdown. Works will be executed on the road right of way/passageway only and will not use or undermine any existing adjacent facilities. In addition, the rehabilitation activities will maintain a passing corridor within the alignment to grant access to nearby properties.

In case the works imply any temporary closure of the road, traffic will be secured by the project Contractor via alternative routes to reach relevant destinations. Detours and diversions were not included in the design. Therefore, before the execution of rehabilitation works, the Contractor, based on the schedule of works and if needed, will secure the access and traffic movement via other alternative routes and means in coordination with the related Municipality. Accordingly, all detours will be on existing alternative roads (public domain properties) and there is no need to use or rent some land to create the detour.

Existing Policies, Legal and Administrative Framework

This ESMP was conducted in accordance with the World Bank safeguards and the Lebanese laws and regulations. The most important legal documents are listed below:

- Labor Law/1946: The Lebanese Labor Code
- Law No. 335/2001: Pursuant to the International Labor Organization ILO Convention No 128
- Decree 8987/2012 Prohibition of employment of minors under the age of 18 in work that may harm their health, safety or morals
- Decree 3791/2016 Minimum Wage
- Law 444/2002 Framework Law for Environmental Protection
- Decree 8803/2002 and its amendments: Organization of quarries activity, rehabilitation and licensing procedures
- Law 80/2018: Integrated Solid Waste Management
- Decree 11802/2008 Occupational prevention, safety, and health in all enterprises subject to the Code of Labor
- Law 166/1933 amended by Law 37 of 2008: Antiquity Law
- Decree-Law 118/1977 on the Municipal ActLaw 37/2008 on the Cultural Policy Law
- Law 243/2012: New Traffic Law
- Legislative Decree 340/1943: Penal Code

Three World Bank safeguards policies apply to Lebanon Road and Employment Project (1) OP 4.01 Environmental Assessment and, (2) OP 4.11 Physical Cultural Resources and (3) OP 4.12 Involuntary Resettlement.

Specifically for the Chouf ESMP, the World Bank Policy on Physical Cultural Resources (PCR) OP 4.11 has been triggered. The rehabilitation works on a small segment of Chouf R4 section 3 will be executed in the proximity of the archeological site, Shheem Roman Temple. The ESMP provides measures in accordance with the Lebanese regulations and the World Bank Guidelines - OP 4.11 to avoid potential impacts on physical cultural resources. The Contractor must follow the indicated steps in the Archeological Chance Finds Procedure.

OP 4.12 was triggered by this project and a Resettlement Policy Framework was accordingly prepared and disclosed on the CDR website (https://www.cdr.gov.lb/en-US/Studies-and-reports/Roads-and-Employment.aspx).In the case of Chouf and in accordance with site specific plans, no involuntary resettlement or land acquisition will take place. In other words, there will be no displaced persons by the project activities (this includes locals and refugees).

Consultation

Consulting with the main stakeholders (namely Head of Union of Chouf Es Souayjani Municipalities, Municipal heads (Ain w Zain, Brih, Mechref, Warhanieh and Mazboud municipalities), vice municipal head, Moukhtar (مختار) and representative of other municipalities in addition to local residents represented by local NGOs such as Women's Association Jdeideh) and ensuring they agree on sensitive issues improves the chances that the project will not be subject to last-minute disputes.

This ESMP was publicly consulted where a public participation meeting was arranged for Chouf Caza. The public participation meeting was held at the Union of Chouf Es Souayjani Municipalities on Thursday July 9, 2020. The consultation was delivered during the spread of COVID-19, invitations were sent electronically and it was posted prior time of the consultation at the municipality's billboards. The number of attendees was 23 of which 9 were women, whom represent concerned municipalities and local community. On a cultural aspect woman do not usually attend such meeting but they were represented by a local NGO and Rural entrepreneurs within the union.. During the meeting, attendees were informed about the project objectives, the identified natural, economic, and social resources of importance in the area, the project's possible environmental and social risks, the planned mitigation measures and Grievance Redress Mechanism (GRM).

Municipalities and local authorities were concerned about the selection of roads within the scope of REP. According to them, there are roads that are in greater need for rehabilitation. In this context, the consultant explained that the Government prioritized roads in Chouf Caza based on municipalities' official requests beside several technical criteria. Secondly, they asked regarding their main role in this project. In this context, the consultant and the representative of CDR explained the head of municipalities have a main role to inform people about the project and at a later stage, they have a major role in assisting CDR in monitoring any potential violations by the Contractor during the rehabilitation phase. In particular, any violation observed must be reported to CDR. Further, the CDR explained that this ESMP includes a GRM to ensure the management of any project-related complaints. The following GRM link was communicated to the attendees (http://www.cdr.gov.lb/study/RoadsEmp/RoadsEmp.htm).

Female attendees (9 women) were asked separately about their concerns. Women asked what was the purpose of attending such consultation (Road rehabilitation project) and they did not feel related to such kind of projects. In this context, the Consultant explained that women have a word

and an opinion about any project and they might have a different perspective then men and their attendance was important. In addition, women were concerned about the employment issue. According to them, the REP project must prioritize Lebanese workers. As such, the Consultant explained that this ESMP will recommend the Contractor to hire local labors, with a fair distribution between Lebanese and Syrians, during all of the project's phases.

As for NGOs Consultation, this ESMP has targeted them according to their position in Lebanon. They consist of two levels as follows: (1) Local: they are specific to each Caza. Their mission is to address different concerns and issues among the local society including social, economic, gender equality, environment, poverty, women empowerment, etc. and (2) International: They are covering the whole country and their consultation will be applied to all the ESMPs of the REP. When the crisis in Syria erupted in early 2011, numerous International NGOs responded to the humanitarian crisis and worked directly with the Syrian in Lebanon by providing aid and responding to their critical situation.

Invited local NGOs include Women of Jdeided (Boqata), Women Charity Organization and Rural entrepreneurs, all of which cover Chouf area. Their mission is to address different concerns and issues among the local society including social, economic, gender equality, environment, poverty, women empowerment, etc. As for international NGOs, ACTED, ANERA, and DRC were invited, knowing that their mission is to provide relief and developmental aid to many developing countries. Out of all invited NGOs, only local NGOs attended the consultation meeting. They shared the same concerns of the rest of the public, knowing that women participants were mainly from the local NGOs.

Baseline assessment

The environmental and social assessment recorded the existing conditions within the project area including physical, biological, and socioeconomic conditions prior the project implementation and operation. Baseline data and field surveys were conducted to describe the status of the following environmental and socio-economic receptors: air quality, water quality, soil quality, geological conditions, climate and meteorology, natural habitats and biodiversity, land-use/land-cover, acoustic environment, cultural resources, and socio-economic conditions (employment opportunities, labor influx, social tensions, labor induced Sexual Exploitation and Abuse (SEA) Sexual Harassment (SH), occupational health and safety).

The geology of the studied roads was investigated for outcropping formations, subsurface stratigraphy, structure (faults, folds, seismic, etc.), hydrogeology (groundwater and sea water intrusions) and hydrology (surface water). The outcropping lithological formations in and around the study area of Chouf roads belong to the Quaternary and Cretaceous geological time period.

In terms of subsurface, Chouf R4 and R5a rehabilitation works pose high risk of contamination, given that (i) the underlying geological formations host major water aquifers and (ii) the exposed geological layers have both high permeability and transmissivity increasing the risk of spill infiltration or spread into the groundwater. Chouf R6a and R7, do not pose risk to groundwater contamination given that the subsurface formations are not rich in water. Moreover, the surrounding area for all Chouf roads witnesses a number of surface water bodies, knowing that the roads intersect with (a) Iklim El Kharoub, Awali, and Damour rivers at different locations, (b) with numerous winter channels that lead to these rivers, and (c) witness spring activity near

Chouf R6a. In this context, any accidental spillages to open ground shall be controlled to avoid adverse impacts on perennial river and ground water quality.

Air quality is also an essential component in assessing social wellbeing and health status of a community. The study relied on UNDP/MoE project "Air quality assessment in an East Mediterranean country: the case of Lebanon" and showed that the levels of CO, SO₂, O₃, NO₂, and PM10 are within the national limit values (Decision 52/1 dated 1996) confirming that the studied areas for the two roads do not include major air polluting activities.

Regarding natural habitats and biodiversity, given the nature of the project, the direct influence area concerns existing roads. Consequently, a rapid biological assessment has been carried out to draw the ecological profile of the adjacent areas to the concerned roads to assess habitats and species that are at added risk from the proposed project. The assessment showed that the studied roads in Chouf are mainly bordered by human settlements, agricultural areas and degraded lands. Only limited segments of the roads are considered of a certain criticality (i.e. segments of certain ecological significance). More specifically, particular biotopes (riparian habitats) were noted when roads and river intersect. Further some segments of the roads are surrounded by oak maquis and wild pine patches.

Finally, a socio-economic assessment was conducted in the project area to map the demographic, social, and economic baseline conditions at the level of Chouf Caza. A set of social indicators were investigated including Chouf's demographic profile (age and gender distribution), employment and livelihood, the availability of public and private education and health institutions, the global level of education (educational attainment) and standards of public health, access to public utility and community services, land use patterns, and impacts of the Syrian crisis. The assessment allowed drawing conclusions regarding the project's potential impacts on the socioeconomic conditions of the study area.

The population of Chouf is 277,000 including 76,300 households and the average household size is 3.6, whereas, the average household size in Lebanon is 3.8. In addition, 100,300 people from the population of Chouf are aged between 0–14 and above 65 years (CAS, ILO and EU, 2020). Moreover, in Mount Lebanon 105,000 of the households are headed by a woman. In 2016, 48,392 of Chouf's Lebanese population were deprived while 104,746 were above the poverty line (OCHA, 2016). This mean that 48,392 of the Lebanese in Chouf were deprived from basic resources essential to meet their fundamental survival and protection needs.

The number of Syrian refugees in Chouf is 57,341 and the average household size is 4.7. 14.2% of the households are headed by a woman and 56.8% of the Syrian refugees in Chouf are below the poverty line (UNHCR, UNICEF and WFP, 2018).

Regarding other vulnerable groups such as individuals with specific needs, 38.3%, 3.7%, 33.8%, 9.9% and 4.8% of the households have at least one person with chronic illness, serious medical condition, temporary illness, disability, needing support in daily activities respectively (UNHCR, UNICEF and WFP, 2018). In addition, 75.2% of the Syrian refugees in Chouf live in residential buildings.

Further, there are 11,752 and 1,978 Palestinian Refugee in Lebanon (PRL) and Palestinian Refugee displaced from Syria (PRS) individuals in Chouf gatherings respectively with an average

household size 4.2. As for the FHH, 362 of the PRL households and 82 of the PRS households are headed by a female. In addition, there are 674 PRL and 132 PRS disabled.

The main Palestinian gatherings near the project area in Chouf are in El-Berjaine and Mazboud villages (LPDC, CAS, PCBS, 2017). El-Berjaine is around 750 m away from Chouf R4 section 3 and Mazboud is around 550 m away from Chouf R4 section 1. Therefore, Palestinian gathering are far from the roads under study and will not be affected by the rehabilitation activities. In this context, there are no Palestinian and Syrian refugee camps in the surrounding communities of the roads to be rehabilitated (LPDC, CAS, PCBS, 2017).

Finally, the abovementioned data on vulnerable groups is generally for Chouf Caza or Mount Lebanon. However, specific data is not available to confirm whether or not these groups of people are within the communities surrounding the roads, knowing that the main focus of the assessment was to identify sensitive receptors (health care facilities, academic institutions and other entities) that might be impacted (obstruction and dust issues) during the execution of the project. Nevertheless, the mitigation measures recommended as part of this ESMP ensure that the communities surrounding the roads in Chouf Caza including vulnerable groups, if any, will not be adversely affected.

Regarding health care facilities, Chouf district contains different facilities ranging from public and private hospitals, and private clinics. For instance, Central Hospital and Othman Hospital are located 70 and 100 m away from Chouf R4 S1 respectively. Whereas, Chouf has 58 public schools and 69 private schools (CRDP, 2016). Moreover, there are several colleges and universities in Chouf district. Schools that are in close proximity to the roads to be rehabilitated area Tiny Town Nursery Lebanon that is 5 m away from Chouf R4 S1, Al Ataa High School and Arcadia College which are 3m and 7 m away from Chouf R4 S3 respectively. The region shows an illiteracy level of 1 % which is considered very low relatively to the national level (6%) (CDR/ESFD, 2011).

Furthermore, Chouf district hosts 109 industrial companies, most of them operating in the food and beverage sector that mainly include confectionary and chocolate, dairy and olive oil production. (IDAL, 2017). Moreover, the unemployment rate in Chouf is 12.4%, whereas, unemployment rate in Lebanon is 11.4% (CAS, ILO and EU, 2020).

Chouf is a destination city for tourism, mainly, due to the various historical sites present there and which include the village of Deir El Qamar, Moussa Castle, Kfarhim Grotto, the town of Beiteddine and the Mir Amine Palace, which was used as a royal residence in the 19th century. The nearest archeological site is the Shheem Roman Temple located around 60 m away from Chouf R4 Section 3 (S3).

On average, daily traffic volume is directly affected by the road classification. Higher traffic volume is usually witnessed on primary and international roads, and the volume decreases along secondary and local roads. In this context, Chouf R6a and R7 clearly witness the lowest traffic volumes (457 and 504 vehicles per day respectively) among all Chouf roads. Moreover, Chouf R5a, being a secondary road, witnesses a relatively moderate traffic volume (3,083 veh/day). As for Chouf R4, its primary segment allows it to have the highest maximum ADT volume of 5,888 veh/day; however, its secondary and local segments result in the minimum of 1,366 veh/day. Therefore, on average, 87% of the time the roads host passenger cars; motorcycles and 4-tire

trucks together account for 9.75%, with the remaining 3.25% being split between buses, two-axle, three-axle, and four-axle trucks.

Finally, in terms of land use patterns, some segments of Chouf R4, R5a and R6a are surrounded by residential agglomerations and commercial areas. In this context, Chouf R4 section1, R4 section 3 and R6a are surrounded by other nearby sensitive receptors such as schools and places of worship. Further, Chouf R7 and some segments of Chouf R4, R5a and R6a are bordered by wooded lands, agricultural areas and grasslands.

Impacts Evaluation

The purpose of this section is to identify and quantify all potential impacts, both adverse and beneficial, of the project on the existing environment during both rehabilitation and operational phases. The assessment studied the impacts of the proposed project on air quality, water quality, soil quality, acoustic environment, visual intrusion, land-use/land- cover and socio-economic impacts.

Regarding the operation phase, the assessment entails the "**Defects Liability Period**' during which the Contractor is responsible for maintenance activities.

Given that the project aims to upgrade existing roads, the environmental impacts are expected to include dust raised during rehabilitation, increase in noise pollution derived from construction machinery, degradation of water quality, disruption to traffic movement, potential damages to existing utilities, and disturbance of local biodiversity. During the rehabilitation phase, impacts on air and water quality have been evaluated as direct and irreversible. The rehabilitation phase requires the use of many heavy machinery and equipment which are usually associated with impacts on air quality. Dust and odor emissions are expected to be high during this phase. Moreover, potential impacts on water quality from rehabilitation activities are aligned with accidental spillages and contaminated storm water runoff.

Finally, in addition to the expected temporary disturbance of the natural ecosystems (noise pollution and potential soil and water contamination), direct destruction of vegetation and population might occur if waste (excavated materials) was discharged directly into the roadside ecosystems. However, given that the concerned roads generally involve paths that are already under anthropogenic influences, the potential impacts of the project on the local biodiversity are expected to be limited to disturbance of the natural ecosystems when roads are surrounded by riparian habitats (namely the segments where Chouf R4 intersects with Iklim El Kharoub river and Chouf R6a and R7 intersect with Damour River), potential illegal dumping if the contractor did not abide by the fixed waste management plan, and discharge of wastes into streams and rivers (Iklim El Kharoub, Damour and Awali Rivers) that can lead to the direct destruction of local biodiversity and natural habitats (including reproduction sites for amphibians), and finally, dust accumulation on nearby vegetation and agricultural lands.

Potential social risks related to this project include (1) potential labor influx (in case the Contractor doesn't recruit labor from the surrounding community) and potential risk of laborinduced SH towards female workers and SEA towards women in the surrounding community; (2) Potential risk of child labor; (3) Poor labor conditions; (4) Dissatisfaction with job allocation and social tensions; (5) Risk of under-participation or underemployment of women; (6) Nuisance and traffic disturbance; and (7) Temporary obstruction of access routes to sensitive receptors, specifically, residential units, schools and places of worship along Chouf R4, R5a and R6a. Further, excavation, movement, or disturbance of soils during the rehabilitation works has the potential to impact archaeological materials, if present within the project area (possibly near Shheem Roman Temple, an archeological site that is 60 m away from Chouf R4 S3.

Whereas, the potential positive impacts of the project are to create direct and indirect short-term jobs for Lebanese and Syrians living in the surrounding community and enhance the economic development and livelihood opportunities. In addition, the project will positively impact the commercial areas surrounding the roads in Chouf Caza (mainly Chouf R4 section 2 and 3, and Chouf 5a) by the rehabilitation activities as workers may potentially buy goods from local shops. Knowing that the rehabilitation activities will not require land take, the community surrounding the roads will not experience economic displacement, for instance, loss of assets or loss of income sources or means of likelihood.

Once roads are rehabilitated, the project is expected to improve drainage systems (less runoff water), road safety conditions, reduce traffic accidents and traffic congestion, and ultimately enhance livelihood opportunities. On the other hand, the main expected environmental impacts on water and soil could result from maintenance activities during the "**Defects Liability Period**' during which the Contractor is responsible for maintenance activities, if not managed properly.

Development of the ESMP

An ESMP is essential to ensure that the identified impacts are maintained within the allowable levels, unanticipated impacts are mitigated at an early stage, and the expected project benefits are realized. Thus, to mitigate the identified impacts/risks, the prepared ESMP for roads in Chouf Caza was prepared before initiating any civil works. The aim of this ESMP is to assist in the systematic and prompt recognition of problems, encouraging effective actions to correct them and ultimately achieve the goal of good environmental and social performance. A sound understanding of environmental and social priorities and policies, properly managing the project, acknowledging the regulatory requirements and keeping updated operational information are fundamental to ensure the effective and satisfactory environmental and social performance.

A proper management plan was provided for specific concerns regarding the roads in Chouf, as shown in the conducted environmental and social assessment. The plan includes measures and equipment to control exhaust emissions, dust and odor emissions, and soil manipulation activities during the rehabilitation phase. Moreover, proper measures and guidelines on the control of accidental spills of construction material were provided to prevent soil contamination. Any accidental spillage of wastewater onto open ground can easily infiltrate the Karstic formation (Chouf R4 and R5a fall on a karstic formation exhibiting high permeability and high transmissivity) and is highly likely to pollute water present in the subsurface. Moreover, any discharge of wastewater into the winter channels will mainly lead to adverse impacts to the downstream "Awali River" (Chouf R5a, R6a, and R7 encounter a number of winter drainage channels, that lead downstream to Awali River). Finally, Chouf R6a and R7 intersect with Damour River and Chouf R4 is in close proximity to and crosses Iklim El Kharoub River.

To ensure the protection of cultural heritage, this ESMP provides procedures to be followed by the Contractor whenever new archaeological remains are encountered (i.e. standard provisions). A chance-find procedure was developed to address the possibility of archaeological deposits becoming exposed during ground altering activities within the project area and to provide

protocols to follow in the case of a chance archaeological find to ensure that discoveries are documented and protected as required. It is recommended that due to the archaeological potential of the area, all on site personnel and contractors be informed of the Archaeological Chance Find Procedure and have access to a copy while on site. This includes a close coordination between the Contractor and the Directorate General of Antiquities if needed for Chouf R5 section 3.

Regarding biodiversity, recommendations are provided to guide the project Contractor in reducing the negative impacts on natural habitats and biodiversity. Mitigation actions suggested in this ESMP included recommendations regarding rehabilitation work and solid waste management in order to avoid degrading the sites or disturbing the local fauna. Despite that the concerned roads are mainly under anthropogenic influences, Contractors must be careful during the rehabilitation work so that the direct impacts (direct destruction) on ecosystems and associated fauna would be minimal. The waste management plan must be adopted to avoid soil and water contamination that could have irreversible impacts on biodiversity. More specifically, wastes and rehabilitation debris should not be dumped into the natural habitat (e.g. streams and rivers encountered in Chouf Caza along the studied roads).

The social risks of this project can be mitigated through periodic monitoring of labor conditions, specific required clauses within contracts that will be required to protect workers, and the Code of Conduct (CoC) for Gender Based Violence (GBV) issues. This ESMP guides the Contractor (1) to preferably hire local workers, (2) not to hire individuals below the legal working age in accordance with the labor law of Lebanon (3) ensure proper compliance and implementation of the CoC. Similarly, close coordination with the affected municipalities is recommended in relation to road obstruction issues, provision of safety measures, including detours, safety signs and traffic management, specially inn populated areas where schools are locates. In addition, a robust GRM must be clearly communicated to all project-affected persons during and before project implementation.

Further, the ESMP generated key project indicators to monitor project implementation success. It is designed to guarantee effectiveness in the measurement of major project outcomes and outputs based on measurable indicators. The risk of environmental and social impacts can be monitored (e.g. monitoring of solid waste disposal and wastewater discharge, monitoring of underage labor, and monitoring of workers behaviors during the rehabilitation work.). Project monitoring will be undertaken by the implementing agency (CDR) to ensure the project is being implemented in line with the proposed objectives and is on track to achieve expected results. Project progress reports will be prepared by CDR and submitted to the WB for review.

Finally, a multi-layer GRM was established for the concerned roads in Chouf Caza. Procedures of GRM were explained during consultation session and available at the CDR's website on the following link <u>http://www.cdr.gov.lb/study/RoadsEmp/RoadsEmp.htm</u>. It will ensure that any complaint is identified and handled properly and within specific timeline.

Conclusion

Assessments showed that the proposed project has potential implications, both adverse and beneficial, on the social and environmental frameworks. In this context, the Contractor shall be committed to putting in place several measures to mitigate the negative environmental and social, safety, and health impacts associated with the development cycle of the project adhering to WB social and environmental standards and policies.

ملخص تنفيذى

مقدمة

يهدف مشروع الطرق والعمالة في لبنان الممول من البنك الدولي إلى تحسين أحوال الطرق والسلامة المرورية من خلال إعادة تأهيل شبكة الطرق في لبنان، وخاصة في المناطق الريفية النائية، كما ويهدف إلى خلق فرص عمل للمواطنين اللبنانيين والنازحين السوريين من خلال مشاركة العمالة في أعمال إعادة التأهيل.

سيتم تنفيذ أعمال المشروع ضمن شبكة الطرق الرئيسية الخاضعة لسلطة وزارة الأشغال العامة والنقل. في هذا السياق، سينفّذ مجلس الإنماء والإعمار المشروع بالنيابة عن الحكومة / وزارة الأشغال العام والنقل.

تجدر الإشارة إلى أن الأعمال المتوقعة قد تؤدي إلى آثار بيئية واجتماعية سلبية مرافقة لأعمال التنفيذ، وعليه وجب إعداد خطة إدارة بيئية واجتماعية وفقًا لمتطلبات سياسة العمليات في البنك الدولي رقم (OP4.01)، والتي تصنف المشروع على أنه الفئة B وذلك من أجل الحد من التداعيات الممكن حدوثها وتخفيف الأثار السلبية وتطوير الأثار الإيجابية. وبناءً على ذلك، طورت شركة دار الهندسة نزيه طالب وشركاه في هذا التقرير خطة إدارة بيئية واجتماعية مخصصة لتأهيل الطرقات ضما قدما

إن الهدف من خطة الإدارة البيئية والاجتماعية هو تحديد وتقييم التأثيرات البيئية والاجتماعية المحتملة للمشروع والتباحث مع الأطراف المعنيين لإعداد خطة إدارة تتضمن تدابير وسبل التخفيف من المخاطر الاجتماعية والبيئية المتوقعة، كما وتطوير خطة رصد ومراقبة، بالإضافة إلى تحديد المسؤوليات في تفعيل خطة الإدارة البيئية والاجتماعية.

وصف المشروع

يشمل المشروع الطرق المصنفة في ٢٥ قضاء في جميع أنحاء لبنان بطول إجمالي يصل إلى حوالي ٨٣٥ كم تقريباً، بحيث يوجد طريقين مقترحة في قضاء الشوف.

تم تطوير خطة الإدارة البيئية والاجتماعية مخصصة لأعمال التأهيل ضمن هذه الطريق في قضاء الشوف بطول إجمالي يصل إلى حوالي ٣٧,٦٥ كم تقربيا، مقسمة على الشكل التالي:

- طريق الشوف المسمى (R4): يتكون الطريق من قسمين ويمند بطول إجمالي يبلغ ١٦,٨٠ كم، وهو عبارة عن الأقسام التالية:
 - 🖌 القسم الأول يبدأ في االمغيرية ويمر عبر مزبود وينتهي في شحيم.
 - 🖌 القسم الثاني يوجِد في شحيم.
 - القسم الثالث يبدأ في شحيم وينتهي البرجين
- طريق الشوف المسمى (Ra5): يمتد الطريق من قسم واحد بطول إجمالي يبلغ ٥,٩ كم، بحيث يبدأ في بطلون ويمر عبر كفر نبرخ وعين وزين وينتهي في الجديدة.
- طريق الشوف المسمى (R6a): يمتد الطريق من قسم واحد بطول إجمالي يبلغ ٢,٨كم، بحيث يبدأ في عين زحلتا ويمر عبر بريح ومطيلة الفوارة وكفر نبرخ وينتهي في معاصر بيت الدين.
- طريق الشوف المسمى (R7): يمتد الطريق بطول إجمالي يبلغ ٥ ٢,٦ كم، بحيث يبدأ في كفر نبرخ وينتهي في وادي الست.

تقتصر أنشطة تطوير الطرق على الصيانة والإنشاءات الصغيرة وكذلك إدارة وتنظيم حركة المرور، وفي حالة قضاء الشوف تتنوع أنشطة إعادة التأهيل بين الشوف R4 والشوف R5a والشوف R6a والشوف R7 اعتمادًا على الوضع الحالي لكل طريق تم مسحه.

لذلك فإن الأنشطة التي يتعين القيام بها في قضاء الشوف تشمل أعمال الرصف الإسفلتي (على مثال رصف كامل الطريق عند الحاجة وإزالت الأسفلت القديم) ؛ أعمال الإنارة (إعادة تأهيل أعمدة الإضاءة وتوفير أعمدة جديدة عند الحاجة)، وتحسين وتركيب مجاري الصرف الصحي، وبناء الجدران الدعم، وتركيب حواجز الأمان، ووضع العلامات وإشارة المرور. سوف توفر أعمال إعادة التأهيل فرص عمل لحوالي ١٩٣ عاملاً وسوف تتطلب جوالي ١٨ شهراً لإنهاء الأعمال.

لن يتم إغلاق الطرق أو إعاقة السير ضمنها أثناء تنفيذ أنشطة إعادة التأهيل. وسيتم تنفيذ الأعمال على حق الطريق / الممر فقط ولن تستخدم أي مرافق مجاورة قائمة. بالإضافة إلى ذلك ، ستحافظ أنشطة إعادة التأهيل على ممر عبور لضمان سهولة الوصول إلى العقار ات القريبة.

في حال انطوت الأعمال على أي إغلاق مؤقت للطريق، فسيتم تأمين حركة المرور من قبل مقاول المشروع عبر طرق بديلة للوصول إلى الوجهات ذات الصلة. تجدر الإشارة إلا أن التصميم المعد لا تضمين تحويلات. لذلك، وقبل تنفيذ أعمال إعادة التأهيل، سوف يقوم المقاول إذا لزم الأمر وبناءً على جدول الأعمال بتأمين الوصول وتسهيل حركة المرور عبر طرق ووسائل بديلة أخرى بالتنسيق مع البلديات ذات الصلة. وعليه، ستكون جميع التحويلات إن وجدت على طرق بديلة موجودة (ممتلكات

الإطر القانونية

تم إجراء خطة الإدارة البيئية والاجتماعية هذه وفقًا لضمانات البنك الدولي والقوانين والأنظمة اللبنانية. إن أهم القانونين والأنظمة ذات الصلة هي المذكورة أدناه:

- قانون العمل / ١٩٤٦: قانون العمل اللبناني
- القانون رقم ٢٠٠١/٣٣٥: عملاً باتفاقية منظمة العمل الدولية رقم ١٢٨
- المرسوم رفم ٢٠١٢/٨٩٨٧ الذي يحظر تشغيل القاصرين الذين تقل أعمار هم عن ١٨ عامًا في عمل قد يضر بصحتهم أو سلامتهم أو أخلاقهم
 - المرسوم ٢٠١٦/٣٧٩١ الحد الأدنى للأجور
 - القانون رقم ٢٠٠٢/٤٤٤ الإطاري لحماية البيئة
- المرسوم رقم ٢٠٠٢/٨٨٠٣ وتعديًا لاته: تنظيم نشاط المحاجر وإعادة تأهيلها وإجراءات الترخيص
 - القانون · ٢٠١٨/٨٠: الإدارة المتكاملة للنفايات الصلبة
- المرسوم رقم ١٨٠٢ أ/٢٠٠٨ للوقاية والسلامة والصحة المهنية في جميع المنشآت الخاضعة لقانون العمل
 - القانون رقم ١٦٦ لسنة ١٩٣٣ المعدل بالقانون ٣٧ لسنة ٢٠٠٨: قانون الأثار
- المرسوم بقانون ١٩٧٧/١١٨ بشأن قانون البلديات قانون ٢٠٠٨/٣٧ بشأن قانون السياسة الثقافية
 - قانون ٣ ٢/٢٤ ٢٠١: قانون المرور الجديد
 - المرسوم الاشتراعى ١٩٤٣/٣٤٠: قانون العقوبات
- سوف يتم تنفيذ خطة الإدارة البيئية والأجتماعية وفقًا لسياسات البنك الدولي وبحسب القوانين والأنظمة اللبنانية ، و لا سيما القانون رقم ٢٠٠٢/٤٤٤ (قانون حماية البيئة).

إن مشروع الطرق والعمالة في لبنان يتبع سياستان وقائيتان من سياسات البنك الدولي هما سياسة التقييم البيئي رقم (OP (4.01) وسياسة إعادة التوطين القسري (غير الطوعي) رقم (OP 4.12). وحيث أن المشروع المنوي إنشائه يركز بشكل رئيسي على إعادة تأهيل الطرق موجودة سابقاً، فإنه سوف يتم العمل في إتباع سياسة العمليات المرتبطة بالتقييم البيئي رقم (OP 4.01.).

إما بالنسبة لخطة الإدارة البيئية والاجتماعية بالشوف، تم تفعيل سياسة بنك الدولي بشأن الموارد الثقافية OP 4.11 (PCR). سيتم تنفيذ أعمال إعادة تأهيل جزء صغير من طريق الشوف R4 القسم ٣ بالقرب من الموقع الأثري، معبد شحيم الروماني. إن خطة الإدارة البيئية والاجتماعية توفر تدابير تتوافق مع النظم والقوانين اللبنانية وإرشادات البنك الدولي - سياسة العمليات OP 4.11، وذلك لتجنب الأثار المحتملة على الموارد الثقافية. وعليه يجب على المقاول اتباع الخطوات الموضحة في إجراء اكتشافات الأثار ضمن أعمال التأهيل.

وفقاً لمكونات مشروع التأهيل في قضاء الشوف فإنه لن تتم إعادة التوطين القسري أو إستملاك أر اضي. وعليه، فلن يكون هناك أي نازحين و/أو مهجرين بسبب أنشطة المشروع (وهذا يشمل السكان المحليين واللا جئيين السوريين) مما لا يتطلب تطبيق سياسة إعادة التوطين القسري (غير الطوعي) رقم (OP 4.12). وقد تم تفعيل سياسة عمليات البنك الدولي OP 4.12 عبر إعداد إطار لإعادة التوطين وفقًا لذلك والإفصاح عنه على موقع مجلس الإنماء والإعمار (-https://www.cdr.gov.lb/en). (US/Studies-and-reports/Roads-and-Employment).

إجتماعات المشاركة العامة

إن الهدف الرئيسي للتشاور مع أصحاب العلاقة المعنيين هو التأكد من مدى موافقتهم على القضايا الحساسة لأجل تحسين فرص عدم تعرض للمشروع وخلق نزاعات تؤدى لتوقفة و/او إلغائه.

إن الإجتماع هدف إلى التشاور مع أصحاب المصلحة الرئيسيين (رئيس اتحاد بلديات الشوف السويجاني ، رؤساء البلديات (بلديات عين وزين ، بريح ، مشرف ، الورحانية ومزبود) ، نائب رئيس البلدية ، مختار وممثل البلديات الأخرى بالإضافة إلى (بلديات عين وزين ، بريح ، مشرف ، الورحانية ومزبود) ، نائب رئيس البلدية ، مختار وممثل البلديات الأخرى بالإضافة إلى البلديات المحلية والمي البلديات عين وزين ، بريح ، مشرف ، الورحانية ومزبود) ، نائب رئيس البلدية ، مختار وممثل البلديات الأخرى بالإضافة إلى (بلديات عين وزين ، بريح ، مشرف ، الورحانية ومزبود) ، نائب رئيس البلدية ، مختار وممثل البلديات الأخرى بالإضافة إلى البلديات المحلية والمي المحلية المعان مثلين بمنظمات غير الحكومية محلية مثل جمعية النساء في الجديدة) والتأكد من موافقتهم و علمهم بالقضايا الحساسة من أجل عدم تعرض المشروع لإعتراضات أو نزاعات.

تم عرض ومناقشة خطة الإدارة البيئية والاجتماعية بشكل علني في اجتماع للمشاركة العامة في قضاء الشوف. عقد اجتماع المشاركة العامة في قضاء الشوف. عقد اجتماع المشاركة العامة في اتحاد بلديات الشوف السويجاني يوم الخميس الموافق ٩ تموز لسنة ٢٠٢٠، وقد كان في فترة انتشار فيروس كورونا، بحيث تم إرسال الدعوات إلكترونياً ونشرها قبل موعد الإجتماع على لوحات البلدية. بلغ عدد الحضور ٢٣ شخصاً ٩ منهم من النساء يمثلن البلديات المعنية والمجتمع المحلي. وفاقً للعادات الثقافية للمنطقة، لا تحضر النساء عادة مثل شخصاً ٩ منهم من النساء يمثلن البلديات المعنية والمجتمع المحلي. وفاقً للعادات الثقافية للمنطقة، لا تحضر النساء عادة مثل هذه الاجتماع على لوحات البلدية. بلغ عدد الحضور ٢٣ شخصاً ٩ منهم من النساء يمثلن البلديات المعنية والمجتمع المحلي. وفاقً للعادات الثقافية للمنطقة، لا تحضر النساء عادة مثل هذه الاجتماعات ولكن تم تمثيلها من قبل منظمة غير حكومية محلية ورجال أعمال ريفيين داخل الاتحاد. وخلال الاجتماع ، تم هذه الاجتماعات ولكن تم تمثيلها من قبل منظمة غير حكومية محلية ورجال أعمال ريفيين داخل الاتحاد. وخلال الاجتماع ، تم المناء المعنية والمجتمع والاقتصادية ورجال أعمال ريفيين داخل الاتحاد. وخلال الاجتماع ، تم إبلاغ الحضور البلاغ الحضور بأهداف المشروع والموارد الطبيعية والاقتصادية والاجتماعية ذات الأهمية المحدة والمخاطر البيئية والاجتماعية ذات الأهمية المحدة والمخاطر البيئية والاجتماعية المحمور بأهداف المشروع ، كما وتدابير التخفيف المخططة لها وآلية معالجة المظالم (GRM).

كانت البلديات والسلطات المحلية قلقة بشأن اختيار الطرق، وقد أبوا رأيهم لناحية وجود طرق بحاجة أكثر إلى إعادة التأهيل. وفي هذا السياق أوضح الإستشاري أن الحكومة أعطت الأولوية للطرق في قضاء الشوف بناءً على طلبات البلديات الرسمية إلى جانب عدة معايير فنية. كما وتم السؤال عن دور هم الرئيسي في هذا المشروع. وعليه، أوضح الإستشاري وممثل مجلس الإنماء والإعمار أن رئيس البلديات له دور رئيسي في إطلاع الناس على المشروع وفي مرحلة لاحقة، كما في مساعدة مجلس الإنماء والإعمار أن رئيس البلديات له دور رئيسي في إطلاع الناس على المشروع وفي مرحلة لاحقة، كما في مساعدة مجلس الإنماء والإعمار في مراقبة أي انتهاكات محتملة من قبل المقاول خلال مرحلة إعادة التأهيل. على وجه الخصوص ، يجب إبلاغ مجلس الإنماء والإعمار أن خطة الإدارة البيئية والاجتماعية هذه تتضمن آلية معالجة المظالم لضمان إدارة أي شكاوى متعلقة بالمشروع. وتم إرسال رابط آلية معالجة المظالم التالية إلى الحضور (http://www.cdr.gov.lb/study/RoadsEmp/RoadsEmp.htm).

سالت الإناث الحاضرات (٩ نساء) بشكل منفصل عن مخاوفهن لناحية ما هو الغرض من حضور مثل هذه الاستشارات (مشروع تأهيل الطريق) وعيرن عن عدم شعور هن بأنهن معنيات بهذا النوع من المشاريع. في هذا السياق ، أوضح الإستشاري أن للنساء كلمة ورأي حول أي مشروع وقد يكون لديهن منظور مختلف عن الرجال ولذلك فإن حضور هن مهمًا. بالإضافة إلى ذلك ، كانت النساء قلقات بشأن مسألة العمالة بحيث يجب أن يعطي مشروع إعادة التأهيل المهني الأولوية للعمال اللبنانيين. و عليه، أوضح الإستشاري أن خطة الإدارة البيئية والاجتماعية هذه ستوصي المقاول بتوظيف عمال محليين ، مع توزيع عادل بين اللبنانيين والسوريين ، خلال جميع مراحل المشروع.

أما بالنسبة لاستشارات المنظمات غير الحكومية ، فقد استهدفتهم خطة الإدارة البيئية والاجتماعية بحسب موقعهم في لبنان. وهي تتكون من مستويين على النحو التالي: (١) محلي: خاص بكل قضاء. مهمتهم هي معالجة الاهتمامات والقضايا المختلفة بين المجتمع المحلي بما في ذلك الاجتماعية ، والاقتصادية ، والمساواة بين الجنسين ، والبيئة ، والفقر ، وتمكين المرأة ، وما إلى ذلك و (٢) دولي: إنهم يغطون البلد بأكمله وسيتم تطبيق استشار اتهم على الجميع خطط الإدارة البيئية والاجتماعية بالتقرير. عندما اندلعت الأزمة في سوريا في أوائل عام ٢٠١١ ، استجابت العديد من المنظمات غير الحكومية الدولية للأزمة الإنسانية و عملت مباشرة مع السوريين في لبنان من خلال تقديم المساعدة والاستجابة لحالتهم الحرجم.

نشمل المنظمات غير الحكومية المحلية المدعوة "نساء جديدة (بقاعطة) ، منظمة خيرية نسوية ورائدات أعمال ريفيات ، وجميعها تغطي منطقة الشوف. مهمتهم هي معالجة الاهتمامات والقضايا المختلفة بين المجتمع المحلي بما في ذلك الاجتماعية والاقتصادية والمساواة بين الجنسين والبيئة والفقر وتمكين المرأة ، وما إلى ذلك. أما بالنسبة للمنظمات غير الحكومية الدولية ، فقد تمت دعوة ANERA و ANERA و DRC ، مع العلم أن مهمتهم هي تقديم مساعدات إغاثية وتنموية للعديد من الدول النامية. من بين جميع المنظمات غير الحكومية المدعوة ، حضرت المنظمات غير الحكومية المحلية فقط، وقد شاركوا ذات مخاوف باقى الجمهور.

وصف البيئة المحيطة بالمشروع

تمت دراسة البيئة الفيزيائية والكيميائية والبيولوجية والاجتماعية والاقتصادية ضمن منطقة المشروع في الوضع الحالي وقبل تنفيذ المشروع. إذ قام فريق العمل بجمع البيانات الأساسية وإجراء المسح الميداني للعناصر البيئية التالية: جودة الهواء وجودة المياه وجودة التربة والظروف الجيولوجية ووضع المناخ والأرصاد الجوية والموائل الطبيعية والتنوع البيولوجي واستخدام الأراضي / الغطاء الأرضي ونسبة الضوضاء والموارد الثقافية والظروف الاجتماعية الاقتصادية فريق العاملة والمشاكل الاجتماعية والاستغلال و/أو الانتهاك الجنسيين الناجمين عن العمل والتحرش الجنسي والصحة والسلامة المهنية).

أظهرت الدراسة أن الوضع الجيولوجي ضمن الطرق المقترحة لناحية الطبقات الصخرية المتكشفة والطبقات الجوفية والتكوينات التكتونية (فوالق ، طيات ، الوضع الزلزالي ، إلخ) ، الهيدروجيولوجيا (المياه الجوفية ومياه البحر) والهيدرولوجيا (المياه السطحية والأنهر) تعود التكوينات الصخرية البارزة في منطقة دراسة طرق الشوف وحولها إلى الحقبة الجيولوجية الرباعية والطباشيرية (Quaternary and Cretaceous geological time period).

فيما يتعلق بالمياه الجوفية، تشكل أعمال إعادة تأهيل طريق الشوف R4 و R5a مخاطر عالية للتلوث، وذلك وفقاً إلى أن (١) التكوينات الجيولوجية الأساسية تحوي خزانات مياه جوفية رئيسية و (٢) الطبقات الجيولوجية المكشوفة ذات نفاذية عالية ونفاذية تزيد من خطر تسرب الملوثات إلى المياه الجوفية. إن طرق الشوف R6a و R7 لا يشكلان خطرًا على تلوث المياه الجوفية نزيد من خطر تسرب الملوثات إلى المياه الجوفية. إن طرق الشوف R6a و R7 لا يشكلان خطرًا على تلوث المياه الجوفية. إن طرق الشوف R6a و R5 لا يشكلان خطرًا على تلوث المياه الجوفية نظرًا لأن التكوينات الجيوليزيات الجوفية ليست غذية بالمياه الجوفية. إن طرق الشوف R6a و R7 لا يشكلان خطرًا على تلوث المياه الجوفية نظرًا لأن التكوينات الجيوليزيات الجوفية ليست غذية بالمياه. كما تشهد المنطقة المحيطة بجميع طرق الشوف عددًا من المسطحات الموفية نظرًا لأن التكوينات الحرقية ليست غذية بالمياه. كما تشهد المنطقة المحيطة بجميع طرق الشوف عددًا من المسطحات الموفية نظرًا لأن التكوينات الحرق الفرق (أ) أقليم الخروب والأوالي والدامور في مواقع مختلفة ، (ب) مع العديد من المائية ، مع العلم أن الطرق تتقاطع مع أنهار (أ) كما وبالقرب من الشوف R6a. في هذا السياق مذات الحرف يوذي إلى من المسطحات المائية ، مع العلم أن الطرق تنقاطع مع أنهار (أ) كما وبالقرب من الشوف R6a. في هذا السياق ، يجب التحكم في أي تسرب القنوات الشوف الذهم الحرب والأوالي والدامور في مواقع مختلفة ، (ب) مع العديد من عرضي على الأرض المفتوحة لتجنب الأثار السلبية على الأنهار الدائمة ونوعية المياه الجوفية.

تعد جودة الهواء أيضًا عنصرًا أساسيًا في تقييم الرفاهية الاجتماعية والحالة الصحية للمجتمع. وقد اعتمدت الدراسة على مشروع برنامج الأمم المتحدة الإنمائي / وزارة البيئة "تقييم جودة الهواء في بلد شرق البحر الأبيض المتوسط: حالة لبنان" وأظهرت أن مستويات ثاني أكسيد الكربون وثاني أكسيد الكبريت وثاني أكسيد الكبريت وأكسيد النيتروجين وأكسيد النيتروجين و 9M10 تقع ضمن قيم الحدود الوطنية (القرار ٢/٥٢ بتاريخ ١٩٩٦ م) مؤكداً أن المناطق المدروسة للطرق الأربعة لا تحتوي على أنشطة ملوثة للهواء.

فيما يتعلق بالموائل الطبيعية والتنوع البيولوجي، ونظرًا لطبيعة المشروع، فإن منطقة التأثير المباشر تتعلق بالطرق الحالية. وبالتالي ، تم إجراء تقييم بيولوجي سريع لرسم الصورة البيئية للمناطق المجاورة للطرق المعنية لتقييم الموائل والأنواع المعرضة لخطر إضافي من المشروع المقترح. أظهر التقييم أن الطرق المدروسة في الشوف يحدها بشكل أساسي المستوطنات البشرية والمناطق الزراعية والأراضي المتدهورة. لذلك تعتبر أجزاء محدودة فقط من الطرق ذات أهمية وبشكل أكثر تحديدًا وحظت بيئات حيوية معينة (الموائل الشاطئية) عندما تتقاطع الطرق والأنهار. علاوة على ذلك ، فإن بعض أجزاء الطرق محاطة بأشجار البلوط والصنوبر البري.

أخيرًا ، تم إجراء تقييم اجتماعي اقتصادي في منطقة المشروع لرسم خريطة للظروف الأساسية الديمو غرافية والاجتماعية والاقتصادية على مستوى قضاء الشوف. وتم التحقيق في مجموعة من المؤشرات الاجتماعية بما في ذلك التوظيف وسبل العيش في الشوف وتوافر مؤسسات التعليم والصحة العامة والخاصة والوصول إلى المرافق العامة والخدمات المجتمعية وأنماط استخدام الأراضي وتأثيرات الأزمة السورية.

يبلغ عدد سكان الشوف ٢٧٧،٠٠٠ نسمة منهم ٢٦،٣٠٠ أسرة ومتوسط حجم الأسرة ٣,٦، في حين يبلغ متوسط حجم الأسرة في لبنان ٣,٨. بالإضافة إلى ذلك ، فإن ١٠٠،٣٠٠ شخص من سكان الشوف تتراوح أعمار هم بين ١٤٠ وما فوق ٦٥ عامًا (CAS)، منظمة العمل الدولية والاتحاد الأوروبي ، ٢٠٢٠). علاوة على ذلك ، في جبل لبنان ١٠٥،٠٠٠ من الأسر ترأسها امرأة وفي العام ٢٠١٦ كان ٤٨،٣٩٢ من سكان الشوف اللبنانيين محرومين بينما كان ١٠٤,٧٤٦ فوق خط الفقر (مكتب تنسيق الشؤون الإنسانية ، ٢٠١٦). و هذا يعني أن ٤٨،٣٩٢ لبنانيًا في الشوف حرموا من الموارد الأساسية الضرورية لتلبية احتياجاتهم الأساسية للبقاء والحماية. يبلغ عدد اللاجئين السوريين في الشوف ٥٧،٣٤١ ومتوسط حجم الأسرة ٤,٧. كما وإن ١٤,٢٪ من الأسر ترأسها امرأة و ٥٦,٨٪ من اللاجئين السوريين في الشوف يعيشون تحت خط الفقر (مفوضية الأمم المتحدة السامية لشؤون اللاجئين ، واليونيسف ، وبرنامج الأغذية العالمي ، ٢٠١٨).

فيما يتعلق بالمجموعات الضعيفة الأخرى مثل الأفراد ذوي الاحتياجات الخاصة ، ٣٨,٣٪ ، ٣,٧٪ ، ٣٣,٨٪ ، ٩,٩٪ و ٤,٨٪ من الأسر لديها شخص واحد على الأقل يعاني من مرض مزمن ، حالة طبية خطيرة ، مرض مؤقت ، إعاقة ، يحتاج إلى دعم يومي الأنشطة على التوالي (UNHCR، UNICEF and WFP)، 2018). إضافة إلى ذلك ، يعيش ٢٥,٢٪ من اللاجئين السوريين في الشوف في مبان سكنية.

علاوة على ذلك ، هناك ١١،٧٥٢ لاجنًا فلسطينيًا في لبنان (PRL) و ١،٩٧٨ لاجئون الفلسطينيون نزحوا من سوريا (PRS) في تجمعات الشوف بمتوسط حجم الأسرة ٤,٢ . إن ٣٦٢ من الأسر الفلسطينية للاجئين الفلسطينيين و ٨٢ من أسر اللاجئين الفلسطينيين من سوريا تعولها أنثى. بالإضافة إلى ذلك ، هناك ٦٧٤ شخصًا معاقًا و ١٣٢ شخصًا معاقًا بالتتابع.

تتزاجد التجمعات الفلسطينية الرئيسية بالقرب من منطقة المشروع في الشوف في قريتي البرجين ومزبود (CAS ، LPDC، R4 تتزاجد التجمعات الفلسطينية الرئيسية بالقرب من منطقة المشروع في الشوف A4 قسم ٣ ومزبود حوالي ٥٥٠ م من طريق الشوف R4 قسم ٣ ومزبود حوالي ٥٥٠ م من طريق الشوف R4 قسم ٩ ليذاك فإن التجمعات الفلسطينية بعيدة عن الطرق قيد الدراسة ولن تتأثر بأنشطة إعادة التأهيل. في هذا السياق ، لا توجد مخيمات للاجئين الفلسطينيين والسوريين في المجتمعات المحيطة بالطرق الموق 24 معن طريق الشوف 24 قسم ٣ ومزبود حوالي ٢٥٥، من طريق الشوف R4 قسم ٩ ومزبود حوالي ٢٥٥، من طريق الشوف R4 قسم ٩. لذلك فإن التجمعات الفلسطينية بعيدة عن الطرق قيد الدراسة ولن تتأثر بأنشطة إعادة التأهيل. في هذا السياق ، لا توجد محيمات للاجئين الفلسطينيين والسوريين في المجتمعات المحيطة بالطرق المطلوب إعادة تأهيلها (PCBs، CAS، 2017). 2017

أخيرًا ، البيانات المذكورة أعلاه عن الفئات الضعيفة هي عمومًا لقضاء الشوف أو جبل لبنان. ومع ذلك ، لا تتوفر بيانات محددة لتأكيد ما إذا كانت هذه المجموعات من الأشخاص داخل المجتمعات المحيطة بالطرق أم لا ، مع العلم أن التركيز الرئيسي للتقييم كان تحديد المستقبلات الحساسة (مرافق الرعاية الصحية والمؤسسات الأكاديمية والكيانات الأخرى) التي قد أن تتأثر (مشاكل عدم القدرة بالوصول وإنبعاث الغبار) أثناء تنفيذ المشروع. ومع ذلك ، فإن تدابير التخفيف المتبع كجزء من خطة الإدارة البيئية والاجتماعية تضمن أن المجتمعات المحيطة بالطرق في قضاء الشوف، بما في ذلك الفئات الضعيفة (إن وجدت) لن تتأثر سلبًا.

فيما يتعلق بمرافق الرعاية الصحية ، يحتوي قضاء الشوف على مرافق مختلفة تتراوح بين المستشفيات العامة والخاصة ولعيادات الخاصة. على سبيل المثال ، يقع المستشفى المركزي ومستشفى عثمان على بعد ٧٠ و ١٠٠ متر من طريق الشوف والعيادات الخاصة. على سبيل المثال ، يقع المستشفى المركزي ومستشفى عثمان على بعد ٧٠ و ١٠٠ متر من طريق الشوف ، 81 R4 S1 على التوالي. حيث يوجد في الشوف ٥٨ مدرسة حكومية و ٦٩ مدرسة خاصة (CRDP ، 2016). علاوة على ذلك ، هناك العديد من الكليات والجامعات في منطقة الشوف. كما ومدارس قريبة من الطرق التي سيتم إعادة تأهيلها في مثل حضانة (قد من الكليات والجامعات في منطقة الشوف. كما ومدارس قريبة من الطرق التي سيتم إعادة تأهيلها في مثل حضانة ، هناك العديد من الكليات والجامعات في منطقة الشوف. كما ومدارس قريبة من الطرق التي سيتم إعادة تأهيلها في مثل حضانة تايني تاون لبنان التي تبعد ٥ أمتار عن طريق الشوف 81 ومدرسة العطاء الثانوية وكلية أركاديا التي تبعدا بالتتابع ٣ أمتار و ٧ أمتار عن الشوف 83 R4 S1 ومدرسة ١٤ وهي نسبة منخفضة جدًا نسبيًا مقارنة بالمستوى الوطني أمتار و ٧ أمتار عن الإماء والاجتماعي للتنمية ، ٢٠١١ و هي نسبة الأمية في المنطقة ١٠ مند من العربة من الطرق التي معلية أركاديا التي تبعد ٥ أمتار عن طريق الشوف 81 R4 الم ومدرسة العطاء الثانوية وكلية أركاديا التي تبعد ابالتتابع ٣ أمتار و ٧ أمتار عن الشوف 82 R4 المنطقة ١٠ وهي نسبة منخفضة جدًا نسبيًا مقارنة بالمستوى الوطني أمتار و ١٠ أمتار عن الضوق الاجتماعي للتنمية ١٠ ٢٠٠).

علاوة على ذلك ، تستضيف منطقة الشوف ١٠٩ شركة صناعية ، يعمل معظمها في قطاع الأغذية والمشروبات التي تشمل بشكل أساسي صناعة الحلويات والشوكولاتة ومنتجات الألبان وزيت الزيتون. (ايدال ، ٢٠١٧). علاوة على ذلك ، يبلغ معدل البطالة في الشوف ٢٠١٤٪ ، بينما الدولية والاتحاد الأوروبي ، البطالة في الشوف ٢٠٢٤٪ ، بينما يبلغ معدل البطالة في لبنان ٢٠١٤٪ (CAS ، منظمة العمل الدولية والاتحاد الأوروبي ، ٢٠٢٠).

الشوف هي مقصد للسياحة ، ويرجع ذلك أساسًا إلى المواقع التاريخية المتنوعة الموجودة هناك والتي تشمل قرية دير القمر وقلعة موسى ومغارة كفرحيم وبلدة بيت الدين وقصر مير أمين الذي كان يستخدم كمقر ملكي في القرن التاسع عشر. أقرب موقع أثري هو معبد شحيم الروماني الذي يقع على بعد حوالي ٦٠ مترًا من الشوف R4 القسم ٣ (33).

في المتوسط، يتأثر حجم حركة المرور اليومية بشكل مباشر بتصنيف الطريق. عادة ما يلاحظ ارتفاع حجم حركة المرور على الطرق الرئيسية والدولية ، وينخفض الحجم على طول الطرق الثانوية والمحلية. في هذا السياق ، تشهد الشوف R6a و R7 بوضوح أقل كثافة مرورية (٤٥٧ و ٤٥٠ مركبة في اليوم على التوالي) بين جميع طرق الشوف. على ذلك ، يعتبر الشوف R6a و R5 الشوف R6a و R5 الشوف كثافة مرورية (٤٥٢ و ٤٥٠ مركبة في اليوم على التوالي) بين جميع طرق الشوف. على علول الطرق الثانوية والمحلية في هذا السياق ، تشهد الشوف R6a و R7 بوضوح أقل كثافة مرورية (٤٥٢ و ٤٥٠ مركبة في اليوم على التوالي) بين جميع طرق الشوف. علوة على ذلك ، يعتبر الشوف طريق R6a طريق R6a مرورية معتدلة نسبيًا (٣٠٨٣ مركبة / يوم). أما بالنسبة إلى شوف R4 ، فإن الشوف طريق الشوف طريق ، حيث يشهد كثافة مرورية معتدلة نسبيًا (٢٠٨٣ مركبة / يوم). أما بالنسبة إلى شوف R4 ، فإن الجزء الأساسي الخاص بها يسمح لها بالحصول على أعلى حجم ADT الذي يبلغ ٨٨٨٥ مركبة / يوم ؛ ومع ذلك ، يتفرع من الجزء الأساسي الخاص بها يسمح لها بالحصول على أعلى حجم ADT الذي يبلغ ٨٨٨٥ مركبة / يوم ؛ موم ذلك ، يعتر من منه طرق ثائم مركبة / يوم ؛ معن مركبة مركبة / يوم ؛ موم ذلك ، يعتر مركبة مربق محمة مرورية معتدلة نسبيًا (٢٠٨٣ مركبة / يوم). أما بالنسبة إلى شوف R4 ، فإن الجزء الأساسي الخاص بها يسمح لها بالحصول على أعلى حجم ADT الذي يبلغ ٨٨٥٠ مركبة / يوم ؛ ومع ذلك ، يتفرع منه طرق ثانوية ومحلية بما لا يقل عن ١٩٦٦ مركبة / يوم. إذلك ، في المتوسط ، ٨٧٪ من الوقت تستضيف الطرق سيارات

الركاب ؛ تمثل الدراجات النارية والشاحنات ذات الإطارات الأربعة معًا ٩,٧٥٪ ، مع تقسيم النسبة المتبقية ٣,٢٥٪ بين الحافلات والشاحنات ذات المحورين وثلاثة محاور والشاحنات ذات المحاور الأربعة.

أخيرًا ، فيما يتعلق بأنماط استخدام الأراضي ، فإن بعض أجزاء طرق الشوف R4 و R5a و R6a محاطة بتجمعات سكنية ومناطق تجارية. في هذا السياق ، طرق الشوف R4 قسم ۲ ، R4 قسم ۳ و R6a محاطة بمستقبلات حساسة أخرى قريبة مثل المدارس ودور العبادة. علاوة على ذلك ، فإن طريق الشوف R7 وبعض أجزاء طرق الشوف R4 و R5a و R6a تحدها الأراضي الحرجية والمناطق الزراعية والمراعي.

وصف الأثار المحتملة للمشروع

إن الهدف من هذا القسم هو تحديد وتقدير جميع الآثار المحتملة، السلبية والإيجابية للمشروع على الوضع البيئي خلال مرحلتي إعادة التأهيل والتشغيل. ولذلك تم دراسة تقييم آثار المشروع المقترح على جودة الهواء وجودة المياه وجودة التربة وجودة الهواء ونسبة الضوضاء والتلوث النظري واستخدام الأراضي / الغطاء الأرضي والآثار الاجتماعية والاقتصادية.

فيما يتعلق بمرحلة التشغيل ، يستلزم التقييم "فترة الضمان" التي يتحمل خلالها المقاول مسؤولية أنشطة الصيانة.

كون المشروع يهدف بشكل أساسي إلى تحديث الطرق القائمة، فمن المتوقع أن تشمل الآثار البيئية الغبار الناتج أثناء أعمال إعادة التأهيل وزيادة التلوث الضوضائي الناتج عن آلات البناء وتدهور جودة المياه وتعطيل حركة المرور والحركة السياحية والأضرار المحتملة للمرافق القائمة واضطراب التنوع البيولوجي.

و عليه فإنه تم تقييم الآثار خلال مرحلة إعادة التأهيل على جودة الهواء والمياه على أنها مباشرة ولا رجعة فيها. تتطلب مرحلة إعادة التأهيل استخدام العديد من الآلات والمعدات الثقيلة التي ترتبط عادةً بالتأثيرات على جودة الهواء. من المتوقع أن تكون انبعاثات الغبار والروائح عالية خلال هذه المرحلة. أما الآثار المحتملة على جودة المياه من أنشطة إعادة التأهيل فهي مرتبطة بحدوث تسرب ملوثات عرضية وعند جريان المياه السطحية.

خيرًا ، بالإضافة إلى الاضطراب المؤقت المتوقع للنظم البيئية الطبيعية (التلوث الضوضائي واحتمال تلوث التربة والمياه) ، قد يحدث تدمير مباشر للنباتات والمواقع السكانية إذا تم تصريف النفايات (المواد المحفورة) مباشرة في النظم البيئية على جانب الطريق. ومع ذلك ، نظرًا لأن الطرق المعنية تشتمل عمومًا على مسارات تخضع لتأثيرات بشرية سابقة، فمن المتوقع أن تقتصر التأثيرات المحتملة للمشروع على التنوع البيولوجي المحلي على اضطراب النظم البيئية الطبيعية عندما تكون الطرق محاطة بالموائل النهرية (أي الأجزاء من طريق الشوف R4 التي تتقاطع مع نهر أقليم الخروب وطريق الشوف R6a و R7 تتقاطع مع نهر الدامور). كما ويؤثر سالباً الطمر الغير قانوني إذا لم يلتزم المقاول بخطة إدارة النفايات وقام بتصريف النفايات في الجداول والأنهار (أقليم الخروب ، الدامور و نهر الأولي) التي يمكن أن تؤدي إلى تدمير مباشر للتنوع البيولوجي المحلي والموائل الطبيعية (بما في ذلك مواقع تكاثر البرمائيات) ، وأخيراً تراكم الغبار على النباتات والأراضي الزراعية القريبة.

تشمل المخاطر الاجتماعية المحتملة المتعلقة بالمشروع:

(1) تدفق اليد العاملة (في حالة عدم توظيف المقاول للعمالة من المجتمع المحيط بها) والمخاطر المحتملة تجاه العاملات من النساء في المجتمع المحيط (بسبب قرب السكان والمدارس من الطرق المراد إصلاحها) ؛ (٢) الخطر المحتمل لعمل الأطفال ؛ (٣) ظروف العمل السيئة ؛ (٤) عدم الرضا عن تخصيص الوظائف ؛ (٥) خطر نقص مشاركة المرأة أو قلة تقدير دور النساء ؛ (٣) الزوعاج بشكل عام وإضطراب المرور ؛ (٧) عرقلة مؤقتة لسهولة الوصول إلى المواقع الحساسة، ، وتحديداً النساء ؛ (٣) الخطر المحتمل لعمل الأطفال و (٣) ظروف العمل السيئة ؛ (٤) عدم الرضا عن تخصيص الوظائف ؛ (٥) خطر نقص مشاركة المرأة أو قلة تقدير دور النساء ؛ (٦) الزوعاج بشكل عام وإضطراب المرور ؛ (٧) عرقلة مؤقتة لسهولة الوصول إلى المواقع الحساسة، ، وتحديداً الوحدات السكنية والمدارس ودور العبادة على طول الشوف R4 و R5 و R5a و R6a. علاوة على ذلك ، فإن التنقيب عن التربة أو تحريكها أو تعكير صفو التربة أثناء أعمال إعادة التأهيل يمكن أن يؤثر على المواد الأثرية ، إذا كانت موجودة داخل منطقة المشروع (ربما بالقرب من معبد شيم الروماني ، وهو مؤقع أثري يبعد ٦٠ مترًا عن الشوف R4

أما من الناحية الإيجابية فإنه من المتوقع أن تتمثل في خلق وظائف قصيرة الأجل مباشرة و غير مباشرة للبنانيين والسوريين الذين يعيشون في المجتمع المحيط وتعزيز التنمية الاقتصادية وفرص كسب العيش. بالإضافة إلى ذلك ، سيؤثر المشروع بشكل إيجابي على المحلات التجارية المحيطة المحيطة بالطرق في قضاء الشوف (بشكل رئيسي الشوف R4 القسم ۲ و ۳ والشوف مأ) من خلال أنشطة إعادة التأهيل حيث من المحتمل أن يشتري العمال البضائع من المتاجر المحلية. مع العلم أن أنشطة إعادة التأهيل لن تتطلب إستملاك الأرضي ، فإن المجتمع المحيط بالطرق لن يتعرض للنزوح الاقتصادي عبر منائل مؤهدان أو فقدان بمجرد إتمام أعمال التأهيل، فإنه من المتوقع أن يؤدي المشروع إلى تحسين ظروف السلامة على الطرق والحد من حوادث المرور وازدحام المرور وفي نهاية المطاف تعزيز فرص كسب العيش. من ناحية أخرى ، يمكن أن تنتج الآثار البيئية المتوقعة الرئيسية على المياه والتربة من أنشطة الصيانة خلال "فترة الضمان" التي يتحمل خلالها المقاول مسؤولية أنشطة الصيانة إذا لم تتم إدارتها بشكل صحيح.

خطة الإدارة البيئية

تعتبر خطة الإدارة البيئية والاجتماعية ضرورية لضمان الحفاظ على التأثيرات المحددة ضمن المستويات المسموح بها وتخفيف الأثار السلبية غير المتوقعة في مرحلة مبكرة وتحقيق فوائد المشروع المتوقعة. وبالتالي فإنه من أجل التخفيف من الآثار السلبية و/أو المخاطر المحددة، فقد تم إعداد خطة الإدارة البيئية والاجتماعية لطرق قضاء الشوف قبل البدأ الشروع في أي أعمال مدانية. إن الهدف من خطة الإدارة البيئية والاجتماعية هو المساعدة في التعرف السريع على المشكلات وتشجيع الإجراءات الفعالة لتصحيحها وتحقيق الهدف من تطبيق الخطة اليئية والاجتماعية في التعرف السريع على المشكلات وتشجيع الإجراءات البيئية وإدارة المشروع بشكل صحيح وتحديد المتطلبات التنظيمية وتحديث المعلومات المتعاقة بفترة التشغيل هي أمور أساسية للمنان الأداء البيئي الفعال والمرضي.

قد تم توفير خطة إدارة مناسبة لمتطلبات محددة ضمن مشروع طرق الشوف الموضحة في التقييم البيئي والاجتماعي الذي تم إجراؤه. تتضمن الخطة تدابير ومعدات للتحكم في انبعاثات العوادم وانبعاثات الغبار والروائح وأنشطة معالجة التربة خلال مرحلة إعادة التأهيل. علاوة على ذلك، تم توفير التدابير والمبادئ التوجيهية المناسبة بشأن التحكم في التسرب العرضي لمواد البناء لمنع تلوث التربة. يمكن لأي تسرب عرضي لمياه الصرف الصحي على أرض مفتوحة أن يتسلل بسهولة إلى التكوين الكارستي (الشوف AA و R5a يسقطان على تكوين كارستي يظهر نفاذية عالية) ومن المرجح بشدة أن يلوث المياه الموجودة في باطن الأرض. علاوة على ذلك، نو أي تصريف لمياه الصرف الصحي على أرض مفتوحة أن يتسلل بسهولة إلى التكوين الكارستي (الشوف AA و R5a يسقطان على تكوين كارستي يظهر نفاذية عالية) ومن المرجح بشدة أن يلوث المياه الموجودة في باطن الأرض. علاوة على ذلك ، فإن أي تصريف لمياه الصرف الصحي في القنوات الشتوية سيؤدي بشكل أساسي إلى أثار سلبية على مجرى نهر "الأولي" (تتضمن طرق الشوف R5a و R6a و R7 عددًا من قنوات الصرف الموية التي تؤدي إلى مجرى نهر الأولي). وأخيرًا ، تتقاطع طرق الشوف R6a و R7 مع نهر الدامور ويقع الشوف R4 على مقربة من نهر أقليم الخروب ويعبر هما.

ولضمان حماية التراث الثقافي، توفر خطة الإدارة البيئية والاجتماعية الإجراءات التي يجب على المقاول اتباعها عند العثور على مواقع أثرية جديدة. تم تطوير إجراء للعثور على فرصة لمعالجة إمكانية تعرض الأثار خلال أنشطة الحفر داخل منطقة المشروع ولتوفير البروتوكولات التي يجب اتباعها في حالة اكتشاف مواقع أثرية محتملة لضمان توثيق الاكتشافات وحمايتها على النحو المطلوب. من المستحسن أنه نظرًا للإمكانات الأثرية للمنطقة ، يجب إبلاغ جميع العاملين والمقاولين في الموقع بإجراء البحث عن أثار والحصول على نسخة أثناء التواجد في الموقع. وهذا يشمل التنسيق الوثيق بين المقاول والمديرية العامة للأثار إذا لزم الأمر لقسم طريق الشوف 3 R5.

فيما يتعلق بالتنوع البيولوجي ، يتم تقديم التوصيات لتوجيه مقاول المشروع في الحد من الآثار السلبية على الموائل الطبيعية والتنوع البيولوجي. تضمنت إجراءات التخفيف المقترحة في خطة الإدارة البيئية والاجتماعية توصيات بشأن أعمال إعادة التأهيل والجداول الزمنية وإدارة النفايات الصلبة لتجنب تدهور المواقع أو إزعاج الحيوانات المحلية. يجب أن يلتزم المقاولون بالحذر أثناء أعمال إعادة التأهيل حتى تكون الأثار المباشرة على الأنظمة البيئية والحيوانات المرتبطة بها ضئيلة. يجب اعتماد خطة إدارة النفايات لتجنب تلوث التربة والمياه التي يمكن أن يكون لها آثار لا رجعة فيها على التنوع البيولوجي. وبشكل أخص، لا يجب إلقاء بقايا حفريات في الموائل الطبيعية (مثل الجداول المائية والقنوات المائية في قضاء الشوف على طول الطرق المؤهله).

يمكن التخفيف من المخاطر الاجتماعية لهذا المشروع من خلال المراقبة الدورية لظروف العمل والبنود المحددة المطلوبة ضمن العقود لحماية العمالة وتجنب العنف القائم على نوع الجنس . توجد الخطة القواعد السلوكية البيئية والاجتماعية للمقاول على النحو التالي:

(١) الأفضل توظيف عمال محليين ، (٢) عدم توظيف أفراد دون سن العمل القانوني وفقًا لقانون العمل في لبنان (٣) ضمان الامتثال والتنفيذ المناسبين لقواعد السلوك وبالمثل ، يوصى بالتنسيق الوثيق مع البلديات المتضررة فيما يتعلق بقضايا عرقلة الطرق. بالإضافة إلى ذلك ، يجب إبلاغ آلية معالجة المظالم بوضوح لجميع الأشخاص المتأثرين بالمشروع أثناء تنفيذ المشروع وقبله. Road and Employment Project (REP) Republic of Lebanon - Council for Development and Reconstruction Dar Al Handasah Nazih Taleb & Partners

علاوة على ذلك، أنتجت خطة الإدارة البيئية والاجتماعية مؤشرات رئيسية للمشروع لرصد نجاح تنفيذ المشروع وهي مصممة لضمان الفعالية في قياس النتائج الرئيسية للمشروع على أساس مؤشرات قابلة للقياس. يمكن رصد مخاطر الأثار البيئية والاجتماعية (مثل مراقبة التخلص من النفايات الصلبة وتصريف مياه الصرف الصحي ومراقبة العمالة القاصرة ومراقبة سلوكيات العمال أثناء أعمال إعادة التأهيل). ستقوم مجلس الإنماء والإعمار بمراقبة المشروع لضمان تنفيذ المشروع مع الأهداف المقترحة وأنه يسير على الطريق الصحيح لتحقيق النتائج المتوقعة. كما وسيقوم بإعداد التقارير المرحلية للمشروع وتقديمها إلى البنك الدولي للمراجعة.

وأخيراً ، تم إنشاء آلية معالجة المظالم متعددة البنود للطرق المعنية في قضاء عالبه. بحيث تتضمن تحديد أي شكوى والتعامل معها بشكل صحيح وضمن الجدول الزمني المحدد.

(http://www.cdr.gov.lb/study/RoadsEmp/RoadsEmp.htm)

الخلاصة

أظهرت التقييمات أن للمشروع المقترح آثارا محتملة، سلبية وإيجابية على حد سواء على كافة الأطر الاجتماعية والبيئية . وعليه، يجب أن يلتزم المعتهد بتنفيذ التدابير التخفيفية للأثار السلبية البيئية والاجتماعية والصحية والسلامة العامة والاجتماعية المرتبطة بعمل المشروع مع الالتزام بالمعايير والسياسات الاجتماعية والبيئية للبنك الدولي

Introduction

1.1 Project Background

The Roads and Employment Project (REP) funded by the World Bank (WB) aims to improve the efficiency of road sector expenditures through the prioritization of road works and the improvement of road asset management techniques. The Project Development Objectives (PDOs) are (1) to improve transport connectivity along select paved road sections and (2) to create short term jobs for Lebanese and Syrians

The project will have the following components:

- Component 1: Roads Rehabilitation and Maintenance
- Component 2: Improving Road Emergency Response Capacity
- Component 3: Capacity Building and Implementation Support

This ESMP report only deals with the first component of the REP project. This includes the rehabilitation and maintenance of primary, secondary, and tertiary roads, including road safety and spot improvements. The investments under this component will improve transport connectivity and create jobs for Lebanese and Syrians.

A set of criteria were decided upon to objectively select the roads to be rehabilitated. The main criteria are pavement and road safety condition; traffic level; road functional classification; fairness in road distribution between different towns; and finally, potential for job creation and other socioeconomic benefits.

The project covers classified roads in 25 Cazas¹ throughout Lebanon with an expected total length of 835 km and grouped into six lots as follows:

- Lot 1: roads in Cazas of Jbeil, Kesrouane and El Metn
- Lot 2: roads in the Cazas of Aley, Baabda, Chouf and Zahle.
- Lot 3: roads in the Cazas of Bent Jbeil, Hasbaya, Jezzine, Marjaoun, Nabatiye, Rachaya, Saida, Sour and Bekaa West.
- Lot 4: roads in the Cazas of Akkar, Minieh-Danniyeh and Zgharta.
- Lot 5: roads in the Cazas of Batroun, Bcharre, Koura and Tripoli.
- Lot 6: roads in the Cazas of Baalbeck and Hermel.

The maintenance and rehabilitation activities include asphalt overlays, drainage works, base and subbase reconstruction on selected sections, slope stabilization works, retaining walls, lighting works, road safety activities (edge safety barriers, marking, signing, etc...) as well as roadside improvements.

Considering that the anticipated civil works will result in environmental and social impacts, an environmental and social management plan (ESMP) shall be prepared under the requirements of

¹ Caza is a synonym of District: Second largest administrative division below the national level. Each governorate is divided into districts or cazas (REACH, 2015). Lebanon is divided into six administrative regions (called Governorate or Mouhafaza) and 25 sub-regions (called Caza) not including Beirut.

OP4.01, that classifies the project as Category B. Accordingly, Dar Al Handasah Nazih Taleb & Partners will develop an Environmental and Social Management Plan for Lot 1 and Lot 2 as it was assigned by the CDR to prepare all the tender documents needed for the rehabilitation of roads included in these lots under CDR contracts No.20373 and No.20374.

This report is the specific ESMP for Chouf Caza (LOT 2) (refer to Figure 0-1) and is structured as follows:

- Executive Summary
- Chapter 1 Introduction;
- Chapter 2 Existing Policies and Regulatory Framework
- Chapter 3 Description of the Proposed Project
- Chapter 4 Description of the Environment and Social Context
- Chapter 5 Potential Environmental and Social Impact
- Chapter 6 Mitigation of Environmental and Social Impacts
- Chapter 7 Environmental and social Management and Monitoring Plan
- Chapter 8 Consultation, Disclosure and GRM
- Chapter 9 Conclusion
- References
- Annexes

1.2 Project Rationale

According to the World Economic Forum's (WEF) Competitiveness Index 3 Lebanon's infrastructure is the second main restriction to growth and its supply and quality is substantially below various sets of comparator countries. This situation can further threaten the country's delicate political, social, and economic situation. As the influx of Syrian refugees continues to increase, the capacity of the existing and rotting infrastructure will no longer be appropriate to meet the excess demand, and pressing public investments will be needed. In other words, road rehabilitation needs have been heightened by the influx of Syrian refugees, which has substantially increased traffic demand and the utilization of the road network.

More specifically, according to the Global Competitiveness Report of the World Economic Forum in year 2018, Lebanon ranks as the 127th for quality of roads out of 140 studied countries, and achieved a very low score of 2.6 out of 7. Moreover, in terms of road connectivity, Lebanon ranked 95 and achieved a poor connectivity score index of 48.7 out of 100 (Schwab, 2017). In terms of road conditions, approximately 95% of the roads are paved but lack proper maintenance. In Lebanon, road traffic injuries are growing to be a public health and developmental concern. Yearly, more than 1,000 people are killed due to road conditions, where one-third of the mortality cases happen to pedestrians, motorcyclists, and other vulnerable groups (Choueiri et al., 2013). Moreover, Lebanon has one of the highest per capita rates of road accidents in the world. The World Health Organization estimated that the total number of road traffic fatalities in 2015 to be 1,088, and their associated economic cost is between 3 percent and 5 percent of GDP (World Bank, 2017).

To deal with increasing road traffic and safety challenges, the Lebanese Government announced the implementation of "Road and Employment Project" which aims to improve transport connectivity and to create direct and indirect jobs for Lebanese and Syrians.

However, infrastructure projects can exert a substantial strain on the environment and natural resources. Sustainable infrastructure designs are the only solution to reduce the built-up pressure and promote the well-being of local communities. With sustainable practices and proper waste management plans enforced, the burden on the environment can be reduced. Sustainable construction can generally be defined and achieved by satisfying the following criteria: increase the lifetime; limit material consumption; use durable materials; and; consider the environmental impact of the construction process (Hoeckman et al, 2012). Similarly, the socio-economic effects of infrastructure projects can be reduced through transparency and fair compensation processes (Morris, 2007). In this context, integrating environmental and social issues and concerns in development plans and strategies would be crucial in the context of Lebanon's commitment to sustainable development. This ESMP prepared for economic decisions and development to go hand in hand with environmental and social protection. Accordingly, the developed ESMP should be viewed as a decision-making instrument for growth and environmental protection and should not be considered as a development restraint.

1.1. Report Objectives

The main aim of this study is to bring into focus all the environmental and social aspects that could affect directly and indirectly the project area and the society and to ultimately provide mitigation measures and monitoring plans for the identified negative impacts of REP project. This ESMP for Chouf Caza was developed in accordance with environmental laws and regulations in Lebanon and WB guidelines to ensure that all environmental and social requirements related to the project are properly implemented by the selected Contractor during the rehabilitation phase of the project and by the concerned municipalities and MoPWT during the operation of the project.

The specific objectives of this ESMP are to:

- 1. Establish environmental and socio-economic baseline
- 2. Set the Legal, Institutional, Standards & Policies Frameworks
- 3. Conduct an inclusive public consultation session that takes into consideration the views of Project Affected People (PAPs) to feed into project design
- 4. Identify potential social and environmental impacts caused by the project
- 5. Manage the various environmental and social impacts by specifying several project specific mitigation measures, as stated in the Environmental and Social Management Framework (ESMF) document prepared by CDR;
- 6. Achieve feasible and applicable mitigation measures during all the project's phases;
- 7. Provide appropriate compensation for any loss caused by project implementation;
- 8. Emphasize, improve, and enhance the positive outcomes of the project;
- 9. Guide on creating short term jobs for communities within a gender workforce equality environment;
- 10. Identify the responsible authorities and assign roles for different organizations in the efficient implementation of this ESMP.
- 11. Ensure transparency throughout the project preparation and implementation
- 12. Implement a robust GRM that is that is streamlined, multi-channeled, fully functional and that is clearly communicated to all project affected people.

1.2. Methodology

This ESMP report was prepared by Geoflint s.a.r.l at the request of Dar Al Handasah Nazih Taleb & Partners, as a fulfillment of the environmental and social requirements stated in component 1 (Road Rehabilitation and Maintenance) of the REP project.

The report (1) provides the relevant information regarding the environmental and social baseline conditions prevailing along the chosen roads to be rehabilitated in Chouf (Chouf R4, R5a, R6a, and R7) that are part of Lot 2 and have a total length of 37.65 km, refer to Figure 0-1, (2) discusses the project activities, (3) identifies the possible adverse impacts during both roads rehabilitation and operation, and (4) sets out an ESMP for the four roads within Chouf Caza to alleviate or prevent any likely negative social and environmental impacts .

The methods used for data collection and stakeholders' engagement are elaborated in this chapter.

1.2.1. Collection of Environmental and Social Baseline information

Baseline data (environmental and social baseline information) were collated in conjunction with the project design concept and plans to highlight issues and opportunities identified within the site location and to inform the project proponents about any constraints or potential impacts.

Available data was collected from concerned municipalities, literature review, and field survey and side meetings when needed for the social assessment.

Meteorological data, which play a vital role in transport and dispersion of air pollutants, were investigated and collected in shape of a statistical distribution of weather conditions over a period of time. Also, the ambient air quality for the targeted areas was acquired from the Ministry of Environment (MoE) in order to assess the social wellbeing and health status of the communities. In addition, water quality of nearby water resources was investigated in order to accurately assess the potential impacts of the rehabilitation works. The geology, hydrogeology and seismicity of the targeted areas were studied in order to identify any viable water resources and define the level of seismic hazards of the area.

Site visits were conducted for road, social, acoustic environment and natural habitat assessments. Regarding natural habitat assessment, a single field visit was set for each road (given the limited timeframe of this study). The field investigation did not aim for an exhaustive inventory of the biodiversity of the project area but a general overview of present species (mainly flora) and key habitats. This general approach allows the identification of the conservation status of the natural habitats. Walking transects were recognized to obtain an understanding of the vegetation communities in the area and record existing species. Knowing that a single visit is not enough, the study had to consider some species as potentially present and it was difficult to perform a complete faunal survey. Further, Land Use Land Cover (LULC) maps were generated for the concerned areas.

Regarding the social assessment, socio-economic information about the area was obtained from several national sources and studies, as well as from the Ministry of Social Affairs (MoSA), and informal meetings with municipal council members during the field visits. Moreover, sensitive receptor maps were generated for the concerned roads in Chouf for a better understanding of the project potential social implications.

1.2.2. <u>Methodology for Stakeholders Engagement</u>

According to Bourne (2016), every stakeholder and every stakeholder community is unique and has their own distinct set of expectations and perceptions. Engaging with and influencing such diverse parts within a community through a traditional "one-size-fits-all" approach is no longer deemed effective. As a result, an operative communication strategy was set, accounting for the complexity of the people whose support and involvement are vital to project success.

Multiple communication means were used to secure stakeholder involvement. The aim was that project's stakeholders become aware of the project's components and results, and that they get prepared to have the needed involvement in the work.

The Stakeholder Circle methodology was used as it provides a flexible approach for defining the stakeholder community, and recognizing the information and communication needed to influence each stakeholder's prospects and actions.

The five steps to the Stakeholder Circle methodology (Bourne, 2016) were conducted and are listed below.

- 1. Identification of all stakeholders
- 2. Prioritization to determine who is important
- 3. Visualization to understand the overall stakeholder community
- 4. Engagement through effective communications
- 5. Monitoring the effect of the engagement.

The aim was to understand stakeholders' needs, identify support from the key positive stakeholders, disseminate Project design and reduce opposition from negative stakeholders.

Subsequently, a directed communication with the identified important stakeholders was conducted. The aim was to make as much information as possible easily accessible. Additional different channels to deliver information were used (this includes formal and informal channels like phone calls and WhatsApp messages).

Emails and direct phone calls to personalize the direct communication with identified stakeholders were adopted for Chouf Caza.

Bchamoun Chimlane Keyfoun Ghaboun Chanay Majdel Baana Aazouniye ghan Oua Ouadi Bedghar Sirhmoul > Kfar Aama Litig Ν Bayssour Aaley Btater Legend Ioms Oua Hama Aaramoun Aaley Aaynab Bedghan Oua Ouadi Bedgh Ighmid Mchekhti Mejdlaiya Litige Douair Er-Remmané Chouf road 7 Mcherfé Aaley Bsatine Bserrin Chartoun Chouf road 6a in Drafil Maasrati Mazraat En-Nahr Aaley Kfar-Hay Ramlié Mra SAain Ks -Dfoun Bou Zridé Mrayjat Aaley - Chouf - Road 4 - Section 1 Litige Rimhala n Richmaiya Chourit Chouf - Road 4 - Section 2 Aabey ierta Aain Zhalta Kfar Niss Chouf - Road 4 - Section 3 Aain Traz Litia Binnay Daqqou Majdel El-Meouch Chouf road 5a Biret Ech-Chout Litige Kneisset Ech-Chouf Ouarhaniyé Kfar Matta Cadast limits Litige Aammig Ech-Chouf Ouadi Es-Sitt Fraudis Ech-Chouf Bchtfine Kfar Qati aratha Mechref Kfar Matta Kfar Hama Kfar Faqo Kfar Nabrakh Deir El-Qamar Deir Baba Barouk Dmit Maasser Beit Ed-Dine Moughayret, Ech-Chou Batloun GHabet Jaafar RI Aana Kfar Him Sirjbal **B**qaiaa Ech-Chouf Ouadi/Ed_Deir Dibbiyé Aain Ouzain Dahr Ech-Chouf Semganiyé aarine Deir Botmé Baagline Litige Jiyé Ideidet Ech-Chouf Jahliyé Maasser Ech-Chouf Kafraiya BG Baassi Aathrine Moukhtara Aain Qania Bourje Aainbal Dibbiyé so Kahlouniet Ech-Chouf Barja Khereibet Ech-Chouf Daraiya Ech-Chouf Chan mis Ech-Cho Khirbet Qanafar Jadra Gharifé Baadarane Maaniyé Chhim Litige Dalhoun Hasrout Aain Zebdé Aanout Sibline Mazraat Ech-Chouf Haret-Jandal Mristi Ketermaya atour Ouardaniyé 2 ha Lala Bayqoun Saghbine Mtollé Mazboud Zaarouriyé Jbaa Ech-Cho Rmeilet Ech-Chouf Jleiliyé Bsaba Ech-Chouf Jmailiyé Mghairiyé Ech-Chouf Bater Majdalouna Qreiaa Deir Aain Ej-Jaouze **Baaloul BG** Midane Jezzine Litige Niha El-Chou 6 7 8 9 10 km 0 1 2 3 4 5 Bab Mareaa Scale: Qaraaoun Aaytanit Bgosta

Figure 0-1 Lot 2– Roads Key Plan Drawing (Chouf roads)



2. Existing Policies, Legal and Administrative Framework

The environmental, economic and social implications of the proposed project must be addressed within the context of applicable legal and policy framework impacting the decision-making process at the national, regional and international levels. More specifically, the ESMP is conducted in accordance with the World Bank Safeguards and national and international laws/regulations that are related to social and environmental impact assessments.

The project must comply with environmental regulations, labor and occupational health and safety laws to avoid adverse impacts on the environment, health and safety of workers and affected communities. More specifically, it must comply with Lebanese Labor laws, International Labor Organization (ILO) Labor standards, applicable collective agreements and international Human rights conventions.

2.1. Applicable Legal and Regulatory Framework

This section detailing the applicable legal provisions aims to provide a review of relevant national and international legal instruments as well as legislation, regulations, and policy documents, which are applicable to the proposed project in the Republic of Lebanon. The following table presents an overview of the main Lebanese environmental legislations dealing with the management of natural resources, solid waste and wastewater as well as air quality and pollution control. Moreover, laws, decisions in relation labors, human rights and biodiversity are elaborated in this section as well.

Table 2-1 National Applicable Legal Framework

Relevant Sector	Legislation	Date	Brief Description	Relevance to The Project
	Decree 2761	19/12/1933	Guidelines related to Wastewater Management and Disposal	Wastewater generated by the project activities should be managed and disposed of according to this decree. This decree provides guidelines related to wastewater management and disposal to avoid pollution caused by the discharge of liquid waste illegally into water streams and valleys.
	Decree 8735	23/081974		Solid wastes generated by project activities should by managed according to guidelines set in this decree.
	Law 558	24/071996	Law for the protection of forests	The requirements of the law shall be adhered to for the protection of forests.
Environment	MoE Decision 52/1	29/06/1996	Environment quality standards and criteria for air, water and soil pollution. Revised standards for water, air and soil pollution (partly updated in Decision 8/1 dated 30/1/2001).	Decision 52/1 was referenced in the study to specify the National Standards for Environmental Quality and the Environmental Limit Values for Air and Water. The described decision (Annex 12 in decision 52/1) was used for monitoring air emissions.
	MOE Decision no.131	1998	Classification of Awali River as a natural site	The roads in Chouf intersect with winter channels that lead to the downstream Awali River
	MOE Decision no.29	1998	Classification of Damour River as a natural site	The roads in Chouf intersect with Damour River
	MOE Decision no.532	24/7/1996	Classification of Chouf Cedars as a natural site. The reserve was nominated a Biosphere reserve in year 2005	Chouf R6a and Chouf R5a are 2.2. and 2 km away respectively from the core of Chouf Biosphere Reserve
	MoE Decision 8/1	30/01/2001		This decision will be used to monitor air and water quality during implementation of project activities.

			covered air and liquid emissions for all sectors.	
	Law 444	29/07/2002	Environment Protection Law: Fundamental principles and public rules (7 parts, 68 articles), Organization of environmental protection, Environmental information system and participation in the management and protection of the environment, Environmental Impact Assessment, Protection of environmental media, Responsibilities and fines, Other regulations (miscellaneous, institutional).	It is essential for the proposed project as the protection of the environment is a must throughout all of the steps of the project.
	Decree 8803/2002 and its amendments	04/10/2002	Organizes the activity of quarries and crushers, licensing procedures, as well as the operation, management and rehabilitation of quarries.	Ensures the provision of construction material and the disposal of construction waste comply with the decree
	Law 77	13/04/2018	Water Resources Law	Penalizes unauthorized discharges or disposal of any kind of waste in water resources
	Law 78	13/04/2018	Law for the protection of air quality	The requirements of the law shall be adhered to for the management of air emissions from the project
	Law 80	10/10/2018	Integrated Solid Waste Management which sets integrated solid waste management principles and provides guidelines for the management of waste.	Solid waste generated during the project should be managed in accordance with Law 80, which includes limiting quantities generated when possible, as well as properly disposing of any generated waste.
Health and safety	Decree 11802	30/01/2004	Occupational health and safety decree	The occupation health and safety conditions during the rehabilitation period should comply with this decree.
Labor Laws	Labor Law	23/09/1946	Labor Law that sets basic labor rights in Lebanon including minimum working age, working and resting hours etc	It protects employees from any sort of violations dictated in this law

	Law 335	2/8/2001		Does not allow the employment of children and protects them from engaging in any work activities that could harm their health and safety.
	Law 400	5/6/2002		Minimum age of employment on tasks and works that pose risks or hazards to health and safety
	Decree 8987	29/09/2012	Prohibition of employment of minors under the age of 18 in work that may harm their health, safety or morals	
	Decree 3791	30/06/2016	Sets minimum wage for employees and workers	Adhere to the requirements of this decree with regards to wages of employees on this project.
	MOL Decision 29/1	2018	Restricts significant number of jobs to Lebanese only and allows Syrians to occupy jobs that are not restricted to Lebanese, these are mainly covering the construction sector.	A dhama to the magnimements of this deeme
Traffic	Law 243	22/10/2012		All transportation vehicles utilized during project implementation should abide by the general rules specified in Law 243.
Cultural and Municipal	Decree law 166	7/11/1933	Antiquity law	Defines chance find procedures that should be followed in case antiquities were identified in the project site

Geoflint s.a.r.l, Lebanon

	Law 118		councils.	Defines the roles of municipalities in the provision of environmental services such as solid waste management, wastewater management, etc.
	Law 37		Cultural Property focuses on determining the categories of the cultural properties and classifying them in order to protect them as national treasures.	categorize cultural properties.
	Decree 340	01/03/1945	manipulations which are acts that affect a	This law was mentioned as the project may
General	Law 58	29/05/1991	Law of properties and expropriation	Despite that no expropriation activities will be done; this law is added because OP 4.12 was triggered by the project
	Law 53	14/09/2017	Abolishment of article 522 of the penal code that exempts a rapist from punishments if he marries a victim	This law was mentioned as the project may hold risks on women during rehabilitation works (influx of workers (men) to the concerned area).

*Lebanon's legislative body is represented by the Lebanese Parliament that approves and issues Laws. Lebanon's executive body is represented by the Council of Ministers (COM) and is headed by the Presidency of the Council of Ministers. The COM enacts regulations in the form of Decisions (denoted COM Decision Number) and Decrees. Decisions are issued by a specific minister and are limited to the affairs of the ministry that promulgated it. Ministerial Decisions are subject specific.

2.2. Institutional Framework

The project works will be executed on the main road network which is under the jurisdiction of the Ministry of Public Works and Transport (MoPWT). MoPWT is in charge of the construction and maintenance of the main road network, consisting of the primary, secondary, and tertiary roads.

In Lebanon, donor-funded road works projects are implemented by CDR upon the request of the Council of Ministers (CoM). Therefore, in the context of REP project, CDR will execute the project on behalf of the government/MoPWT.

The main national institutions that are in relation to this project and their corresponding mandates are presented in the table below.

Institutions	Roles and Responsibilities
MoPWT	 MoPWT is responsible for the management of public roads, and for developing a sustainable strategy for the transportation sector within the urban and rural areas. MoPWT will work closely with CDR during project implementation to ensure that important decisions on road (selection priorities, road designs, equipment specifications, and road asset management) are well coordinated. MoPWT will be responsible to manage the rehabilitated roads upon the completion of the project.
CDR	 The Council for Development and Reconstruction is a public institution established through Decree No. 5 dated 31st January 1977. CDR's main responsibilities is to: Coordinate with relevant government agencies, particularly MoPWT, regarding roads priorities, technical aspects, and project's requirements. Monitor the project. In particular, every six months CDR must submit to the WB project progress reports summarizing all project aspects and progress achieved in project implementation.
Municipalities ²	• Municipalities are responsible for their municipal area. According to Decree 118/1977, municipalities are responsible for supervising projects' implementation in their municipal territories. In this context they were consulted for this project.
Ministry of Environment (MoE)	 MoE is responsible for planning and monitoring of environmental issues. MoE is in charge of protecting the environment in general, setting regulations and standards, and advising on implementing projects and programs in a sustainable manner. Accordingly, this ESMP must comply with the Lebanese environmental standards and regulations issued by MoE.
Ministry of Agriculture (MoA)	 MoA is responsible for monitoring all activities related to forestry and agriculture. It regulates the introduction of new species in agriculture and livestock, protects, supervises and manages natural resources and provide technical assistance whenever necessary. The REP will not involve the construction of new roads or widening of existing ones (i.e. no tree cutting will occur). However, in the context of building retaining walls, if the Contractor had to cut trees, the MoA must be consulted. Tree cutting permits are provided by MoA.
Ministry of Labour(MoL)	• MoL is responsible for all labour and employment issues. Labour inspection is the responsibility of the Department of Labour Inspection, Prevention and Safety (DLIPS) under the Labour Relations Authority of the MoL.

 Table 2-2 National Institutions in relation to REP project

² Concerned Municipalities in Chouf Caza: Chouf R4: El-Moghairiyeh, Mazboud, Chehime, and El-Berjaine – Chouf R5a: Batloune, Kfar Nabrakh, Ain Ouzai, and El-Jdeide – Chouf R6a: Ain Zhalta, Brih and Mteile, El-Fouara, Kfar Nabrakh, and Maasser Beit Eddine – Chouf R7: Kfar Nabrakh and Wadi El-Sit

• DLIPS supervises the implementation of all laws, regulations, decrees and rules pertaining to the terms and conditions of employment, and the protection of workers in the workplace, including the provisions of international labour Conventions ratified. Labour inspectors ensure the supervision of compliance with regulations, regarding, conditions, of employment, and protection of workers.
regulations regarding conditions of employment and protection of workers
including occupational safety and health. This ESMP must be in accordance with
labor laws, regulations and conventions.

2.3. Environmental Standards

The National emission levels for effluent discharges, ambient noise, and ambient air quality are provided in this section.

Wastewater Discharge Targets

The allowable contaminants concentration for wastewater when discharged into the sewage network, sea or surface water are indicated in the MoE decision 8/1 dated 30/1/2001. The table below shows a list of allowable contaminants concentrations.

Contaminants	Surface Water	Sewage Network	Sea Water
pH	6-9	6-9	6 – 9
BOD mg/l	25	125	25
COD mg/l	125	500	125
temperature Co	30	35	35
Total nitrogen mg/l	30	60	30
Total phosphorus mg/l	10	10	10
Oil and grease mg/l	30	50	30
Mercury mg/l	0.05	0.05	0.05
Total suspended solids mg/l	60	600	60
Total coliform bacteria (Most Probable Number/100 ml)	2,000	-	2,000

Air Emissions Targets

The maximum allowable limits for outdoor air pollutants are specified in Annex 14 of the MoE Decision No. 52/1 dated 1996. The table below shows the list of allowable criteria pollutants concentrations.

Table 2-4 Maximum allo	wable limits for out	tdoor air pollutants
------------------------	----------------------	----------------------

Pollutants	Maximum Limit (µg/m ³)	Exposure duration
	350	1 hr
Sulphur dioxide (SO ₂)	120	24 hrs
	80	1 yr
	200	1 hr
Nitrogen dioxide (NO ₂)	150	24 hrs
	100	1 yr
Ozone (O ₃)	150	1 hr
$OZOIIe(O_3)$	100	8 hrs
Carbon monoxide (CO)	30,000	1 hr
Carbon monoxide (CO)	10,000	8 hrs
Total Suspended Particles (TSP)	120	24 hrs
PM ₁₀	80	24 hrs

Lead (Pb)	1	1 yr
Benzene	5 ppb	1 yr

Noise Emissions Targets

The expected noise pollution levels should not exceed the values listed in the MoE Decision 52/1 dated 1996. The limited; values are presented in the table below.

Table 2-5 Sound pressure limits according to MoE Decision 52/1, 1996

Phase	Sound Pressure Level dB(A)
Working Location (less than 8 working hrs.)	90
Working Location (requires good speech hearing)	80

Therefore, the maximum national standard of 90 (dB) for occupational noise exposure limits should not exceed an average duration of 8 hours working days. If the limits are higher than the acceptable limits, then the exposure duration should be reduced as mentioned in the table below.

Table 2-6 Noise exposure limits

Sound Pressure Level dB(A)	Exposure Duration (hrs.)
95	4
100	2
105	1
110	0.5
115	0.25

Moreover, the following table indicates the Lebanese noise guidelines in different zones and at different periods of the day.

Area classification	Maximum accepted noise level dB(A)		
Area classification	Day ¹	Evening ²	Night ³
Residential area with few construction sites, activities or on a	50 - 60	45 - 55	40 - 50
highway	30 - 00	45 - 55	40 - 30
Urban residential area	45 - 55	40 - 50	35 - 45
Residential suburb	40 - 50	35 - 45	30 - 40
Rural residential, hospital, public garden	35 - 45	30 - 40	25 - 35
⁽¹⁾ 7 a.m. to 6 p.m. ⁽²⁾ 6 p.m. to 10 p.m.	⁽³⁾ 10 p.m. to 7 a.	m.	

2.4. World Bank Policies and Guidelines

2.4.1. <u>Safeguard Policies</u>

In addition to the Lebanese legislation, two safeguards policies apply to Lebanon Road and Employment Project (1) OP 4.01 Environmental Assessment and OP 4.12 and (2) Involuntary Resettlement.

OP 4.01 Environmental Assessment.

The ESMP for the selected roads in Chouf should comply with the safeguard policy of the World Bank, specifically, the OP/BP 4.01 regarding Environmental Assessment. The OP 4.01 is

triggered as the project could have impacts on the environment due to the rehabilitation of roads infrastructures and associated civil works.

Under the requirements of OP4.01, the proposed project is classified as Category B (impacts are localized, short-term, and reversible and have no severe effects on the environment). Simple and low/moderate cost mitigation measures will be sufficient to restore the potential damage or keep it to the lowest possible) since the environmental impacts are expected to be minimal, during the rehabilitation phase, and can be mitigated via an environmental and social management plan.

OP 4.11 Physical Cultural Resources

Specifically for Chouf ESMP, the Bank Policy on Physical Cultural Resources (PCR) OP 4.11 has been triggered. The rehabilitation works on a small segment of Chouf R4 section 3 will be executed in the proximity of the archeological site, Shheem Roman Temple.

The policy requires the project to include procedures for dealing with PCR which may be encountered unexpectedly during project implementation. In the case of Chouf, a PCR Management Plan will not be required especially that no major excavations are expected. Instead, a Chance Find Procedures would apply (see more details in Section 6.3.1.3).

OP 4.12 Involuntary Resettlement.

Despite that OP 4.12 was triggered by this project because minor realignments or othersmallscale construction may require land and could impact squatters or encroachers on governmentowned lands or otherwise result in the involuntary taking of land, in the case of Chouf, the design of roads under study did not implicate land acquisition. No involuntary resettlement or land acquisition will take place. In other words, the project will be implemented primarily within the existing "right of way" there will be no displaced persons by the project activities (this includes local and Syrian refugees). A Resettlement Policy Framework was accordingly prepared and disclosed on the CDR website: https://www.cdr.gov.lb/CDR/media/CDR/StudiesandReports/Roads%20and%20Employment/ <u>RPF.pdf</u>

2.4.2. Access to Information

This Policy governs the public accessibility of information in the Bank's possession. The World Bank allows access to any information in its possession that is not on a list of exceptions. This Policy is based on five principles:

- 1. Maximizing access to information;
- 2. Setting out a clear list of exceptions;
- 3. Safeguarding the deliberative process;
- 4. Providing clear procedures for making information available; and
- 5. Recognizing requesters' right to an appeals process.

2.4.3. Consultations and Disclosure Policy

Transparency is essential to building and maintaining communal dialogue, and increasing public awareness about the WBG's development role and mission. It is also critical for enhancing good governance, accountability, and development effectiveness.

Openness promotes engagement with stakeholders, which, in turn, improves the design and implementation of projects and policies, and strengthens development outcomes. In this context, a formal consultation process with the main municipalities took place during the preparation of this ESMP for Chouf Caza. A public participation meeting was held at the Union of Chouf Es Souayjani Municipalities on Thursday July 9, 2020. The number of attendees was 23 of which 9 were women. During the meeting, attendees were informed about the project objectives, the identified natural, economic, and social resources of importance in the area, the project's possible environmental and social risks, the planned mitigation measures and Grievance Redress Mechanism (GRM).

Finally, this ESMP will be disclosed on CDR's and concerned municipalities' website on the following link https://cdr-lebanon.com/en-US/Studies-and-reports/Roads-and-Employment.aspx.

2.4.4. <u>Useful Guidelines and Manuals</u>

This ESMP was based on Environment Health and Safety (EHS) Guidelines that are referred to in the WB's Environmental and Social Framework. The EHS Guidelines contain the performance levels and measures that are normally acceptable to the WB Group, and that are generally considered to be achievable.

The management plan must meet as well the

- WBG Environmental, Health and Safety (EHS) Guidelines.
- Disclosure Handbook.
- The World Bank Participation Sourcebook.
- Roads and the Environment. A Handbook. World Bank Technical Paper.
- Doing Better Business through Effective Public Consultation and Disclosure A good Practice Manual, issued by IFC.
- Good Practice note addressing Gender Based Violence in Investment Project Financing involving Major Civil Works.

2.5. Gap Analysis

The only national Decree 8633 in relation to social and environmental impact assessment does not impose any environmental study for road rehabilitation projects, however, WB guidelines impose conducting an ESMP for such projects.

Moreover, some of the WB's policies and emission limits are more stringent than those of the Lebanese Government. The Lebanese wastewater emission standards are, in general, less strict than WB standards, but stricter for ambient air quality and similar for noise. In this context, the stricter limits will prevail. Refer to the tables below.

|--|

	Pollutants	Lebanese Standards	WHO Standards
--	------------	--------------------	---------------

Geoflint s.a.r.l, Lebanon

Road and Employment Project (REP)

Republic of Lebanon - Council for Development and Reconstruction Dar Al Handasah Nazih Taleb & Partners

	Maximum Limit (µg/m ³)	Exposure duration	Maximum Limit (µg/m³)	Exposure duration	
	350	1 hr	500	10 mins	
Sulfur dioxide (SO ₂)	120	24 hrs	20	24 hrs	
	80	1 yr	-	-	
	200	1 hr	200	1 hr	
Nitrogen dioxide (NO2)	150	24 hrs	-	-	
	100	1 yr	40	1 yr	
$\mathbf{O}_{\mathrm{max}}(\mathbf{O})$	150	1 hr	-	-	
Ozone (O ₃)	100	8 hrs	100	8 hrs	
Carbon monoxide (CO)	30,000	1 hr	30,000	1 hr	
	10,000	8 hrs	10,000	8 hrs	
Total Suspended Particles	120	24 hrs	-	-	
	-	-	25	24 hrs	
PM _{2.5}	-	-	10	1 yr	
PM10	80	24 hrs	50	24 hrs	
Lead (Pb)	1	1 yr	0.5	1 yr	
Benzene	5 ppb	1 yr	1.7	1 yr	
Benzo[a]Pyrene (BaP)	-	-	0.00012	1 yr	
Arsenic (As)	-	-	0.0066	1 yr	
Cadmium (Cd)	-	-	0.005	1yr	
Nickel (Ni)	-	-	0.025	1 yr	

Table 2-9 Comparison of allowable noise level standards between Lebanese and WB standards

		limit for ambient noise levels dB(A)									
region type (receptor)	Day time (7 a.m 6 p.m.)	U	me (6 p.m 10 p.m.)	Night time (10 p.m 7 a.m.)						
(1000,001)	Lebanese standards	WB standards	Lebanese standards	WB standards	Lebanese standards	WB standards					
commercial an administrative area in town centers	55-65	70	50-60	70	45-55	70					

Geoflint s.a.r.l, Lebanon

Republic of Lebanon - Council for Development and Reconstruction Dar Al Handasah Nazih Taleb & Partners

residential areas with some construction sites or along a main road	50-60	55	45-55	55	40-50	45
urban residential areas	45-55	-	40-50	-	35-45	-
residential suburbs with slight traffic	40-50	55	35-45	55	30-40	45
industrial area	60-70	70	55-65	70	50-60	70
rural residential areas, public gardens and hospitals	35-45	-	30-40	-	25-35	-

Table 2-10 Comparison of allowable wastewater discharge levels standards between Lebanese and WB standards

	Wastewater Efflue	nt Pollutants	Threshold	d					
Parameters/pollutant	Lebanese require	nents		WB					
	Surface Water	Sewage Network	Sea Water	requirements					
рН	6 – 9	6-9	6-9	6-9					
BOD mg/l	25	125	25	30					
COD mg/l	125	500	125	125					
temperature Co	30	35	35	-					
Total nitrogen mg/l	30	60	30	10					
Total phosphorus mg/l	10	10	10	2					
Oil and grease mg/l	30	50	30	10					
Mercury mg/l	0.05	0.05	0.05	0.01					
Total suspended solids mg/l	60	600	60	50					

Road and Employment Project (REP) Republic of Lebanon - Council for Development and Reconstruction Dar Al Handasah Nazih Taleb & Partners

Total coliform bacteria (Most Probable Number/100 ml)	2000	_	2000	400
---	------	---	------	-----

2.6. International treaties and conventions

The main international treaties and conventions in relation to REP are listed in Table 2-11 and Table 2-12 below.

Table 2-11 International Treaties and Conventions in relation to REP.

Date	Convention/Agreement	Status	Relevance to Project			
	1992 United Nations Framework Convention on Climate Change.	Covered by Law No.	This project must control activities that release green-house gases such as emissions from			
1992				machineries used (most of which rely on fuel) and excavation activities, among others (refer to		
		August 1994.	section 5.3.1.3).			
	Rio de Janeiro Convention on	Covered by Law No.	This project should abide by this convention to avoid or control activities that may pose a threat on			
1992	Biological Diversity.	360 dated 11th	biodiversity at all levels, since improvement of roads sometimes leads, directly or indirectly, to the			
	Biological Diversity.	August 1994.	loss and degradation of natural habitats and biodiversity (refer to section 5.3.1.6).			

Table 2-12 Labors conventions

ILO Convention	Name	Entry into force	Ratification Date	Description	Relevance to Project
ILO no. 29	Convention Concerning Forced or Compulsory Labor	01/05/1932	25/06/1977	Its object and purpose are to suppress the use of forced labor in all its forms irrespective of the nature of the work or the sector of activity in which it may be performed. With some exceptions such as military service.	This project should abide by this convention to protect employees from being forced into any type of work activity that they do not want to engage in.
ILO no. 105	Abolition of Forced Labor Convention	17/01/1959	25/06/1977	Aims at the elimination of forced labor and cancels certain forms of forced labor still allowed under the Forced Labor Convention of 1930	This project should comply with the guidelines of this convention in order to protect employees from being forced into any type of work activity without their will.
ILO no. 111	Discrimination (Employment and Occupation) Convention	15/06/1960	25/06/1977	Enable legislation which prohibits all discrimination and exclusion on any basis including of race/color, sex, religion, political opinion, national or social origin in employment.	This project should abide by this convention to ensure a healthy environment between the employees and between the employer and employees in the work place by enforcing equality and respect between them.
ILO no. 122	Employment Policy Convention	09/07/1965	25/06/1977	Aim at ensuring that there is freedom of choice of employment and the fullest possible opportunity for each worker to qualify for, and to use his skills and endowments in, a job for which he is well suited, irrespective of race, color, sex, religion, political opinion, national extraction or social origin.	This project should comply with the guidelines of this convention to ensure that employees are given the right opportunities, based on their qualifications, irrespective of their origin, affiliations.
ILO no. 138	MinimumAgeConventionforAdmissiontoEmploymentandWork	19/06/1976	25/06/1977	It stipulates that States should progressively raise the minimum age to a level consistent with the fullest physical and mental development of young people. It establishes 15 as the minimum age for work in general and 18 as the minimum age for hazardous work.	This project should abide by this convention in order to abolish the employment of children below the specified minimum age.

Geoflint s.a.r.l, Lebanon

3. Description of the Proposed Project

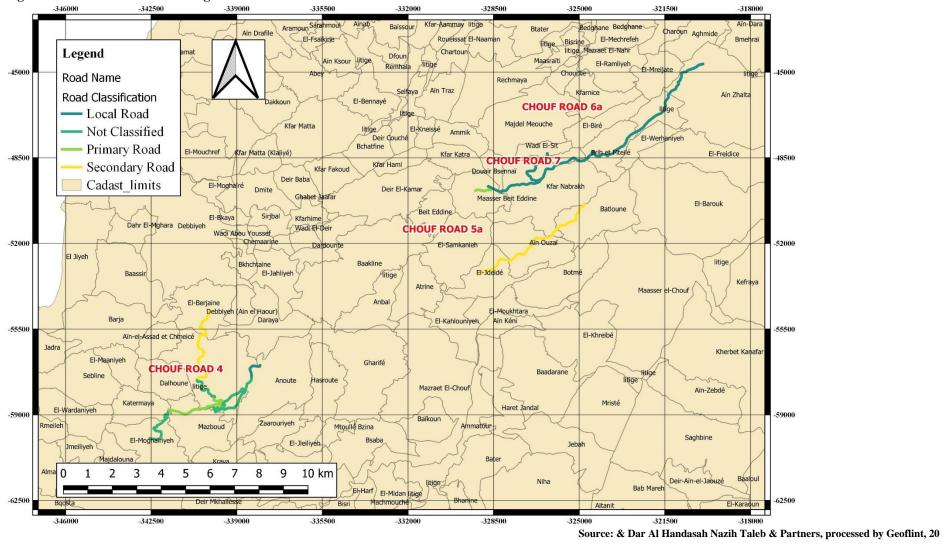
The first element of the REP includes the rehabilitation and maintenance of primary, secondary, and tertiary roads, including road safety and spot improvements.

Four roads with a total length of 37.65 km will be rehabilitated in Chouf caza, the subject of this report (Table 3-1). The land acquisition did not occur during the design of any road under study.

Caza	Road Code	Section	Cadastral Borders	Length (km)	Road Classification	
		1	El-Moghairiyeh – Mazboud – Chehime		Primary,	
	4	2	Chehime	16.80	Secondary, &	
		3	Chehime – El-Berjaine		Local	
Chouf	5a	One continuous alignment	Batloune – Kfar Nabrakh – Ain Ouzain – El- Jdeide	5.90	Secondary	
	ба	One continuous alignment	Ain Zhalta – Brih and Mteile – El-Fouara – Kfar Nabrakh – Maasser Beit Eddine	12.80 Local		
	7	One continuous alignment	Kfar Nabrakh – Wadi El-Sit	2.15	Local	

Table 3-1 Roads to be rehabilitated within Chouf Caza (refer to Figure 3-1 for road map classification)

Figure 3-1 Classification of road segments of Chouf roads



Geoflint s.a.r.l, Lebanon

3.1. Roads Location and Classification

3.1.1. <u>Chouf R4 (El-Moghairiyeh – Mazboud – Chehime – El-Berjaine)</u>

Chouf R4 is located in Chouf Caza and consists of three sections or alignments intersecting at Chehime that have a combined length of 16.80 km.

- Section 1 starts at El-Moghairiyeh (at 391 m), varies slightly in elevation, reaching its minimum of 349 m, and then ascends, passing through Mazboud, to reach its maximum elevation of 739 m at Chehime, where it ends at 716 m.
- Section 2 is located within Chehime where it starts at its minimum elevation of 478 m, ascends to reach its maximum elevation of 684, and ends shortly after at 671 m.
- Section 3 starts at Chehime (at 539 m), witnesses some slight variations in elevation to reach its maximum of 561 m, then follows a generally downward path, passing through El-Berjaine where it reaches its minimum elevation of 417 m before ending at 444 m shortly afterwards.

The road passes through urban areas and is classified as a primary road for 2.4 km, a secondary road for 4.5 km, and a local road for 1.5 km, with, where primary roads have a roadway width varying between 8 m and 10 m, secondary roads have a roadway width varying between 5 and 8 m, and local roads have a roadway width varying between 4 m and 6 m, as shown in Table 3-2. It should be noted that the remaining segments (8.4 km) in Chouf R4 are not officially classified by the government. Refer to Figure 3-1 for road classification and Figure 3-2 for the road alignment.

Table 5-2 American Association of State ringhway and Transportation Officials AASITTO 2016							
Classification	Width (m)						
International Roads	10-14						
Local Roads	4-6						
Primary Roads	8-10						
Primary Roads (highways)	10-14						
Secondary Roads	5-8						

Table 3-2 American Association of State Highway and Transportation Officials AASHTO 2018

3.1.2. Chouf R5a (Batloune – Kfar Nabrakh – Ain Ouzain – El-Jdeide)

Chouf R5a is located in Chouf Caza and consists of a single alignment with a total length of 5.90 km. It starts at Batloune (at 1,068 m), varies slightly in elevation to reach its maximum of 1,089 m, then descends, passing through Kfar Nabrakh and Ain Ouzain, until it ends in El-Jdeide at its minimum elevation of 916 m.

The road passes through urban and rural areas and is classified as a secondary road. Refer to Figure 3-1 for the road classification and Figure 3-3 for the road alignment.

3.1.3. <u>Chouf R6a (Ain Zhalta – Brih and Mteile – El-Fouara – Kfar Nabrakh –</u> <u>Maasser Beit Eddine)</u>

Chouf R6a is located in Chouf Caza and consists of a single alignment with a total length of 12.80 km. It starts at Ain Zhalta at its maximum elevation of 966 m, varies slightly in elevation as it passes through Brih and Mteile, then starts descending to reach El-Fouara at its minimum

elevation of 670 m. After that, it re-ascends, passing through Kfar Nabrakh and finally Maasser Beit Eddine where it reaches 889 m and ends at 862 m.

The road passes through urban and rural areas and is classified as a local road for the most part, with only a 300 m segment at its end (in Maasser Beit Eddine) being a primary road. Refer to Figure 3-1 for the road classification and Figure 3-4 for the road alignment.

3.1.4. Chouf R7 (Kfar Nabrakh – Wadi El-Sit)

Chouf R7 is located in Chouf Caza and consists of a single alignment with a total length of 2.15 km. It starts at Kfar Nabrakh at its maximum elevation of 703 m) and descends until it ends in Wadi El-Sit at its minimum elevation of 529 m.

The road passes through rural areas and is classified as a local road. Refer to Figure 3-1 for the road classification and Figure 3-4 for the road alignment.

3.2. Project Activities

During the execution of rehabilitation activities, roads will not be closed or shutdown. Works will be executed on the road right of way/passageway only and will not use or undermine any existing adjacent facilities. In addition, the rehabilitation activities will maintain a passing corridor within the alignment to grant access to nearby properties.

In case the works imply any temporary closure of the road, traffic will be secured by the project Contractor via alternative routes to reach relevant destinations. Detours and diversions were not included in the design. Therefore, before the execution of rehabilitation works, the Contractor, based on the schedule of works and if needed, will secure the access and traffic movement via other alternative routes and means in coordination with the related Municipality. Accordingly, all detours will be on existing alternative roads (public domain properties) and there is no need to use or rent some land to create the detour.

3.2.1. <u>Chouf R4</u>

The road cross sections and safety conditions assessment are provided in a separate technical report provided by the engineers (Dar Al Handasah Nazih Taleb).

In summary, a lack of safety barriers, edge curbs, masonry walls, and footwalls is observed throughout most of the road's length, with sections 1 and 3 requiring the most improvements. Section 2 requires only some masonry walls and edge curbs on most of its length. Moreover, the part of section 1 located between station 4+000 and station 6+500, along with the part of section 3 located between station 4+800 and station 6+800, has a critical road width. The improvement of the parts above mentioned requires widening the existing road. However, this project consists of rehabilitation works, which do not include widening activities.

As for pavement conditions, milling and overlay is required on the first 4 km of section 1 and most of section 3. Complete pavement reconstruction is required at the final segment of section 3. Section 2, on the other hand, has an acceptable pavement condition.

For relevant data regarding this road, refer to Table 3-3, Table 3-4, Table 3-5, and Figure 3-2.

Road and Employment Project (REP) Republic of Lebanon - Council for Development and Reconstruction Dar Al Handasah Nazih Taleb & Partners

Beg	End	Cadaster Location	Road Classification	Urban / Rural	Existin g Road Width (m)	Single / Dual Carriageway	Traveled Way Width (m)	Cross- Sections Assessment	Pavement Assessment	Road Safety Assessment
0+000	1+600	El- Moghairiyeh	-	Urban	5 – 7	Single	5-7	Critical width	Milling & Overlay and reconstructio n	Safety barriers, edge curbs, and masonry walls
1+600	2+400	El- Moghairiyeh	-	Urban	6-8	Single	6-8	Acceptable	Milling & Overlay and reconstructio n	Safety barriers, edge curbs, masonry walls, and footwalls
2+400	3+300	Mazboud	Primary	Urban	7-8	Single	7-8	Acceptable	Milling & Overlay	Safety barriers and edge curbs
3+300	4+000	Mazboud - Chehime	Primary	Urban	7-10	Single	7 – 10	Acceptable	Milling & Overlay	Safety barriers and edge curbs
4+000	5+400	Chehime	-	Urban	5.7	Single	5.7	Very critical width	Acceptable	Safety barriers, masonry walls, and footwalls
5+400	6+500	Chehime	-	Urban	4-5	Single	4-5	Very critical width	Acceptable	Safety barriers, guard rails, and masonry walls
6+500	7+400	Chehime	Local	Urban	11 - 12	Single	11 – 12	Acceptable	Acceptable	Safety barriers and edge curbs
7+400	8+000	Chehime	Local	Urban	6	Single	6	Acceptable	Acceptable	Safety barriers

 Table 3-3 Existing road condition survey – Chouf R4 section 1

Source: Dar Al Handasah Nazih Taleb & Partners

Table 3-4 Existing road condition survey – Chouf R4 section 2

Beg	End	Cadaster Location	Road Classification	Urban / Rural	Existin g Road Width (m)	Single / Dual Carriageway	Traveled Way Width (m)	Cross- Sections Assessment	Pavement Assessment	Road Safety Assessment
0+000	0+600	Chehime	-	Urban	8-9	Single	8	Acceptable	Acceptable	Marking and signage improvements

Geoflint s.a.r.l, Lebanon

0+600	2+400	Chehime	-	Urban	10	Single	7	Acceptable	Acceptable	Masonry walls and edge curbs
-------	-------	---------	---	-------	----	--------	---	------------	------------	------------------------------

Source: Dar Al Handasah Nazih Taleb & Partners

Table 3-5 Existing road condition survey – Chouf R4 section 3

Beg	End	Cadaster Location	Road Classification	Urban / Rural	Existin g Road Width (m)	Single / Dual Carriageway	Traveled Way Width (m)	Cross- Sections Assessment	Pavement Assessment	Road Safety Assessment
0+000	0+800	Chehime	Primary	Urban	≈10	Single	6	Acceptable	Acceptable	Marking and signage improvements
0+800	2+000	Chehime	-	Urban	≈8	Single	6	Acceptable	Milling & Overlay	Safety barriers
2+000	3+100	Chehime	Secondary	Urban	≈10	Single	6	Acceptable	Milling & Overlay	Safety barriers, edge curbs, and guard rails
3+100	4+000	Chehime	Secondary	Urban	6 – 7	Single	6-7	Acceptable	Acceptable	Safety barriers, edge curbs, and masonry walls
4+000	4+800	Chehime	Secondary	Urban	7 - 8	Single	7-8	Acceptable	Milling & Overlay	Safety barriers and masonry walls
4+800	5+600	El-Berjaine	Secondary	Urban	5.5 – 6	Single	5.5	Critical width	Reconstructi on	Safety barriers, edge curbs, and masonry walls
5+600	6+500	El-Berjaine	Secondary	Urban	4 – 5	Single	4 – 5	Critical width	Reconstructi on	Safety barriers, edge curbs, and masonry walls

Source: Dar Al Handasah Nazih Taleb & Partners

Road and Employment Project (REP) Republic of Lebanon - Council for Development and Reconstruction Dar Al Handasah Nazih Taleb & Partners

Come and the second second Chouf R4 S1 Beg End Legend 0+000 1+600 M&O - R.C. - E.C. - M.W. - S.B. - Lighting Rehab Chouf R4 S1 stations M&O - R.C. - Drainage Covering - E.C. -1+600 2+400 Chouf R4 S2 stations S.B. - F. W. - M.W. Lighting Rehab & addition • M&O - Drainage Covering - E.C. -Chouf R4 S3 stations 2+400 3+300 S.B. - Lighting Rehab. Chouf - Road 4 - Section 1 3+300 4+000 M&O - E.C. - S.B. - Lighting Rehab. Chouf - Road 4 - Section 2 4+000 5+400 S.B. - M.W. - F.W. - Lighting Rehab Chouf - Road 4 - Section 3 5+400 6+500 S.B. - S.R. - M.W. - Lighting Rehab Cadast_limits 6+500 7+400 E.C. - S.B. - Lighting Rehab 7+400 8+090 Drainage covering - S.B. - Lighting Rehab Beg End Chouf R4 S2 0+000 0+600 Lighting Rehab. 0+600 2+400 M.W. - E.C. - Lighting Rehab + addition Beg End Chouf R4 S3 0+000 0+800 Lighting Rehab. 0+800 2+000 M&O - S.B. - Lighting Rehab. 2+400 67500 2+000 3+100 M&O - E.C. - S.B. - S.R. - Lighting Rehab. 3+100 4+000 F.W. - E.C. - S.B. - M.W. -Drainage covering - Lighting Rehab. 4+000 4+800 M&O - M.W. - S.B. - Lighting Rehab. 4+800 5+600 R.C. - S.B. - M.W. - E.C. - Lighting Rehab. 5+600 6+528 R.C. - S.B. - M.W. - E.C. - Lighting Rehab. Abbreviation Description P.R.C. Pavement Reconstruction M&0 Milling & Overlay 0 Overlay E.C. Edge Curb Construction S.B. Safety Barrier Construction Retaining Wall Construction R.W. 3 km 1 2 F.W. Foot Wall Construction Scale: C.C.C. Covered Concrete Channel Installation SR Steel Guard Rail

Figure 3-2 Work stations with road rehabilitation activities along Chouf R4 alignments

Source: Geoflint s.a.r.l. & Dar Al Handasah Nazih Taleb & Partners, 2020

3.2.2. <u>Chouf R5a</u>

In summary, a lack of safety barriers and edge curbs, with an occasional lack in footwalls, is observed, mainly between station 0+000 and station 4+800. The absence of signing and marking all over the road is well noticed. Lighting rehabilitation is also required all throughout. Drainage rehabilitation is needed on most of the road, barring the final 1.2 km segment.

As for pavement condition, milling and overlay is required throughout most of the road's length, barring the sections between 1+700 and 3+000 and between 4+400 and 4+800, which are in acceptable condition.

For relevant data regarding this road, refer to Table 3-6 and Figure 3-3.

Road and Employment Project (REP)

Republic of Lebanon - Council for Development and Reconstruction Dar Al Handasah Nazih Taleb & Partners

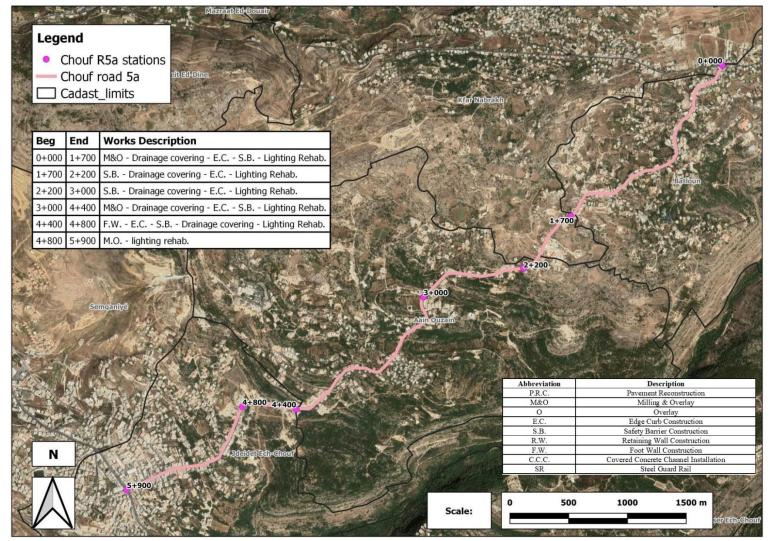
Beginning	End	Cadaster Location	Road Classification	Urban / Rural	Existing Road Width (m)	Single / Dual Carriageway	Traveled Way Width (m)	Cross- Sections Assessment	Pavement Assessment		Road Safety Assessment
0+000	1+700	Batloune	Secondary	Urban	6-7	Single	6-7	Acceptable	Milling d Overlay	£	Safety barriers and edge curbs
1+700	2+200	Kfar Nabrakh	Secondary	Rural	6 – 7	Single	6-7	Acceptable	Acceptable		Safety barriers and edge curbs
2+200	3+000	Ain Ouzain	Secondary	Urban	≈7	Single	≈7	Acceptable	Acceptable		Safety barriers and edge curbs
3+000	4+400	Ain Ouzain	Secondary	Urban	6-7.5	Single	6-7.5	Acceptable	Milling & Overlay	£	Safety barriers and edge curbs
4+400	4+800	Ain Ouzain	Secondary	Rural	6 – 7	Single	6-7	Acceptable	Acceptable		Safety barriers, edge curbs, and footwalls
4+800	6+000	El-Jdeide	Secondary	Urban (commercial street)	≈7.5	Single	≈7.5	Acceptable	Milling d Overlay	&	Signage and marking improvements

Table 3-6 Existing road condition survey – Chouf R5a

Source: Dar Al Handasah Nazih Taleb & Partners

Road and Employment Project (REP) Republic of Lebanon - Council for Development and Reconstruction Dar Al Handasah Nazih Taleb & Partners





Source: Geoflint s.a.r.l. & Dar Al Handasah Nazih Taleb & Partners, 2020

3.2.3. Chouf R6a

In summary, the sight distance in the horizontal alignment is not respected at some curve locations, mainly between station 0+000 and station 7+100. A lack of safety barriers is observed along the road and the need to provide new retaining walls, footwalls, edge curbs and guard rails on several segments of the road is urgent. The absence of signing and marking all over the road is well noticed. Lighting rehabilitation is required on most of the road as well, along with additions necessary on the segments between 0+000 and 4+300 and between 8+400 and 12+500. Drainage improvements are only required on few segments.

As for pavement condition, milling and overlay is required on most of the road's length, barring the segment between 4+300 and 8+400, which is in acceptable condition, and some parts of the section between 2+100 and 4+300, which need pavement reconstruction.

For relevant data regarding this road, refer to Table 3-7 and Figure 3-4.

Road and Employment Project (REP)

Republic of Lebanon - Council for Development and Reconstruction Dar Al Handasah Nazih Taleb & Partners

Beginning	End	Cadaster Location	Road Classification	Urban / Rural	Existing Road Width (m)	Single / Dual Carriageway	Traveled Way Width (m)	Cross- Sections Assessment	Pavement Assessment	Road Safety Assessment
0+000	2+100	Ain Zhalta	Local	Rural	4 – 5	Single	4-5	Critical width	Milling & Overlay	Safety barriers, retaining walls, and edge curbs
2+100	4+300	Brih et Mteile	Local	Rural	4 – 5	Single	4-5	Critical width	Milling & Overlay and reconstruction	Safety barriers and footwalls
4+300	5+100	Brih et Mteile	Local	Rural	4-5	Single	4-5	Critical width	Acceptable	Safety barriers and guard rails
5+100	7+100	Brih et Mteile	Local	Urban	6 – 7	Single	6 – 7	Critical width at 5+700	Acceptable	Safety barriers and edge curbs
7+100	7+500	Kfar Nabrakh	Local	Urban	4.7 – 7	Single	4.7 – 7	Critical width at some locations	Acceptable	Edge curbs
7+500	8+400	El- Fouara	Local	Urban	6 – 7	Single	6-7	Acceptable	Acceptable	Safety barriers and guard rails
8+400	11+200	Kfar Nabrakh	Local	Rural	6 – 7	Single	6-7	Critical width	Milling & Overlay	Safety barriers, footwalls, and edge curbs
11+200	11+900	Maasser Beit Eddine	Local	Rural	4.5 - 5.5	Single	4.5 - 5.5	Critical width	Milling & Overlay	Safety barriers
11+900	12+500	Maasser Beit Eddine	Local	Urban	5 - 5.5	Single	5 – 5.5	Critical width	Milling & Overlay	Safety barriers
12+500	12+800	Maasser Beit Eddine	Primary	Urban	8	Single	8	Acceptable	Acceptable	Safety barriers

Table 3-7 Existing road condition survey – Chouf R6a

Source: Dar Al Handasah Nazih Taleb & Partners

Road and Employment Project (REP) Republic of Lebanon - Council for Development and Reconstruction Dar Al Handasah Nazih Taleb & Partners

Legend Chouf R7 stations tEneNah Chouf R6a stations - Chouf road 7 - Chouf road 6a Cadast_limits Chouf R6a Beg End M&O (w. parts no works) - Drainage Installation -0+000 2 + 1002+100 S.B. - R.W. - E.C. - Lighting addition M&O + R.C. (w. parts no works) - F.W. -2 + 1004+300 S.B. - Lighting addition 4+300 5 + 100S.B. - S.R. - Lighting Rehab. 5 + 1007+100 E.C. - S.B. - Lighting Rehab. 7+100 7+500 E.C. - Lighting Rehab. 7+500 S.B. - S.R. - Lighting Rehab. 8+400 M&O - F.W. - E.C. - S.B. - drainage cover - Lighting add. 8+400 11 + 200Beg End Chouf R7 5+100 R.C. - Drainage Installation 0+0002+140S.B. - M.W. - Lighting Rehab. 2+140 alar 7+100 Abbreviation Description P.R.C. Pavement Reconstruction **+500** Milling & Overlay M&0 0 Overlay E.C. Edge Curb Construction S.B. Safety Barrier Construction 0 ± 000 R.W. Retaining Wall Construction FW Foot Wall Construction C.C.C. Covered Concrete Channel Installation SR Steel Guard Rail 12+700 12+500 2 3 km Scale:

Figure 3-4 Work stations with road rehabilitation activities along Chouf R6a and Chouf R7 alignments

Source: Geoflint s.a.r.l. & Dar Al Handasah Nazih Taleb & Partners, 2020

3.2.4. Chouf R7

In summary, the sight distance in the horizontal alignment is not respected at some curve locations. A lack of safety barriers and masonry walls is observed along the road. The absence of signing and marking, the need for drainage installations, and the need for lighting rehabilitation all over the road are well noticed.

As for pavement condition, pavement reconstruction is required throughout the road's length.

For relevant data regarding this road, refer to Table 3-8 and Figure 3-4.

Road and Employment Project (REP)

Republic of Lebanon - Council for Development and Reconstruction Dar Al Handasah Nazih Taleb & Partners

Table 3-8 Existing road condition survey – Chouf R7

Beginning	End	Cadaster Location	Road Classification	Urban / Rural	Existing Road Width (m)	Single / Dual Carriageway	Traveled Way Width (m)	Cross- Sections Assessment	Pavement Assessment	Road Safety Assessment
0+000	2+150	Kfar Nabrakh – Wadi El- Sit	Local	Rural	4 – 5	Single	4 – 5	Critical width	Reconstruction	Safety barriers and masonry walls

Source: Dar Al Handasah Nazih Taleb & Partners

3.3. Contractor's Equipment and Materials

The contactor's equipment needed for the rehabilitation activities are presented in Table 3-9. The quantities of raw materials to be used during the rehabilitation phase are presented in Table 3-10).

Contractor's Equipment						
Description	No					
Excavator	3					
Shovel	1					
Bob cat	2					
Pick-up	2					
Truck	3					
Water tank	1					
Steel roller	2					
Conc. transit mixer	1					
Asphalt cutter	1					
4x4 Vehicles	2					
Vehicles	3					
Plate compactor	3					
Asphalt Paver	1					
Jack Hammer	2					

Table 3-10 Quantities of main materials to be used during the whole period of the rehabilitation works

Material	Unit	Quantity
Sub-base and base Course	m ³	28,062
Bituminous Material	m ³	51,672
Reinforced Concrete	m ³	6,870
Clearing and Grubbing	m ²	53,592
Lighting Columns	Number	46
Lighting Brackets	Number	29

3.4. Site Rehabilitation Staffing

It is estimated that rehabilitation works for Chouf roads will require a total of 18 months (with 12 months defects liability period subsequent to end of works). Moreover, around 193 workers will be involved in rehabilitation activities. These workers must be hired preferably from the surrounding local communities (including Syrian laborers that reside in the concerned project areas) (Table 3-11)

Contractor's Personnel								
Project Manager	1							
Civil Engineer	4							
Surveyor	4							
Foreman	4							
Watchman	4							
Skilled labor	35							
Labor	87							
Steel fixer	10							

Table 3-11 Contractor's Personnel

Carpenter	10
Operator	30
Office boy	4
Total	193

3.5. Site Facilities & Infrastructure

The Project site will not include any facilities on-site including site offices for Engineers and for the Contractor, laborers camps, lodging on site, containers, power generators and repair garages.

During the work implementation, the Contractor will have to rent a flat located in the Project area to serve as a Project Offices. These offices will be used by the Contractor Engineers, technical skilled workers and Supervising Consultants. The flat will be equipped with toilet, kitchen (including drinking water and appliances), lockers and other supplies needed for the daily administrative activities. It might also serve as a meeting point for all Project workers at the start and end of their shifts.

The work implementation will also require unskilled workers (laborers) needed to perform earthworks on-site. The Contractor will be encouraged to hire laborers from the local community living in the Project area. However, in case required labors are not available in the area, theremay be potential labour influx, : although this will be kept to a minimum to the extent possible to encourage local hires. During working hours, laborers will be entitled with a one-hour break on-site. Usually, every laborer brings from home his own food and drinking water. The on-site rest point will be decided by the Contractor at the time of works.

The Contractor will have to service the on-site with portable cabin toilet. The porta cabin will be mobile and its placement depends on the length of the work zone. Accordingly, the Contractor will have to move it based on the progress of rehabilitation works. The Contractor should link the porta cabin toilet to the existing wastewater network. In case the network is not available within the work zone, the Contractor will need to link it to a polyethylene storage tank and the Supervising Consultant shall inspect it on a regular basis and ensure the application of proper mitigation measures.

For vehicles and equipment, the Contractor will have to rent a land within the Project area. This land should be fenced and used for parking purpose only. The Contractor shall not perform any repair on site and is obliged to execute vehicles and equipment maintenance in a repair shop preferably located within the Project area.

4. Description of the Environment and Social Context

The environmental and social baseline assessment is a key component in any ESMP study. This assessment will grant an initial assessment of all existing phenomena and conditions in the study area and within the area of influence before the implementation of the project. The aim is to identify key environmental and social issues/impacts that need to be mitigated and monitored during project implementation.

4.1. Physical Environment

4.1.1. <u>Topography</u>

Roads under consideration are Chouf R4 (El-Moghairiyeh – Mazboud – Chehime – El-Berjaine), R5a (Batloune – Kfar Nabrakh – Ain Ouzain – El-Jdeide), R6a (Ain Zhalta – Brih and Mteile – El-Fouara – Kfar Nabrakh – Maasser Beit Eddine), and R7 (Kfar Nabrakh – Wadi El-Sit) located in Chouf caza. The variation in mean sea level elevations of the vertical alignments are shown in Table 4-1 and the elevation contour lines are shown successively in Figure A until Figure F (in Annex 1).

Road	Cadastral	area name	Altitude approximate range (m)	Mean Elevation (m)	
	Section 1	El-Moghairiyeh – Mazboud – Chehime			
Chouf R4	Section 2	Chehime	349 - 739	527	
	Section 3	Chehime – El-Berjaine			
Chouf R5a	Batloune – Jdeide	Kfar Nabrakh – Ain Ouzain – El-	916 - 1,089	1,017	
Chouf R6a		– Brih and Mteile – El-Fouara – kh – Maasser Beit Eddine	670 - 966	838	
Chouf R7	Kfar Nabra	kh – Wadi El-Sit	529-703	618	

Table 4-1 Mean sea level elevations of Chouf roads

4.1.2. <u>Geology</u>

The geology of the studied roads was investigated for outcropping formations, subsurface stratigraphy, structure (faults, folds, seismic, etc.), hydrogeology (groundwater and sea water intrusions) and hydrology (surface water).

The outcropping lithological formations in and around the study area of Chouf roads belong to the Quaternary and Cretaceous geological time period (refer to Figure G until Figure L shown successively in Annex 1)

Chouf R4

This road crosses formations C4 and C6.

Chouf R5a

This road crosses formations C3 and C4.

Chouf R6a

This road crosses formations Qe, C1, and C2a.

Chouf R7

This road crosses formations Qe and C1.

All of the above-mentioned formations are described in detail in Table 4-2.

Geology	Name	Description
C1	Chouf Sandstone (Grés de Base), Neocomian- Barremian	Varicoloured, cross bedded Sandstone with inter-beds of shale; contains heavy minerals; color depends upon percentage of hematite and presence of volcanics giving purplish colour; Sand is sometimes white; contains coal seams and traces of brittle amber. This formation can reach 300 meter in thickness.
C2a1	Abey Formation, Lower Aptian	Clastic: mixture of clay, sand and calcareous material in varying proportions forming clay, sandy clay, marl, marly limestone etc. The calcareous material may be slightly to moderately indurated. Where marl prevails, its fresh color is bluish, weathering to creamish brown. This formation can reach 125 meter in thickness.
C _{2a2}	Mdeirej Limestone, Lower Aptian	Karstic, massive marine depositional environment Limestone forming a prominent cliff, which often used as a marker bed. Transition with the Abey Formation consists of three layers of green clay intercalating limestone. This formation is outcropping to the East of the site and it can reach 45 meter in thickness.
C ₃	Hammana Formation, Albian	Green Marl (containing glauconite) intercalated with thick layers of marly Limestone forming cliffs 3 - 4 m in height; may contain some thin sand layers in the lower part of the formation. This formation can reach 150 meter in thickness.
C4	Sannine Limestone, of Cenemonain age	 (C₄); this unit is divided into three subunits: C_{4a}: Dolomitic Limestone, within this formation, geodes of different sizes filled or voided can be recorded. Thickness of this unit is about 300 meters. C_{4b}: Bluish marl and shale containing crystals of quartz, chert nodules and bands form. Thickness of this unit is about 100 meters. C_{4c}: Limestone and dolomitic limestone white to brown in color. Limestone is highly karstified. Thickness of this unit is about 300 meters.
C ₆	Chekka Marl	Consists of Chalky marl, chalky marly limestone, and sometimes siliceous limestone, thin to medium bedded, highly jointed. This layer has a thickness ranging between 100m to 500m.
Qe	Eboulis Quaternary formation belonging to the Quaternary age	This formation can reach a thickness of 100 m and typically consists of sandy beaches, detrital LS, conglomerates, volcanic coastal or alluvial deposits

 Table 4-2 Geological outcrops exposed along Chouf roads

Source: Dubertret, (1945)

4.1.3. <u>Hydrogeology</u>

Geological units can be defined as aquifer or aquiclude in terms of storing and transmitting water, and these types depend on the geological environment in which they occur.

An aquifer can be a subsurface rock or sediment unit that is porous and permeable, high enough that it stores and transmits useful quantities of water. Aquifers are divided into the following categories:

- > Confined: overlain by an impermeable rock unit,
- Unconfined: that is not overlain by an -impermeable rock unit, where the water in this aquifer is under atmospheric pressure and is recharged by precipitation that falls on the land surface directly above the aquifer,
- or Semi-confined: partially confined, or overlain, by gravel, sand, silt or soil layers of low permeability through which recharge and discharge can still occur.

Aquiclude is a geological formation which, although porous and capable of absorbing water, does not permit its movement at rates sufficient to furnish an appreciable supply for a well or spring. Alternatively, it could be an impermeable body of rock or stratum of sediment that acts as a barrier to the flow of groundwater.

The study area of Chouf caza roads is characterized by the presence of aquifer, aquiclude and open semi-aquifers within the various formations:

- Aquifers in the area are Sannine Limestone (C₄), Mdeirej Limestone, and Lower Aptian (C_{2a2}). The limestone formation forms a main part to the study area and is the most important karstic system in the study area characterized by a significant amount of groundwater flowing in channels, faults and fractures. These fractures include solution joints, solution pits, lapiaz, grooves and sinkholes. Cavities in the rocks are often filled with calcite and cave deposits.
- Aquicludes formations along the area are the Hammana Formation, Albian (C₃), Chekka Marl (C6), and Quaternary (Q) formation. These deposits constitute an aquiclude due to the presence of marls and marlstones with low hydraulic conductivity. However, low to medium discharge springs are present in this formation.
- Semi-Aquifers in the area are the Chouf Sandstone (C₁), Abey Formation, Lower Aptian (C_{2a1}) and Hammana Formation, and Upper Aptian (C_{2b}), which is composed of sand, with very high permeability, and clay, with low permeability are present within these deposits. In relation to permeability and porosity, there are no important fractures or joints within these formations, which is why they are classified as a semi-aquifer.

(1)Chouf R4

Section 1 of this road is in close proximity to Iklim El Kharoub (IEK) river at stations 4+000 and 6+500 (<100m away to the north). Section 2 runs parallel to IEK river at a distance less than 50m and also crosses the river before station 2+400. Section 3 crosses IEK river at three different locations neighboring stations 0+600, 3+000, and 6+500. Chouf road 4 does not encounter any surface winter channels. Discharge of solid waste or wastewater at the mentioned locations is prohibited.

Moreover, the whole road falls on a highly karstified formation (cretaceous aquifer), which is known for high transmissivity and permeability values and a shallow/extended water table. Therefore, accidental discharge of wastewater or solid waste can easily infiltrate the subsurface. Refer to Figure M, Figure N, Figure O, and Table 4-3.

Chouf R5a

The following road encounters a number of winter drainage channels, that lead downstream to Awali river (<400m to the south) (shown in Figure P), moreover, the road crosses surface winter drainage channels that discharge into the river. Discharge of road rehabilitation waste is prohibited near the crossings.

Apart from water body crossings, the road falls mainly on a cretaceous aquiferous formation with karstified limestone leading to high permeability and transmissivity, hence increasing likelihood and magnitude of groundwater contamination is spillages were to occur accidentally.

Chouf R6a

This road falls mostly on a quaternary (eboulis) formation with a semi-aquifer which is characterized by a poor to weak transmissivity. This formation pertains a low permeability and a typically discontinuous to local water table. The latter characteristics limit the possibility of groundwater contamination if any accidental spills occurred.

However, with respect to the surface water, this road crosses several winter channels that carry the water downstream to the Awali and Damour rivers, south and north of the road respectively. In addition, the road intersects with Damour at the beginning (station 0+000). Refer to Figure Q and Table 4-3.

Chouf R7

Similar to Chouf R6a, the road falls on a quaternary formation with characteristics that reduce likelihood of subsurface or groundwater contamination. In terms of the surface water quality, the road intersects with Damour river before station 2+140 and crosses at least two winter drainage streams at stations 0+000 that lead to the downstream Awali river to the south. Refer to Figure R and Table 4-3.

Summary

In terms of the <u>subsurface</u>, Chouf R4 and R5a rehabilitation works pose high risk of contamination, given that 1) the underlying geological formations host major water aquifers and 2) the exposed geological layers have both high permeability and transmissivity increasing the risk of spill infiltration or spread into the groundwater. Chouf R6a and R7, do not pose risk to groundwater contamination given that the subsurface formations are not rich in water. Moreover, the surrounding area for all Chouf roads witnesses a number of surface water bodies, knowing that the roads intersect with 1) IEK, Awali, and Damour rivers at different locations, 2) with numerous winter channels that lead to these rivers, and 3) witness spring activity near Chouf R6a. In this context, any accidental spillages to open ground shall be controlled to avoid adverse impacts on perennial river and ground water quality.

Geology Class	UND	DERGROUND HEETS OF WATER	LITHO	LOGIE	AGE	FLOWS OF the SOURCES I/sec.	Permeability	PROBABLE INSTANTANEOUS FLOWS OF THE WORKS L/sec.	Transmissivity m²/sec
2	2 Wide and rich watertable		Limestone regularly bedding Thickness: 800 to 1000 m.		Cretaceous Cenomanian- Turonian	<100 100-1000 >1000	High	>100	$10^{-2} \le T \le 1$ Generally high
10	SNOIS	Local or	Sandstone ' : 150 to		Cretaceous Basic sandstone	<10	Low	<10	$10^{-5} \le T \le 10^{-4}$ Poor with weak
11	IN POROUS FORMATIONS	discontinuous water table	Detachments gravel slopes and mud flows. Thickness: variable		Quaternary	_	Low	<10	Poor with weak
16	16 AREAS GENERALLY WITHOUT WATER TABLE OR A VERY LOCAL WATER TABLE		Alternations o limestone be Thickness: 30	ds and marl	Cretaceous Aptian_Albian	<5 (Sources intermittent)	Very Low	<5	Weak with very weak
	Road (C	Chouf)	_			Geology	Class		
			2	10	11	16			
	R4		X					The roads lie on the fo	ollowing geology
	R5a		X	X	v	X		- classes	
	R6a R7			X	x	X			

Table 4-3 Legend of the hydrogeology maps shown successively in Figure M until Figure R (in Annex 1)

4.1.4. <u>Climate and Meteorology</u>

The climate and meteorological parameters play a vital role in transport and dispersion of pollutants in the atmosphere. Thus, the collection and analysis of meteorological information, including primarily precipitation, ambient temperature, wind direction and speed, are essential data for adequately assessing environmental impacts. The most significant meteorological parameters that influence the direct environmental impacts at the proposed project are: wind due to its ability to carry dust and odors to nearby communities; and precipitation due to its ability to enhance the infiltration of accidental spills and contaminated rehabilitation wastewater within the area depending on site operation procedures. Meteorological data are obtained either from the closest available stations and whenever not available satellite data are used and referenced in the text.

(1)Chouf R4

Precipitation rates

Precipitation in the summer season between the month of June and September are negligible (~ 7 mm) along the road (Figure S in Annex 1). The highest precipitation is recorded in January with an average value of 192 mm and the total annual precipitation is approximately 893 mm.

Temperature (Land Surface)

The hottest month in the area is August (31 $^{\circ}$ C) and coldest month is January (7.7 $^{\circ}$ C). Fluctuations in the temperature values are shown in Figure T (in Annex 1).

(2)Chouf R5a

Precipitation Rates

Precipitation in the summer season between the month of June and September are negligible (~6 mm) along the road (Figure U in Annex 1). The highest precipitation is recorded in January with an average value of 202 mm and the total annual precipitation is 922 mm.

Temperature (Land Surface)

The hottest month in the area is August (29.8 °C) and coldest month is January (3.1 °C). Fluctuations in the temperature values are shown in Figure V (in Annex 1).

(1)Chouf R6a and 7

Precipitation Rates

Precipitation in the summer season between the month of June and September are negligible (~6 mm) along the road (Figure W in Annex 1). The highest precipitation is recorded in January with an average value of 197 mm and the total annual precipitation is 921 mm.

Temperature (Land Surface)

The hottest month in the area is August (30.1 °C) and coldest months are January and December (3.2 °C). Fluctuations in the temperature values are shown in Figure X (in Annex 1).

Wind Records

This report will use freely publicly available modelled or prognostic data provided by meteoblue. Meteoblue is a prognostic climate model that has more than 220 million data points and a resolution of 30 arc seconds, with a spatial resolution of maximum 30 km, and has been collecting climate data from the year 1982 until 2012 (30-year period).

In this context, with reference to Figure Y, dominant wind in the area blows from the West, with speeds varying between 0 km/h and 19 km/h.

4.1.5. Air quality and Noise

Air Quality

Air quality is an essential component in assessing social wellbeing and health status of a community. Developing baseline information will help in comparing the impacts of the project relative to the existing conditions. Ambient air quality data was gathered from the UNDP project "Air quality assessment in an East Mediterranean country: the case of Lebanon" which is based at the Ministry of Environment. The UNDP/MoE monitors the criteria pollutants: Particulate Matter (PM), Ozone (O₃), Carbon monoxide (CO), Nitrogen dioxide (NO₂), Sulfur dioxide (SO₂) which are recognized by national and international organizations as good indicators of anthropogenic emissions.



Figure 4-1 Air quality cells for Chouf R4 falling in cells 1, 2, and 3.

Source: MoE, 2019

Table 4-4 Ambient air quality in µg/m ³ for Chouf R4

Table 4-4 Amblent an quanty in µg/m for Chour K4								
Cell ID	NO ₂	O 3	PM10	PM _{2.5}	SO ₂	CO		
		1	1		1			

1	26.317	77.777	23.804	20.577	19.369	461.685
2	27.988	76.212	26.069	20.836	18.934	494.340
3	20.246	82.568	22.115	18.666	15.192	396.578
Lebanese Ambient Air Quality standards, Decision 52/1	100	100	80	-	80	10,000
NAAQS, EPA	107.6	147.7	150	35	84.6	11,070
Exposure Duration	1 year	8 hours	24 hours	24 hours	1 year	8 hours





Source: MoE, 2019

Table 4-5 Ambient air o	mality in ug/m ³	for of Chouf R5a (cells 3.4.5). R6a (ce	ells 1,2,3,4), and R7 (cell 3)
Table 4-5 minutent and	$\mu_{\rm am}$ $\mu_{\rm S}$ $\mu_{\rm S}$	IOI OI CHOUI INSA (ccns 5,4,5), noa (cc	113 1,2,3,4), and K7 (ccn 3)

Cell ID	NO ₂	O3	PM10	PM _{2.5}	SO ₂	СО
1	22.240	81.409	20.190	17.866	14.314	486.351
2	20.082	81.005	18.799	16.659	12.381	437.345
3	20.354	82.538	20.693	18.174	14.406	394.818
4	15.522	85.932	18.596	16.309	11.301	354.509
5	16.000	86.189	19.517	17.030	12.236	337.733
Lebanese Ambient Air Quality standards, Decision 52/1	100	100	80	-	80	10,000
NAAQS, EPA	107.6	147.7	150	35	84.6	11,070
Exposure Duration	1 year	8 hours	24 hours	24 hours	1 year	8 hours

Concentrations of chosen criteria pollutants presented in Table 4-4 and Table 4-5 show that ambient air quality concentrations along Chouf roads are compliant with the national guidelines (Decision 52/1) and the international USEPA National Ambient Air Quality Standards (NAAQS) standards.

<u>Noise</u>

Noise levels were measured at each of the road sections using a handheld decibel meter. The meter used is of type Nady DSM-1X Specs having an accuracy of ± 1.4 dB with a frequency range of 31.5 to 8,000 Hz.

Measurements were taken by Dar Al Handasah Nazih Taleb during their visual survey site visit assessment.

Chouf R4

Results are reported in Table A (in Annex 1), showing minimum, equivalent continuous Aweighted sound level, maximum, allowable noise level according to Lebanese guidelines, and date and time of acquisition per road work station. Measured sound exposure levels varied from as low as 38.5 decibels (dB) to as high as 87.3 (dB), where the equivalent continuous noise level (L_{eq}) varied between 53.1 (dB) and 73.6 (dB) along the whole road section. The road has an average L_{eq} of 61.7 (dB).

A study done in 2004 aimed at comparing magnitudes of different sound pressure values (dB) with the noise generated from an ordinary conversation (refer to Table E in Annex 1). In this context, on average, a person walking along Chouf R4 will experience an average sound magnitude of 61.7 (dB), which is equivalent to the sound pressure generated by an ordinary conversation.

Chouf R5a

Similar to the above, measured sound exposure levels (Table B in Annex 1) varied from as low as 40.1 decibels (dB) to as high as 80.4 (dB), where the equivalent continuous noise level (L_{eq}) has an average of 60.9 (dB).

Similarly, with reference to Table E (in Annex 1), a person walking along Chouf R5a will experience a sound magnitude of 60.9 (dB), which is approximately equivalent to the sound generated by an ordinary conversation.

Chouf R6a

Similar to the above, measured sound exposure levels (Table C in Annex 1) varied from as low as 36.7 decibels (dB) to as high as 79.8 (dB), where the equivalent continuous noise level (L_{eq}) has an average of 57.1 (dB).

Similarly, with reference to Table E (in Annex 1), a person walking along Chouf R6a will experience a sound magnitude of 57.1 (dB), which is approximately equivalent to the sound generated by an ordinary conversation. *Chouf R7*

Similar to the above, measured sound exposure levels (Table D in Annex 1) varied from as low as 42.3 decibels (dB) to as high as 73.8 (dB), where the equivalent continuous noise level (L_{eq}) has an average of 57.9 (dB).

Similarly, with reference to Table E (in Annex 1), a person walking along Chouf R7 will experience a sound magnitude of 57.9 (dB), which is approximately equivalent to the sound generated by an ordinary conversation.

4.2. Biological Environment and Land use/Land Cover

In the context of this ESMP for the road rehabilitation project in Chouf Caza, the direct influence area concerns existing roads. Consequently, a rapid biological assessment has been carried out to draw the ecological profile of the adjacent areas to the concerned roads, assess key habitats and flora diversity to identify those species endangered or IUCN-listed that are at added risk from the proposed project. This will serve the management plan and the mitigation measures that will be taken in order to reduce the project's potential impact on the local environment.

The assessment was based on field surveys and generated Land use/Land Cover (LULC) maps for each studied road.

4.2.1. Field Survey

Dates, Methodology, and Limitations

Given the limited timeframe of this study, a single field visit was set for each road (not necessarily during the best period for field visits due to time limitations). The field investigation did not aim for an exhaustive inventory of the biodiversity of the project area but a general overview of present species (mainly flora) and habitats. This general approach allows the identification of the conservation status of the natural habitats.

Moreover, LULC maps were generated for each road and compiled with site visits observations with respect to adjacent key habitats to the concerned roads.

Walking transects were recognized to obtain an understanding of the vegetation communities in the area and record existing species. Knowing that a single visit is not enough, the study had to consider some species as potentially present. Moreover, it was difficult to perform a complete faunal survey. Thus, information on fauna does not only include the encountered species during the field visit, but also potential species were considered in this assessment (fauna listing is only provided for roads that involve rich habitats). The potentiality of presence of a species was based on: (a) the occurrence of the species habitat; (b) observations of the species near the study area; (c) the fact that the study area is in the distribution range of the species; and (d) related scientific papers.

4.2.2. <u>Evaluation Criteria</u>

Various regulatory and scientific criteria allow organizing in a hierarchy the importance of habitats and species observed in a given area. These criteria include the endemism, rarity, the ecological importance (key species, specialized species, etc.); the biological status (migratory species, breeding species, etc.); and the biological susceptibility.

There is no list of protected species in Lebanon. The protected species are therefore considered based on international conventions for which Lebanon is part of and the IUCN Middle East red list. In this assessment, the ecological value of species was based on their local ecological importance (distribution of species and degree of endemism (Tohmé and Tohmé, 2014) and IUCN classification).

4.2.3. <u>Results</u>

Adjacent Natural habitats to the roads are described in this section with listing of their associated flora, namely trees and shrubs. However, given that the majority of adjacent lands to the roads are impacted by human activities, no listing of fauna was provided for these roads.

Chouf R4

Project settlement

Chouf R4 is located in Chouf Caza and consists of three sections or alignments intersecting at Chehime that have a combined length of 16.80 km.

- Section 1 starts at El-Moghairiyeh and passes through Mazboud and ends in Chehime.
- Section 2 is located within Chehime
- Section 3 starts at Chehime and passes through El-Berjaine

The road is settled at an altitude ranging between 349 and 684 m, thus the studied area covers the 'Thermo-Mediterranean' zones. According to CORINE classification, the Thermo-Mediterranean zone ranges from 0 to 500. The altitudinal range plays an important role in plant composition (Abi Saleh, 1996).

Natural Habitats

Chouf R4 involves a path that is already under anthropogenic influences. The main encountered habitats that are adjacent to Chouf R4 as per field visit and the LULC map provided by the National Center for Scientific Research (Refer to Figure Z, Figure AA, and Figure BB in Annex 1) are as follows:

Habitats adjacent to Chouf R4 section 1 are primarily artificial areas, agricultural areas (agricultural terraces and fruit orchards), small segments of wooded lands namely between stations 0+000 and 1+600, and grasslands (at station 7+400). This section of Chouf R4 is in close proximity to Iklim El Kharoub (IEK) river at stations 4+000 and 6+500 (<100m away to the north).

Similarly, section 2 is mainly surrounded by artificial areas, agricultural areas (specifically olive groves), and wooded lands including maquis ecosystems and wild pine patches (namely at stations 0+000 and 0+600). Further, this section runs parallel to IEK river at a distance less than 50 m and also crosses the river before station 2+400. Finally, beside agricultural lands and residential areas, section 3 involves small segments of wooded lands at stations 3+100; 5+600 ;0+800; and 0+600. Where Chouf R4 crosses IEK river, these crossings need special care as they involve riparian habitats.

Recorded maquis were dominated by Kermes Oak (*Quercus calliprinos*), Palestine pistachio (*Pistacia palestina*), Hermon maple (*Acer hermoneum*), Oriental strawberry-tree (*Arbutus andrachne*), and dwarf shrubs mainly viscous inula (*Inula viscoa*).

Whereas, recorded riparian thickets include *Salix spp*, *Juglan regia*, *Celtis australis* and shrubby vegetation namely *Rubus hedycarpus*. Riparian habitats are known to be excellent refuge for birds, reptiles, and overall amphibians. These habitats assist in climate regulation, watershed purification, flood and erosion control, and natural hazard minimization.

Any contamination of riparian habitats and wooded lands due to rehabilitation works can have severe irreversible impacts on the local biodiversity.

Habitats types in LULC	Field visit observation
Мар	
Agricultural areas	Olive groves
Agricultural areas	Cultivated trees
Wooded lands	Degraded woodlot
wooded failds	Wild pine patches
Grasslands	Scrublands and degraded grasslands
Artificial areas	Residential areas and commercial shops

 Table 4-6 Main Habitats encountered along Chouf R4

Figure 4-3Olive Groves (Chouf R4 S1)



Figure 4-5 Wild pine patch and Cutivated trees Figure 4-6 Maquis ecosystem (Chouf R4 S2) (Chouf R4 S1)



Figure 4-7 Wooded lands (Chouf R4 S3)



Figure 4-4 Degraded Woodlands (Chouf R4 S1)





Figure 4-8 Olive Groves (Chouf R4 S3)



Chouf R5a

Project settlement

Chouf R5a is located in Chouf Caza and consists of a single alignment with a total length of 5.90 km. It starts at Batloune (at 1,068 m), varies slightly in elevation to reach its maximum of 1,089 m, then descends, passing through Kfar Nabrakh and Ain Ouzain, until it ends in El-Jdeide at its minimum elevation of 916 m. The road passes through urban and rural areas

The road is settled at an altitude ranging between 916 and 1,089 m, thus the studied area covers the 'Eu-Mediterranean' zone. The altitudinal range plays an important role in plant composition (Abi Saleh, 1996).


<u>Natural Habitats</u>

The studied road involves a path that is already under anthropogenic influences. The main encountered habitats that are adjacent to Chouf R5a are primarily artificial and agricultural areas from stations 0+000 to 2+2000 and grasslands (between stations 4+800 and 4+400 and around station 1+700) and small segments of wooded lands (namely station 3+000) as per field visit and the LULC map provided by the National Center for Scientific Research. Refer to Figure CC (in Annex 1). The road crosses surface winter drainage channels, thus special attention is needed near the crossings.

Habitats types in LULC Map	Field visit observation					
Agricultural areas	Agricultural terraces					
	Cultivated trees namely umbrella pine trees					
Wooded lands	Degraded woodlands					
Grasslands	Scrublands and degraded grasslands					
Artificial areas	Residential areas					

Table 4-7 Main Habitats encountered along Chouf R5a

Figure 4-9Fruit Orchard and Umbrella pine trees boarding Chouf R5a



Chouf R6a

Project settlement

Chouf R6a is located in Chouf Caza and consists of a single alignment with a total length of 12.80 km. It starts at Ain Zhalta at its maximum elevation of 966 m, varies slightly in elevation as it passes through Brih and Mteile, then starts descending to reach El-Fouara at its minimum elevation of 670 m. After that, it re-ascends, passing through Kfar Nabrakh and finally Maasser Beit Eddine where it reaches 889 m and ends at 862 m. The road passes through urban and rural areas and is classified as a local road for the most part, with only a 300 m segment at its end (in Maasser Beit Eddine) being a primary road.

The road is settled at an altitude ranging between 670 and 966 m, thus the studied area covers the 'Eu-Mediterranean' zone. According to CORINE classification, the Supra-Mediterranean zone ranges from 500 to 1,000. The altitudinal range plays an important role in plant composition (Abi Saleh, 1996).

Natural Habitats

The studied road involves a path that is already under anthropogenic influences. The main encountered habitats that are adjacent to Chouf R6a are primarily artificial areas (stations 7+00 and 5+100), agricultural areas (agricultural terraces and fruit orchards) and small segments of wooded lands (namely riparian habitats when the road intersects with Damour River at the beginning (Station 0+000) dominated by poplar trees and degraded oak woodlots) as per field visit and the LULC map provided by the National Center for Scientific Research. Refer to Figure DD (in Annex 1).

Geoflint s.a.r.l, Lebanon

No listing of flora and fauna will be provided for this road as it is mainly dominated by agricultural lands and cultivated trees namely the stone pine trees (*Pinus pinea*).

Habitats types in LULC Map	Field visit observation
	Agricultural terraces
Agricultural areas	Fruit orchards
	Cultivated trees
Wooded lands	Riparian habitats
wooded failus	Degraded oak woodlots
Grasslands	Scrublands and degraded grasslands
Artificial areas	Residential areas

Figure 4-11 Woodlot



Figure 4-13 Fruit Orchards and poplar tress bordering Chouf R6a



Chouf R7

Project settlement

Chouf R7 is located in Chouf Caza and consists of a single alignment with a total length of 2.15 km. It starts at Kfar Nabrakh at its maximum elevation of 703 m and descends until it ends in Wadi El-Sit at its minimum elevation of 529 m. The road passes through rural areas and is classified as a local road.

The road is settled at an altitude ranging between 529 and 703 m, thus the studied area covers the 'Eu-Mediterranean zone. According to CORINE classification, the Supra-Mediterranean zone ranges from 500 to 1,000. The altitudinal range plays an important role in plant composition (Abi Saleh, 1996).

<u>Natural Habitats</u>

The studied road involves a path that is already under anthropogenic influences. The main encountered habitats that are adjacent to Chouf R7 are primarily agricultural areas (agricultural lands, olive groves, and fruit orchards) and small segments of wooded lands (degraded woodlots and oak maquis) as per field visit and the LULC map provided by the National Center for Scientific Research. Refer to Figure EE (in Annex 1).

Maquis or shrub-lands, remain critically rich ecosystems throughout the country. Due to their density and difficulty of access, they constitute a dynamic hideout for numerous reptiles, mammals, and birds. Therefore, contamination of these lands due to rehabilitation works can have severe irreversible impacts on the local biodiversity.

Further where the road intersects with Damour river before station 2+140, a particular biotope was noted (i.e riparian habitat). This habitat needs special care during the rehabilitation phase.

Habitats types in LULC Map	Field visit observation						
	Agricultural lands Cultivated trees						
Agricultural areas	Olive groves						
Wooded lands	Degraded wooded lands						
	Oak maquis						

Figure 4-15 Degraded woodlands

Table 4-9 Main Habitats encountered along Chouf R7

Figure 4-14 Oak maquis and Olive groves



4.2.4. <u>Summary of Results</u>

In summary, all the studied roads in Chouf are mainly bordered by human settlements, agricultural areas and degraded lands. Only limited segments of the roads are considered of a certain criticality (i.e. segments of certain ecological significance). More specifically, particular biotopes (riparian habitats) were noted when roads and river intersect. Further some segments of the roads are surrounded by oak maquis and wild pine patches.

Chouf R4 S3 involves small segments of wooded lands at stations 3+100; 5+600;0+800; and 0+600. Chouf R4 crosses IEK river at three different locations neighboring stations 0+600,

3+000, and 6+500. These crossings need special care as they involve riparian habitats. Similarly, Chouf R6a involves small segments of wooded lands (namely riparian habitats when the road intersects with Damour River at the beginning (Station 0+000) dominated by poplar trees and degraded oak woodlots. Whereas, Chouf R7 intersects with Damour river before station 2+140 and crosses at least two winter drainage streams at stations 0+000 that lead to the downstream Awali river to the south.

Any contamination of riparian habitats and wooded lands due to rehabilitation works can have severe irreversible impacts on the local biodiversity.

Maquis or shrub-lands, remain critically rich ecosystems throughout the country. Due to their density and difficulty of access, they constitute a dynamic hideout for numerous reptiles, mammals, and birds. Therefore, it is important to protect all the remaining maquis throughout the country. Finally, riparian habitats are known to be excellent refuge for birds, reptiles, and overall amphibians. The project should not affect further the concerned aquatic and riparian communities (remaining adapted species) and the surrounding vegetation and animal communities (birds of passage or resident amphibians and reptiles) that could be of ecological significance. Moreover, the project should not further contaminate the encountered rivers along the roads in Chouf.

It is important to note that the roads are considerably distant from Al Chouf Cedars Biosphere Reserve. The Biosphere Reserve is 2.2.km and 2 km East of the studied roads Chouf R6a and Chouf 5a respectively. Further, Ramlieh valley (an IBA site) is 900 m north west to Chouf R6a (refer to Figure FF). The ecological links of the project area with the Biosphere Reserve and Ramlieh valley and associated fauna (mainly migratory birds that rest in Ramlieh valley) is not expected to be significant given the type of rehabilitation works to be conducted and their temporary nature. If feasible, rehabilitation activities can be avoided during the migration period (generally, early-September late May, mid Mars-early May) for Chouf R6a. This will avoid disturbing passenger birds.

4.3. Socio-Economic Condition

This section describes the social and economic conditions of Chouf Caza where Chouf R4 (El-Moghairiyeh – Mazboud – Chehime – El-Berjaine), R5a (Batloune – Kfar Nabrakh – Ain Ouzain – El-Jdeide), R6a (Ain Zhalta – Brih and Mteile – El-Fouara – Kfar Nabrakh – Maasser Beit Eddine), and R7 (Kfar Nabrakh – Wadi El-Sit) will be rehabilitated.

4.3.1. <u>Summary of Relevant Caza Background</u>

Demographical Aspect

According to the Labor Force and Household Conditions Survey 2018-2019, the population of Chouf is 277,000, out of which 74.9% are Lebanese and 25.1% are non-Lebanese (CAS, ILO and EU, 2020). Chouf has 76,300 households and the average household size is 3.6, whereas, the average household size in Lebanon is 3.8. In addition, 100,300 people from the population of Chouf are aged between 0–14 and above 65 years (CAS, ILO and EU, 2020).

Geoflint s.a.r.l, Lebanon

With regards to other Lebanese vulnerable groups, there is no updated information on Female Headed Households (FHH) or disabled in Chouf. Data on FHH in Mount Lebanon is only available which indicates that 105,000 of the households are headed by a woman and 458,000 are headed by a man (CAS, ILO and EU, 2020). Further, In 2016, 48,392 of Chouf's Lebanese population were deprived while 104,746 were above the poverty line (OCHA, 2016). This mean that 48,392 of the Lebanese in Chouf were deprived from basic resources essential to meet their fundamental survival and protection needs.

Syrian and Palestinian Refugees

The number of Syrian refugees in Chouf is 57,341 (UNHCR, UNICEF and WFP, 2017) and the average households size of Syrians in Chouf is 4.7 (UNHCR, UNICEF and WFP, 2018). 14.2% of the households are headed by a woman and 56.8% of the Syrian refugees in Chouf are below the poverty line (UNHCR, UNICEF and WFP, 2018).

Regarding other vulnerable groups such as individuals with specific needs, 38.3%, 3.7%, 33.8%, 9.9% and 4.8% of the households have at least one person with chronic illness, serious medical condition, temporary illness, disability, needing support in daily activities respectively (UNHCR, UNICEF and WFP, 2018).

Moreover, Syrian refugees are generally spread out through different areas of the community (there are no camps in the study area). 75.2% of the Syrian refugees in Chouf live in residential buildings, 21.7% in non-residential (factory, farm, construction site, warehouse and others) and 3.2% in non-permanent structures (prefabricated units) (UNHCR, UNICEF and WFP, 2018).

The Palestinian Refugees in Lebanon are concentrated in Sidon with (35.8%), followed by North (25.1%), Tyre (14.7%), Beirut & its suburbs (13.4%), Al Chouf (7.1%) and Bekaa (4%) (LPDC, CAS, PCBS, 2017). There are 11,752 and 1,978 Palestinian Refugee in Lebanon (PRL) and Palestinian Refugee displaced from Syria (PRS) individuals in Chouf gatherings respectively with an average household size 4.2. As for the FHH, 362 of the PRL households and 82 of the PRS households are headed by a female. In addition, there are 674 PRL and 132 PRS disabled.

The main Palestinian gatherings near the project area in Chouf are in El-Berjaine and Mazboud villages (LPDC, CAS, PCBS, 2017). El-Berjaine is around 750 m away from Chouf R4 section 3 and Mazboud is around 550 m away from Chouf R4 section 1. Therefore, Palestinian gathering are far from the roads under study and will not be affected by the rehabilitation activities. In this context, there are no Palestinian and Syrian refugee camps in the surrounding communities of the roads to be rehabilitated (LPDC, CAS, PCBS, 2017).

Finally, the abovementioned data on vulnerable groups is generally for Chouf Caza or Mount Lebanon. However, specific data is not available to confirm whether or not these groups of people are within the communities surrounding the roads, knowing that the main focus of the assessment was to identify sensitive receptors (health care facilities, academic institutions and other entities) that might be impacted (obstruction and dust issues) during the execution of the project. Nevertheless, the mitigation measures recommended as part of this ESMP ensure that the communities surrounding the roads in Chouf Caza including vulnerable groups, if any, will not be adversely affected.

Infrastructure

The roads in Chouf are narrow, damaged and lack proper safety measures, hence increasing the risk of accidents. Such deteriorating roads also hinder the easy access to the rural peripheries by limiting the mobility of the general population. Moreover, the absence of sufficient rainwater collection canals leads to often blocked roads during severe weather, mainly during the winter.

Electricity

In Lebanon, electricity is supplied through Electricité du Liban (EDL), an autonomous stateowned entity under the jurisdiction of the Ministry of Energy and Water (MoEW). Although EDL provides the electrical power to Chouf. Llike the rest of the country, the region witnesses frequent power outages and weak electricity supply. In addition, some of the distribution networks lack proper repairs and maintenance. As a result, a proper street lighting is absent in some parts of the caza.

Health Services

Regarding health care facilities, Chouf district contains different facilities ranging from public and private hospitals, and private clinics. However, due to the uneven geographical distribution of hospitals in Lebanon, Chouf caza mainly comprises small sized hospitals/medical facilities and a Medical village in Ain Ouzain. According to the Ministry of Public Heath (MoPH, 2019), Chouf contains 5 private hospitals, one public hospital, and 10 primary healthcare centers. The health care facilities are not located in close proximity to the roads to be rehabilitated in Chouf Caza. For instance, Central Hospital and Othman Hospital are located 70 and 100 m away from Chouf R4 S1 respectively.

Education

Chouf has 58 public schools and 69 private schools (CRDP, 2016). Moreover, there are several colleges and universities in Chouf district, including Ecole Universelle - MARJ ALI, Tiny Town Nursery Lebanon, High Modern School, Al Manhal School, Al Ataa High School à and Arcadia College. The schools that are in close proximity to the roads to be rehabilitated area Tiny Town Nursery Lebanon that is 5 m away from Chouf R4 S1, النموذجية العطاء النموذجية العطاء النموذجية and Arcadia College which are 3m and 7 m away from Chouf R4 S3 respectively.kindly refer to the sensitive receptors' maps shown in Figure GG, Figure HH, Figure II, Figure JJ, Figure KK and Figure LL attached in Annex 1.

The region shows an illiteracy level of 1 % which is considered very low relatively to the national level (6%) (CDR/ESFD, 2011). In fact, approximately 30,000 students are enrolled in both public and private schools.

Economic Background

Chouf district hosts 109 industrial companies, most of them operating in the food and beverage sector (IDAL, 2017) (refer to sensitive reseptors maps shown in Figure GG, Figure HH, Figure II, Figure JJ, Figure KK and Figure LL in Annex 1). The food and beverage companies include

confectionary and chocolate production, dairy production and olive oil production. Moreover, the majority of these companies export their products to foreign countries such as North America, Europe and the GCC countries. In fact, Chouf represents 1.9% of the total number of industries in Lebanon (MOI/UNIDO/ALI, 2010).

Nevertheless, investments in the agro-business and eco-tourism sectors have been the main drivers behind the economic growth of this region. Furthermore, opportunities for olive oil and wine production is increasing due to the region's favorable topography, soil, and climate. In fact, the olive oil has been identified as a high export potential product, showing a 27 % increase in the export income in 2015. Also, two wineries producing high-end wine are present in Chouf with export markets in the UK, France and USA. In addition, the tourism sector is booming in this area with the presence of the Chouf nature reserve (IDAL, 2017).

Moreover, the unemployment rate in Chouf is 12.4%, whereas, unemployment rate in Lebanon is 11.4% (CAS, ILO and EU, 2020).

Archeology and Cultural Heritage

All areas in Lebanon harbor the prints of former civilizations and important historical and cultural periods of history. Unfortunately, most of these assets have either been deserted, remain unknown or even vanished. All remaining sites are under the protection of the Ministry of Tourism and/or local Municipalities.

Chouf is a destination city for tourism. This can be mainly due to the various historical sites present there and which include the village of Deir El Qamar, Moussa Castle, Kfarhim Grotto, the town of Beiteddine and the Mir Amine Palace, which was used as a royal residence in the 19th century. The nearest archeological site is the Shheem Roman Temple located around 60 m away from Chouf R4 Section 3 (S3). (Refer to the sensitive receptor maps in Annex 1). The archaeological site lies on a slope of a hill on the outskirts of the Shheem town. It is a Roman-Byzantine village with a Roman temple towering above the rest of the ancient architecture.

4.3.2. <u>Road Sensitive Receptors</u>

Sensitive receptors were collected during the field visits and previous surveys for similar projects. The data was analyzed using ArcGIS. Categories considered as sensitive receptors during road rehabilitation are schools, churches, hospitals, mosques, closest residential buildings, and other archeological features (refer to Figure GG, Figure HH, Figure II, Figure JJ, Figure KK and Figure LL in Annex 1).

The main sensitive receptors encountered along Chouf roads are presented as follows:

Chouf R4

Section 1 (S1) (refer to Figure GG in Annex 1 and Figure 4-16)

• Residential areas, wooded lands (small segments) and agricultural lands between stations [0+000 - 1+600] and [6+500 - 8+090].

- Residential agglomerations, grasslands and agricultural areas (small segments) between stations [1+600 5+400].
- Residential and agricultural areas followed by wooded lands between stations [5+400 6+500].
- The highly affected sensitive receptors along the road are Tiny Town Nursery Lebanon (5 m away) and Marj Ali Mosque (10 m away).

Section 2 (S2) (refer to Figure HH in Annex 1 and Figure 4-17)

- Residential and commercial areas, and wooded land between stations [0+000-0+600].
- Dispersed residential areas, wooded lands and agricultural areas between stations [0+600-2+400].
- The road is not surrounded by sensitive receptors such as schools and places of worship.

Section 3 (S3) (refer to Figure II in Annex 1, Figure 4-18 and Figure 4-19)

- Residential areas and small segments of wooded lands between stations [0+000 0+800].
- Residential agglomerations between stations [0+800 2+000].
- Residential agglomerations and small segments of agricultural areas between stations [2+000 3+100].
- Wooded lands and few dispersed residential areas between stations [3+100-4+000].
- Residential areas and an archeological site, Shheem Roman Temple (60 m away), between stations [4+000 4+800].
- Agricultural areas, wooded lands, grassland (small segment) and dispersed residential areas between stations [4+800 6+528].
- The highly affected schools along the road are Al Ataa High School (3 m away) and Arcadia College (7 m away).

Chouf R5a (refer to Figure JJ in Annex 1 and Figure 4-20)

- Residential agglomerations (urban settlements) and agricultural areas (small segments) between stations [0+000 1+700].
- Fallow lands, degraded grassland and dispersed residential units between stations [1+700-2+200]
- Agricultural areas, wooded lands and residential areas between stations [2+200 4+400].
- Few residential units (rural settlements) and grassland between stations [4+400 4+800].
- Commercial and residential areas between stations [4+800 5900].
- Few sensitive receptors such as schools and places of worship are located in the communities surrounding the road and not directly along the road.

Chouf R6a (refer to Figure KK in Annex 1, Figure 4-21 and Figure 4-22)

• The road is mainly surrounded by agricultural terraces, small segments of wooded lands and residential areas between stations [5+100 - 8+400] and [12+500 - 12+700].

• The nearest sensitive receptor along the road is Saint Elias Church(13 m away).

Chouf R7 (refer to Figure LL in Annex 1 and Figure 4-23)

- The road is surrounded by agricultural areas, wooded lands and very few residential units (rural settlements).
- The road is not surrounded by sensitive receptors such as schools and places of worship.

Table 4-10 summarizes the nearby schools and places of worship surrounding the studied roads along with their respective distances.

Name	Distance (m)								
Chouf R4 section 1 (El-Moghairiyeh – Mazboud – Chehime)									
Tiny Town Nursery Lebanon	5								
Marj Ali Mosque	10								
Ecole Universelle - MARJ ALI	25								
High Modern School	32								
Al Manhal School	60								
Central Hospital	70								
Othman Hospital	100								
Saint Joseph church -Mghayriyeh	115								
	Chehime – El-Berjaine)								
Al Ataa High School ثانوية العطاء النموذجية	3								
Arcadia College	7								
Othman bin Affan Mosque	28								
Shheem Roman Temple	60								
Rowaad Salam Schoool مدرسة رواد السلام	100								
Chouf R6a (Ain Zhalta – Brih andMteile – El-	Fouara – Kfar Nabrakh – Maasser Beit Eddine)								
Saint Elias	13								
Saint Anthony's Church	75								

 Table 4-10 Relevant sensitive receptors encountered along and near roads in Chouf Caza

Chouf R4 section 1 Figure 4-16 Mosque



Chouf R4 section 2

Figure 4-17 Residential buildings and shops



Chouf R4 section 3








Chouf R5a Figure 4-20 Residential areas and shops



Chouf R6a



Chouf R7 **Figure 4-23 Residential unit**



4.3.3. <u>Traffic Survey</u>

For the purpose of road rehabilitation; which requires pavement analysis and design, a traffic survey was conducted by Dar Al Handasah Nazih Taleb & Partners. The survey focused on the gathering of baseline data for the existing road conditions, and the Average Daily Traffic (ADT) was the main parameter collected. In addition, the types of vehicles maneuvering the four roads were also examined.

The data collection program consists of automatic classified counts with wide range of traffic count conditions and road characteristics. All long road segments (more than 10 km) required more than one count station one at the beginning and at the end as well an intermediate location where this road link intersects with a higher rank road (example: Secondary intersecting with Primary) while for short road segments one classified count is carried out at the middle of the road link, which is defined as follow:

- For Primary roads, a link is defined as the road section between two consecutive intersections with primary or secondary roads.
- For Secondary roads, a link is defined as the road section between two consecutive intersections with primary, secondary, or tertiary roads.

The distribution of the ATC Stations throughout Chouf caza are shown in Figure MM, Figure NN, Figure OO, and Figure PP (in Annex 1).

Chouf R4

Geoflint s.a.r.l, Lebanon

Four ATC stations were installed along Chouf R4 in order to determine level of traffic. The ADT counts showed a minimum of 1,366, a maximum of 5,888, and an average of 3,339 vehicles per day (refer to Table F in Annex 1). Moreover, the type and classification of vehicles were determined, where it was revealed that a passenger car was the main vehicle type (75 %) maneuvering the road, followed by a motorcycle (16 %) (refer to Table G in Annex 1).

Chouf R5a

One ATC station was installed along Chouf R5a in order to determine level of traffic. The ADT counts showed a minimum of 3,080, a maximum of 3,086, and an average of 3,083 vehicles per day (refer to Table F in Annex 1). Moreover, the type and classification of vehicles were determined, where it was revealed that a passenger car was the main vehicle type (90 %) maneuvering the road, followed by a motorcycle (4 %) (refer to Table G in Annex 1).

Chouf R6a

One ATC station was installed along Chouf R6a in order to determine level of traffic. The ADT counts showed a minimum of 447, a maximum of 466, and an average of 457 vehicles per day (refer to Table F in Annex 1). Moreover, the type and classification of vehicles were determined, where it was revealed that a passenger car was the main vehicle type (90 %) maneuvering the road, followed by a motorcycle (5 %) (refer to Table G in Annex 1).

Chouf R7

One ATC station was installed along Chouf R7 in order to determine level of traffic. The ADT counts showed a minimum of 454, a maximum of 554, and an average of 504 vehicles per day (refer to Table F in Annex 1). Moreover, the type and classification of vehicles were determined, where it was revealed that a passenger car was the main vehicle type (93 %) maneuvering the road, followed by a four-tire truck (3 %) (refer to Table G in Annex 1).

Summary

On average, daily traffic volume is directly affected by the road classification. Higher traffic volume is usually witnessed on primary and international roads, and the volume decreases along secondary and local roads. In the context of Chouf roads, Chouf R6a and R7 are classified as local roads and Chouf R5a is a secondary road. Chouf R4 is made up of three sections that vary between primary, secondary, and local segments. In this context, Chouf R6a and R7 clearly witness the lowest traffic volumes (457 and 504 vehicles per day respectively) among all Chouf roads. Moreover, Chouf R5a, being a secondary road, witnesses a relatively moderate traffic volume (3,083 veh/day). As for Chouf R4, its various classifications cause it to have, unlike the other Chouf roads, a large difference between its maximum and minimum recorded traffic volumes. Its primary segment allows it to have the highest maximum ADT volume of 5,888 veh/day; however, its secondary and local segments result in the minimum of 1,366 veh/day.

Finally, on average, 87% of the time the roads host passenger cars; motorcycles and 4-tire trucks together account for 9.75%, with the remaining 3.25% being split between buses, two-axle, three-axle, and four-axle trucks.

5. Potential Environmental and Social Impacts

The expected social and environmental impacts were assessed during both the rehabilitation and operation phases of the project (refer to impact assessment methodology in Annex 2). Regarding the operation phase, this assessment entails the "**Defects Liability Period**' during which the Contractor is responsible for maintenance activities.

Regarding the social assessment, potential beneficiaries of the project and the adversely affected groups, including Lebanese and Syrians involved in the project and/or living in the surrounding communities of Chouf R4 (El-Moghairiyeh – Mazboud – Chehime – El-Berjaine), R5a (Batloune – Kfar Nabrakh – Ain Ouzain – El-Jdeide), R6a (Ain Zhalta – Brih and Mteile – El-Fouara – Kfar Nabrakh – Maasser Beit Eddine), and R7 (Kfar Nabrakh – Wadi El-Sit) were considered in this assessment.

Moreover, during the site visits to Chouf roads, refugee camps of vulnerable groups such as Syrians were not observed. As such, impacts on socio economic conditions of vulnerable groups (poor households, elderly and Syrian refugees) were assessed as part of the impacts on the surrounding residential areas, as in this case displaced Syrians are not living in specific camps, and thus are considered as part of the local communities of Chouf. Moreover, it is important to mention that rehabilitation and maintenance works in Chouf Caza will not require land acquisition, therefore, vulnerable groups (poor households, elderly and Syrian refugees) along the roads to be rehabilitated in Chouf Caza will not be resettled.

5.1. Potential Positive Impacts during Rehabilitation

5.1.1. <u>Potential Positive Social Impacts</u>

Positive socio-economic impacts, during rehabilitation, is creating direct and indirect shortterm jobs for Lebanese and Syrians living in the community around the selected roads. In turn, local economic development and livelihood opportunities will be enhanced. Direct job opportunities at the selected road rehabilitation sites will be offered to poor communities and vulnerable groups (low skilled Lebanese and Syrians) in order to enhance their socio-economic conditions. The roads rehabilitation project will also create indirect jobs for low skilled Lebanese and Syrians in supporting industries and services (such as production of construction materials at local shops and factories, transportation of materials, maintenance of equipment).

In addition, the project will positively impact the commercial and retail shops surrounding the roads in Chouf Caza (mainly Chouf R4 section 2 and 3, and Chouf R5a) by the rehabilitation activities as workers may potentially buy goods from local shops. Knowing that the rehabilitation activities will not require land take, the community surrounding the roads will not experience economic displacement, for instance, loss of assets or loss of income sources or means of likelihood.

Moreover, the road rehabilitation project will also enhance the local economic development of the surrounding community in the following three cases:

- Knowing that the Contractor will not perform vehicle and equipment repair onsite, preferably maintenance activities will be done in repair shops surrounding the selected roads in Chouf.
- The Contractor will rent a fenced land in the surrounding area of the selected Chouf roads
- The Contractor might rent an apartment for the low skilled workers (in case hiring of low skilled workers from the surrounding community is not possible) from the nearby community.

Further, Lebanese and Syrian workers' skills and experience in road rehabilitation and maintenance will be strengthened, as a result of the learning and training programs of the job onsite.

5.2. Potential Negative Impacts during Rehabilitation

5.2.1. <u>Potential Negative Environmental Impacts</u>

Negative impacts that may derive from the project rehabilitation phase are namely adverse impacts on the local environment. This section elaborates the potential impacts on each environmental component.

5.2.1.1.Impacts on Water Quality

The outcropping lithological formations in and around the study area of Chouf roads belong to the Quaternary and Cretaceous geological time period.

Chouf R4 and R5a fall on a karstic formation exhibiting high permeability and high transmissivity. This means that accidental discharge of wastewater (from the portacabin toilet or chemical substances) or solid waste can easily infiltrate the subsurface and spread. Chouf R6a and R7 fall on semi-aquiferous formation which is characterized by poor to weak transmissivity and low permeability limiting the possibility of groundwater contamination if any accidental spills occurred.

Moreover, Chouf R4 is in close proximity to Iklim El Kharoub (IEK) river and also crosses the river at several locations. As for Chouf R5a, the road encounters a number of winter drainage channels, that lead downstream to Awali River. Chouf R6a and R7 intersect with Damour River a-nd cross several winter drainage channels that lead to the downstream Awali River.

Therefore, special care is needed during the rehabilitation phase at these highly sensitive locations.

The major impacts on groundwater and surrounding streams and rivers during the rehabilitation works can be associated with the following activities:

• During installation of concrete barriers, on-site concrete pouring may leach and get deposited in nearby streams, Iklim El Kharoub, Damour and Awali Rivers along all the roads in Chouf Caza (shown in Figure M, Figure N, Figure O, Figure P, Figure Q and Figure R Annex 1).

- During paving of road, any accidental deposition of toxic asphalt substances into nearby streams can cause pollution of surface water and underground aquifers since Chouf R4 and R5a fall on karstic formations that are highly permeable and transmissive (shown in Figure M, Figure N Figure O, Figure P, Figure Q and Figure R Annex 1)
- During installation of road markings, spillage of chemical paint substances can also pollute open channel watercourses.
- Excavations, drilling, and milling produce substantial amounts of dust and scattered pavement materials. Dust can enter water courses when it is mixed and directed by rain or it can be deposited naturally. This can cause cloudiness and increased water turbidity.
- The portacabin toilet is a source of wastewater generation. Improper management of the generated waste will pollute nearby streams, Iklim El Kharoub, Damour and Awali Rivers and underground aquifers since Chouf R4 and R5a fall on permeable formations. Thus, proper management practices should be implemented to avoid contamination of surface and groundwater resources.
- Contaminated storm-water runoff along with sediment transport from the rehabilitation site into the surrounding streams is possible. Storm water runoff or a direct point source discharge can transport pollutants, deposits and residues as well as eroded materials from the site into the receiving environment. Storm water may carry with it the following:
 - Spilled fuels
 - Slurry from pavement milling, drillings, and excavations for drainage ditches
 - Suspended particles, such as sand, slits, bentonite, cements
 - Solid waste, such as plastic, paper, bottles, wood

All of the aforementioned discharges can significantly impact water quality in the area. Proper management modalities would be crucial in order to reduce and prevent contamination of water resources surrounding the roads to be rehabilitated in Chouf Caza.

Accordingly, the impacts on water and soil quality are assessed as: direct, moderate, local, short-term, irreversible, of high likelihood of occurrence and of medium significance.

5.2.1.2.Impacts on Soil Quality

Excavation

Excavation of soil to install new drainage ditches will result in disturbance of soil structure and thus may cause an increase in soil erosion and release of sediments. This will permanently change the structure of the soil and surface geology.

Mismanagement of Solid Waste and Wastewater

Rehabilitation activities, specifically pavement reconstruction will result in the generation of solid waste; mainly rehabilitation waste such as old asphalt layers, crushed sub base aggregates, etc...Improper management of the waste generated from the rehabilitation works and direct disposal of the domestic-like solid waste (mainly plastic, paper, bottles...) and the direct discharge of wastewater (from the portable toilet) generated by the engineers and workers onsite will significantly impact soil quality.

Accidental Leakages

Accidental spills of bituminous materials with construction runoff and storm water might result in soil quality deterioration.

Accordingly, the impacts on soil quality are assessed as: direct, moderate, local, short-term, irreversible, of high likelihood of occurrence and of medium significance.

5.2.1.3.Impacts on Air Quality

Exhaust emissions

Impacts on air quality during the rehabilitation works include exhaust emissions of CO, CO_2 , NOx, and SO_2 due to increased traffic flow, combustion of diesel for the movement of vehicles/machinery. Construction vehicles involved in pavement works include but are not limited to:

- Excavators (emission factors presented in (Table 5-1)
- Vehicles transporting workers to/from site (i.e. buses, mini-vans, cars).
- Delivery vehicles (i.e. aggregate delivery trucks, and light delivery vehicles)

Combustion and vehicle exhaust gases constitute a complex mixture of organic and inorganic substances such as: PM10, NO₂, SO₂ Toluene, Xylenes, and Ozone. These combustion sources are likely to be extremely difficult to quantify due to the unpredicted operational needs throughout the rehabilitation process.

Equipment	HC (g/hr)	CO (g/hr)	NO _x (g/hr)	PM (g/hr)	CO ₂ (g/hr)
Bulldozer	130.09	270.01	806.53	5.56	55.13
Dumper	100.53	272.45	962.29	8.78	83.44
Excavator	56.78	128.26	385.64	2.94	28.84
Grader	75.52	200.45	655.43	5.86	56.48
All equipment	18.34	63.00	105.96	0.367	6.72

Table 5-1 Emission factors for construction equipment (Ahn, Pan, et.al, 2010)

Dust emissions

Dust is an almost inevitable consequence of roadwork. Gravel and crushed gravel and hard rock aggregates always contain a proportion of fines, and if the material is dry, a fairly heavy dust cloud can be raised when it is mobilized.

The following activities associated with the rehabilitation phase are anticipated to lead to the generation of dust:

- Excavation and leveling works
- Movement of raw materials transporting vehicles on unpaved surfaces
- Unloading of raw materials
- Open storage of raw materials
- Disturbances to material stockpiles by local winds and material handling, which is of great significance depending on the road location.

- Wind blow during transportation of materials by vehicles and specifically when transporting on unpaved roads.

Dust emissions from each of the sources described above will be largely dictated by the wind conditions in the area. Emission of large quantities of fugitive dust may adversely impact air quality, construction workers and surrounding communities.

Nearby receptors such as churches, schools and residential buildings (shown in Figure GG, Figure HH, Figure II, Figure JJ, Figure KK and Figure LL in Annex 1) to be disturbed by the generated fugitive emissions are presented in section 4.3.2. The assessment showed that the highly urbanized sections to be affected by the rehabilitations works are the road segments between stations [0+000-5+400] and [6+500-8+090] of Chouf R4 S1, [0+000-0+600] of Chouf R4 S2, [0+000-3+100], [4+000-6+528] of Chouf R4 S3, [0+000-1+700], [2+200-4+400] and [4+800-5900] of Chouf R5a, [5+100-8+400] and [12+500-12+700] of Chouf R6a. In this context, the sensitive locations that will be adversely affected by the generated dust emissions are Tiny Town Nursery Lebanon (5 m away) and Marj Ali Mosque (10 m away) along Chouf R4 S1, Al Ataa High School النموذجية العطاء النموذجية (3 m away), and Arcadia College (7 m away) along Chouf R4 S3.

Further, wooded lands, agricultural areas and grasslands along Chouf R4, R5a, R6a and R7 will be mostly impacted by the generated fugitive emissions.

Odor emission

Odors from asphalt fumes can cause unpleasant smells to the surrounding. Sensitive receptors such as churches and schools near the roads at a distance of less than 10 m (Table 4-10) can be highly affected.

Accordingly, the impacts on air quality can be assessed as: direct, high, local, medium-term, irreversible, of high likelihood of occurrence and of high significance.

5.2.1.4.Impacts on Acoustic Environment

A significant increase in noise is expected during pavement reconstruction along the road sections. Rehabilitation activities may create a problem of noise and vibration generated by construction equipment, truck traffic, and other similar sources. Noise will be mainly generated while mobilizing equipment for the transportation, excavation of land, and raw material transportation.

The road rehabilitation noise and vibration levels highly depend on the type of the equipment/heavy machinery, magnitude and duration of the rehabilitation activities. The main sources of noise are heavy machinery such as, excavators, bob cat, steel roller, pick- up, dump trucks, etc... Noise generating activities, such as pavement milling and drilling, can cause unpleasant noise levels and disrupt teaching activities at nearby schools. The potential impact depends on the magnitude and duration of rehabilitation-related activities. Works such as road markings, signing, etc..., do not generate high noise levels and do not disturb the surrounding environment.

Nearby receptors such as churches, schools and residential buildings (shown in Figure GG, Figure HH, Figure II, Figure JJ, Figure KK and Figure LL in Annex 1) to be disturbed by the generated noise are presented in section 4.3.2. For instance, residential agglomerations and commercial areas between stations [0+000 - 5+400] and [6+500 - 8+090] of Chouf R4 S1, [0+000 - 0+600] of Chouf R4 S2, [0+000 - 3+100], [4+000 - 6+528] of Chouf R4 S3, [0+000 - 1+700], [2+200 - 4+400] and [4+800 - 5900] of Chouf R5a, [5+100 - 8+400] and [12+500 - 12+700] of Chouf R6a will be adversely impacted by the noise emissions of the rehabilitation works. In specific, the sensitive receptors that are at a distance of less than 10 m namely, Tiny Town Nursery Lebanon (5 m away) and Marj Ali Mosque (10 m away) along Chouf R4 S1, [3m away), and Arcadia College (7 m away) along Chouf R4 S3 will be highly impacted by the noise emissions. Other residential units that might be disturbed by the high noise levels are dispersed around Chouf R7 and the road segments between stations [0+600 - 2+400] of Chouf R4 S2, [3+100 - 4+000] of Chouf R4 S3, [1+700 - 2+200] and [4+400 - 4+800] of Chouf R5a.

Therefore, high noise levels should be minimized to avoid nuisance of the surrounding residents and minimize the health effects of vibration and high noise levels on the construction workers.

Accordingly, the impacts on the acoustic environment are assessed as: direct, moderate, local, short-term, reversible, of high likelihood of occurrence and of moderate significance.

5.2.1.5.Impacts on Visual Intrusion

Visual impacts relate to changes in available views of the landscape, and the effect of those changes on the surrounding environment. Visual intrusion during road rehabilitation works is unlikely to be significant. The road already exists and no major excavation works will be taking place to block a natural scenery view. Impacts on visual intrusion are of very low significance.

Accordingly, the impacts on visual intrusion are assessed as: direct, low, local, short-term, reversible, of low likelihood of occurrence and of negligible significance

5.2.1.6.Impacts on Biodiversity

Given that the project aims to upgrade existing roads by improving drainage, slopes, embankments, traffic signs, shoulders, and other structures; strengthening pavements; and completing resurfacing (i.e. no widening of roads will take place), expected impacts on natural habitats are potential spillages of wastes, dust raised, and increase in noise, light, and traffic movement during rehabilitation work.

In particular, direct effects on wildlife include the generation of emissions and disturbances such as noise, dust, and pollutants in the soil and vegetation (Rajvanshi *et al.* 2001). In fact, it was shown that dust particles reduce the pigmentation in plant leaves (affect photosynthesis and growth rate of plants) and dust fall on open lands reduces their fertility (Supe et al, 2013). Similarly, noise from construction equipment influences animal behavior, altering activity patterns, and causing stress, loss of reproductive success, and physiological disturbance. Normally, some animals may vacate the area, while, others may get used to the noise (responses may vary among species). Further, wastewater discharge and illegal dumping of solid waste into the roadside scrublands and riparian habitats can severely affect the local fauna and flora and eventually lead to population destruction. In addition, given that lighting poles will be

rehabilitated when needed, additional lighting might affect local fauna in sensitive habitats.

Finally, during rehabilitation, there is an increase in traffic movement; this can induce increased roadkills (i.e. mortality due to vehicular collisions). Animals that are attracted to roads or that need to cross them are more vulnerable.

However, given that the concerned roads generally involve paths that are already under anthropogenic influences, the potential impacts of the project on the local biodiversity are expected to be limited to (1) disturbance of the natural ecosystems when roads are surrounded by wooded lands (small segments along all the roads namely Chouf R4 section 3 at stations 3+100, 5+600, 0+800, and 0+600) and riparian habitats (Chouf R4 crosses IEK river at stations 0+600, 3+000, and 6+500, Chouf R6a involves small segments of wooded lands/ riparian habitats when the road intersects with Damour River at Station 0+000 and Chouf R7 intersects with Damour river before station 2+140), (2) potential illegal dumping and (3) discharge of wastes into streams and rivers (Iklim El Kharoub, Damour and Awali Rivers) that can lead to the direct destruction of local biodiversity and natural habitats (including reproduction sites for amphibians), and finally, (4) dust accumulation on nearby vegetation.

Riparian habitats are known to be excellent refuge for birds, reptiles, and overall amphibians. These habitats assist in climate regulation, watershed purification, flood and erosion control, and natural hazard minimization. The project should not affect further the concerned aquatic and riparian communities (remaining adapted species) and the surrounding vegetation and animal communities (birds of passage or resident amphibians and reptiles) that could be of ecological significance. Moreover, the project should not further contaminate the encountered rivers.

Accordingly, the impacts on biodiversity are assessed as: direct, moderate, local, short-term, irreversible, of medium likelihood of occurrence and of medium significance

5.2.1.7.Impacts on Existing Infrastructure

The road rehabilitation works might have adverse impacts on the existing infrastructure including underground cables, sewage network, and water network existing under the road pavement. Random digging and milling of deteriorated road pavement, without previous investigation of possible existence of underground appliances, may interfere with any existing infrastructure; that is possibly serving nearby surrounding residential and agricultural areas. Damage of existing infrastructure, for instance wastewater infrastructure or water networks, can cause several undesirable impacts such as cutting off water supply for irrigation, generation of bad smells, and attraction of water borne diseases and vectors due contaminated water accumulation.

Several measures must be taken to alleviate traffic in the area. This includes dividing the roads into segments in a way not to block the whole route. Moreover, a well-defined schedule based on traffic movement must be set for rehabilitation works.

Accordingly, impacts on existing infrastructure are assessed as direct, moderate, local, shortterm, reversible, of medium likelihood of occurrence, and of low significance

Geoflint s.a.r.l, Lebanon

5.2.1.8.Impacts on Resource Consumption

Freshwater Demand

During the rehabilitation phase, freshwater will be mainly used for dust suppression of the temporary stockpiles onsite.

Worker camps will not be installed since the Contractor will employ low skilled Syrians and Lebanese from the surrounding communities of Chouf R4, R5a, R6a and R7. As a result, the unskilled workers will get their food and water supply from their homes. In addition, the nearby office will provide water for the Contractor's staff, and the supervising consultants. Consequently, water resources will not be required for domestic purposes.

Water consumption varies and it cannot be estimated as it highly depends on the rehabilitation activities, working days per year and other factors.

Energy Demand

During the rehabilitation phase, required works will require the use of several heavy equipment/machinery that highly consume energy in the form of fossil fuel, leading to the depletion of fossil fuel resources. However, the rehabilitation phase will be of short-term.

Raw Materials Demand

During the rehabilitation phase, required works will require the use of raw material (refer toTable 3-10) leading to depletion of natural resources.

Accordingly, the impacts on resource consumption are assessed as: direct, moderate, local, short-term, irreversible, of high likelihood of occurrence and of medium significance.

5.2.2. Impacts on Public and Workers Health and Safety

5.2.2.1.Occupational Health and Safety

Occupational hazards during the rehabilitation works are associated with working in all weather conditions, handling heavy machinery and other sophisticated rehabilitation equipment and long hours of work. In addition, continuous exposure to environmental emissions resulting from the rehabilitation activities can induce health problems. Moreover, a badly planned site can increase the risk of accidents and injuries from falls of materials and collisions between workers and machinery or equipment. Finally, prevention and protective measures should be introduced according to priorities. The potential types of occupational hazards that might occur during the rehabilitation works of the roads include the following:

Physical hazards

Physical hazards are potential accidents or injuries or illnesses that occur due to repetitive exposure to mechanical action or work activity (WBG, 2007). Forms of physical hazards are but not limited to the following:

<u>Slips, Trips and Falls</u>: Slips, trips and falls have been identified as being the most hazardous feature of survey sites. Occasionally, as a survey progresses, increasing numbers of people crossing these areas results in gradually worsening conditions.

<u>Unplanned Trenching</u>: Vibration may be caused from heavy equipment or from street traffic. Moving heavy equipment may include bulldozers, backhoes, loaders, and/or dump trucks. Equipment and materials may collapse trench walls if operated or stored too close to the trench edge. Water and temperature changes can pose a serious threat to excavations and trenches. Sources of water on job sites include surface water, the level of the water table, moisture content, rain, and cities with existing utilities in the right-of-way.

<u>Environment Hazard</u>: those types of hazards are due to environmental factors like the weather, sun and similar factors and they may lead to the following:

- Hypothermia and Hyperthermia due to sun exposure or sudden temperature change
- Hypotension and Hypertension due to lack of nutrients and medical history
- Dehydration lost due to lack of fluids and excess loss of body water through urine, tears, stool and sweat. An individual can sweat an average of 1.1 liters / hour when exposed to sun.
- Fire caused by accident or ignited by outsiders that will lead to external and internal burns.
- Bites and stings from the wilderness and most common are bees and snakes.

<u>Noise:</u> Extended exposure to excessive noise levels can cause noise-induced hearing loss specifically noise levels above 85 (dB) can cause hearing loss.

<u>Vibrations</u>: Earthwork activities and material loading / unloading activities generate levels of vibrations. Exposure to high level of vibrations for a significant duration will affect workers' health such as carpal tunnel syndrome and permanent damage to the nerves. Whole-body vibration can occur from operating large mobile equipment such as drillers, air hammers, pile drivers, tractors, graders, excavators and many more. Hand-arm vibration can result from using hand-held equipment such as drills, hammers and disc grinders. Hand-arm vibration may cause carpal tunnel syndrome, a disease that affects the fingers and hands.

Vehicle Hazards

Vehicles transporting personnel and equipment to the study area are subject to vehicle hazards (transport impacts, road accidents, vehicle crashes). Vehicle crashes can be divided into the following types:

- Frontal and rear impact
- Rotational impact
- Rollover

Chemical Hazards

Chemical hazards occur due to exposure to toxic, corrosive, sensitizing or oxidative substances. During rehabilitation activities, employees are mainly at risk of being exposed to asphalt fumes from pavement works among other solvents. Exposure to asphalt fumes is linked to acute effects such as headache, fatigue, reduced appetite, breathing problems, and skin irritation (Norseth et al, 1991).

Ergonomic Hazard

Ergonomic factors, such as repetitive motion, overexertion, and manual handling lead to occupational injuries such as strains, low back pain, fatigue and others. According to Sang et al (2007), there has been, for years, an increase in rates of work-related musculoskeletal disorders in highway construction specifically and the construction industry in general. Common causes are manual material handling and awkward postures, especially when lifting.

5.2.2.2.Public Health and Safety

Most of the potential impacts on public health and safety comprise of those described in the previous sections. For instance, the impacts on water quality and availability, air quality soil quality, etc... all have consequences on human health. Nonetheless, some potential impacts, which were not yet discussed, are addressed in this section. First, during the rehabilitation activities, risk of road traffic accidents might increase in between vehicles, pedestrians and vehicles, specifically in highly populated areas surrounded by residential buildings and schools. Second, the proximity of the roads to communities and the open access to rehabilitation sites consist of a potential risk to the public, namely the risk of injuries as a consequence of falls or contact with heavy equipment. This might occur in case of unauthorized or accidental entry of residents into areas where the rehabilitation activities are taking place. This risk, however, is commonly encountered in cases of road rehabilitation projects and will be addressed through a standard set of best practices. This includes the usage of proper signage and barriers, in addition to flagmen and temporary traffic signs when necessary (refer to section 6.2.9)

Accordingly, impacts on health and safety are assessed as: negative, moderate, local, shortterm, irreversible, of high likelihood of occurrence and of medium significance

5.2.3. Potential Negative Social Impacts during Rehabilitation

Generally, during the rehabilitation activities, adverse impacts on socio-economic conditions are associated with nuisance, traffic disturbance, labor influx and increase in GBV risks mainly Sexual Exploitation and Abuse (SEA) and Sexual Harassment (SH), inappropriate labor conditions, potential child labor, social tensions, and obstruction of temporary access routes to sensitive receptors and others. Therefore, the potential impacts on socio-economic conditions of laborers onsite and the residents of the surrounding communities of Chouf R4 (El-Moghairiyeh – Mazboud – Chehime – El-Berjaine), R5a (Batloune – Kfar Nabrakh – Ain Ouzain – El-Jdeide), R6a (Ain Zhalta – Brih and Mteile – El-Fouara – Kfar Nabrakh – Maasser Beit Eddine), and R7 (Kfar Nabrakh – Wadi El-Sit) are presented below.

These expected adverse impacts of the project on socio-economic conditions will be temporary in nature, however, implementing appropriate measures to mitigate these impacts is the core responsibility of the Contractor.

5.2.2.1.Impacts on Socio-Economic Conditions of Surrounding Communities

(1) Traffic Disturbance and Nuisance

Roads under study will not be closed or shutdown, access and traffic will be secured via other alternative routes and means. This would be the case if the Contractor will be obliged to temporary close the road. As mentioned before, the location of these detours will be specified by the contractor during the rehabilitation phase. However all detours (if needed) will be on existing alternative roads (public domain properties).

During the rehabilitation works of Chouf roads potential socioeconomic impacts include, nuisance and traffic disturbance from the rehabilitation activities onsite. The most significant sources of noise and traffic are heavy machinery and the movement of transport vehicles into and from the rehabilitation site, leading to increase in commuting time and inconvenience to roads users.

(2) Potential Labor Influx and Labor Induced SEA

Potential labor influx will increase the risk of labor induced SEA towards women in the surrounding communities. SEA is defined as "any actual or attempted abuse of a position of vulnerability, differential power, or trust, for sexual purposes, including, but not limited to, profiting monetarily, socially or politically from the sexual exploitation of another" (World Bank, 2018). Sexual abuse is further defined as "the actual or threatened physical intrusion of a sexual nature, whether by force or under unequal or coercive conditions" (World Bank, 2018). In this context, project beneficiaries or members of project-affected communities may experience SEA (World Bank, 2018).

Knowing that the project is expected to employ low skilled Syrians and Lebanese already living in the community around the selected roads for rehabilitation, large labor influx of outsiders into the communities might not occur. Therefore, SEA risks towards women in the surrounding community is anticipated to be low.

(3) Obstruction of Access Routes to Sensitive Receptors

During the rehabilitation phase, the access to the road sensitive receptors might be affected due to change of accessibility, the possible detours and diversions (if needed by the Contractor), the nuisance from the presence of excavation activities and heavy machinery. Impacts on sensitive receptors might include temporary obstruction of access routes to residential units, schools, places of worship and hospitals (shown in Figure GG, Figure HH, Figure II, Figure JJ, Figure KK and Figure LL in Annex 1), as presented in section 4.3.2. The assessment showed that the most urbanized roads to be affected by the temporary obstruction of sensitive receptors are the road segments between stations [0+000-5+400] and [6+500-8+090] of Chouf R4 S1, [0+000-0+600] of Chouf R4 S2, [0+000-3+100], [4+000-6+528] of Chouf R4 S3, [0+000-1+700], [2+200-4+400] and [4+800-5900] of Chouf R5a, [5+100-8+400] and [12+500-12+700] of Chouf R6a. Kindly, refer to the sensitive receptors maps from Figure GG to Figure LL in Annex and Figure 4-16 to Figure 4-23 in section 4.3.2.

In specific, the sensitive receptors that are at a distance of less than 10 m namely, Tiny Town Nursery Lebanon (5 m away) and Marj Ali Mosque (10 m away) along Chouf R4 S1, Al Ataa High School (3 m away), and Arcadia College (7 m away) along Chouf R4 S3 will be highly impacted by the temporary obstruction of routes. Therefore, coordination with relevant municipalities, worship places and schools and external GRM will be conducted before the commencement of work.

In addition to the above-mentioned sensitive receptors, it should be noted that, although Shheem Roman Temple, an archeological site, is 60 m away, its entrance lies 15 m away from Chouf R4 S3. In This context, although the site itself is not in close proximity to the road, works in front of its entrance are expected to cause an obstruction of access routes to it. This obstruction, nonetheless, will be temporary and short-term (the site will be accessed on foot). Finally, the project will improve the road conditions in the area, which, in turn, will further enhance the mentioned site's touristic activity.

This impact will be limited for the duration of works on that section of the road. In addition, there are no expected physical impacts on these sensitive receptors, as the works are limited to the road corridor only and therefore there will be no encroachments on any private property.

5.2.2.2. Impacts on Socio-Economic Conditions of Labor

(1) Labor Induced SH

The employment of both men and women in REP project might increase the risk of SH towards female employees at the workplace. SH is defined as "Unwelcome sexual advances, requests for sexual favors, and other unwanted verbal or physical conduct of a sexual nature occurring between personnel/staff working on the project" (World Bank, 2018).

(2) Child Labor

The immense needs of vulnerable communities may result in underage workers making themselves available for work. This could result in the employment of child laborers. Employment of underage labors is a violation of the Lebanese Labor Law dated 1946. Given the type of planned rehabilitation works, children can get injured in the workplace. In this context, employers are subject to the youth employment provisions under the Lebanese Labor Law.

(3) Inadequate Labor Conditions

The project can result in poor labor conditions in the case of the violation of labor law. The project beneficiaries, Lebanese and Syrian communities, might not have work permissions or contractual protections with Contractors and their wages are to be set by the market. While Contractors should follow local labor laws, in Lebanon, monitoring of whether local labor laws are followed is not always performed. Therefore, large and vulnerable population of beneficiaries may be at risk of working for wages that are less than those recognized by the law and may be forced into accords that are not consistent with the law (e.g. work schedules or rest periods).

(4) Social tensions and conflict over job-sharing and dissatisfaction with allocation of project-generated jobs.

The project is expected provide job opportunities for both Syrians and Lebanese in host communities. Syrians already tend to work in construction activities. potential perceptions that project employment ratios favor Syrian communities might further worsen the social tensions between the two groups.

(5) Risk of under-participation or underemployment or discrimination of women

The risk of under-participation or underemployment or discrimination of women in the context of REP project will be high, if the Contractor doesn't set specific percentage of women employment to benefit from the project. Moreover, women's engagement in construction works is not common and also not encouraged, according to Lebanon's social and cultural norms.

5.2.2.3.Potential Impacts on Physical Natural Resources

The main expected impacts on Shheem Archeological site which is near Chouf R5 section 3, include dust emissions and vibration.

In case the rehabilitation activities will include excavation (shallow and deep) and other geotechnical works, there is a potential to impact archaeological materials, if present. In this context, a chance-find procedure was developed to address the management of archaeological deposits that are exposed during ground altering activities within the project area and to provide for the Contractor protocols to follow in the case of a chance archaeological find. The archaeological chance find procedure is presented in Annex 7 and should ensure that discoveries will be documented and protected as required.

5.3. Potential Positive Impacts during Operation

5.3.2. <u>Potential Positive Environmental Impacts</u>

The potential positive environmental impacts of the project are associated with enhanced road conditions.

First, improved drainage helps in decreasing contaminated storm water run-off and consequently helps limit the impact on the streams surrounding the roads in Chouf Caza. Further, slope stabilization activities will result in a positive impact as it decreases the chances of soil erosion. Improved drainage decreases likelihood of run-off water to reach and contaminate nearby soil. As a result, the project is expected to have a positive impact on soil quality during operation. Finally, the proposed rehabilitation works will result in less congestion and delays. Moreover, it is predicted that the project will increase the average speed per vehicle and reduce travel time which would typically improve the overall air quality through potential reduction in CO_2 emissions.

5.3.3. <u>Potential Positive Social Impacts</u>

Geoflint s.a.r.l, Lebanon

The social benefits of the rehabilitation works, during operation, include transport connectivity and easier access to rural, peri-urban and urban areas. Additionally, the rehabilitated roads will result in potential reduction in traffic congestion, reduced travel time and transport cost. The improvement in the safety conditions of the roads (due to improved drainage and lighting, additional safety barriers, fixing appropriate speed limit, and slope protection measures) will lead to potential reduction in road accidents, during the operation of the Chouf R4, R5a, R6a and R7. In turn, this will result in economic savings from the reduced cost of road crash injuries and fatalities. Moreover, employment opportunities will be offered for a short period of time, knowing that the Contractor will be responsible for the routine maintenance of the roads, during the one year of Defects Liability Period (post rehabilitation phase).

5.4. Potential Negative Impacts during Operation

The negative impacts assessment, during the operation phase, mainly focuses on the maintenance activities that might be required during the Defects Liability Period (one-year period). However, it is important to mention that the Contractor might not perform any maintenance activities, if not necessary.

5.4.2. <u>Potential Negative Environmental Impacts</u>

5.4.1.1.Impacts on Water and Soil Quality

Potential impacts on water quality should be considered due to the particularity of the project area, knowing that the roads in Chouf Caza either cross the nearby rivers namely, Iklim El Kharoub, Damour and Awali Rivers or cross several winter drainage channels that discharge in these rivers. In addition, Chouf R4 and R5a fall on karstic formations that have high permeability and transmissivity. Spills of chemicals and pollutants during maintenance activities can affect soil and water quality, if such activities are not managed properly.

Moreover, contaminated storm-water runoff along with sediment transport from the maintenance site into the surrounding streams is possible. Storm water runoff or a direct point source discharge can transport pollutants, deposits and residues as well as eroded materials from the site into the receiving environment. Storm water may carry with it the following:

- Spilled fuels
- Slurry from pavement milling, drillings, and excavations for drainage ditches
- Suspended particles, such as sand, slits, bentonite, cements
- Solid waste, such as plastic, paper, bottles, wood

All of the aforementioned discharges can significantly impact water quality and storm water drainage channels in the area. Proper management modalities would be crucial in order to reduce and prevent contamination of water resources surrounding the maintenance sites in Chouf Caza.

Accordingly, impacts on water and soil quality are assessed as: direct, moderate, long-term, local, irreversible, of medium likelihood of occurrence, and of medium significance

5.4.1.2.Impacts on Air Quality and Odor Emission

During the operation phase of the project, impacts on air quality are associated with maintenance activities and movement of vehicles. This includes dust and exhaust emissions. The extent of the impact will depend on type and duration of required maintenance activities.

Moreover, the main expected vehicle emissions are (World Bank, 1997):

- Nitrogen oxides (NOx) which is a by-product of fuel combustion in combustion chambers, under conditions of extreme heat and pressure,
- Hydrocarbons (HC) which are produced due to the incomplete combustion of fuel and its evaporation. The emissions of hydrocarbons are strongly correlated with the type of fuel used. The most notorious HC produced are benzene and ethylene.
- Carbon monoxide (CO) which is the result of incomplete combustion in engines
- Sulfur dioxides (SOx) emissions which are directly linked to the sulfur content of the fuel.

Accordingly, impacts on air quality are assessed as: direct, moderate, short-term, local, and irreversible, of medium likelihood of occurrence and of medium significance

5.4.1.3.Impacts on Acoustic Environment

The operational phase is expected to be associated with increased noise levels during maintenance activities. Noise is mainly associated with four main sources: a) vehicles noise, b) friction between vehicles and the road surface, c) driver behavior, and d) maintenance activities (Table 5-2) (World Bank, 1997).

Noise Source	Impacts
	Transportation vehicles generally produce noise from the engine, transmission,
Vehicle noise	suspension, braking, and stop-and go traffic conditions.
venicie noise	The noise levels are expected to increase with the poor maintenance of vehicles
	accessing the road.
	Contact between tires and pavement significantly contributes to overall traffic
Road noise	noise. The level depends on the type and condition of tires and pavement. The
	frictional noise increases with higher speed and during sudden braking.
Driver behaviour	Vehicles' horns, loud music, shouting, sudden braking or accelerating contributes
Driver beliaviour	to traffic noise.
Road maintenance	Periodically, road maintenance is generally required. Such activities will utilize
Koau maintenance	heavy machinery which will contribute to noise pollution.

 Table 5-2 Sources of acoustic pollution during road operation

The exposure to increased noise levels can affect the welfare of local residents, both physiologically and psychologically. Noise exposure is considered a source of annoyance which might result in increased stress levels and health impacts. It can cause auditory fatigue, temporary and permanent lessening of hearing ability and sleep disorders (World Bank, 1997).

Accordingly, impacts on acoustic environment are assessed as: direct, moderate, short-term, local, and reversible, of high likelihood of occurrence and of medium significance

5.4.1.4.Impacts on Biodiversity

During the operation phase of the project, in general, the impacts on biodiversity are expected to be very limited as no additional roads will be built. On the contrary, rehabilitation of existing roads will probably improve the conditions of adjacent lands and plant communities as the impacts of vehicle-generated dust from roads with poor pavement conditions will be reduced.

The main expected impacts during operation on the local ecosystem include (1) the potential sedimentation of heavy metals due to surface runoff (Batool et al, 2012) if drainage systems were not fixed; (2) the potential spills during maintenance activities, and (3) the increase in light pollution levels, when roads are equipped with additional light (the project will involve rehabilitation of lighting poles along all the studied roads and addition of poles for Chouf R4 sections 1 and 2.

Accordingly, impacts on biodiversity are assessed as: direct, moderate, local, long-term, irreversible, of high likelihood of occurrence, and of medium significance

5.4.1.5.Impacts on Energy Consumption

Energy consumption is expected to be high during the operation phase of the project due to additional lightings. Moreover, maintenance works will require the use of several heavy equipment/machinery that highly consume energy in the form of fossil fuel, leading to the depletion of fossil fuel resources.

Accordingly, impacts on energy consumption were assessed as: direct, low, short-term, local, reversible, of moderate likelihood of occurrence and of medium significance.

5.4.1.6.Impacts on Public and Workers Health and Safety

During the operation phase of the project, occupational health hazards can be attributed to maintenance-related accidents. Proper supervision and the implementation of adequate safety measures will limit the occurrence of accidents from maintenance activities. Any maintenance works and their potential impacts are expected to be similar in nature to those of this project's rehabilitation phase (disturbance of traffic and road accidents).

Accordingly, impacts on health and safety are assessed as: direct, moderate, local, short-term, reversible, of medium likelihood of occurrence and of medium significance

5.5. Summary of Potential Environmental Impacts

Rehabilitation phase

During the rehabilitation phase of the project, the impact on water and air quality are expected to be of medium and high significance respectively.

Table 5-3 Summary of	potential negative environmental impacts during rehabilitation

Environmental	Impact	Significance
Receptor	Impact	Significance

Geoflint s.a.r.l, Lebanon

	Accidental leakages of concrete pouring, toxic asphalt substances, chemical paints	Excavations, milling and drillings	Contaminated storm water runoff	Domestic-like solid waste (plastic, paper, bottles and others)	Waste such as old asphalt layers, crushed sub base aggregates	Vehicles transporting workers	Delivery vehicles	Unloading and open storage of raw materials	Odors from asphalt fumes	Mobilization and use of are heavy machinery	Changes in available views of the landscape	Exposure to environmental emissions	Road traffic accidents	Handling heavy machinery	Physical, chemical, biological and ergonomic hazards	
Water Quality	Х	Х	Х	Х												
Soil Quality	Х	Х	Х	Х	Х					_						
Air Quality		Х				Х	X	Х	Х							
Acoustic Environment		х				х	x			х						
Biodiversity	X	х	х	х	х						х					
Visual Amenity	A	Λ	Λ	Λ	л						X					
Existing Infrastructure		x														
Resources Consumption										х						
Health and Safety												х	х	х	Х	

Operation phase

Summary of negative environmental impacts during the operation phase are presented in Table 5-4.

Environmental Receptor		Impact							
	Accidental spills of chemicals and pollutants	Dust and exhaust emissions	Use of vehicles heavy equipment and machinery	Accidents from Handling of heavy machinery	Disturbance of traffic and road accidents	Light and noise pollution			
Water and Soil Quality	Х								
Air Quality		Х	Х						
Acoustic Environment			Х						
Biodiversity	Х	Х				Х			
Resources Consumption			Х						
Health and Safety				Х	Х				

Table 5-4 Summary of	[°] potential negative	e environmental im	pacts during operation
Tuble 5 4 Summary of	potential negative	c chi i n onnichtar mi	pacto auring operation

Significance		
High		
Medium		
Low		
Negligible		

During the operation phase of the project, the main environmental positive impacts are presented in Table 5-5.

Table 5-5 Summary of positive environmental impacts duri	ng operation
--	--------------

Environmental Component	Positive Impacts
Water quality	Decreased contaminated storm-water runoff due to the
1	improved drainage
Soil quality	Decreased chances of soil erosion due to slope
Soil quality	stabilization
	Improvement in the overall air quality through
A in quality	potential reduction in CO ₂ emissions, as a result of
Air quality	increased the average speed per vehicle and reduced
	travel time

5.6. Summary of Potential Social Impacts

Rehabilitation Phase

Summary of expected positive and negative social impacts of the project during its rehabilitation are presented in Table 5-6.

Table 5-6 Summary of potential positive and negative social impacts during rehabilitation Potential Positive Social Impacts

- Creating direct and indirect short-term jobs for Lebanese and Syrians living in the surrounding community
- Enhancing economic development and livelihood opportunities
- Strengthening Lebanese and Syrian workers' skills and experience in road rehabilitation and maintenance

Potential Negative Social Impacts

- Potential Labor influx (in case the Contractor doesn't recruit labor from the surrounding community) and potential risk of labor induced SH towards female workers and SEA towards women in the surrounding community.
- Potential risk of child labor
- Poor labor conditions
- Dissatisfaction with job allocation and social tensions
- Risk of under-participation or underemployment of women
- Nuisance and traffic disturbance
- Temporary obstruction of access routes to sensitive receptors

Operation Phase

Summary of expected positive social impacts of the project during its operation are presented in Table 5-7.

Table 5-7 Summary of potential positive social impacts during operation

Potential Positive Social Impacts

- Enhanced transport connectivity
- Potential reduction in traffic congestion, reduced travel time and transport cost
- Economic savings from the reduced cost of road crash injuries and fatalities
- Short-term employment opportunities for routine maintenance (during the first year of operation) however this can be associated with potential SEA/SH in case of Potential Labour influx

6. Mitigation of Environmental and Social Impacts

6.2. Environmental Mitigation Measures during Rehabilitation

As part of the ESMP, mitigation refers to the set of measures taken to eliminate, reduce, or remedy potential undesirable effects resulting from the rehabilitation of the proposed project.

Generally, mitigation measures are to be considered in all the developmental stages of the project. Mitigation is a description of the measures visualized in order to avoid, reduce and where practicable remedy significant adverse impacts. In this context, this section lists the recommended mitigation measures to be implemented during the rehabilitation of the concerned roads in Chouf, namely Chouf R4 (El-Moghairiyeh – Mazboud – Chehime – El-Berjaine), R5a (Batloune – Kfar Nabrakh – Ain Ouzain – El-Jdeide), R6a (Ain Zhalta – Brih and Mteile – El-Fouara – Kfar Nabrakh – Maasser Beit Eddine), and R7 (Kfar Nabrakh – Wadi El-Sit).

6.2.2. <u>Water and Soil Quality</u>

Impacts on water and soil quality were assessed as: direct, high, local, short-term, irreversible, of high likelihood of occurrence and of medium significance. Thus, the proposed mitigation measures include:

Control of Soil Manipulation Activities

- Installation of retaining walls before starting with drainage ditch excavations to block soil erosion
- Excavations for drainage channels should be carried out in complete precision
- Placement of geotextile silt traps as appropriate, especially in areas close to water bodies, knowing that the roads in Chouf Caza either cross the nearby rivers namely, Iklim El Kharoub, Damour and Awali Rivers or cross several winter drainage channels that discharge in these rivers.

Control of Accidental Spills

- All refueling and maintenance operations shall take place off-site, vehicles should be fueled up before arriving to the road section
- A spill response plan shall be in place and all workers should be trained on its implementation.

Management of Solid Waste and Wastewater

- Good site practices including the effective disposal of all wastes generated on-site should be adopted.
- The generated waste onsite should be properly segregated at source into recyclables and organic waste in appropriately labelled waste bins. Sorting at source of domestic and general waste should be implemented.

- Sufficient waste disposal points must be provided and regular collection for disposal must take place near the road.
- Adequate bins for collection and storage of waste materials should be provided.
- Prevent the overfilling of the waste containers.
- Wastewater shall not be discharged onto the open ground or into any water body. In case the portacabin toilet is not close enough to the existing network to be linked directly to it, the portacabin toilet will be linked to a polyethylene storage tank. If so, the following should be done:
 - A specialized Contractor will be selected to periodically collect (pump out) the wastewater from the polyethylene tank.
 - The supervising consultant should inspect it regularly to check for any leakages and to ensure that the generated wastewater is properly collected before it's full.
- Domestic-like waste shall be removed daily from the site.
- Excavated soil should be stored and transported offsite to a nearest licensed/controlled dumpsite due to possible heavy metal contamination.
- Any excavated unsuitable material should be removed from site within 24 hours. Reuse of contaminated soil material is prohibited and random disposal of this material in open abandoned areas is never allowed.

Control of Storm-water Runoff

- In case of temporary storage of excavated materials, accidental contamination or spills of the removed soil should be avoided to limit contamination of storm water runoff and in turn the surrounding streams.
- Any stockpiled construction material should be covered with an impermeable layer to avoid contamination of storm-water runoff.

6.2.3. <u>Air Quality</u>

Impacts on air quality were assessed as: direct, high, local, medium-term, irreversible, of high likelihood of occurrence and of high significance. Thus, the proposed mitigation measures include:

Control of Exhaust Emissions

- Ensuring maintenance of all construction equipment regularly, at least once a month.
- Machinery and equipment should be equipped with air pollution control equipment that should be monitored regularly to ensure its effective operation.
- Avoiding idling time of machinery.
- Ensuring regular maintenance of vehicles.

Control of Dust Emissions

- Using dust-suppression methods to reduce emission of particulate matter into the surroundings.
- Prohibit dust-generating activities during excessively windy periods.
- Prohibit burning of generated waste material.

- Covering raw materials stockpiles with plastic impermeable layers, when raw materials are not in use.
- Avoid excessive vehicular movement on unpaved roads.
- Vehicle maximum speed limit in work zones should be decreased to 25 km/hr.
- Trucks hauling raw materials into the rehabilitation site should be covered properly with tarpaulins.
- All trucks and vehicles exiting the rehabilitation site should be dust-free.
- Stockpiles of fine material such as topsoil material, aggregates etc. shall be protected from wind.
- In case of asphalt milling, spray water on exposed surfaces during dry periods especially near schools, hospitals, rural communities, agricultural areas, etc...
- Maintaining stockpiles at minimum heights
- Contractors shall regularly inspect stockpiles, exposed work areas and rehabilitation work practices.
- Spills or leakages are effectively recorded and reported to the adequate management entity, along with immediate clean-up.
- Daily cleaning of streets and pathways in vicinity of rehabilitation site that are affected by soil and dust

Control of Odor Emissions

• Transport trucks, specifically trucks transporting asphalt, are to be tightly covered at all hauling times to reduce as much as possible release of unpleasant odors.

6.2.4. <u>Acoustic Environment</u>

Impacts on acoustic environment were assessed as: direct, moderate, local, short-term, reversible, of high likelihood of occurrence and of medium significance. Thus, the proposed mitigation measures include:

During the road bypass rehabilitation works, excessive noise emissions can be reduced by adopting the following measures:

- Applying an appropriate schedule to avoid any works that may cause noise and vibration, specifically during 8 am to 4 pm. Any nighttime activities should be done using noise reducing means or low-noise technologies.
- Using vehicles and equipment that meet national standards for noise and vibration.
- Regular maintenance of the machinery, equipment and vehicle should be carried out to prevent excessive noise.
- Publishing and registering allowed working time of construction machines with local authorities and ensuring strict compliance with set times.
- Restricting the use of noisy machines and/or adopting noise-reducing means (silencers) for construction machines, especially near sensitive areas.

6.2.5. <u>Biodiversity</u>

Impacts on the biodiversity were assessed as: direct, moderate, local, medium-term, irreversible, of medium likelihood of occurrence and of medium significance. Thus, the proposed mitigation measures are:

Induced negative impacts of road projects on biodiversity can be minimized by taking special care when passing through rich or critical natural ecosystems (wooded lands, riparian habitats...etc.).

- A waste management plan must be adopted to avoid contaminating the soil and water and hence affecting the local biota;
- Workers should be instructed to protect flora and fauna when feasible as well as their habitats;
- Washing of vehicles and machinery should be done offsite and away from particular biotopes (wooded lands and riparian ecosystems namely along Chouf R4 section 3 (stations 3+100; 5+600;0+800; and 0+600) and riparian habitats (Chouf R4 stations 0+600, 3+000, and 6+500, Chouf R6a at Station 0+000 and Chouf R7 before station 2+140)
- Solid waste, rehabilitation debris should not be dumped into the natural habitats that are adjacent to the roads (avoid discharge in Damour and IEK rivers);
- Restricting the use of noisy machines and/or adopting noise-reducing means (silencers) for rehabilitation machines.
- Water spraying must be done frequently in order to avoid dust accumulation on adjacent vegetation.
- Green lights are recommended near wooded lands (if additional lighting is deemed necessary during the rehabilitation phase, namely the case for Chouf R4) (if available in the market)
- If feasible, rehabilitation activities can be avoided during the migration period (generally, early-September late May, mid Mars-early May) for Chouf R6a. This will avoid disturbing passenger birds.
- Road cross-section must be fixed during the rehabilitation phase to reduce the impact on biodiversity, for example, by flattening side slopes. This makes crossing easier for animals that find roads a physical barrier (WB). Also, providing longer sight lines for drivers is recommended as it can reduce collisions with animals by allowing more reaction time.

6.2.6. Existing Infrastructure

The impacts on the existing infrastructure were assessed as direct, moderate, local, short-term, reversible, of medium likelihood of occurrence, and of low significance. Following are the mitigation measures:

- Prepare procedures for rapid notification to the concerned Municipality or public entity and assistance with re-instatement, in the event of any disruption of public utilities.
- Splitting works into the road segments will be done to ensure quick progression through road while causing minimal disruption to traffic.

6.2.7. Visual Amenity

The impacts on visual intrusion were assessed as of negligible significance. Thus, the proposed mitigation measures are:

- Covering of temporary stockpiled excavations on the side of the road
- Ensuring that the light source is the minimum intensity for the required purpose;
- Ensuring that lights are turned off by timer or manually when they are not needed;
- Ensuring that fittings are chosen that direct light accurately to where it is needed;
- Ensuring that the type of light chosen is the least likely to cause light pollution;

6.2.8. <u>Resources Consumption</u>

Impacts on resources consumption were assessed as: direct, high, moderate, short-term, irreversible, of high likelihood of occurrence and of medium significance. Thus, the proposed mitigation measures include:

Energy Demand Control

- Ensuring that equipment that are not in use are turned off.
- Conducting regular maintenance and efficient operation of machinery.
- Vehicles should not be allowed to remain idle for long periods.
- Recording monthly fuel consumption.

Raw Material Demand Control

In the context of the project, the Contractor must acquire the required raw materials from a licensed quarry.

6.2.9. <u>Health and Safety</u>

6.1.8.1.Occupational Health and Safety (OHS)

Impacts on health and safety were assessed as: negative, moderate, local, short-term, irreversible, of high likelihood of occurrence and of medium significance.

According to WBG (2007), preventive and protective measures should be introduced according to the following order of priority:

- Elimination through eradicating the activity or source of risk from the work process, such as by substituting a hazardous chemical by a safer chemical.
- Control through adopting engineering controls at the source of impact, such as by acoustic insulation.
- Minimization through designing safe work systems and administrative or institutional control measures, such as by job rotation or training safe work procedures.
- Limitation through providing, using, and maintaining appropriate PPE in conjunction with training, such as by using masks and gloves.

Specific measures according to WBG (2007) to limit impacts due to the open nature of rehabilitation sites and their proximity to the community include:

- Measures to prevent unauthorized access to dangerous areas should be in place
- Openings should be sealed by gates or removable chains
- Fall prevention and protection measures should be implemented, such as the installation of guardrails with mid-rails and toe boards at the edge of any fall hazard area
- Signage should be in accordance with international standards and be well known to, and easily understood by workers, visitors and the general public as appropriate
- Marking all energized electrical devices and lines with warning signs
- Establishing rights-of-way, site speed limits, vehicle inspection requirements, operating rules and procedures, and control of traffic patterns or direction

Training of Personnel

Training is an essential component of safety and health management since workers who perform tasks without adequate training can cause themselves or others serious injuries or even death. Therefore, the following trainings should be implemented (Muiruri & Mulinge, 2014):

- Ensure that all workers are given proper site-specific instructions on occupational health and safety prior to commencing work.
- The Occupational Health and Safety training should consist of hazard awareness and control measures.
- The training should ensure proper usage of personal protective equipment (PPE).
- The trainees should acquire knowledge of emergency procedures and preventive actions.
- There should also be job-specific health and safety training.
- Additional training should be provided if risks change.
- Refresher training should be provided periodically, if skills are not frequently used.

Noise Emissions

According to WBG (2007), the following should be implemented:

- Employees should not be exposed to a noise level greater than 85 dB (A) for a duration of more than 8 hours per day without hearing protection.
- Another way of protection can be achieved through limiting the duration of noise exposure. For instance, for every 3 dB (A) increase in sound levels, the allowed exposure period should be reduced by 50 percent.
- Periodic medical hearing checks should be performed on employees who are exposed to high noise levels.

Health and Safety Signs

Examples of signs that must be present at the rehabilitation site include but are not limited to the following (DOLIDAR, 2017):

- Wear safety helmets and reflective jackets
- Permit to work areas

- Falling Hazard, Use safety belt
- Watch for moving equipment
- Wear safety footwear
- Wear hearing protection
- Wear eye protection
- First aid
- Danger of electricity
- No smoking
- Work in progress
- Stop and go

First Aid and Injuries

The availability of first aid kits and the adoption of the following recommendations is essential in order to respond quickly and efficiently to any accident or injury:

- At least one laborer per each group of workers onsite should be appointed to respond to emergency cases, on condition that adequate first aid training is provided.
- One employee for every 25 employees on site should be trained in first aid. The assigned personnel should be provided with appropriate identification, including a red hard hat with a white "red cross" symbol and an identification badge (CDR, 2007).
- All workers onsite should know where the first aid facilities are located and how to adequately use first aid kits.
- A full list of nearby hospitals, medical centers and emergency contact numbers should be provided to workers onsite.
- All injuries or accidents at the rehabilitation site should be reported immediately and the Contractor should maintain and keep a record of accidents or illnesses.
- Designing machines to eliminate trap hazards and ensuring that extremities are kept out of harm's way under normal operating conditions.
- Turning off or disconnecting machinery with exposed moving parts.
- Marking all energized electrical devices and lines with warning signs.
- Checking all electrical cords, cables and hand power tools for frayed and exposed cords and following manufacture recommendations for maximum permitted operational voltage.
- Protecting power cords and extensions from physical damages like traffic and environmental factors like getting wet from rain.
- Use mechanical assists to eliminate or reduce exertions required to lift heavy material, hold tools and work objects.

Personal Protective Equipment (PPE)

Proper use of PPEs is essential to limit the occurrence of occupational hazards. Accordingly, the following should be implemented (DOLIDAR, 2017):

• An adequate supply of suitable personnel protective equipment (PPE) such as hard hats, safety boots, reflective jackets, and others should be maintained.

- The PPEs (specifically hard hat and reflective jacket) provided to managers and safety officers should have a different color than the PPEs of the rehabilitation workers onsite.
- Ensure that workers wear PPEs all the time during working hours.
- Workers must be trained on the proper and effective use of personal protective equipment.
- Workers should be aware of the potential risks that they might encounter, in case of not wearing their PPEs.
- Where there is a risk of injury from falling objects, safety helmets must be provided, and worn by the workers.
- Adequate eye protection should be provided and worn whenever there is a possibility of eye injuries.
- When working in an area or with machines that have high noise levels, hearing protection must be worn.
- Gloves must be provided to the workers and the type of the gloves must be appropriate to the type of work being executed.
- Respiratory protection appropriate to a given working activity should be provided to the workers who are exposed to respiratory hazards.

The following PPE should be used when handling and working with asphalt (NIOSH, 2003):

- Wearing thermally insulated gloves to keep asphalt from burning or irritating the skin.
- Wearing long-sleeve shirts and long pants without cuffs and keeping the sleeves rolled down and close to the collar.
- Wearing Steel-toed safety shoes.
- Wearing a face shield, not just safety glasses.

The following mitigation measures should be adopted by labor when handling and working with asphalt (NIOSH, 2003):

- Never stick your head in an asphalt tank or mixing container.
- Never lean over a kettle. Stay upwind from asphalt if possible.
- Enclosing mixing and stirring operations.
- Stop what you're doing if you notice symptoms. Ask your foreman for advice.
- Keep asphalt off your skin and out of your eyes.
- If you do get asphalt in your eyes, flush with water for 15 minutes.
- Eating, drinking and smoking are prohibited during any asphalt activity.

6.1.8.2.Public Health and Safety (PHS)

Site Layout and Planning

- Designing carefully the rehabilitation site in order to avoid or reduce accidents due to trips, slips, and collisions (General layouts are set in Annex 3).
- Providing roads within the zones being rehabilitated with speed limits signs of 25 km/hr to decrease risks of collisions and accidents.
- Restricting access to the zones of unfinished works and providing guards to control entrances and exits.

No work activities are to be conducted without the presence of barriers, temporary traffic lights, and flagmen if necessary, which are required to warn the public of the existing rehabilitation site and its activities.

Traffic Diversion

Exact locations and distances of detours are to be set by The Contractor. These points are set according to work progress, location and traffic. As such, general precautionary measures are provided to be considered when selecting the detour. It is important to note that the project will not use or rent land for the purpose of diversions. Moreover, illustrated detour signage should be displayed around the site as necessary. In addition, the approximate location of signs is shown on the drawings (Annex 3). Exact locations are to be determined on site upon engineer's approval.

- The contractor must make informed route choices, thereby avoiding areas with a high risk of erosion or slope instability, or which are particularly sensitive of fuel spills, and to contamination, where feasible.
- The Contractor has to ensure access diversions for traffic at each stage of work and to provide all necessary requirements to facilitate the continuity of traffic circulation.
- Prior to any works, the Contractor shall submit to the engineer a detailed method statement showing and describing the following:
 - The division of the works into phases and sections
 - The various traffic diversions related to each phase of the works.
 - The temporary diversion of the different services and utilities (avoid continuous disturbance).
- Adequate warning signs and security of the site, namely through barriers, should be provided during non-working hours.
- Where the pavement crosses service entrances (houses or shops) which are higher or lower than the pavement edge level, the Contractor has to construct concrete steps as directed by the engineer on site. Steps are constructed wherever the difference in elevation between the entrance and pavement levels are more than 250 mm.
- In case where the pavement edge limit crosses a parking or a pedestrian footpath, a depressed sidewalk curb shall be applied as shown on drawings (Annex 3) and directed by the engineer.

Noise Emissions

- Noise levels should be maintained within the national permissible limits (presented in Table 2-4) and limited to working hours as allowed by obtained permits.
- Transportation of rehabilitation material during regular working hours should be minimized, when possible.

6.3. Environmental Mitigation Measures during Operation

6.3.2. <u>Water and Soil Quality</u>

Geoflint s.a.r.l, Lebanon

The impacts of the project on water and soil quality were assessed as: direct, moderate, longterm, local, and irreversible, of medium likelihood of occurrence and of moderate significance. Therefore, the proposed mitigation measures include the following:

- All refueling and maintenance operations shall take place off-site, vehicles should be fueled up before arriving to the road section
- A spill response plan shall be in place and all workers should be trained on its implementation.
- Provision of adequate bins for collection and storage of waste material including litterbins and waste skips
- Preventing the overfilling of the waste containers placed on the road

Also, regarding the control of Storm-water Runoff in the case of maintenance and cleaning activities, it is recommended to maintain the cleaning of the stormwater channels especially before the start of the rainy season and continually collect solid waste in order to prevent the blockage of the drainage system.

6.3.3. <u>Air Quality</u>

The impacts on the air quality were assessed as: direct, moderate, short-term, local, and irreversible, of medium likelihood of occurrence and of medium significance. Therefore, the proposed mitigation measures include the following:

- Ensuring maintenance of all construction equipment regularly, at least once a month.
- Machinery and equipment should be equipped with air pollution control equipment that should be monitored regularly to ensure its effective operation.
- Avoiding idling time of machinery.
- Using dust-suppression methods to reduce emission of particulate matter into the surroundings.
- Prohibit dust-generating activities during excessively windy periods.
- Vehicle maximum speed limit in work zones should be decreased to 25 km/hr.

6.3.4. <u>Acoustic Environment</u>

The impacts on the acoustic environment were assessed as: direct, moderate, short-term, local, and reversible, of high likelihood of occurrence and of medium significance. Therefore, the main proposed mitigation measure includes applying an appropriate schedule for maintenance activities to avoid any works that may cause noise and vibration, specifically during 8 am to 4 pm. Any nighttime activities should be done using noise reducing means or low-noise technologies.

6.3.5. <u>Biodiversity</u>

Impacts were assessed as direct, moderate, local, long-term, irreversible, of high likelihood of occurrence, and of medium significance. In this context, mitigation measures include:

During the operation of the project, maintenance activities must be conducted properly in order to avoid spillages and natural habitats (e.g. riparian habitats) contamination (specifically where

Chouf R4 crosses IEK river at stations 0+600, 3+000, and 6+500, Chouf R6a intersects with Damour River at Station 0+000 and Chouf R7 intersects with Damour river before station 2+140).Moreover, given that light pollution will increase as lighting poles will be fixed and added (Chouf R4), however, if green³ lights are to be used (if available in the market), the local fauna will be less disturbed.

Finally, road cross-section must be fixed during the rehabilitation phase to reduce the impact on biodiversity when roads are operational, for example, by flattening side slopes. This makes crossing easier for animals that find roads a physical barrier (WB). Also, providing longer sight lines for drivers is recommended as it can reduce collisions with animals by allowing more reaction time.

6.3.6. Energy Consumption

The impacts on energy consumption were assessed as: direct, low, short-term, local, reversible, of moderate likelihood of occurrence, and of medium significance. Therefore, in order to reduce energy consumption, the following should be applied:

- Equipment should be turned off when not in use.
- Vehicles should not be allowed to remain idle for long periods.
- Recording monthly fuel consumption.

6.3.7. <u>Public and Workers Health and Safety</u>

The impacts on health and safety are assessed as: direct, low, local, short-term, reversible, of medium likelihood of occurrence and of medium significance. Thus, in order to reduce the impacts on health and safety, the following mitigation measures should be applied:

- Ensure that during maintenance all employees utilize appropriate personal protective equipment (e.g. hard hats, steel toe boots, respirators) and are well trained on occupational health and safety.
- Ensure public safety by informing local citizens of the maintenance activities to be performed provided through the use of media, public announcements, and signage.

6.4. Social Mitigation measures during rehabilitation

6.4.2. <u>Mitigation Measures on Socio-Economic Conditions of Surrounding Communities</u>

(1)Traffic Disturbance and Nuisance

In order to reduce the impact of traffic disturbance and nuisance on the surrounding communities, the following measures should be implemented:

- Full coordination with the Municipality before and during the rehabilitation to avoid/minimize any potential impact
- Adequate warning, signing, delineation and channeling at least 500 m down and upgradient from the rehabilitation site must be provided by the project proponents.
- Movement of delivery vehicles outside the site should be restricted to off-peak traffic hours.

- Speed limitation signs should be installed at the access points.
- Full road closures won't be done as all closures will be of partial nature; detours will comprise of merely temporary diversions. In this context, the Contractor has to prepare rehabilitation methods and program of work taking into consideration safety and non-stop traffic along the road (refer to Annex 3).
- Commencement works should not be allowed prior to placing all the required temporary signs, traffic lights, flagmen, etc... wherever and whenever required. Typical signs used are those that indicate the presence of a diversion ahead, the end of diversion, in addition to signs indicating there are works ahead, among others.
- Clear communication with all PAPs and a robust GRM that is streamlined and fully functional are essential before commencement of work in order to mitigate traffic nuisance
- The Contractor has to ensure access diversions for traffic at each stage of work and to provide all necessary requirements to facilitate the continuity of traffic circulation.

(2)Potential Labor Influx and Labor Induced SEA

Although SEA risks towards women in the surrounding community is anticipated to be low, implementing measures to avoid the risk is essential to ensure that labor uphold acceptable behavioral manners when interacting with local communities. Therefore, in order to avoid the risk of SEA incidents towards female inhabitants of the surrounding communities, the following measures are highly recommended:

- Providing workers with the necessary training and awareness raising session on issues regarding SEA, prior to signing the CoC
- Obliging employees to attend an induction training course prior to commencing work on site to ensure they are familiar with the company's commitments to address GBV, in specific, SEA and the project's CoC.
- Repeating training and awareness raising on a regular basis as new staff commence work on the project.
- Informing laborers regarding national laws that prosecute perpetrators of SEA
- Providing CoC in a language understood by the workers who will sign the CoC.
- Ensuring requirements in CoCs are clearly understood by those signing it.
- Ensuring that the sanctions embodied in the CoC are be clearly explained.
- Ensuring that workers at the rehabilitation site sign the Code of Conduct (CoC) (refer to Annex 4) that targets GBV risks, specifically SEA induced by labor influx, and penalizes the perpetrators of SEA.
- Verifying that GRM (refer to section 8.2) is adequately implemented to record complaints from the surrounding communities, to find adequate resolutions and implement corrective actions.
- Ensure the availability of a GRM with multiple channels to initiate a GBV complaint, which ensures confidential reporting with safe and ethical documenting of GBV cases, including SEA and SH.

(3)Obstruction of Access Routes to Sensitive Receptors

In order to minimize the temporary obstruction of access routes to residential units, schools, places of worship and hospitals, the Contractor should ensure adequate and timely communication with the concerned municipalities, schools/worship places and dissemination of project-related work schedule with the surrounding community. In other words, the nearby communities including the shops' owners, worship places and schools should be informed of the exact timing of activities prior to the commencement of works. A robust and external GRM should be clearly communicated and adequately disseminated before the commencement of work as well.

Further the rehabilitation works should not be performed during peak traffic hours (e.g. works can take place when students are already at school) and during the work hours of the surrounding commercial areas (mainly Chouf R4 sections 1 and 2, and Chouf R5a). It is preferable to perform some of the works that are not noisy at night to ensure that access to surrounding schools, commercial and residential areas is not hindered. Also, during rehabilitation of long roads, the Contractor should work on one small segment at a time, to avoid disturbance of the surrounding sensitive receptors for a long period of time and the Contarctor should ensure timely completion of the rehabilitation phase.

In addition, passing corridor should be maintained within the alignment to grant access to nearby properties and access to small shops, places of worship and schools should not be blocked by installing wooden boards. Proper installation of sign boards in culturally appropriate languages and written in clear and understandable manner is essential.

6.4.3. <u>Mitigation Measures on Socio-Economic Conditions of Labor</u>

(1)Labor Induced SH

Although women participation in rehabilitation works is expected to be low, adequate measures should be addressed to avoid the risk for labor induced SH.

Therefore, laborers should be provided with training sessions and awareness campaigns on SH to ensure that they are aware of issues related to women, social norms and the importance of maintaining and respecting gender equality.

The CoC should be enforced to project laborers (in a language understood by all workers). Additionally, the Contractor should ensure that CoC requirements and sanctions to be applied, if breached, are well understood by signatories, prior to signing the CoC. Further, it is important to ensure that a proper GRM is established to address any kind of violations to the signed CoC. In addition, the GRM should include an anonymous channel to ensure confidentiality and protection to GBV survivors reporting incidents.

(2)Child labor

The project should closely monitor the risk of child labor and should have measures in contracts to ensure that those below the working age are not hired and ensure that labor law of Lebanon is followed. In this context, a labor registry and age verification must be maintained during the whole rehabilitation phase. Also, penalty provisions should be available for hiring child labor.

Additionally, during the employment procedure, the Contractor or sub-Contractor should abide by the Lebanese Labor Law dated 1946.

(3)Inadequate Labor Conditions

Safety and protection of workers should be ensured within the contracts provided by the Contractor and continuous monitoring is required to maintain adequate labor and contractual conditions. Further, in order to counter inadequate working circumstances that would make both Syrian and low-skilled Lebanese worker at higher risk of exploitation, appropriate rules and regulations should be implemented in order to ensure the protection of laborers.

Contractors should be forced to abide by the specified Lebanese law determining the minimum wage and minimum working age for children, as per the law, and to comply with, working conditions and hours (as specified in the legal section).

(4)Social tensions and conflict over job-sharing and dissatisfaction with allocation of project-generated jobs.

Clear criteria for job selection and allocation should be adopted accounting for the ratio of Syrian and Lebanese community workers in Chouf Caza and types of positions available. Moreover, it is important to avoid competition between Syrian workforce willing to accept lower wages and skilled Lebanese labor. Hence, the Contractor should ensure a fair allocation of job opportunities, and most importantly non-discrimination and fair treatment (such as equal wages/benefits and working conditions) should be ensured among workers. In this context, the Contractor must comply with Decision 29/1 dated 2018 which restricts significant number of jobs to Lebanese only and allows Syrians to occupy jobs that are not restricted to Lebanese, these are maninly covering the construction sector.Finally,clear communication with all affected workers and a robust GRM are essential to mitigate the potential risk of social tensions or dissatisfaction among Syrian and Lebanese workers.

(5)Under-participation or underemployment or discrimination of women

The following measures should be adopted to ensure women employment by the Contractor:

- Setting minimum percentage of women at the employment phase.
- The project should ensure that gender equality is attained when it comes to recruitment, salary levels and others
- Promoting the employment of females in appropriate jobs such as managerial or administrative positions and giving the opportunity to women to decide the suitable operations that they can perform
- Encouraging women through awareness campaigns on the importance of employment in such project in order to enhance their livelihoods.

6.4.4. <u>Mitigation Measrues on Physical Cultural Resources</u>

A chance-find procedure was developed to address the possibility of archaeological deposits becoming exposed during ground altering activities within the project area and to provide

protocols to follow in the case of a chance archaeological find to ensure that archaeological sites are documented and protected as required (refer to Annex 7).

All on site personnel and contractors should be informed of the Archaeological Chance Find Procedure and have access to a copy while on site. Further, the ESMP requests (1) close coordination between the Contractor and the Directorate General of Antiquities if needed for Chouf R4 section 3 and (2) a Work Method Statement for section 3 must be provided by the contractor. Some of the main measures to avoid any impacts on the temples include:

- Designate a guard to monitor work activities for this specific section of Chouf R4 section 3
- Delineate the site area in order to prevent any damage or loss of removable objects
- Leaving a buffer zone between the site and the road to be rehabilitated
- Spray water on exposed surfaces during dry periods especially near schools, hospitals, rural communities, etc.
- Cover all dust generating loads carried in open trucks.

6.5. Social Mitigation Measures during Operation

Rehabilitation works under REP will lead to positive social impacts due to improvement in road conditions such as lighting. This will increase visibility which will contribute to safer environment for women and reduce the probability of SEA. However, some measures are necessary to ensure that positive impacts are maximized. These measures include the following:

- Ensure that workers during the maintenance phase are trained and well understood prior to signing the CoC that targets GBV risks (mainly SEA and SH) and penalizes the perpetrators of GBV.
- Ensure that streamlined and multi-channeled GRM mechanism is functional to receive any public concerns throughout this phase and to address the received complaints within the set timeframe (specified in section 8.2)

7. Environmental and Social Management and Monitoring Plan

Environmental and social management and monitoring are essential to ensure that the identified impacts are maintained within the allowable levels, unanticipated impacts are mitigated at an early stage, and the expected project benefits are realized. Thus, the main aim is to assist in the systematic and prompt recognition of problems, encouraging effective preventive and mitigation measures and ultimately achieving the goal of good environmental and social performance. A sound understanding of environmental priorities and policies, properly managing the project, acknowledging the regulatory requirements and keeping updated operational information are fundamental to ensure the effective and satisfactory environmental performance.

7.1.Institutional Setup and Capacity Building

The project works will be executed on the main road network which is under the jurisdiction of the MoPWT. In Lebanon, donor-funded road works projects are implemented by CDR upon the request of the Council of Ministers (CoM). Therefore, in the context of REP project, CDR (Road and Transport Department) will execute the project on behalf of the government/MoPWT.

In order to achieve proper environmental management and monitoring, a clear, functional institutional structure was defined (refer to Figure 7-1). During the rehabilitation phase, the Contractor would be the primary actor; ensuring compliance of works with the different items specified in the environmental and social management plan. Accordingly, the Contractor will be supervised by several entities appointed by CDR. CDR will be responsible for constant monitoring of the rehabilitation works through weekly reports (sent by the Contractor) and site visits, ensuring and enforcing mitigation measures.

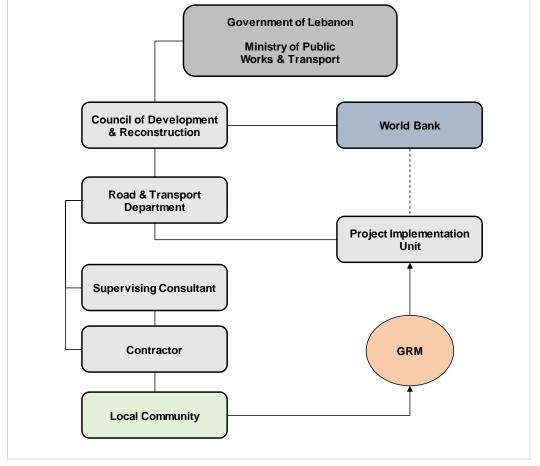
More specifically, the CDR will develop a Project Implementation Unit (PIU) dedicated to the project, which includes social and environmental specialists to monitor and evaluate the project. Moreover, it will engage a supervising consultant to directly monitor the Contractor. In this context, planning, implementation and supervision of environmental safeguards will thus take place at different stages (a) PIU, (b) Supervising Consultant, and (c) Contractor.

PIU will be responsible for providing the overall plan direction, technical support, appraisal and validation of environmental and social management plans, and monitoring of environmental compliance and progress reporting to the World Bank. The responsibility of implementation and management of environmental/social safeguards by the PIU will be coupled with the assignment of supervising consultant (focal point(s) for environmental and social safeguards) who will be in charge of ensuring sound application of the ESMP. Finally, implementation of the ESMPs will mainly be the Contractors' duty and consequently the Contractor will have to appoint qualified environmental, health and safety consultant and a social development consultant in order to ensure compliance with the ESMPs during the rehabilitation phase of the project.

The main concerned municipalities will be involved in managing and communicating citizens' potential complaints to the CDR (PIU).

Geoflint s.a.r.l, Lebanon

Figure 7-1 Institutional setup



7.1.1. <u>Training</u>

Despite the institutions' previous experiences in implementing similar projects, institutional capacity development would be beneficial to ensure proper implementation and supervision of the suggested mitigation measures and monitoring program. For instance, human resources can be improved through training and regular follow-up.

In order to ensure safeguard procedures, instruments and monitoring needs of the REP are well understood by the Contractor staff, CDR (i.e. the supervising consultant) will provide trainings. These trainings aim to familiarize the Contractor's staff on the following guidelines and instruments:

- i. World Bank's safeguard policies;
- ii. National environmental regulations (the main social and environmental legal texts listed in the legal section of this ESMP);
- iii. Safeguards planning, management and monitoring requirements of the REP as specified in the ESMP;
- iv. GRM

7.2. Mitigation Plans

7.2.1. Environmental and Social Mitigation Plans

Table 7-1 Environmental and social Management Plan in Rehabilitation Phase

Source of Impact	Project Activities	Proposed Mitigation Measures	Responsibility	Cost Estimation (USD)
Emission	•			•
Air Emissions/Odors	Generation of dusts, exhaust gases, and odors from pavement reconstruction and others activities	 Ensuring maintenance of all construction equipment regularly, at least once a month. Machinery and equipment should be equipped with air pollution control equipment that should be monitored regularly to ensure its effective operation. Avoiding idling time of machinery. Ensuring regular maintenance of vehicles. 	Project Contractor / consultant	Included in the rehabilitation Cost
Acoustic Environment	Construction equipment noise and vibrations, earth manipulating activities from pavement milling and drainage excavations	 Applying an appropriate schedule for maintenance activities, for instance from 8 am to 4 pm, in order to avoid any works that may cause noise and vibration during nighttime. Nighttime activities should be done using noise reducing means or low-noise technologies. Using vehicles and equipment that meet national standards for noise and vibration. Regular maintenance of the machinery, equipment, and vehicles should be carried out to prevent excessive noise. Publishing and registering allowed working time of construction machines with local authorities and ensuring strict compliance with set times. Restricting the use of noisy machines and/or adopting noise-reducing means (silencers) for construction machines, especially near sensitive areas. 	Project Contractor / consultant	Included in the rehabilitation Cost
Solid Waste and Wastewater Generation	Generation of rehabilitation wastes and domestic-like wastes and wastewater	 Good site practices including the effective disposal of all wastes generated on-site should be adopted. The generated waste onsite should be properly segregated at source into recyclables and organic waste in appropriately labelled waste 	Project Contractor / consultant	Included in the rehabilitation Cost

		 bins. Sorting at source of domestic and general waste should be implemented. Sufficient waste disposal points must be provided and regular collection for disposal must take place near the road. Adequate bins for collection and storage of waste material should be provided. Prevent the overfilling of the waste containers. Domestic-like waste shall be removed daily from the site and should 		
		 be collected by either the concerned municipality or the waste collection company. Excavated soil should be stored and transported offsite to the nearest licensed dumpsite to possible heavy metal contamination. Any excavated unsuitable material should be removed from site within 24 hours. Reuse of contaminated soil material is prohibited and random disposal of this material in open abandoned areas is never allowed. 		
		 In case of linking the portacabin toilet to a polyethylene storage tank, the following should be done: A specialized Contractor should be selected to periodically collect the wastewater from the polyethylene tank. The supervising consultant should inspect it regularly to check for any leakages and to ensure that the generated wastewater is properly collected before it's full. 		
Accidental Releases	Accidental spills of construction materials, and storm water runoff	 Control of Accidental Spills All refueling and maintenance operations shall take place off-site, vehicles should be fueled up before arriving to the road section A spill response plan shall be in place and all workers should be trained on its implementation. Control of Stormwater Runoff In case of temporary storage of excavated materials, accidental contamination or spills of the removed soil should be avoided to limit contamination of storm water runoff and in turn the surrounding 	Project Contractor / consultant	Included in the rehabilitation Cost

Road and Employment Project (REP)

Soil Manipulation	Soil erosion and sedimentation from drainage or sidewalks excavations	 Any stockpiled construction material should be covered with an impermeable layer to avoid contamination of stormwater runoff. Installation of retaining walls before starting with drainage ditch excavations to block soil erosion Excavations for drainage channels should be carried out in complete precision Placement of geotextile silt traps as appropriate, especially in areas close to water bodies, knowing that the roads in Chouf Caza either cross the nearby rivers namely, Iklim El Kharoub, Damour and Awali Rivers or cross several winter drainage channels that discharge in these rivers. 	Project Contractor / consultant	Included in the rehabilitation Cost
Existing Infrastructure	Interference of pavement drilling and milling with infrastructure	 Prepare procedures for rapid notification to the concerned Municipality or public entity and assistance with re-instatement, in the event of any disruption of public utilities. Splitting works into the road segments will be done to ensure quick progression through road while causing minimal disruption to traffic. 	Project Contractor/ consultant	Included in the rehabilitation Cost
Resources Consumption	Increase energy demand	 Ensuring that equipment that are not in use are turned off. Conducting regular maintenance and efficient operation of machinery. Vehicles should not be allowed to remain idle for long periods. 	Project Contractor/ consultant	Included in the rehabilitation Cost
Biological Resources	Changes in natural habitat and biodiversity	 A waste management plan must be adopted to avoid contaminating the soil and water and hence affecting the local biota; Workers should be instructed to protect flora and fauna when feasible as well as their habitats; Washing of vehicles and machinery should be done offsite and away from particular biotopes (wooded lands and riparian ecosystems namely along Chouf R4 section 3 (stations 3+100; 5+600;0+800; and 0+600) and riparian habitats (Chouf R4 stations 0+600, 3+000, and 6+500, Chouf R6a at Station 0+000 and Chouf R7 before station 2+140) Solid waste, rehabilitation debris should not be dumped into the natural habitats that are adjacent to the roads (avoid discharge in Damour and IEK rivers); Restricting the use of noisy machines and/or adopting noise-reducing means (silencers) for rehabilitation machines. 	Project Contractor / consultant	Included in the rehabilitation Cost

		 Water spraying must be done frequently in order to avoid dust accumulation on adjacent vegetation. Green lights are recommended near wooded lands (if additional lighting is deemed necessary during the rehabilitation phase, namely the case for Chouf R4) If feasible, rehabilitation activities can be avoided during the migration period (generally, early-September late May, mid Marsearly May) for Chouf R6a. This will avoid disturbing passenger birds. Road cross-section must be fixed during the rehabilitation phase to reduce the impact on biodiversity, for example, by flattening side slopes. This makes crossing easier for animals that find roads a physical barrier (WB). Also, providing longer sight lines for drivers is recommended as it can reduce collisions with animals by allowing more reaction time. 		
Visual intrusion	Day time and night time rehabilitation works	 Covering of temporary stockpiled excavations on the side of the road Ensuring that the light source is the minimum intensity for the required purpose; Ensuring that lights are turned off by timer or manually when they are not needed; Ensuring that fittings are chosen that direct light accurately to where it is needed; Ensuring that the type of light chosen is the least likely to cause light pollution; 	Project Contractor / consultant	Included in the rehabilitation Cost
Cultural Resources	• Movement, or disturbance of soils during the rehabilitation works have the potential to impact archaeological materials, if present	 Where historical remains, antiquity, or any other object of cultural or archaeological importance are unexpectedly discovered during rehabilitation works in an area that is previously known for its archaeological interest (area near Sheem temple, Chouf R4 S3), or in areas that are not known for their archeological interest, the procedures indicated in the Archeological chance Find procedure (Annex 7) should be applied. Stop rehabilitation activities and notify the responsible authorities, the General Directorate of Antiquities and local authorities (within less than 24 hours). 		
Social Risks	• Potential lbor influx and Labor-induced SH and SEA	Socio-Economic Conditions of Surrounding Communities Traffic Disturbance and Nuisance	Project Contractor / consultant	Included in the rehabilitation Cost

Workers	tansion
	• Full coordination with the Municipality before and during the
ratio)	rehabilitation to avoid/minimize any potential impact
Child lab	
Inadequa	
condition	
	• Movement of delivery vehicles outside the site should be restricted to
Obstruct	·
	• Speed limitation signs should be installed at the access points.
Sensitive	e Receptors • Full road closures won't be done as all closures will be of partial
	nature; detours will comprise of merely temporary diversions. In this
	context, the Contractor has to prepare rehabilitation methods and
	program of work taking into consideration safety and non-stop traffic
	along the road (refer to Annex 3)
	• Clear communication with all PAPs and a robust GRM are
	essential to mitigate the traffic nuisance
	• Commencement of works should not be allowed prior to placing all the required temporary signs, traffic lights, flagmen, etc wherever
	and whenever required. Typical signs used are those that indicate the
	presence of a diversion ahead, the end of diversion, in addition to
	signs indicating there are works ahead, among others.
	• The Contractor has to ensure access diversions for traffic at each stage
	of work and to provide all necessary requirements to facilitate the
	continuity of traffic circulation.
	Potential Labor Influx and Labor Induced SEA
	• Providing workers with the necessary training and awareness raising
	session on issues regarding SEA, prior to signing the CoC
	• Obliging employees to attend an induction training course prior to
	commencing work on site to ensure they are familiar with the
	company's commitments to address GBV, in specific, SEA and the
	project's CoC.
	• Repeating training and awareness raising on a regular basis as new
	staff commence work on the project.
	Informing laborers regarding national laws that prosecute perpetrators

Γ		1	
	of SEA		
	• Providing CoC in a language understood by the workers who will sign		
	the CoC.		
	• Ensuring requirements in CoCs are clearly understood by those		
	signing it.		
	• Ensuring that sanctions embodied in the CoC are be clearly explained.		
	• Ensuring that workers at the rehabilitation site sign the Code of		
	Conduct (CoC) (refer to Annex 4) that targets GBV risks, specifically		
	SEA induced by labor influx, and penalizes the perpetrators of SEA.		
	• Verifying that GRM is adequately implemented to record complaints		
	from the surrounding communities, to find adequate resolutions and		
	implement corrective actions.		
	• Ensure the availability of a GRM with multiple channels to initiate a		
	GBV complaint, which ensures confidential reporting with safe and		
	ethical documenting of GBV cases, including SEA and SH.		
	Obstruction of Access Routes to Sensitive Receptors		
	• In order to minimize the temporary obstruction of access routes to		
	residential units, schools, places of worship and hospitals, the		
	Contractor should ensure adequate and timely communication with		
	the concerned municipalities, schools/worship places and		
	dissemination of project-related work schedule with the surrounding		
	community prior to the commencement of works		
	• GRM should be conducted before the commencement of work.		
	• Inform nearby communities including the shops' owners, worship		
	places and the schools ahead of time about rehabilitation date prior to		
	the commencement of works.		
	• The rehabilitation works should not be performed during peak traffic		
	hours (e.g. works can take place when students are already at school)		
	and during the work hours of the surrounding commercial areas		
	(mainly Chouf R4 sections 1 and 2, and Chouf R5a).		
	 It is preferable to perform some of the works that are not noisy at 		
	night to ensure that access to surrounding schools and residential		
	areas is not hindered.		
	areas is not innuered.		

	1	1
• During rehabilitation of long roads, the Contractor should work on		
one small segment at a time, to avoid disturbance of the surrounding		
sensitive receptors for a long period of time.		
• Maintain a passing corridor within the alignment to grant access to		
nearby properties		
• Ensure that access to small shops, worship places and schools is not		
blocked by installing wooden boards		
• Proper installation of sign boards in culturally appropriate languages		
and written in clear and understandable manner		
Timely completion of the rehabilitation phase		
Socio-Economic Conditions of Labor		
Labor Induced SH		
• Laborers should be provided with training sessions and awareness		
campaigns on SH		
• CoC should be enforced to project laborers (in a language understood		
by all workers).		
• The Contractor should ensure that CoC requirements and sanctions to		
be applied, if breached, are well understood by signatories, prior to		
signing the CoC.		
• The Contractor should ensure that a proper GRM with anonymous		
channel for the sake of confidentiality of the identity of GBV surviors		
is established to address any kind of violations to the signed CoC.		
Child Labor		
<u> </u>		
• The project should closely monitor the risk of child labor and should		
have measures in contracts to ensure that those below the working age		
are not hired and ensure that labor law of Lebanon is followed.		
 Labor registry and age verification must be maintained during the 		
whole rehabilitation phase.		
 Penalty provisions should be available for hiring child labor. 		
 During the employment procedure, the Contractor or subcontractor 		
• During the employment procedure, the Contractor of subcontractor should abide by the Lebanese Law No.0 dated 1946.		
should ablue by the Lebanese Law No.0 dated 1940.		

Road and Employment Project (REP)

	r	
Inadequate Labor Conditions		
• Safety and protection of workers should be ensured within the		
contracts provided by the Contractor		
• Continuous monitoring is required to maintain adequate labor		
conditions.		
• Appropriate rules and regulations should be implemented in order to		
ensure the protection of laborers.		
• Contractors should be forced to abide by the specified Lebanese law		
determining the minimum wage and minimum working age for		
children.		
• Contractor must comply with Decision 29/1 dated 2018 which		
restricts significant number of jobs to Lebanese only and allows		
Syrians to occupy jobs that are not restricted to Lebanese.		
. 1		
Social tensions and conflict over job-sharing and dissatisfaction with		
allocation of project-generated jobs.		
• Clear criteria for job selection and allocation should be adopted		
accounting for the ratio of Syrian and Lebanese community workers		
in Chouf Caza and types of positions available.		
• It is important to avoid competition between Syrian workforce willing		
to accept lower wages and skilled Lebanese labor.		
• The Contractor should ensure a fair allocation of job opportunities,		
and most importantly non-discrimination and fair treatment should be		
ensured among workers (such as equal contractual wages/benefits and		
working conditions) should be also ensured among workers).		
• Contractors should be forced to abide by the specified Lebanese		
law determining the minimum wage and minimum working age		
for children.		
• Contractor must comply with Decision 29/1 dated 2018 which		
restricts significant number of jobs to Lebanese only and allows		
Syrians to occupy jobs that are not restricted to Lebanese.		
• Clear communication with all affected workers and a robust		
GRM that is streamlined and multi-channeled are essential to		
mitigate the potential risk of social tensions or dissatisfaction		

Road and Employment Project (REP)

Γ		among Service and Laborage	<u> </u>	1
		among Syrian and Lebanese workers.		
		Under-participation or underemployment or discrimination of women		
		 Setting minimum percentage of women at the employment phase. The project should ensure that gender equality is attained when it comes to recruitment, salary levels and others Promoting the employment of females in appropriate jobs such as managerial or administrative positions and giving the opportunity to women to decide the suitable operations that they can perform 		
		• Encouraging women through awareness campaigns on the importance of employment in such project in order to enhance their livelihoods.		
Occupational Health and Safety Hazards	Rehabilitation activities	 Specific measures according to WBG (2007) to limit impacts due to the open nature of rehabilitation sites and their proximity to the community include: Measures to prevent unauthorized access to dangerous areas should be in place Openings should be sealed by gates or removable chains Fall prevention and protection measures should be implemented, such as the installation of guardrails with mid-rails and toe boards at the edge of any fall hazard area Signage should be in accordance with international standards and be well known to, and easily understood by workers, visitors and the general public as appropriate Marking all energized electrical devices and lines with warning signs Establishing rights-of-way, site speed limits, vehicle inspection requirements, operating rules and procedures, and control of traffic patterns or direction Training of Personnel The following trainings should be implemented (Muiruri & Mulinge, 2014): Ensure that all workers are given proper site-specific instructions on 	Project Contractor / consultant	Included in the rehabilitation Cost

occupational health and safety prior to commencing work.	
• The Occupational Health and Safety training should consist of hazard	
awareness and control measures.	
• The training should ensure proper usage of personal protective	
equipment (PPE).	
• The trainees should acquire knowledge of emergency procedures and	
preventive actions.	
• Refresher training should be provided periodically, if skills are not	
frequently used.	
Noise Emissions	
According to WDC (2007) the following should be included at	
According to WBG (2007), the following should be implemented:	
• Employees should not be exposed to a noise level greater than 85 dB	
(A) for a duration of more than 8 hours per day without hearing	
protection.	
 Another way of protection can be achieved through limiting the 	
duration of noise exposure. For instance, for every 3 dB (A) increase	
in sound levels, the allowed exposure period should be reduced by 50	
percent.	
 Periodic medical hearing checks should be performed on employees 	
who are exposed to high noise levels.	
who are exposed to high hoise levels.	
Health and Safety Signs	
Examples of signs that must be present at the rehabilitation site include	
but are not limited to the following (DOLIDAR, 2017):	
• Wear safety helmets and reflective jackets	
• Permit to work areas	
• Falling Hazard, Use safety belt	
• Watch for moving equipment	
• Wear safety footwear	
Wear hearing protection	
Wear eye protection	

 First aid Danger of electricity No smoking Work in progress Stop and go <i>First Aid and Injuries</i> The availability of first aid kits and the adoption of the following recommendations is essential in order to respond quickly and efficiently to any accident or injury: At least one laborer per each group of workers onsite should be appointed to respond to emergency cases, on condition that adequate first aid training is provided. One employee for every 25 employees on site should be trained in first aid. The assigned personnel should be provided with appropriate identification including ar end hard that with a white "red cross" symbol and an identification badge (CDR, 2007). All workers onsite should know where the first aid facilities are located and how to adequately use first aid kits. A full list of nearby hospitals, medical centers and emergency contact numbers should be provided to workers onsite. All linjuries or accidents at the rehabilitation site should be reported immediately and the Contractor should maintain and keep a record of accidents or illnesses. Turning off or disconnecting machinery with exposed moving parts. Marking all energized electrical devices and lines with warning signs. Checking all electrical conters and new more provended and exposed cords and following manufacture recommendations for more more more realisted enseriment devicement maters 	- Time of d	
 No snoking Work in progress Stop and go <i>First Aid and Injuries</i> The availability of first aid kits and the adoption of the following recommendations is essential in order to respond quickly and efficiently to any accident or injury: At least one laborer per each group of workers onsite should be appointed to respond to emergency cases, on condition that adequate first aid training is provided. One employee for every 25 employees on site should be trained in first aid. The assigned personnel should be provided with appropriate identification, including a red hard hat with a white "red cross" symbol and an identification badge (CDR, 2007). All workers onsite should know where the first aid facilities are located and how to adequately use first aid is kits. A full sist of nearby hospitals, medical centers and emergency contact numbers should be provided to workers onsite. All lights or illnesses. Turning off or disconnecting machinery with exposed moving parts. Marking all energized electrical devices and lines with warning signs. Checking all electrical cords, cables and hand power tools for frayed and exposed cords and following manufacture recommendations for 		
 Work in progress Stop and go First Aid and Injuries The availability of first aid kits and the adoption of the following recommendations is essential in order to respond quickly and efficiently to any accident or injury: At least one laborer per each group of workers onsite should be appointed to respond to mergency cases, on condition that adequate first aid training is provided. One employee for every 25 employees on site should be trained in first aid. The assigned personnel should be provided with appropriate identification, including a red hard hat with a white "red cross" symbol and an identification badge (CDR, 2007). All workers onsite should know where the first aid facilities are located and how to adequately use first aid kits. A full list of nearby hospitals, medical centers and emergency contact numbers should be provided to workers onsite. All injuries or accidents at the rehabilitation site should be reported immediately and the Contractor should maintain and keep a record of accidents or illnesses. Turning off or disconnecting machinery with exposed moving parts. Marking all energized electrical cords, cabeis and hand power tools for frayed and exposed cords and following manufacture recommendations for 	e .	
 Stop and go <i>First Aid and Injuries</i> The availability of first aid kits and the adoption of the following recommendations is essential in order to respond quickly and efficiently to any accident or injury: At least one laborer per each group of workers onsite should be appointed to respond to emergency cases, on condition that adequate first aid training is provided. One employee for every 25 employees on site should be trained in first aid. The assigned personnel should be provided with appropriate identification, including a red hard hat with a white "red cross" symbol and an identification adage (CDR, 2007). All workers onsite should know where the first aid facilities are located and how to adequately use first aid kits. A full list of nearby hospitals, medical centers and emergency contact numbers should be provided to workers onsite. All injuries or accidents at the rehabilitation site should be reported immediately and the Contractor should maintain and keep a record of accidents or illnesses. Turning off or disconnecting machinery with exposed moving parts. Marking all energized electrical devices and lines with warning signs. Checking all electrical cords, cables and hand power tools for frayed and exposed cords and following manufacture recommendations for 	6	
 First Aid and Injuries The availability of first aid kits and the adoption of the following recommendations is essential in order to respond quickly and efficiently to any accident or injury: At least one laborer per each group of workers onsite should be appointed to respond to emergency cases, on condition that adequate first aid training is provided. One employee for every 25 employees on site should be trained in first aid. The assigned personnel should be provided with appropriate identification, including a red hard hat with a white "red cross" symbol and an identification badge (CDR, 2007). All workers onsite should know where the first aid facilities are located and how to adequately use first aid kits. A full list of nearby hospitals, medical centers and emergency contact numbers should be provided to workers onsite. All injuries or accidents at the rehabilitation site should be reported immediately and the Contractor should maintain and keep a record of accidents or illnesses. Turning off or disconnecting machinery with exposed moving parts. Marking all energized electrical devices and hines with warning signs. Checking all electrical cords, cables and hand power tools for frayed and exposed cords and following manufacture recommendations for 	1 0	
 The availability of first aid kits and the adoption of the following recommendations is essential in order to respond quickly and efficiently to any accident or injury: At least one laborer per each group of workers onsite should be appointed to respond to emergency cases, on condition that adequate first aid training is provided. One employee for every 25 employees on site should be trained in first aid. The assigned personnel should be provided with appropriate identification, including a red hard hat with a white "red cros" symbol and an identification badge (CDR, 2007). All workers onsite should know where the first aid facilities are located and how to adequately use first aid kits. A full list of nearby hospitals, medical centers and emergency contact numbers should be provided to workers onsite. All injuries or accidents at the rehabilitation site should be reported immediately and the Contractor should maintain and keep a record of accidents or illnesses. Turning off or disconnecting machinery with exposed moving parts. Marking all energized electrical devices and lines with warning signs. Checking all electrical cords, cables and hand power tools for frayed and exposed cords and following manufacture recommediately and the contractor recommediately and hand power tools for frayed and exposed cords and following manufacture recommendations for 	• Stop and go	
 recommendations is essential in order to respond quickly and efficiently to any accident or injury: At least one laborer per each group of workers onsite should be appointed to respond to emergency cases, on condition that adequate first aid training is provided. One employee for every 25 employees on site should be trained in first aid. The assigned personnel should be provided with appropriate identification, including a red hard hat with a white "red cross" symbol and an identification badge (CDR, 2007). All workers onsite should know where the first aid facilities are located and how to adequately use first aid facilities are located and how to adequately use first aid kits. A full list of nearby hospitals, medical centers and emergency contact numbers should be contractor should maintain and keep a record of accidents or illnesses. Turning off or disconnecting machinery with exposed moving parts. Marking all energized electrical devices and lines with warning signs. Checking all electrical cords, cables and hand power tools for fayed and exposed cords and following manufacture recommendations for 	First Aid and Injuries	
 appointed to respond to emergency cases, on condition that adequate first aid training is provided. One employee for every 25 employees on site should be trained in first aid. The assigned personnel should be provided with appropriate identification, including a red hard hat with a white "red cross" symbol and an identification badge (CDR, 2007). All workers onsite should know where the first aid facilities are located and how to adequately use first aid kits. A full list of nearby hospitals, medical centers and emergency contact numbers should be provided to workers onsite. All injuries or accidents at the rehabilitation site should be reported immediately and the Contractor should maintain and keep a record of accidents or illnesses. Turning off or disconnecting machinery with exposed moving parts. Marking all electrical cords, cables and hand power tools for frayed and exposed cords and following manufacture recommendations for 	recommendations is essential in order to respond quickly and efficiently	
 first aid. The assigned personnel should be provided with appropriate identification, including a red hard hat with a white "red cross" symbol and an identification badge (CDR, 2007). All workers onsite should know where the first aid facilities are located and how to adequately use first aid kits. A full list of nearby hospitals, medical centers and emergency contact numbers should be provided to workers onsite. All injuries or accidents at the rehabilitation site should be reported immediately and the Contractor should maintain and keep a record of accidents or illnesses. Turning off or disconnecting machinery with exposed moving parts. Marking all energized electrical devices and lines with warning signs. Checking all electrical cords, cables and hand power tools for frayed and exposed cords and following manufacture recommendations for 	appointed to respond to emergency cases, on condition that adequate first aid training is provided.	
 located and how to adequately use first aid kits. A full list of nearby hospitals, medical centers and emergency contact numbers should be provided to workers onsite. All injuries or accidents at the rehabilitation site should be reported immediately and the Contractor should maintain and keep a record of accidents or illnesses. Turning off or disconnecting machinery with exposed moving parts. Marking all energized electrical devices and lines with warning signs. Checking all electrical cords, cables and hand power tools for frayed and exposed cords and following manufacture recommendations for 	first aid. The assigned personnel should be provided with appropriate identification, including a red hard hat with a white "red cross" symbol and an identification badge (CDR, 2007).	
 A full list of nearby hospitals, medical centers and emergency contact numbers should be provided to workers onsite. All injuries or accidents at the rehabilitation site should be reported immediately and the Contractor should maintain and keep a record of accidents or illnesses. Turning off or disconnecting machinery with exposed moving parts. Marking all energized electrical devices and lines with warning signs. Checking all electrical cords, cables and hand power tools for frayed and exposed cords and following manufacture recommendations for 		
 All injuries or accidents at the rehabilitation site should be reported immediately and the Contractor should maintain and keep a record of accidents or illnesses. Turning off or disconnecting machinery with exposed moving parts. Marking all energized electrical devices and lines with warning signs. Checking all electrical cords, cables and hand power tools for frayed and exposed cords and following manufacture recommendations for 	• A full list of nearby hospitals, medical centers and emergency contact	
 Marking all energized electrical devices and lines with warning signs. Checking all electrical cords, cables and hand power tools for frayed and exposed cords and following manufacture recommendations for 	• All injuries or accidents at the rehabilitation site should be reported immediately and the Contractor should maintain and keep a record of	
Checking all electrical cords, cables and hand power tools for frayed and exposed cords and following manufacture recommendations for	• Turning off or disconnecting machinery with exposed moving parts.	
and exposed cords and following manufacture recommendations for	• Marking all energized electrical devices and lines with warning signs.	
maximum permitted operational voltage.		
Use mechanical assists to eliminate or reduce exertions required to lift heavy material, hold tools and work objects.		
Personal Protective Equipment (PPE)	Personal Protective Equipment (PPE)	

Proper use of PPEs is essential to limit the occurrence of occupational hazards. Accordingly, the following should be implemented (DOLIDAR,	
hazards. Accordingly, the following should be implemented (DOLIDAR,	
2017):	
• An adequate supply of suitable personnel protective equipment (PPE)	
such as hard hats, safety boots, reflective jackets, and others should be	
maintained.	
• The PPEs (specifically hard hat and reflective jacket) provided to	
managers and safety officers should have a different color than the	
PPEs of the rehabilitation workers onsite.	
 Ensure that workers wear PPEs all the time during working hours. 	
• Ensure that workers wear 11 Es an the time during working hours.	
The following PPE should be used when handling and working with	
asphalt (NIOSH, 2003):	
• Wearing thermally-insulated gloves to keep asphalt from burning or	
irritating the skin.	
 Wearing long-sleeve shirts and long pants without cuffs and keeping 	
the sleeves rolled down and close to the collar.	
• Wearing Steel-toed safety shoes.	
• Wearing a face shield, not just safety glasses.	
The following midiation measures should be adopted by Johan when	
The following mitigation measures should be adopted by labor when	
handling and working with asphalt (NIOSH, 2003):	
• Noven stick your head in an conholt tank or mining container	
Never stick your head in an asphalt tank or mixing container.	
• Never lean over a kettle. Stay upwind from asphalt if possible.	
• Enclosing mixing and stirring operations.	
• Stop what you're doing if you notice symptoms. Ask your foreman	
for advice.	
• Keep asphalt off your skin and out of your eyes.	
• If you do get asphalt in your eyes, flush with water for 15 minutes.	
• Eating, drinking and smoking are prohibited during any asphalt	
activity.	

Road and Employment Project (REP)

Road and Employment Project (REP)

Republic of Lebanon - Council for Development and Reconstruction Dar Al Handasah Nazih Taleb & Partners

• The various traffic diversions related to each phase of	
the works.	
• The temporary diversion of the different services and	
utilities (avoid continuous disturbance).	
• Adequate warning signs and security of the site, namely through	
barriers, should be provided during non-working hours.	
• Where the pavement crosses service entrance (houses or shops) which	
are higher or lower than the pavement edge level, the Contractor has	
to construct concrete steps as directed by the engineer on site. Steps	
are constructed wherever the difference in elevation between the	
entrance and pavement levels are more than 250 mm.	
• In case where the pavement edge limit crosses a parking or a	
pedestrian footpath, depressed sidewalk curb shall be applied as	
shown on drawings (Annex 3) and directed by the engineer.	
Noise Emissions	
• Noise levels should be maintained within the national permissible	
limits (presented in Table 2-4) and limited to working hours as	
allowed by obtained permits.	
Transportation of construction material during regular working hours	
should be minimized, when possible.	

Table 7-2 Environmental and Social Management Plan in Operation Phase

Source of Impact	Project Activities	Mitigation Measures	Residual Impacts	Responsibility	Cost Estimation (USD)
Emission					

Air Emissions	Dust and exhaust emissions	 Ensuring maintenance of all construction equipment (eg. Shovel, steel roller, excavator) regularly, at least once a month. Machinery and equipment should be equipped with air pollution control equipment that should be monitored regularly to ensure its effective operation. Avoiding idling time of machinery. Using dust-suppression methods to reduce emission of particulate matter into the surroundings. Prohibit dust-generating activities during excessively windy periods. Vehicle maximum speed limit in work zones should be decreased to 25 km/hr. 	 Potential health- related problems Air quality deterioration 	Project Contractors / consultant	Included in the rehabilitation Cost
Acoustic pollution	Vehicle and equipment noise from maintenance activity	 Applying an appropriate schedule for maintenance activities, for instance from 8 am to 4pm, in order to avoid any works that may cause noise and vibration during nighttime Nighttime activities should be done using noise reducing means or low-noise technologies. 	 Health-related problems (i.e. hearing loss, stress, high blood pressure, sleep loss, distraction) Wildlife disturbance 	 Contractor during the first year Municipalities and MoPWT after the one-year period 	Secured by responsible party
Solid waste and Wastewater Generation	Accidental spills and Generated domestic solid waste and wastewater during maintenance	 All refueling and maintenance operations shall take place off- site, vehicles should be fueled up before arriving to the road section A spill response plan shall be in place and all workers should be trained on its implementation. Provision of adequate bins for collection and storage of waste material including litterbins and waste skips Preventing the overfilling of the waste containers placed on the road 	 Degradation of water and soil quality Negative implications on public health 	 Contractor during the first year Municipalities and MoPWT after the one-year period 	Secured by responsible party

		 Proper disposal of any generated wastewater during maintenance activities Maintain the cleaning of the stormwater channels especially before the start of the rainy season and continually remove debris and solid waste in order to prevent the blockage of the drainage system 			
Depletion of Reso	ources				
Biological Resources	Light and noise pollution – negative effect on biodiversity (fauna and flora)	 When conducting maintenance activities, a waste management plan must be set to avoid contaminating the nearby streams and affecting the local biodiversity. Moreover, restricting the use of noisy machines, especially near sensitive areas (wooded lands and riparian habitats, specifically where Chouf R4 crosses IEK river at stations 0+600, 3+000, and 6+500, Chouf R6a intersects with Damour River at Station 0+000 and Chouf R7 intersects with Damour river before station 2+140). Green lights are to be used; the local fauna will be less disturbed (addition of light poles will take place along Chouf R4) If feasible, rehabilitation activities can be avoided during the migration period (generally, early-September late May, mid Mars-early May) for Chouf R6a. This will avoid disturbing passenger birds. Road cross-section must be fixed during the rehabilitation phase to reduce the impact on biodiversity when roads are operational, for example, by flattening side slopes. This makes crossing easier for animals that find roads a physical barrier (WB). Also, providing longer sight lines for drivers is recommended as it can reduce collisions with animals by allowing more reaction time. 	• Disturbance of the surrounding environment	• Contractor during the first year Municipalities and MoPWT after the one-year period	Secured by responsible party
Resources Consumption	Energy Consumption	 Equipment should be turned off when not in use. Vehicles should not be allowed to remain idle for long periods. Recording monthly fuel consumption. 	• Exploitation of energy resources	 Project Contractors / consultant 	Included in the rehabilitation Cost

Road and Employment Project (REP)

Other Impacts					
Health and Safety Hazards	Maintenance related accidents	 Ensure that during maintenance all employees utilize appropriate personal protective equipment (e.g. hard hats, steel toe boots, respirators) and are well trained on occupational health and safety. Ensure public safety by informing local citizens of the maintenance activities to be performed provided through the use of media, public announcements, and signage Signage should be in accordance with international standards and be well known to, and easily understood by workers, visitors and the general public as appropriate Marking all energized electrical devices and lines with warning signs Establishing rights-of-way, site speed limits, vehicle inspection requirements, operating rules and procedures, and control of traffic patterns or direction Ensure that all workers are given proper site-specific instructions on occupational health and safety prior to commencing work. The Occupational Health and Safety training should consist of hazard awareness and control measures. The training should ensure proper usage of personal protective equipment (PPE). 	• Health related impacts	 Contractor during the first year Municipalities and MoPWT after the one-year period 	Secured by responsible party
Social	GBV risks and public complaints	 Ensure that workers during the maintenance phase sign the CoC that targets GBV risks and penalizes the perpetrators of GBV. Ensure that GRM mechanism (refer to chapter 8.2) with an anonymous nature is functional to receive any public concerns throughout this phase and ensure the confidentiality of the GBV survivors 	 Impacts on workers and local community 	 Contractor during the first year Municipalities and MoPWT after the one-year period 	Secured by responsible party

7.3.Monitoring Plan

Environmental and social monitoring is one of the most important parts of an efficient and coherent operation of a project. All environmental and social requirements and restrictions from authorities, project owners and local communities are interlinked and form the primary reference for monitoring and evaluation. In other words, monitoring aims to ensure that all project activities undertaken are environmentally and socially sound, while considering the mitigation measures discussed in the previous section.

It does so by defining a clear set of measurable indicators in an attempt to properly evaluate the project's performance from both an environmental and a social aspect. These indicators, also known as Key Performance Indicators (KPIs), can then be used to assess the project's implementation in a timely manner. Consequently, they assist in the early detection of any deviations from the project's goals. It is important to note that the assessment of all proposed measures is vital to ensure their proper implementation and the optimal operation of the project.

This allows the involved parties to take any corrective measures and limit any unsatisfactory performance if such a case arises. It also allows them to accurately communicate the performance of the project with regulators, the public, or other stakeholders.

Monitoring involves the observation, review, and assessment of onsite activities (including parameters) to ensure adherence to regulatory standards and the suggestions made to lessen negative impacts.

7.3.1. Monitoring Plan Implementation

Contractors shall employ qualified environmental and health officers/inspectors responsible for monitoring project activities. Their aim is to ensure that the proposed activities, including the suggested mitigation measures, are properly implemented during the rehabilitation phase. The relevant ministries would also be expected to follow up, if deemed necessary, on the proper implementation and abidance by the relevant laws and regulations.

Monitoring during the operational phase is mainly the responsibility of CDR and any concerned local authorities, namely the relevant municipalities.

The KPIs for this project are listed in Table 7-3.

Parameter	Standard/Indicator	Phase		
Air quality	Lebanese Stack Emission Standards			
All quality	Lebanese Exhaust Emissions Standards for Vehicles			
Occupational health	Number of accidents and working days lost			
and safety	Health and Safety Guidelines			
and safety	Compliance with Lebanese Labor Law	Rehabilitation and post		
Public safety	Number of accidents involving public safety	rehabilitation phase		
Noise levels	Lebanese Noise Emission Limits for Outdoor Areas			
Soil and water	Compliance with Lebanese Standards for the Discharge of			
quality	wastewater to sewage network/ surface water			

 Table 7-3 Key performance indicators for the monitoring plan

Others	Labor age, labor wage, percentage of women in labor, work injuries, code of conduct trainings, number of grievances	
	(internal and/or external)	

The monitoring requirements associated with the management strategies which should be implemented during rehabilitation and operation are outlined in Table 7-4 and 7-5

Impact	Parameters to Monitor	Frequency	Monitoring Location	Monitoring Method	Standard/Guidelines National/International	Institutional Follow-up	Approximat e Cost (USD/year)
Air Emissions/G HG/Dust	PM2.5-10, SO _x , NOx, O ₃ , CO, Total Suspended Particles (TSP)	Testing once during the project life and weekly inspection	 Construction vehicles exhaust Around rehabilitation site for dust 	 Single point sampling (at one quarter the diameter across the stack/source) Visual opacity measurement (smoke inspection) 	Particulate Matter ($PM_{<10}$) 80 µg/m ³ Sulfur dioxide (SO_2) 120 µg/m ³ Nitrogen dioxide (NO_2) 150 µg/m ³	CDR	400 per test
Noise	Noise Levels (Lmin, Lmax, and Leq)	Monthly during noisy operation	Around the rehabilitation site, especially near loud machinery and major rehabilitation activities	One sample per location (near sensitive receptors)	Refer to Table 2-7	CDR	Included in rehabilitation Cost
WW Generation	pH, Temperature: max, BOD, COD, Sulfate, Fecal Coliform, Total Coliform, Suspended solids, Oil and grease	Before commence ment of work and bi-annually	Sediment trap at downstream assigned for contaminated stormwater runoff	Two samples at effluent of chosen sediment trap	pH: 6-9 Temperature: max 30 °C BOD: 25 mg/L COD: 125 mg/L Sulfate: 1 mg/L Fecal Coliform: 0 CFU/100ml Total Coliform: 0CFU/100ml at 37°C Suspended solids: 60 mg/L Oil and grease: 50 mg/L	CDR	600

Table 7-4 Environmental and Social Monitoring Plan in Rehabilitation Phase

Impact	Parameters to Monitor	Frequency	Monitoring Location	Monitoring Method	Standard/Guidelines National/International	Institutional Follow-up	Approximat e Cost (USD/year)
	Domestic-like wastewater	Daily	Polyethylene storage tank (in case portacabin toilet is not linked to WW network)	Visual inspection	 Prohibit leaks from tank Prohibit overfilling of tank 	CDR	Included in rehabilitation Cost
Accidental Releases	Number of spills/leaks (of lubricants, oil, fuel, or other chemicals)	Weekly	Around the rehabilitation site, especially near equipment, material, and storage tanks	Visual inspection	N.A.	CDR	Included in rehabilitation Cost
Energy Resources	Fuel consumption rates	Monthly	At fuel storage tanks area	Respective to fuel consumed	N.A	CDR	Included in rehabilitation Cost
Biological Resources	Ecological audit for particular biotopes	Weekly	Riparian habitats near water channels and streams	Samples and photos per location and GPS point	N.A	CDR	Included in rehabilitation Cost
GBV	 Code of conduct trainings Signed forms Dates of training 	Bi-annually	At training locations	Respective to the amounts of trainings conducted	N.A.	CDR	Included in rehabilitation Cost
	GBV-related internal grievances	Monthly	At each rehabilitation zone	Received complaints and GRM records	N.A.	CDR	Included in rehabilitation Cost
OHS	 Total number of work injuries OHS-related internal grievances 	Continuous ly	At each rehabilitation zone	Visual inspection Employee records	N.A.	CDR	Included in rehabilitation Cost

Impact	Impact Parameters to Monitor		Monitoring Location	Monitoring Method	Standard/Guidelines National/International	Institutional Follow-up	Approximat e Cost (USD/year)
	OHS-related trainings						
	 Visual field inspections Verbal complaints by workers Ensure use of PPE 	Continuous ly	Around rehabilitation site and used roads	Continuous visual inspection	N.A	CDR	Included in rehabilitation Cost
Social Tensions and Conflicts over Job-Sharing	 Number of related grievances Percentage of workers (based on gender, nationality) 	Monthly	 Around the rehabilitation sites Employee records 	Received complaints and records	N.A.	CDR	-
Obstructing Access to Amenities	Type, location, and duration of amenity to which access was obstructed	Daily	At rehabilitation sites	Visual inspection	N.A.	CDR	Included in rehabilitation Cost
Working conditions	Labor's wages	Monthly	Laborers' contracts	Workers complaints records Labor law verification	N.A.	CDR	-
Child labor	Labor's age	Monthly	Laborers' records/ files	Labor registry and age verification Labor law verification	N.A.	CDR	-

Impact	Parameters to Monitor	Frequency	Monitoring Location	Monitoring Method	Standard/Guidelines National/International	Institutional Follow-up	Approximat e Cost (USD/year)
Underemploy ment of Women	Percentage of female employees in workforce	Bi-annually	Laborers' records/ files	Labor registry	N.A.	CDR	-
Other Grievances	Internal and external grievance reports	Weekly or upon grievance occurrence	At each rehabilitation zone	Complaints records	N.A.	CDR	Included in rehabilitation Cost
Visual intrusion	Dust pollution (opacity)	Daily	At dust generating activities	Several photographs per location + opacity measurement	N.A	CDR	Included in rehabilitation Cost
Damage to existing infrastructure	Type, size, and number of damaged infrastructure entities	Daily	Around the rehabilitation site.	Visual inspection	N.A.	CDR	-

Impacts	Parameters to Monitor	Frequency	Monitoring Location	Monitoring Method	Standard/Guidelines National/International	Approximate Cost (USD/year)
Noise	Noise Levels (Lmin, Lmax, and Leq)	Bi-annually or upon complaints	Along the concerned roads near sensitive receptors and complainers	One sample per location	Refer to Table 2-7	Included in rehabilitation Cost
WW Generation	Leakages, spillages, improper discharges, etc.	Annually	Upon maintenance routine, at wastewater piping system	Visual Inspection	N.A.	Included in rehabilitation Cost
Social Satisfaction	External complaints or grievances GRM for workers Documentation of training and raising awareness for SEA/SH and signing of CoC	Bi-annually or upon complaints	Along the concerned roads	Received complaints and records	N.A.	Included in rehabilitation Cost
Road Safety	Accidents: number, dates, frequency, and causes	Annually	Along the concerned roads	Visual inspection (of accident logs containing the mentioned data)	N.A.	Included in rehabilitation Cost
Underemployment of Women	Percentage of female employees in workforce	Bi-annually	Laborers' records/ files	Labor registry	N.A.	Included in rehabilitation Cost
Other Grievances	Internal and external grievance reports	Weekly	At rehabilitation site	Complaints records	N.A.	Included in rehabilitation Cost

Table 7-5 Environmental and Social Monitoring Plan in Operation Phase

Impacts	Parameters to Monitor	Frequency	Monitoring Location	Monitoring Method	Standard/Guidelines National/International	Approximate Cost (USD/year)
Working conditions	Labor's wages	Monthly	Laborers' contracts	Workers complaints records Labor law verification	N.A.	Included in rehabilitation Cost
Child labor	Labor's age	Monthly	Laborers' records	Labor registry and age verification Labor law verification	N.A.	Included in rehabilitation Cost

7.3.2. Documentation and Reporting

Monitoring yields lots of data regarding project performance. As a result, proper documentation is necessary for two reasons: first to prepare and send performance reports to the concerned parties and second to analyze the acquired data and implement changes when necessary. In this context, monitoring reports will take place as described below.

- Contractor's Health and Safety officers submit compliance reports to the Environmental Supervision Consultants on a monthly basis.
- The Environmental Supervision Consultants review and approve Contractor reports and submit them to PIU on a monthly basis.
- PIU submits environmental/social progress as part of their quarterly project progress reports to the WB on a quarterly basis.
- In case of severe incidents (eg. Fatality on-site), immediate reporting within 24 hours to CDR and within 48 hours to the WB must be done.

7.3.3. <u>Guidelines for Health and Safety Plan during Rehabilitation</u>

An effective Occupational Health and Safety Plan, in line with World Bank guidelines, for rehabilitation be submitted by the Contractor and approved by the appointed supervising Consultant prior commencement of works. The plan should include at least the following components:

- Proper signage in and around the sites (local language to be understood by all);
- Fire response and spill response measures;
- Proper storage and signage of materials including Material Safety Data Sheets;
- Safety measures according to type of equipment;
- Train workers on lifting and material handling techniques;
- Plan work site layout to reduce the need for manual transfer of heavy objects,
- Personal safety equipment;
- Medical services which includes first aid kits;
- Mobile sanitary facilities;
- Safe drinking water in accordance with regulations.

In addition, the plan should also incorporate all of the previously mentioned measures stated in section 6.2.9 which address in great detail OHS and PHS measures. All rehabilitation staff should be trained on the Health & Safety Plan and the specific safety measures related to their own activities.

8. Consultation, Disclosure and GRM

8.1. Public Consultation

Project-affected groups, mainly citizens, municipalities and local NGOs (namely Head of Union of Chouf Es Souayjani Municipalities, Municipal heads (Ain w Zain, Broh, Mechref, Warhanieh and Mazboud municipalities), vice municipal head, Moukhtar (مختار) and representative of other municipalities in addition to local residents represented by local NGOs such as Women's Association Jdeideh) were consulted on the project's environmental and social aspects (attendance sheet is attached in Annex 6).

Consulting with the main stakeholders and ensuring they agree on sensitive issues improves the chances that the project will not be subject to last-minute dispute. Invitations were sent by the consultant on behalf of CDR to concerned municipalities and NGOs through official letters, emails and direct phone calls. The invitation letter is attached in Annex 5. Invitations were sent to the concerned parties at least one week before the meeting date.

This ESMP was publicly consulted where a public participation meeting was arranged for Chouf Caza. The public participation meeting was held at the Union of Chouf Es Souayjani Municipalities on Thursday July 9, 2020. The consultation was delivered during the spread of COVID-19 which has obliged the public to follow health protection measures including social distancing, mask wearing and practicing hand hygiene using alcohol-based hand rub. Invitations were sent electronically and it was posted prior time of the consultation at the municipality's billboards. The number of attendees was 23 of which 9 were women, whom represent concerned municipalities and local community. On a cultural aspect woman do not usually attend such meeting but they were represented by a local NGO and Rural entrepreneurs within the union. During the meeting, attendees were informed about the project objectives, the identified natural, economic, and social resources of importance in the area, the project's possible environmental and social risks, the planned mitigation measures and Grievance Redress Mechanism (GRM).

Municipalities and local authorities were concerned about the selection of roads within the scope of REP. According to them, there are roads that are in greater need for rehabilitation. In this context, the consultant explained that the Government prioritized roads in Chouf Caza based on municipalities' official requests beside several technical criteria. Secondly, they asked regarding their main role in this project. In this context, the consultant and the representative of CDR explained the head of municipalities have a main role to inform people about the project and at a later stage, they have a major role in assisting CDR in monitoring any potential violations by the Contractor during the rehabilitation phase. In particular, any violation observed must be reported to CDR. Further, the CDR explained that this ESMP includes a GRM to ensure the management of any project-related complaints. This GRM was communicated to the attendees.

Female attendees (9 women) were asked separately about their concerns. Women asked what was the purpose of attending such consultation (Road rehabilitation project) and they did not feel related to such kind of projects. In this context, the Consultant explained that women have a word and an opinion about any project and they might have a different perspective then men and their attendance was important. In addition, women were concerned about the employment issue. According to them, the REP project must prioritize Lebanese workers.As such , the

Consultant explained that this ESMP will recommend the Contractor to hire local labors, with a fair distribution between Lebanese and Syrians, during all of the project's phases.

Invited local NGOs include Women of Jdeided (Boqata), Women Charity Organization and Rural entrepreneurs, all of which cover Chouf area. As for international NGOs, ACTED, ANERA, and DRC were invited. Out of all invited NGOs, only local NGOs attended the consultation meeting. They shared the same concerns of the rest of the public. For more details kindly refer to Annex 6.

The main attendees of the meeting were namely the heads of concerned municipalities, women, citizens and relevant local and international NGOs (refer to the lists of attendees in Annex 6).

More specifically, for NGOs Consultation, this ESMP has targeted them according to their position in Lebanon. They consist of two levels as follows:

a) Local NGOs: they are specific to each Caza. Their mission is to address different concerns and issues among the local society including social, economic, gender equality, environment, poverty, women empowerment, etc.

Local NGOs were invited to the public hearings. Table 8-1 represents the name of the invited NGOs and their field of activity. Those local NGOs may play a role of advocates to reduce projects' social and environmental risks.

Organization	Contacts	Activities
Women of	Rania Al fadiri	
Jdeided	71410038	Development work
(Boqata),		
Women Charity	Chadia El Jabdi	
Organization	76/038755	Charity projects in Chouf
-		
Rural	Rim Khattar	Dural projects in Chauf area
Entrepreuneur	81/786440	Rural projects in Chouf area

Table 8-1 List of Contacted Local NGOs

b) International NGOs: they are covering the whole country and their consultation will be applied to all the ESMPs of the REP. They provide relief and developmental aid to many developing countries. They support the society in responding to crises and helps people whose lives and livelihoods are shattered by conflict and disaster to survive, recover and gain control of their future. When the crisis in Syria erupted in early 2011, numerous International NGOs responded to the humanitarian crisis and worked directly with the Syrian in Lebanon by providing aid and responding to their critical situation.

This ESMP consulted International NGOs (see Table 8-2) to inform them about the Project, disseminate it, ask them to circulate its impacts and activities among Syrian and tell them that they can inquire about additional information and/or submit a complaint (if any) by contacting the Grievance Redress Mechanism (GRM) Unit on 01980096 ext:317 or send an Email to <u>GRM.REP@cdr.gov.lb</u> or register by hand an official letter at the CDR .

In Chouf Caza, the number of Syrian refugees is 50,970 or 24.9% of its total population (UN OCHA, 2016). They were contacted through the International NGOs to seek their

feedback about the Project. Accordingly, this ESMP did not receive any concern about the Project.

NGO Name	Contacts	Intervention Sector(s)	Comments
ANERA Lebanon	Mrs. Dima Zayat Deputy Country Director T: 01382590 (ext: 105) M: 70051813 E: dzayat@aneralebanon.org	 Children & Youth Development Education Relief Services Water sanitation and hygiene 	Mrs. Zayat received the Project information sheet and explained that recently Anera operations in Lebanon have grown substantially to cope with the Syrian crisis. they have six offices throughout Lebanon. She welcomed the idea of the Project and will disseminate it across her organization.
ACTED	Mr. Jack French Deputy Country Director T: 01324331 M: 79160375 E: jack.french@acted.org	 Development Infrastructure & Services Rehabilitation Labor & Livelihoods Shelter Water sanitation and hygiene 	Mr. French received the Project information sheet and explained that ACTED is working with Syrian in Beirut and northern districts of Mount Lebanon (Baabda, Metn, Keserwane and Jbeil), as well as in Akkar District. He welcomed the idea of the Project and will disseminate it across his organization.

Table 8-2: Consulted International NGOs and their Activities

8.2. Grievance Redress Mechanism (GRM)

The project will include a project-wide streamlined and multi-channeled GRM that will register and address grievances and complaints from individuals and households who are affected by the project. Anonymous grievances will be addressed in both GRMs for communities and workers. The maximum anticipated time needed to close a GRM case is 45 days.

8.2.1. <u>GRM for Surrounding Communities</u>

The primary purpose of the GRM will be to provide clear and accountable means for project beneficiaries and affected persons to raise concerns of possible tensions and feelings of exclusion and complaints and seek solutions when they believe they have been harmed by the project. As such, the GRM will allow citizens to directly voice concerns or grievances to the implementing agency and ensure that these concerns are responded to and addressed in a timely manner including beneficiary feedback system.

The key objectives of the GRM are:

• Record, categorize and prioritize the grievances;

- Resolve the grievances via consultation with all stakeholders (and notify those stakeholders of the resolutions)
- Relay any unresolved cases to the relevant authority.

The GRM will be accessible to all relevant stakeholders who can use this mechanism to send their suggestions, concerns and complaints related to the project. The complaints, suggestions and concerns can be sent by email, mail, phone (through a hotline), in person and other means such as a grievance compliant logging sheet where grievances are registered in writing and maintained as a database. The phone number, e-mail address, and address for receiving complaints will be disclosed among the population and will be posted at the rehabilitation sites in Chouf Caza, before commencement of project implementation. Moreover, the information on how to access the GRM should be available through billboards, CDR website, etc.

The GRM levels of the project are the following (Figure 8-1):

- Level 1: If any person has any complaint, concern or suggestion regarding the project implementation, he or she can lodge an oral or written grievance through e-mail (GRM.REP@cdr.gov.lb), phone call or text message (01980096 ext:317), or website link (http://www.cdr.gov.lb/study/RoadsEmp/RoadsEmp.htm) to the site engineer or manager of the roads to be rehabilitated in Chouf Caza. In case an oral complaint is made, it should be written on paper by the receiving unit. The above issue will be resolved within a maximum duration of one week.
- <u>Level 2:</u> If the person is not satisfied with the action of the site manager's Office, he or she can bring the complaint to the attention of the Environmental and Social Specialist of the PIU for the project through e-mail (rstephan@cdr.gov.lb), phone call or text message (01980096 ext:317), or website link (http://www.cdr.gov.lb/study/RoadsEmp/RoadsEmp.htm). The issue shall be resolved within a maximum of two weeks.
- Level 3: If the person is not satisfied with the decision of the Environmental and Social Specialist of PIU, he or she can bring the complaint to the attention of the PIU Director's Office through e-mail (elieh@cdr.gov.lb), phone call or text message (01980096 ext:159), or website link (http://www.cdr.gov.lb/study/RoadsEmp/RoadsEmp.htm). Once the PIU Director receives the complaint, it needs to be resolved within a maximum of two weeks.

Meanwhile, it is recommended that the aggrieved party is consulted and be informed of the course of act ion being taken, and when a result may be expected.

Moreover, reporting of the complaints to the PIU should be done regularly. The designated person at each level should report to the PIU on the number and subject of new complaints received, and the status of the already existing complaints, if any. The report should also inform the PIU of complaints that could not be resolved at the lower levels and are being elevated to the PIU Director's attention. The PIU aggregates information received into a status report each quarter, indicating the number and subject of complaints. The quarterly status report also

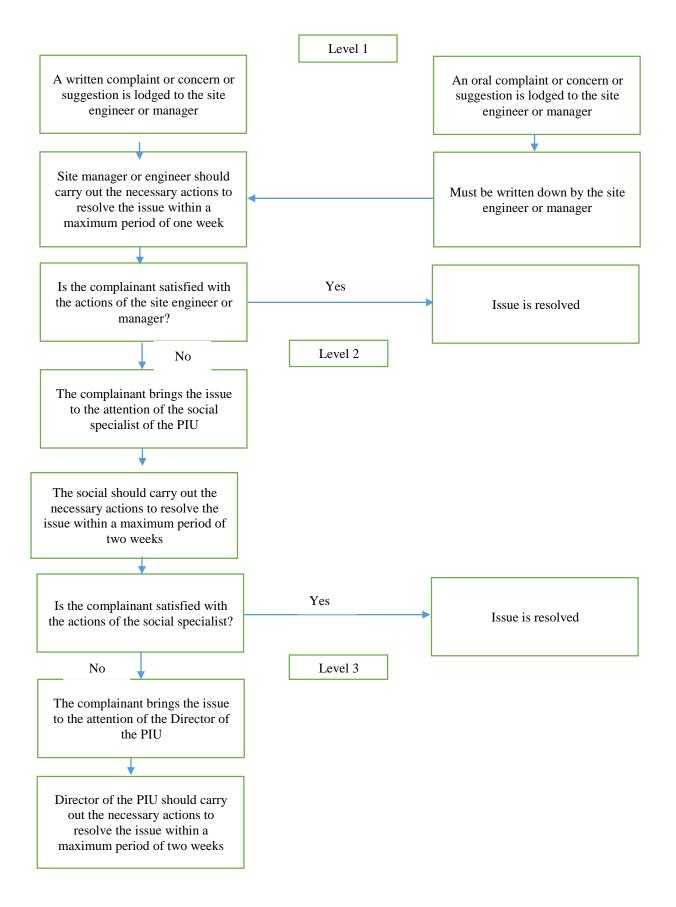
provides up-to-date information on the number and subject of complaints that have been resolved, and the manner in which they have been resolved. This information will be shared with the Bank.

The Complaints Register form (refer to Annex 5) includes the following:

- i) details and nature of the complaint
- ii) the complainant name and their contact details
- iii) date
- iv) Corrective actions taken in response to the complaint.

The GRM does not exclude the formal legal process of the national law. If a grievance remains unresolved following application of the project GRM process, the affected person can initiate legal proceedings in accordance with national law and may have recourse to the Appeals Court as warranted.

Figure 8-1 Schematic illustration of the GRM



8.2.2. <u>GRM for Workers</u>

Similar to the GRM for surrounding communities, a GRM for internal employees, namely the labors onsite, is also necessary. It aims to allow labors to report any wrongdoings in their favor or important concerns they might have. This internal GRM is similar in nature to the one previously discussed (in terms of accessibility, reporting means, etc...). The only main difference is the contact people for each level. In this context, the first level involves reporting to the health and safety officer of the Contractor and has a duration of one week. The second level involves reporting to the PIU Director and should be resolved within one week It also follows the Complaints Register form (refer to Annex 5).

9. Conclusion

The ESMP identified and assessed the potential environmental and social impacts of REP and consulted relevant stakeholders when preparing the management plan.

In specific, this ESMP report addresses four selected roads for rehabilitation in Chouf caza (R4, R5a, R6a, and R7) with a total length of 37.65 km. The rehabilitation activities include: pavement works, improvement and installation of road surface drainage, installation of safety barriers, marking and signing, and installation and maintenance of lighting poles. The rehabilitation works will involve 193 workers and require a total of 18 months including the liability period.

Road rehabilitation activities are expected to incur environmental impacts that are similar among the concerned roads. Common environmental impacts include fugitive dust emissions, increase in noise, contamination of water quality, disruption to traffic movement, potential damages to existing utilities, and disturbance of local biodiversity. Once roads are rehabilitated, the project is expected to improve drainage systems (less runoff water), road safety conditions, reduce traffic accidents and traffic congestion, and ultimately enhance livelihood opportunities. On the other hand, the main expected environmental impacts on water and soil could result from maintenance activities if not managed properly within the "**Defects Liability Period**', during which the Contractor is responsible for maintenance activities.

In this context, the Contractor must implement proper waste and safety plans and all the environmental mitigation measures provided in this ESMP.

A proper management plan was provided for specific concerns regarding the roads in Chouf. The plan includes measures to control exhaust emissions, dust and odor emissions, and soil manipulation activities during the rehabilitation phase. Moreover, proper measures and guidelines on the control of accidental spills of construction materials to prevent soil contamination were provided. Regarding biodiversity, Contractors must be careful during the rehabilitation work so that the direct impacts (direct destruction) on ecosystems and associated fauna would be minimal. Waste management plan must be adopted to avoid soil and water contamination that could have irreversible impacts on biodiversity. In other words, rehabilitation debris should not be dumped into the natural habitat (e.g. river, streams and water channels encountered in Chouf Caza along the studied roads).

The potential social risks of the project include labor influx, potential risk of labor induced SH towards female workers and SEA towards women in the surrounding community, potential risk of child labor and poor labor conditions, unfair job allocation, underemployment of women, traffic disturbance, and provisional obstruction of access routes to sensitive receptors specifically, residential units, schools and places of worship along Chouf R4, R5a and R6a. In this context, the ESMP provided measures to mitigate these risks through periodic monitoring of labor conditions, specific required clauses within contracts that aim to protect workers, and the CoC for GBV issues. In addition, a robust GRM must be clearly communicated to all project-affected persons before and during project implementation.

Moreover, a monitoring plan was set along with defined responsibilities for the operationalization of the ESMP. In other words, the ESMP generated key project

environmental and social indicators to monitor project implementation success. It is designed to guarantee effectiveness in the measurement of major project outcomes and outputs based on measurable indicators.

Lastly, a Construction Environmental and Social Management Plan must be prepared once the Contractors are appointed. This CESMP must account as well for the recommendations and guidelines provided within this ESMP to ensure protection of the surrounding environment and the society.

References

Abdallah, S. M., Habib, R. R., Nuwayhid, R. Y., Chatila, M., & Katul, G. (2007).

- Abi-Saleh, B., Safi, S. et al. 1996. La Flore Terrestre: Habitats Forestiers et Ecosystèmes Naturels. In: UNDP - Ministère de l'Agriculture (Liban), Étude de la Diversité Biologique du Liban, T. III, Projet PNUE / GF / 6105-92-72.
- Ahn, C., Pan, W., Lee, S., & Peña-Mora, F. (2010). Enhanced estimation of air emissions from construction operations based on discrete-event simulation. In *Proceedings of the International Conference on Computing in Civil and Building Engineering*, *Nottingham, UK* (Vol. 30).
- Bourne, L. (2016). Targeted communication: The key to effective stakeholder engagement. Procedia-Social and Behavioral Sciences, 226, 431-438.

CAS, ILO and EU, 2020. Labor Force and Household Living Conditions Survey 2018-2019 Lebanon.

- Council for Development and Reconstruction / Economic and Social Fund for Development (CDR/ESFD) (2011). *Poverty Mapping and Profiles*, Volume 2. Formulation of a Strategy for Social Development in Lebanon.
- Council for Development and Reconstruction (CDR). (2007). Safety, Health and Environmental Regulations. Beirut, Lebanon.
- DOLIDAR (2017). Occupational Safety and Health Guidelines. Government of Nepal
- Gerilla, G. P., Takeyama, Y., & Inamura, H. (2000). Environmental impacts of the road and building construction industry in Japan. In Proceedings of the International Symposium on Lowland Technology (pp. 4-6).
- World Bank Group (WBG). (2007). Environmental, Health, and Safety (EHS) Guidelines GENERAL EHS GUIDELINES: OCCUPATIONAL HEALTH AND SAFETY.
- International Labour Office (ILO). (1999). Safety, health and welfare on construction sites: A training manual. Geneva: ILO.
- Lebanese Palestinian Dialogue Committee, Central Administration of statistics, Palestinian Central Bureau of Statistics (2019). The Population and Housing Census in Palestinian Camps and Gatherings - 2017, Detailed Analytical Report, Beirut, Lebanon.
- Ledec, G., and Posas, P. 2003. Biodiversity conservation in road projects: lessons from World Bank experience in Latin
- Mao, P., Li, J., Jin, L., & Qi, J. Evaluation on Effects of Construction Dust Pollution on Economic Loss. In ICCREM 2017 (pp. 346-353).

MOEW, UNDP, (2014). "Assessment of Groundwater Resources of Lebanon"

- Muiruri, G., & Mulinge, C. (2014). Health and safety management on construction project sites in Kenya. A Case Study of Construction Projects in Nairobi County, Engaging the Challenges–Enhancing the Relevance, 16-21.
- Norseth T, Waage J, and Dale I. (1991). Acute Effects and Exposure to Organic Compounds in Road Maintenance Workers Exposed to Asphalt. Am J Ind Med.
- Poot H, Ens BJ, Vries HDe, Donners MAH, Wernand MR, Marquenie JM. 2008. Green light for nocturnally migrating birds. Ecol. Soc. 13, 47
- Rich, C., and Longcore T. (2006). Ecological consequences of artificial night lighting. Island Press, Washington, D.C.
- Sang D. CHOI, Lisa HUDSON, Peter KANGAS, Brett JUNGEN, Jennifer MAPLE and Chevon BOWEN. (2007). Occupational Ergonomic Issues in Highway Construction Surveyed in Wisconsin, United States. Industrial Health 2007, 45, 487–493
- Schwab, K. (2017). The Global Competitiveness Report 2017★ 2018. World Economic Forum.
- Supe, S.M. Gawande (2013). Effect of dust fall on vegetation. International Journal of Science and Research (IJSR) 4: 2319 7064.
- Tohmé G, Tohmé H. (1985). Les Mammifères Sauvages du Liban. Publications de l'Université Libanaise, Beirut, 189 pp.
- Tohmé G, Tohmé H. (2014). Illustrated Flora of Lebanon, CNRS publications
- UNDP. (2008). "Poverty, Growth & Income Distribution in Lebanon"

UNHCR. (2017). "Vulnerability Assessment of Syrian Refugees in Lebanon 2017"

UNHCR, UNICEF and WFP. (2018). Vulnerability Assessment of Syrian Refugees in Lebanon 2018.

World Bank (2018). Good Practice Note Addressing Gender Based Violence in Investment Project Financing involving Major Civil Works.

Annex Annex 1: Figures and Tables Related to Chapter 4

Figure A Elevation contour lines for Chouf R4 section 1 and its surrounding

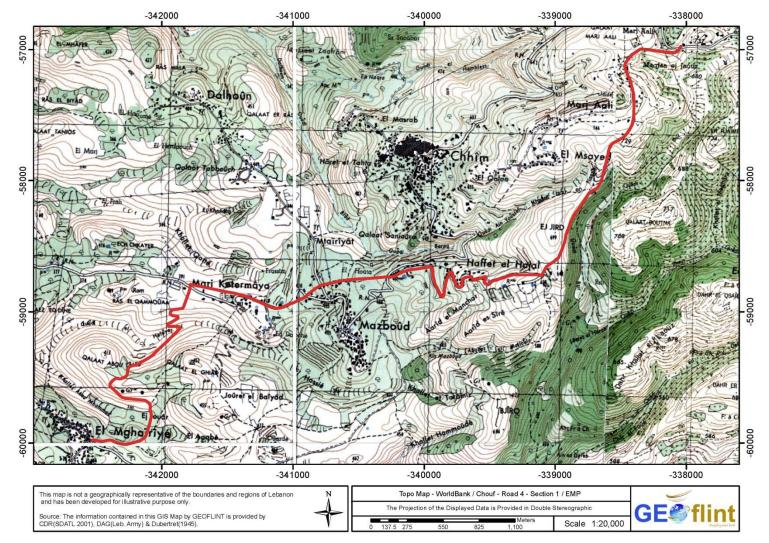
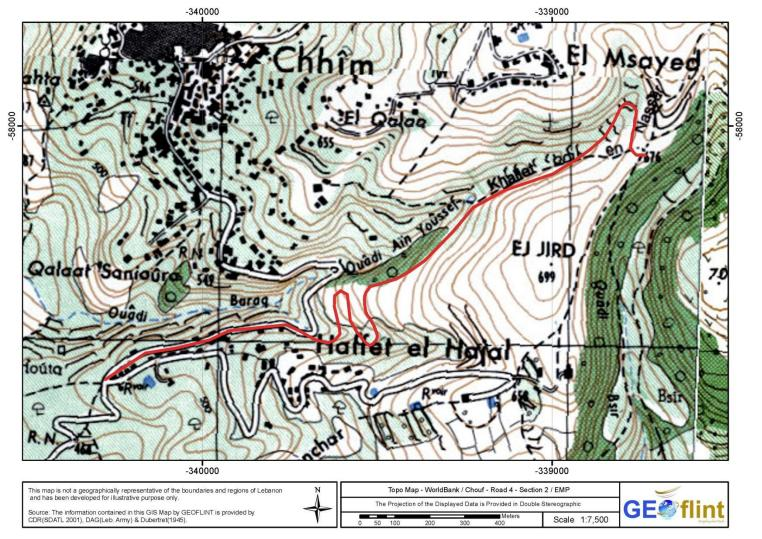


Figure B Elevation contour lines for Chouf R4 section 2 and its surrounding



-337000

ESMP Report

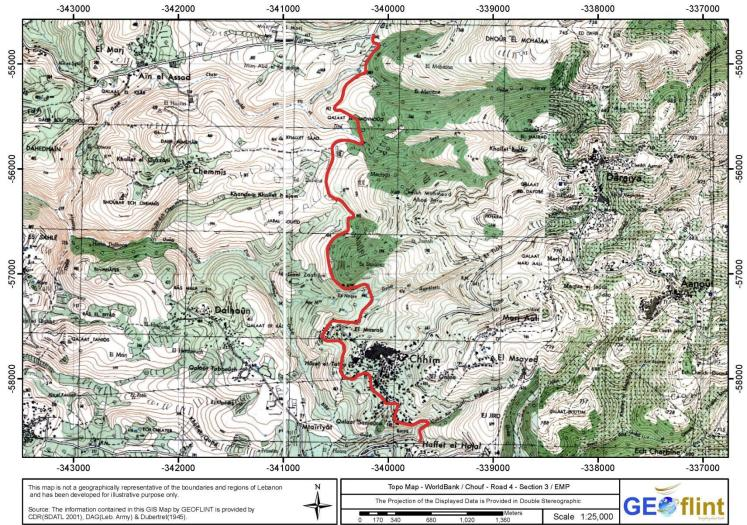


Figure C Elevation contour lines for Chouf R4 section 3 and its surrounding

Figure D Elevation contour lines for Chouf R5a and its surrounding

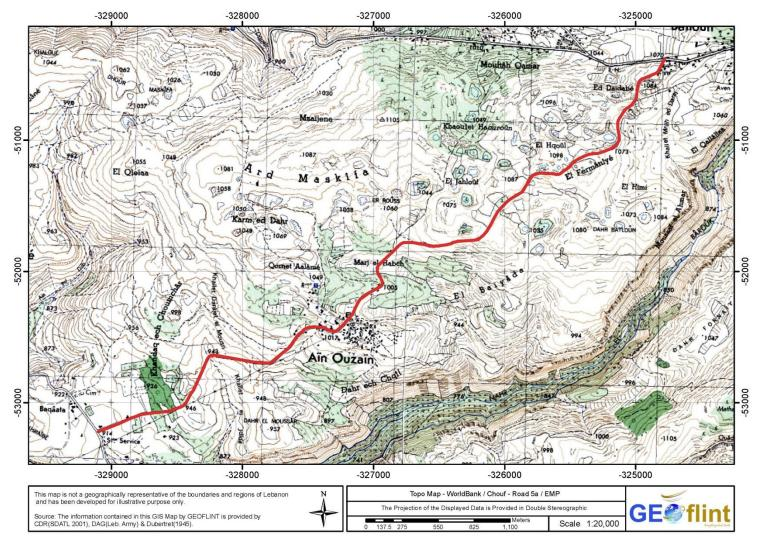




Figure F Elevation contour lines for Chouf R7 and its surrounding



Source: CDR, DAG, & Dubertret; processed by Geoflint

Figure G General Geological map of Chouf R4 section 1 and its surrounding (surface outcrops)

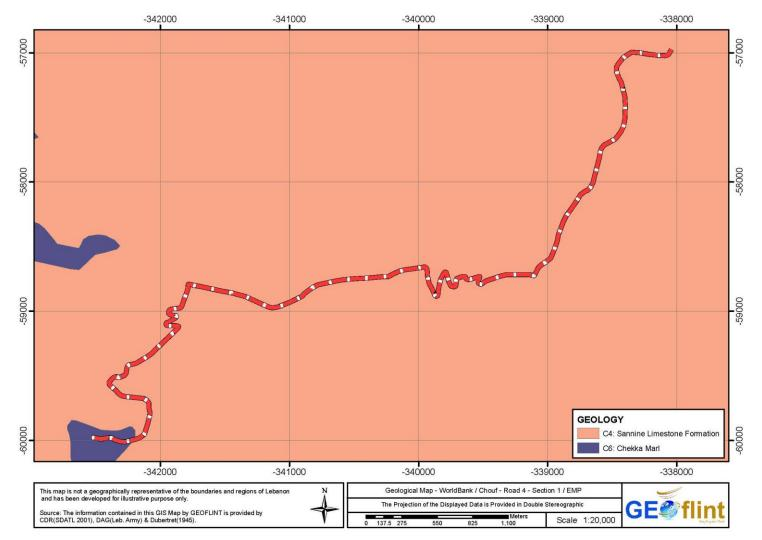
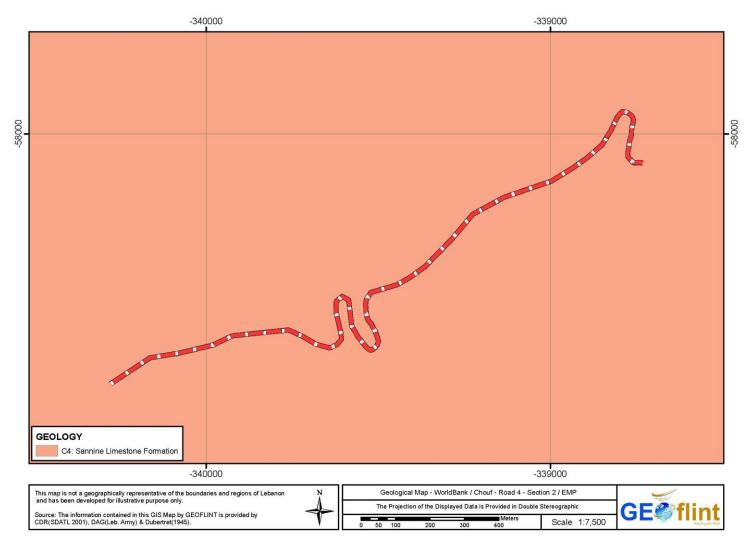


Figure H General Geological map of Chouf R4 section 2 and its surrounding (surface outcrops)



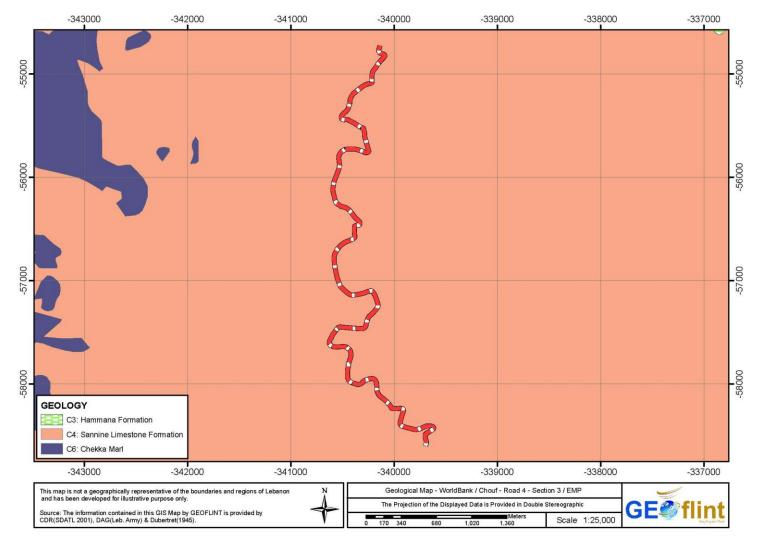
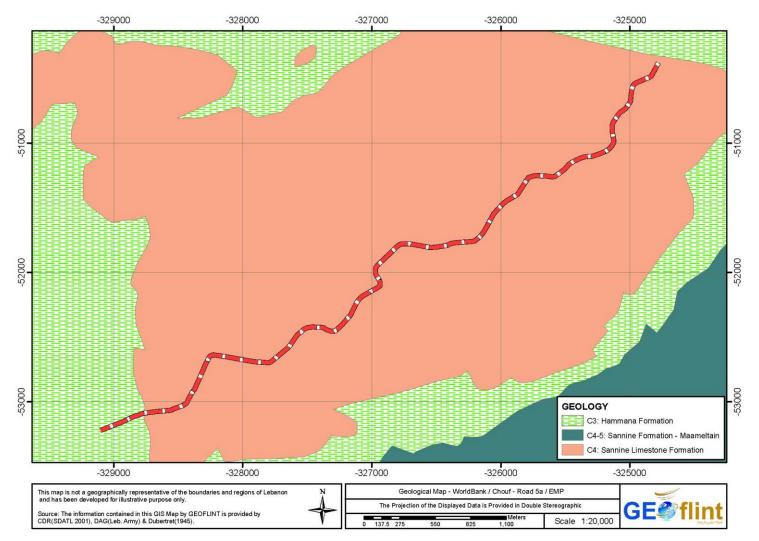


Figure I General Geological map of Chouf R4 section 3 and its surrounding (surface outcrops)

Figure J General Geological map of Chouf R5a and its surrounding (surface outcrops)



-330000 -329000 -328000 -327000 -326000 -325000 -324000 323000 -322000 -321000 -320000 44000 45000 -45000 46000 46000 000 -48000 ALL OF THE OWNER GEOLOGY 49000 49000 C1: Chouf Sandstone Formation C2a: Abey - Mdeirej Formation C2b: Hammana Formation C3: Hammana Formation C4-5: Sannine Formation - Maameltain 50000 50000 C4: Sannine Limestone Formation J6: Bikfaya Limestone Formation eboulis: eboulis -328000 -326000 -325000 -321000 -320000 -327000 -323000 -322000 -329000 -324000 -330000 This map is not a geographically representative of the boundaries and regions of Lebanon and has been developed for illustrative purpose only. Geological Map - WorldBank / Chouf - Road 6a / EMP N The Projection of the Displayed Data is Provided in Double Stereographic GF Source: The information contained in this GIS Map by GEOFLINT is provided by CDR(SDATL 2001), DAG(Leb. Army) & Dubertret(1945).

0 275 550

Figure K General Geological map of Chouf R6a and its surrounding (surface outcrops)

Source: CDR, DAG, & Dubertret; processed by Geoflint

8000

1 650

2 200

1 100

Scale 1:40,000

Figure L General Geological map of Chouf R7 and its surrounding (surface outcrops)

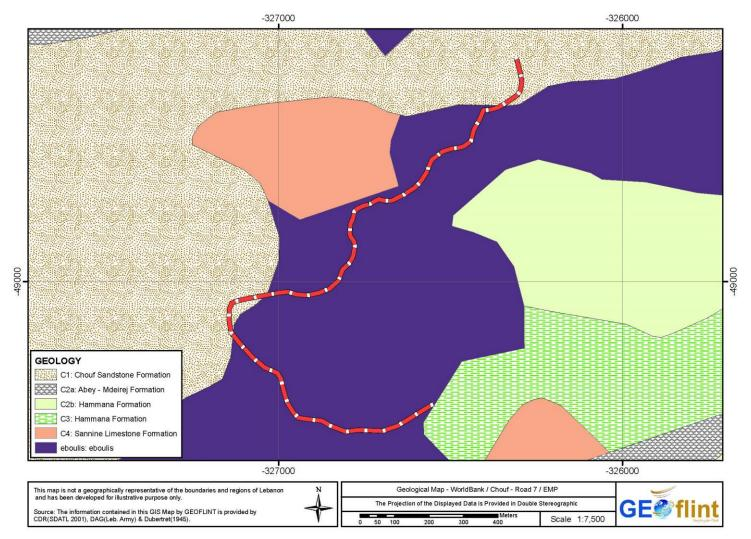
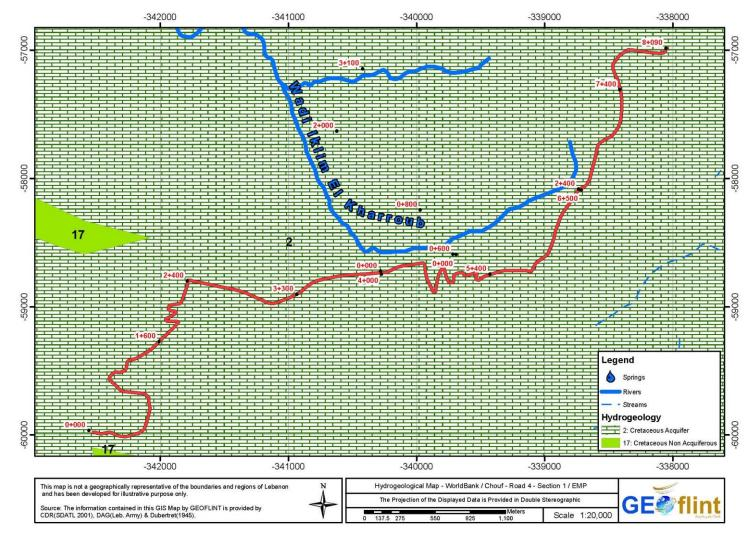


Figure M Hydrogeological map of Chouf R4 section 1 and its surrounding (map showing water potential of the subsurface). Refer to Table 4-3 for description of hydrogeology classes.



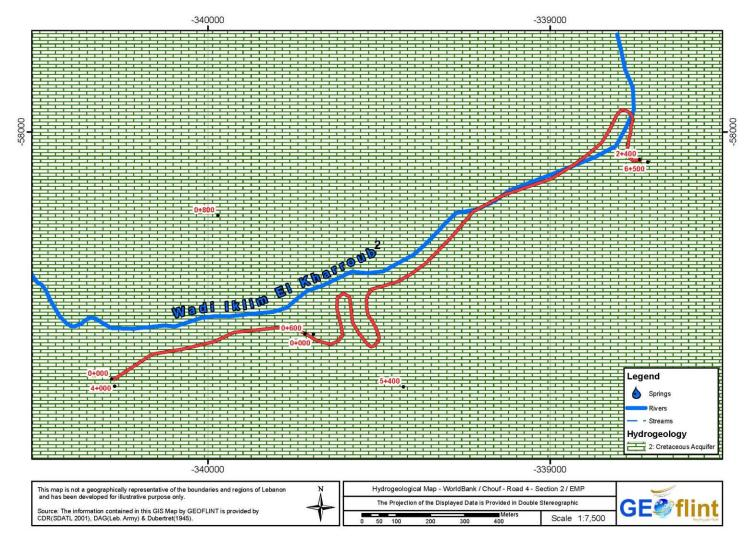
Source: CDR, DAG, & Dubertret; processed by Geoflint

Geoflint s.a.r.l, Lebanon

ESMP Report Chouf Caza

ESMP Report Chouf Caza

Figure N Hydrogeological map of Chouf R4 section 2 and its surrounding (map showing water potential of the subsurface). Refer to Table 4-3 for description of hydrogeology classes. Work stations are shown along the road alignment.

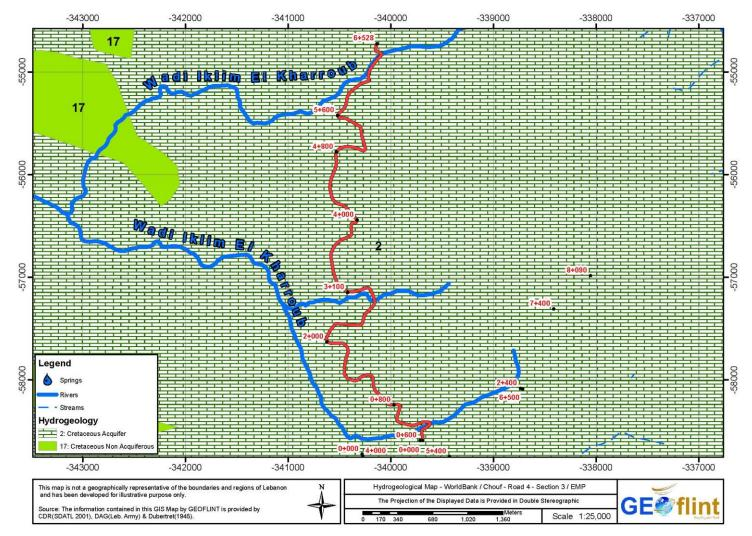


Source: CDR, DAG, & Dubertret; processed by Geoflint

Geoflint s.a.r.l, Lebanon

ESMP Report Chouf Caza

Figure O Hydrogeological map of Chouf R4 section 3 and its surrounding (map showing water potential of the subsurface). Refer to Table 4-3 for description of hydrogeology classes. Work stations are shown along the road alignment.



Source: CDR, DAG, & Dubertret; processed by Geoflint

ESMP Report Chouf Caza

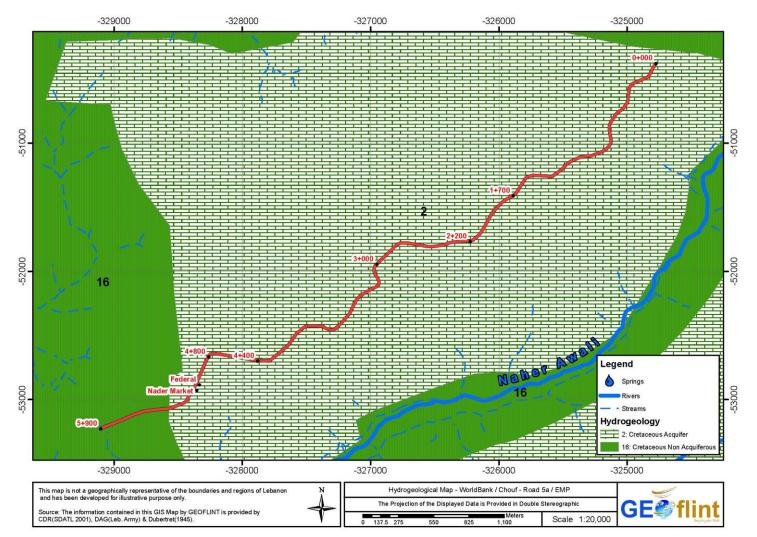


Figure P Hydrogeological map of Chouf R5a and its surrounding (map showing water potential of the subsurface). Refer to Table 4-3 for description of hydrogeology classes. Work stations are shown along the road alignment.

ESMP Report Chouf Caza

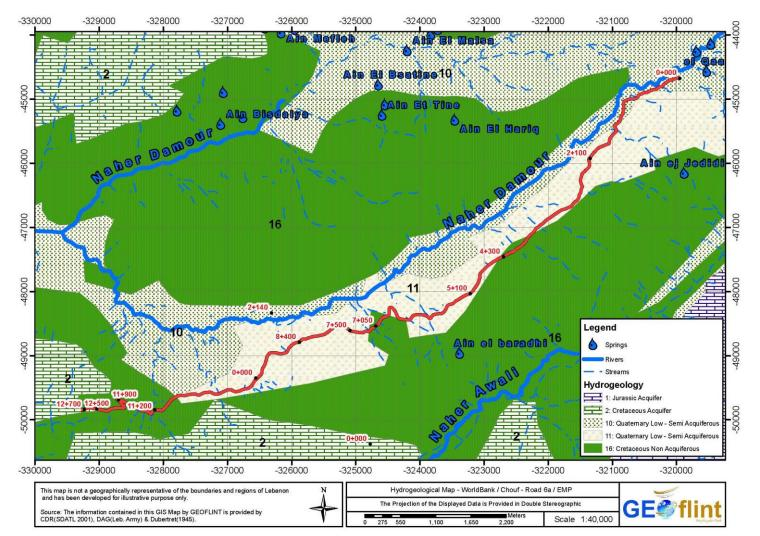


Figure Q Hydrogeological map of Chouf R6a and its surrounding (map showing water potential of the subsurface). Refer to Table 4-3 for description of hydrogeology classes. Work stations are shown along the road alignment.

ESMP Report Chouf Caza

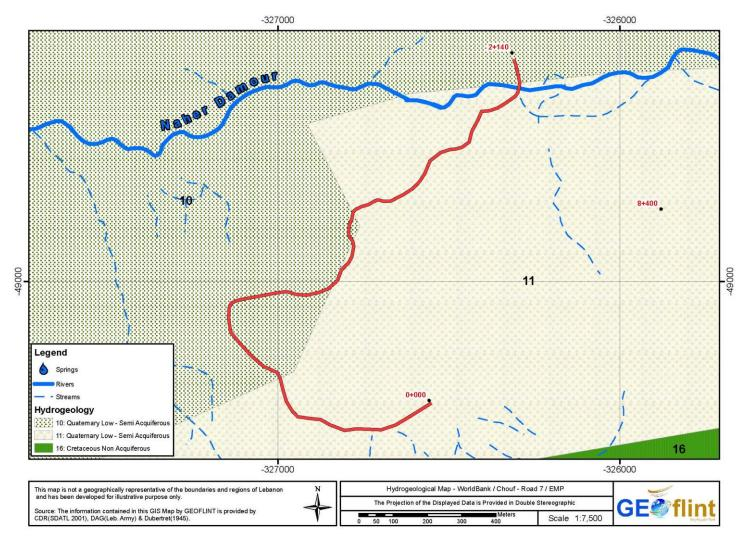


Figure R Hydrogeological map of Chouf R7 and its surrounding (map showing water potential of the subsurface). Refer to Table 4-3 for description of hydrogeology classes. Work stations are shown along the road alignment.

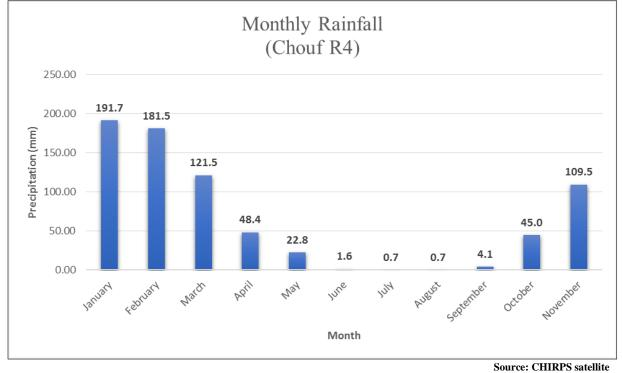


Figure S Precipitations values along Chouf R4 alignment (period extending between 1996-2018) CHIRPS satellite 4.5 km spatial resolution

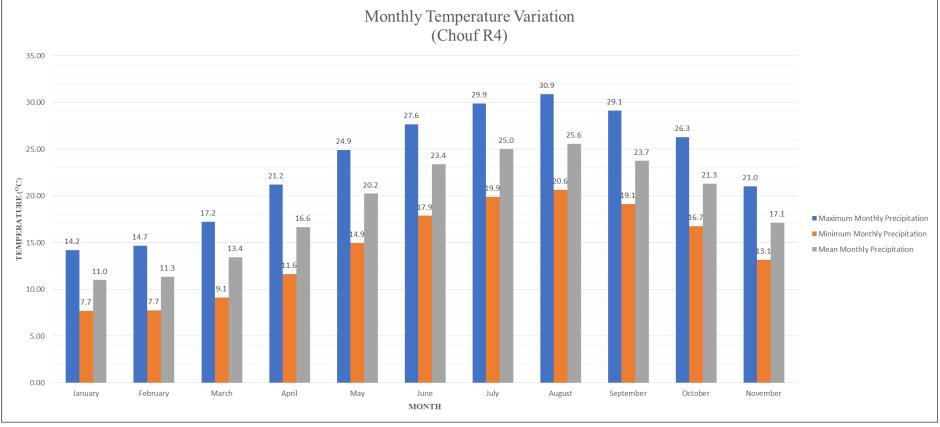


Figure T Land surface temperature variation for Chouf R4 alignment (period extending between 2000-2018) MODIS satellite 1km spatial resolution

Source: MODIS satellite

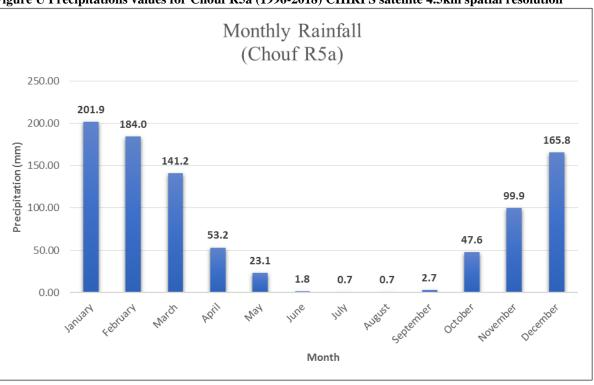


Figure U Precipitations values for Chouf R5a (1996-2018) CHIRPS satellite 4.5km spatial resolution

Source: CHIRPS satellite

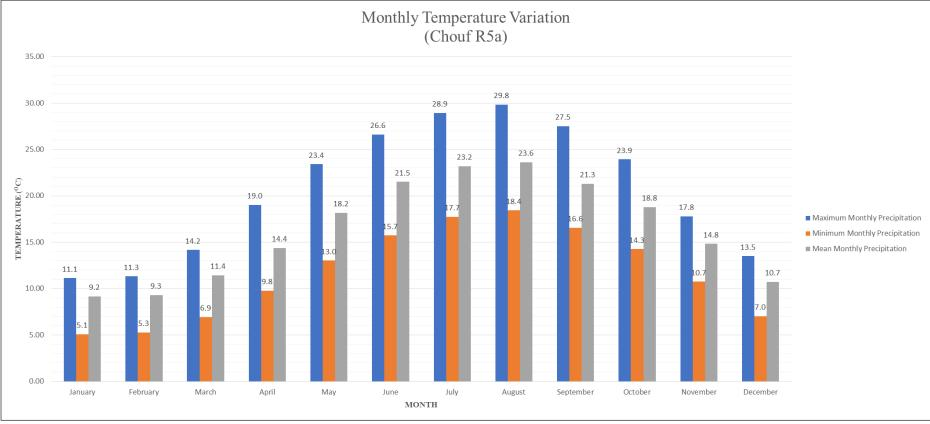


Figure V Temperature variation for Chouf R5a (period extending between 2000-2018) MODIS satellite 1km spatial resolution

Source: MODIS satellite

ESMP Report Chouf Caza

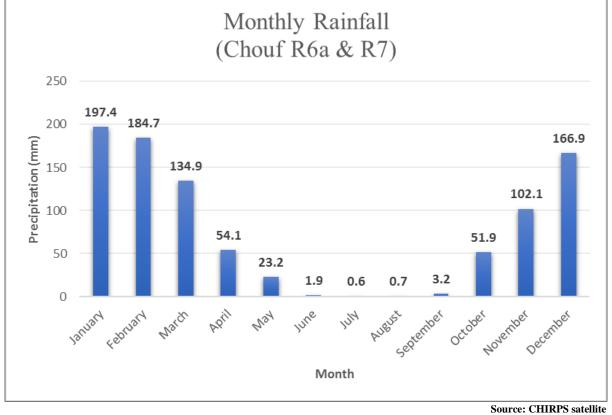


Figure W Precipitations values for Chouf R6a & R7 (1996-2018) CHIRPS satellite 4.5km spatial resolution

Source: CHIRFS satellite

Republic of Lebanon - Council for Development and Reconstruction Dar Al Handasah Nazih Taleb & Partners

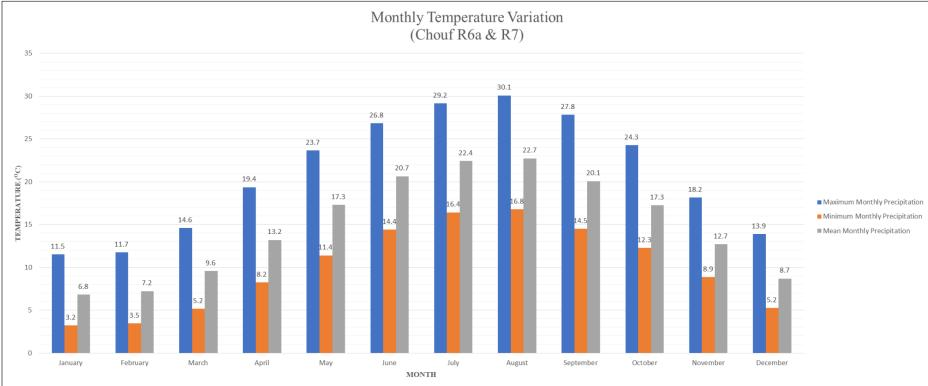
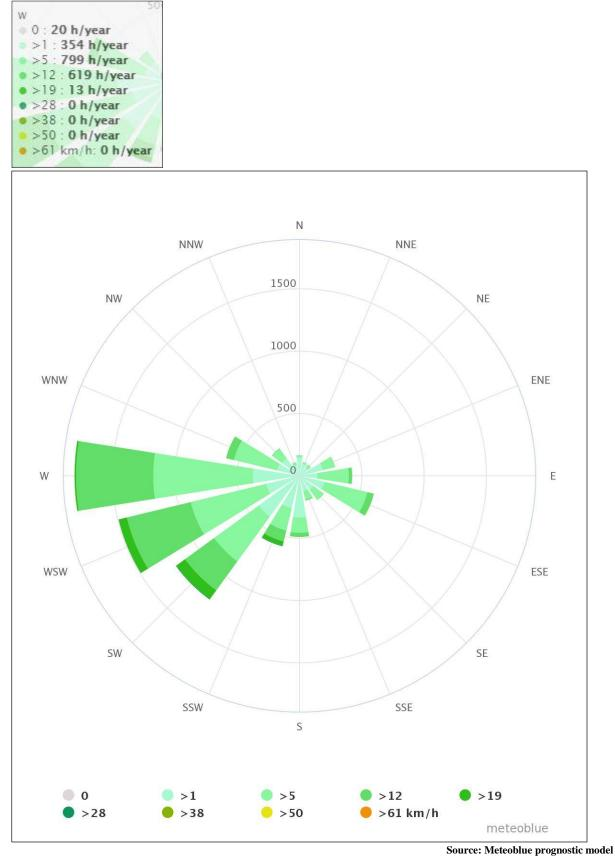


Figure X Temperature variation for Chouf R6a & R7 (period extending between 2000-2018) MODIS satellite 1km spatial resolution

Source: MODIS satellite

Republic of Lebanon - Council for Development and Reconstruction Dar Al Handasah Nazih Taleb & Partners

Figure Y Wind rose for Chouf caza area showing wind direction along with wind speed and frequency



Time	Road Section	Station	Min	Leq (avg)	Max	Allowable Noise Level
Time	Koau Section	Station	(dB)	(dB)	(dB)	Allowable Noise Level
12:50		0+000	49.9	64.9	79.8	
12:56		1+600	41.9	57.7	73.4	
13:03		2+400	43.2	60.1	76.9	
13:08		3+300	41.2	62.6	83.9	
13:13	Chouf R4 S1	4+000	50.4	64.4	78.4	
13:30	51	5+400	59.8	73.6	87.3	
13:40		6+500	40.5	58.2	75.8	
13:45		7+400	52.7	61.1	69.5	
13:49		8+000	52.8	62.6	72.4	
13:15		0+000	42.5	53.5	64.4	Refer to Table 2-6
13:18	Chouf R4 S2	0+600	44.8	57.9	70.9	Refer to Table 2-0
13:23	52	2+400	38.9	57.4	75.9	
12:38		0+000	51.2	68.2	85.2	
12:32		0+800	53.7	66.8	79.8	
12:25		2+000	38.5	53.1	67.6	
12:18	Chouf R4	3+100	38.8	62.2	85.5	
12:13	S3	4+000	41.9	63.8	85.6	
12:07		4+800	59.9	64.1	68.3	
12:02		5+600	46.8	62.8	78.8	
11:57		6+500	42.6	59.6	76.6	

Table A	Chauf R4 existing	acoustic conditions	(location of sta	tions shown in	Figure 3-2)
Lable 11	Chour int chisting	acoustic contantions	(location of sta	cions shown m	Inguic <i>3-2</i>

Source: Dar Al Handasah Nazih Taleb & Partners acoustic survey, 2019

Table B Chouf R5a existing acoustic conditions (location of stations shown in Figure 3-3)

Time	Road Section	Station	Min	Leq (avg)	Max	Allowable Noise Level
Time Koau Sectio	Koau Section	Station	(dB)	(dB)	(dB)	Allowable Noise Level
10:32		0+000	40.1	60.3	80.4	
10:38		1+700	42.4	57.4	72.3	
10:42		2+200	50.3	58.8	67.3	
10:47	Chouf R5a	3+000	49.8	64.3	78.7	Refer to Table 2-6
10:53		4+400	53.9	65.7	77.5	
10:57		4+800	48.2	60.4	72.6	
11:02		6+000	44.2	59.6	74.9	

Source: Dar Al Handasah Nazih Taleb & Partners acoustic survey, 2019

Table C Chouf R6a existing acoustic conditions (location of stations shown in Figure 3-4)

Time	Dood Section	Station	Min	Leq (avg)	Max	Allowable Noise Level
Time	Road Section	Station	(dB)	(dB)	(dB)	Allowable Noise Level
9:10		0+000	39.6	58.6	77.6	
9:18		2+100	40.1	57.1	74.1	
9:26	Chouf R6a	4+300	37.1	56.2	75.3	Refer to Table 2-6
9:32		5+100	39.6	51.9	64.1	
9:39		7+100	39.8	56.1	72.4	

Republic of Lebanon - Council for Development and Reconstruction Dar Al Handasah Nazih Taleb & Partners

9:43	7+500	37.6	58.0	78.4
9:48	8+400	40.5	60.2	79.8
10:03	11 + 200	36.7	52.6	68.5
10:08	11+900	39.1	59.5	79.8
10:13	12+500	42.4	59.1	75.7
10:17	12+800	41.1	59.0	76.9

Source: Dar Al Handasah Nazih Taleb & Partners acoustic survey, 2019

Table D Chouf R7 existing acoustic conditions (location of stations shown in Figure 3-4)

Time	Dood Section	Station	Min	Leq (avg)	Max	Allowable Noise Level
Time Road Section	Station (dB)	(dB)	(dB)	(dB)	Allowable Noise Level	
9:53	Chouf R7	0+000	44.7	59.3	73.8	Refer to
9:56	Chour K7	2+150	42.3	56.5	70.6	Table 2-6

Source: Dar Al Handasah Nazih Taleb & Partners acoustic survey, 2019

Table E Comparing decibel measurements to an ordinary conversation (Trace R&D Center University of Wisconsin-Madison, 2004)

Sound Environment	Sound Pressure Level (dB)	Approximate loudness with regard to ordinary conversation	
Threshold of hearing	0	Don't hear anything	
Broadcast studio interior or resulting leaves	10	1/32 nd as loud as conversation	
Quiet house interior or rural night-time	20	1/16th as loud	
Quiet office interior or watch ticking	30	1/8th as loud	
Quiet rural area and small theatre	40	1/4th as loud	
Quiet suburban area of dishwasher in next room	50	¹ / ₂ as loud	
Office interior or ordinary conversation	60	Ordinary conversation	
Vacuum cleaner at 10 ft	70	Twice as loud	
Passing car at 10ft or garbage disposal at 3ft	80	4 times as loud	
Passing bus or truck at 10ft or food blender at 3ft	90	8 times as loud	
Passing subway train at 10ft	100	16 times as loud	
Nigh club with band playing	110	32 times as loud	
Threshold of pain	120	64 times as loud as conversation	

Source: Trace R&D Center University of Wisconsin-Madison, 2004

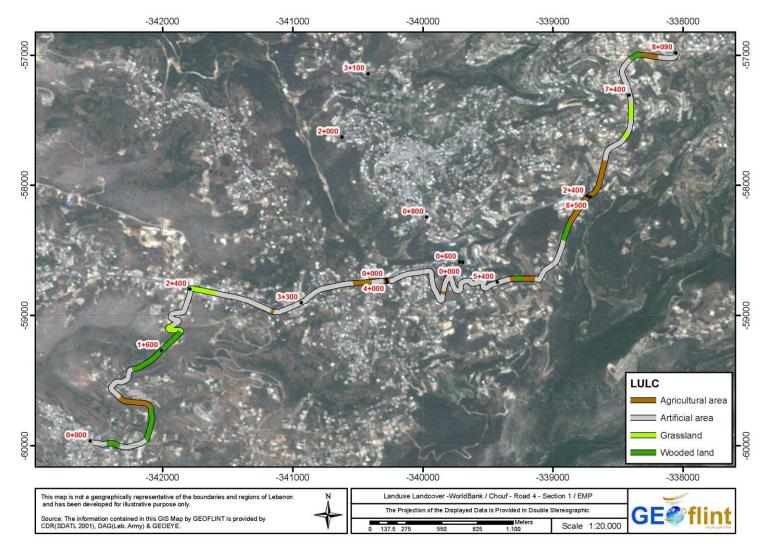
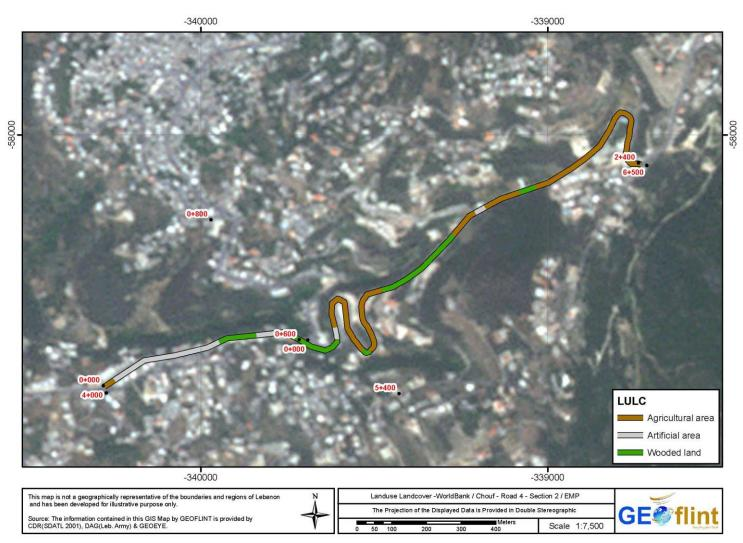


Figure Z LULC map with work stations shown in red along Chouf R4 alignment (section 1)

Figure AA LULC map with work stations shown in red along Chouf R4 alignment (section 2)



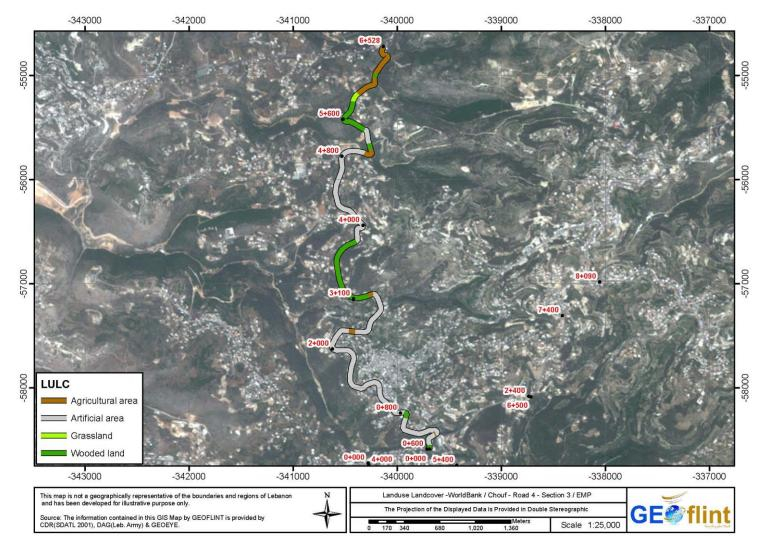


Figure BB LULC map with work stations shown in red along Chouf R4 alignment (section 3)

Z

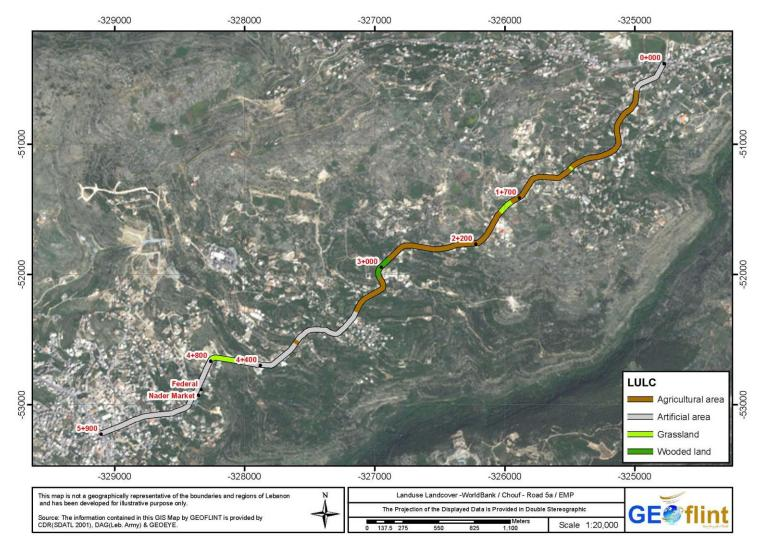


Figure CC LULC map with work stations shown in red along Chouf R5a alignment

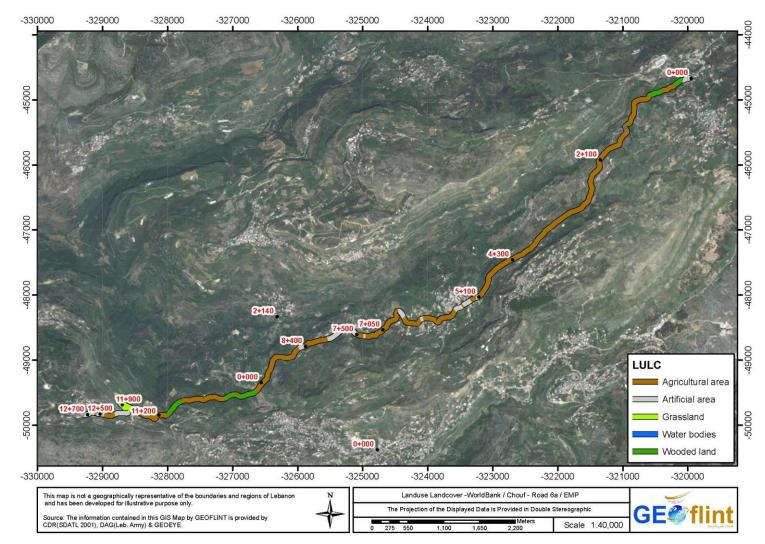
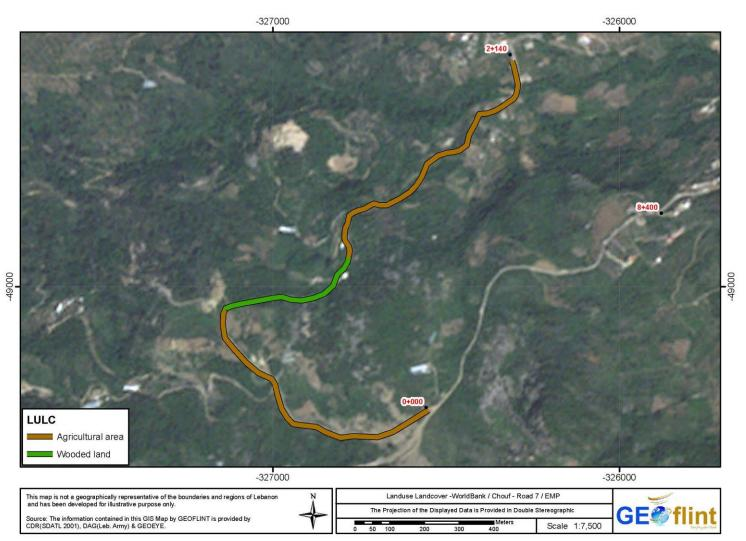


Figure DD LULC map with work stations shown in red along Chouf R6a alignment



ESMP Report Chouf Caza

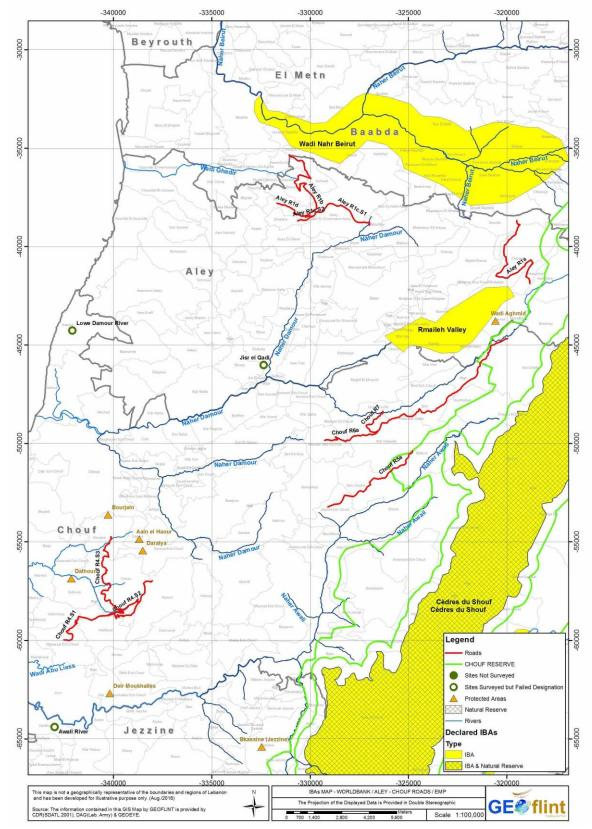
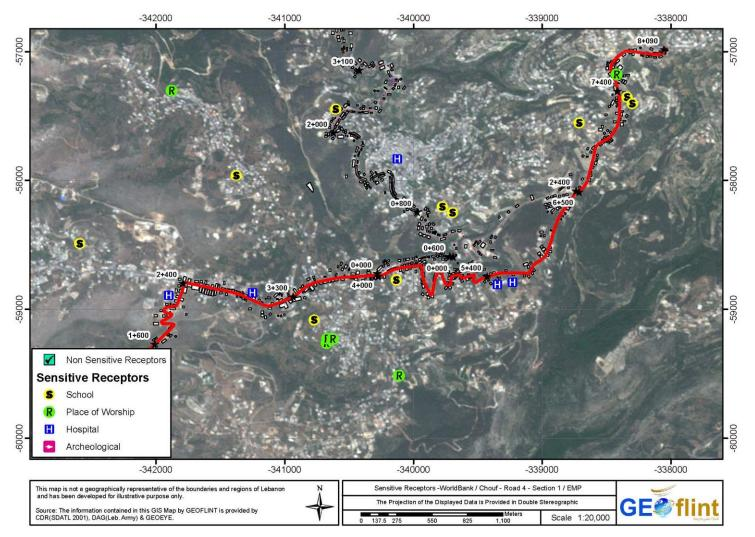


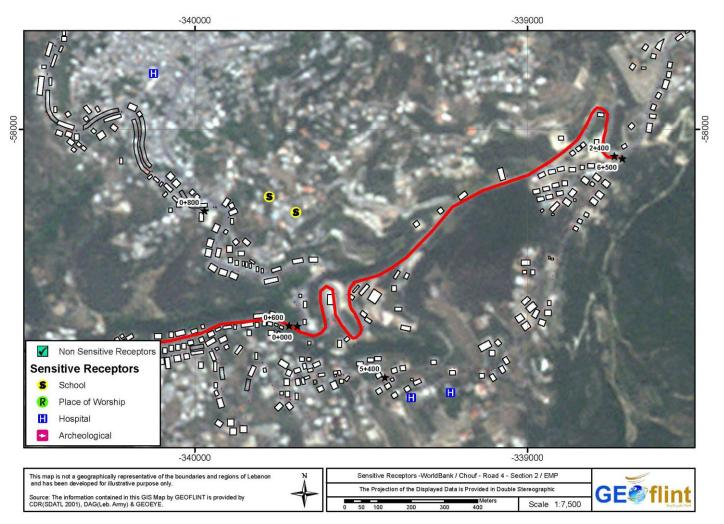


Figure GG Closest sensitive receptors along Chouf R4 (section 1)



Source: Geoflint s.a.r.l. & Dar Al Handasah Nazih Taleb & Partners, 2020

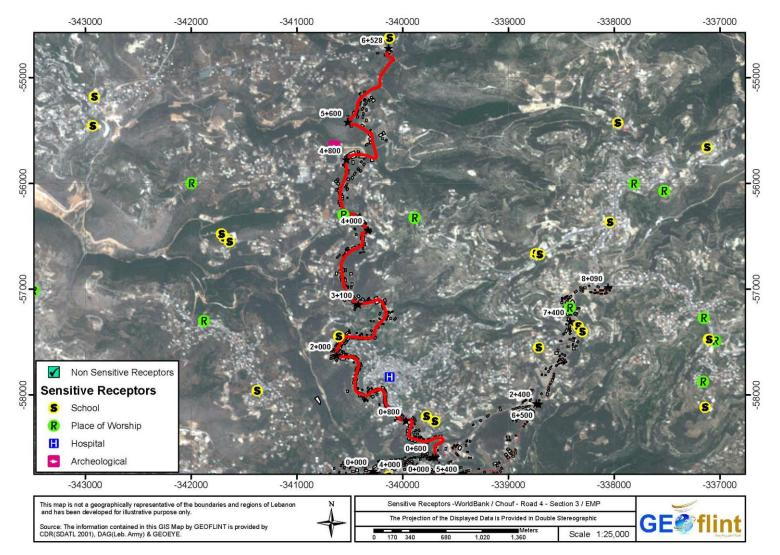
Figure HH Closest sensitive receptors along Chouf R4 (section 2)



Source: Geoflint s.a.r.l. & Dar Al Handasah Nazih Taleb & Partners, 2020

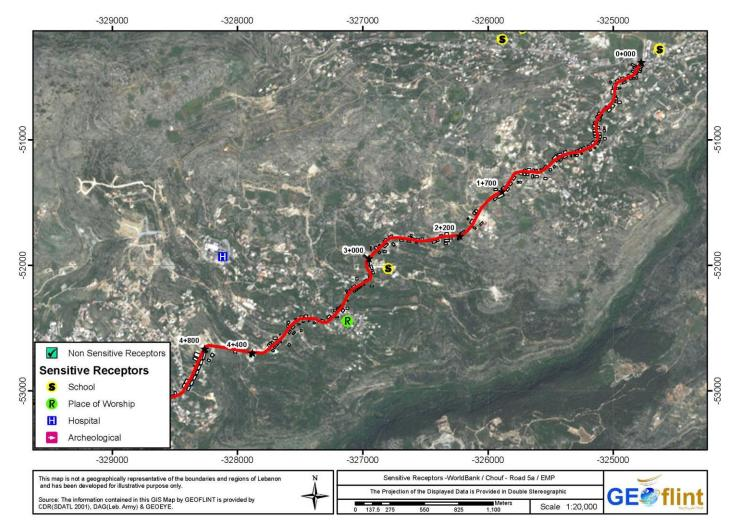
ESMP Report Chouf Caza

Figure II Closest sensitive receptors along Chouf R4 (section 3)



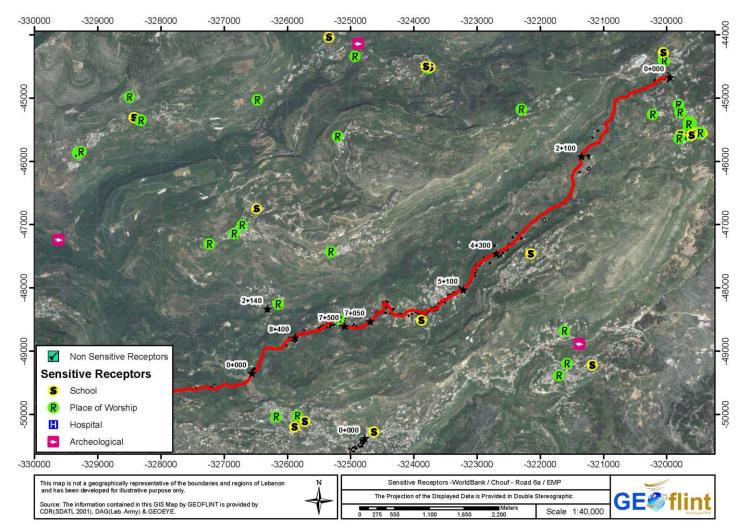
Source: Geoflint s.a.r.l. & Dar Al Handasah Nazih Taleb & Partners, 2020

Figure JJ Closest sensitive receptors along Chouf R5a



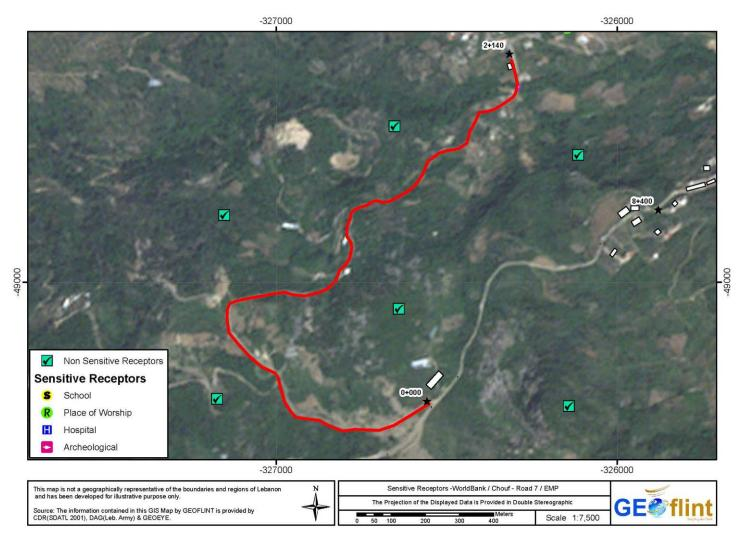
Source: Geoflint s.a.r.l. & Dar Al Handasah Nazih Taleb & Partners, 2020

Figure KK Closest sensitive receptors along Chouf R6a



Source: Geoflint s.a.r.l. & Dar Al Handasah Nazih Taleb & Partners, 2020

Figure LL Closest sensitive receptors along Chouf R7



Source: Geoflint s.a.r.l. & Dar Al Handasah Nazih Taleb & Partners, 2020

Republic of Lebanon - Council for Development and Reconstruction Dar Al Handasah Nazih Taleb & Partners

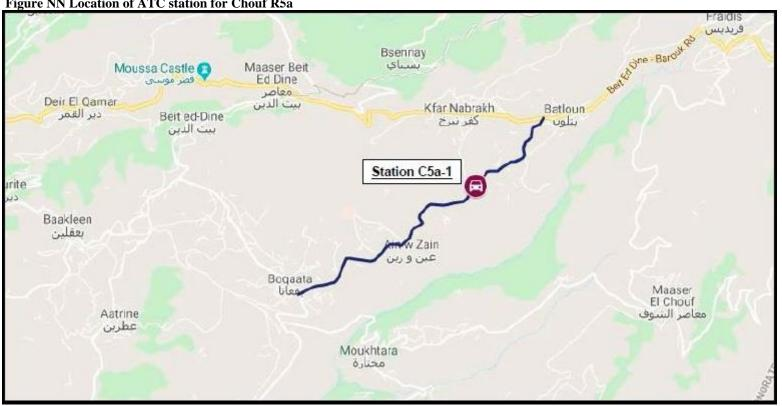
Figure MM Location of ATC stations for Chouf R4



Source: Dar Al Handasah Nazih Taleb & Partners, 2020

Republic of Lebanon - Council for Development and Reconstruction Dar Al Handasah Nazih Taleb & Partners

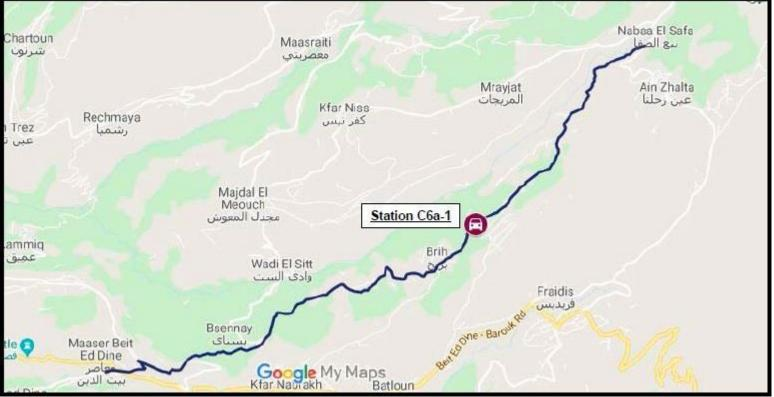
Figure NN Location of ATC station for Chouf R5a



Source: Dar Al Handasah Nazih Taleb & Partners, 2020

Republic of Lebanon - Council for Development and Reconstruction Dar Al Handasah Nazih Taleb & Partners

Figure OO Location of ATC station for Chouf R6a



Source: Dar Al Handasah Nazih Taleb & Partners, 2020

ESMP Report Chouf Caza

Figure PP Location of ATC station for Chouf R7



Source: Dar Al Handasah Nazih Taleb & Partners, 2020

Caza	Road	Station	Direction	ADT (veh/day)	
			No white owned		
		C4-1	Northbound	1,414	
			Southbound	1,366	
		C4-2	Northbound	3,248	
	D 4	C4-2	Southbound	2,775	
	R4	C4 2	Eastbound	4,873	
		C4-3 Westbound Northbound	Westbound	5,888	
			Northbound	3,781	
Chouf		C4-4	Southbound	3,367	
	75	05.1	Northbound	3,080	
	R5a	C5a-1	C5a-1	Southbound	3,086
	DC	0(-1	Northbound	466	
	R6a	C6a-1	Southbound	447	
	D7	67.1	Northbound	554	
	R7	C7-1	Southbound	454	

Table F ADT	values for Chouf Re	4, R5a, R6a, & R7

Table G Type of vehicles	passing alignments of Chouf R4, R5a, R6a, & R7
Table G Type of venicles	passing anguments of Chour N4, N3a, Noa, & N7

Vehicle Class	Type	Percentage (%)				
venicie Class	Туре	Chouf R4	Chouf R5a	Chouf R6a	Chouf R7	
Class 1	Motorcycles	16	4	5	2	
Class 2	Passenger Cars	75	90	90	93	
Class 3	4-tire trucks	2	3	4	3	
Class 4	Buses	1	0	0	0	
Class 5	2-axle (6 tire trucks)	2	3	1	1	
Class 6	3-axle trucks	1	0	0	1	
Class 7	4+ axle trucks	1	0	0	0	
Class 8	3-4 axle single-trailer combinations	1	0	0	0	
Class 9	5-axle single-trailer combinations	0	0	0	0	
Class 10	6+ axle single-trailer combinations	0	0	0	0	
Class 11	5- axle multi-trailer combinations	0	0	0	0	
Class 12	6- axle multi-trailer combinations	1	0	0	0	
Class 13	7+ axle multi-trailer combinations	0	0	0	0	

Annex 2: Assessment Methodology

The assessment followed the Lebanese MoE grading methodology stated in Decision No 261/1, dated 2015. The impact grading methodology is explained in this section.

This approach was adopted in order to address the several sources of impacts from the project's rehabilitation and operational phases. The stages of the evaluation process are the following:

- 1. Identification of project-related activities (sources) and environmental aspects.
- 2. Identification of potential impacts to the environment (physical, biological, human, cultural).
- 3. Evaluation and assessment of the related unmitigated impact significance.

Impacts are first classified as shown in the table below:

Matrix	Classification	Criteria
	P (Positive)	• The proposed activity offers benefits for the overall project
Ν	N (Negative)	• Impacts having minimal to major negative influence
(Nature)	D (Direct)	• Impact arising directly from the project activities
	I (Indirect)	Impacts arising from activities not directly related to the project development
	L (Low)	 High potential to mitigate negative impacts on the physical, biological or human environment to the level of insignificant effects. Disturbance of degraded areas with little conservation value. Minor changes in species occurrence or variety. Simple mitigation measures may be needed to minimize impacts
M (Magnitude)	M (Moderate)	 Medium range (beyond site boundary but restricted to local area). Medium-term (reversible over time, duration of operational phase). Potential to mitigate negative impacts on physical, biological or human environment. However, the implementation of mitigation measures may still not prevent some negative effects. Destruction/Disturbance of areas with potential conservation value. Complete changes in species occurrence or variety. Mitigation measures will help minimize impacts
	H (High)	 Disturbance to areas of high conservation value. Destruction of rare or endangered species. Mitigation is required. Largely irreversible impacts on the physical, biological or human environment. Has a massive impact on the surrounding livelihood. Potentially irreparable damage to a site of social and/or cultural importance

Table H Classification of impacts

Matrix	Classification	ation Criteria			
E (Extent)	L (Local) G (Global)	 Limited to the project area Locally occurring impact within the locality of the proposed project Extend beyond the local area National impact affecting resources on a national scale 			
	(Global)	• National impact affecting resources on a national scale			
T (Timing)	S (Short-term) M (Medium-term)	 Activities and their related impacts are characterized by a short duration of effect Activities and their related impacts are characterized by a medium duration of effect 			
	L (Long-term)	Activities and their related impacts are characterized by a long duration of effect			
D (Duration)	C (Construction)	Impacts arise during the construction phase of the proposed project			
	O (Operation)	• Impacts arise during the operational phase of the project			
R (Reversibility)	R (Reversible) I (Irreversible)	 Impacts may be reversible, or able to be rehabilitated upon the decommissioning of the proposed project Impacts may not be reversible, or able to be rehabilitated upon the decommissioning of the proposed project 			
T	L (Low)	• The classified impact is unlikely to occur under normal operating conditions			
L (Likelihood of occurrence)	M (Medium)	• The classified impact may possibly occur			
	H (High)	• The classified impact is unlikely to occur under normal operating conditions			
S (Significance)	L (Low)	• Results in no substantial adverse change to existing environmental conditions			
	M (Medium)	 Substantial adverse change to existing environmental conditions Can be mitigated to less-than-significant levels by implementation of proposed potentially feasible mitigation measures or by the selection of an environmentally superior project alternative 			
	H (High)	 Substantial adverse change to existing environmental conditions Cannot be fully mitigated by implementation of all feasible mitigation measures 			

The environmental significance matrix adopted is based on the well-known "weighted scoring" or "weighing and scoring" method used as a tool in various decision analysis applications. In this method, the following steps takes place:

- 1. Attributes relevant to the project are chosen
- 2. Weights or numerical values are assigned to each attribute depending on its importance (values should be based on objective data or expert opinion to exclude subjectivity during the process).
- 3. Scores are allocated to each option to reflect its status with respect to each attribute

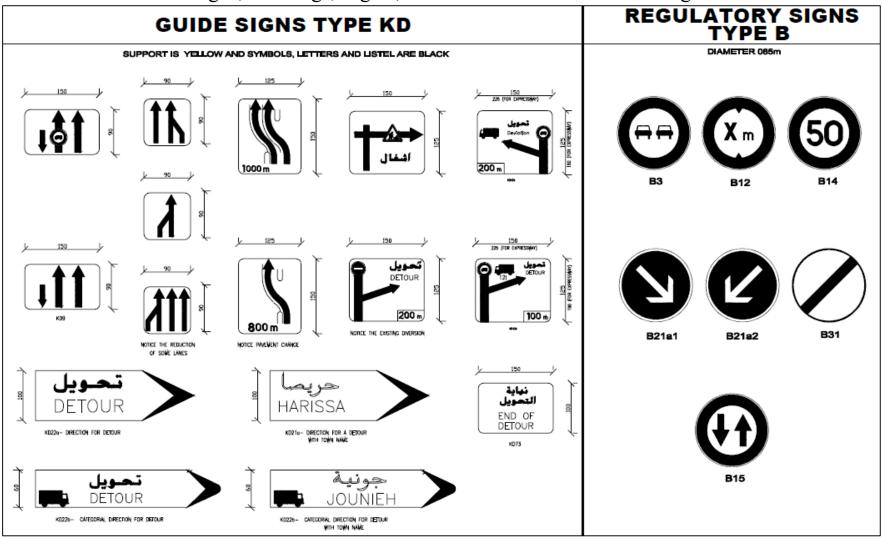
The final result is a single weighted score for each option, which is used to quantify its overall performance/significance. As such, the adopted matrix is designed to allow subjective conclusions to be numerically recorded or quantified, therefore providing at the same time an impact evaluation and quantitative record to revert to in the future:

	Magnitude x Extent x Duration									
lihood x uency	1	2	3	4	5	6	7	8	9	
	2	4	6	8	10	12	14	16	18	
	3	6	9	12	15	18	21	24	27	
jkelih x reque	4	8	12	16	20	24	28	32	36	
Fi Li	5	10	15	20	25	30	35	40	45	
	6	12	18	24	30	36	42	48	54	

Table I Significance Impact Matrix

Yellow: Negligible / Green: Low significance / Blue: Medium significance / Red: High significance

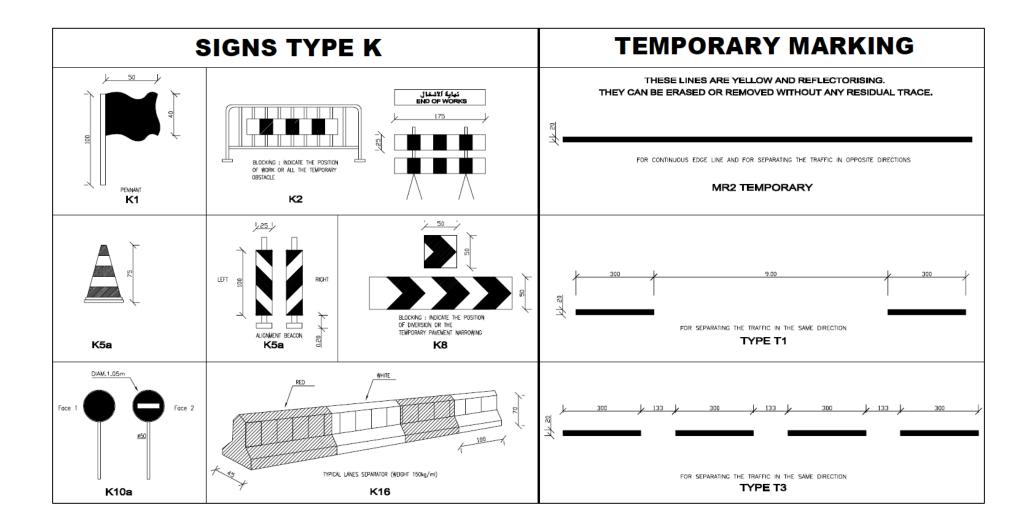
ESMP Report Chouf Caza

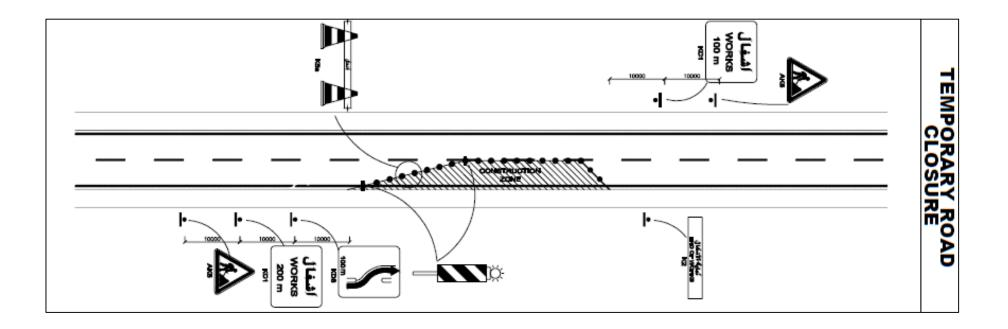


Annex 3: Road Signs, Markings, Lights, and Barricades to be Used during Rehabilitation Works

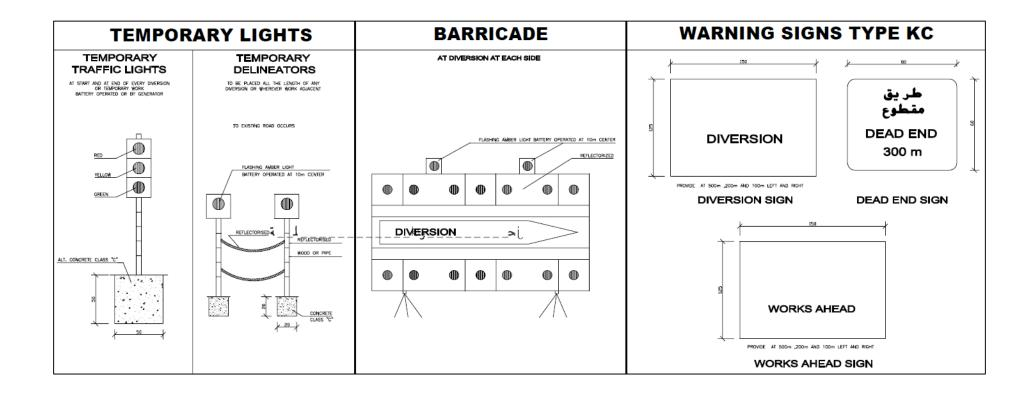
Geoflint s.a.r.l, Lebanon

- P-210 -





WARNING SIGNS TYPE AK	BY FLAGMEN			
SIDE 0.70 m SIDE 0.70 m SIDE 0.70 m AK2 AK2 AK3 AK3 AK3 AK3 AK4 AK4 AK4 AK5 AK5 AK5 AK5 AK5 AK5 AK3 AK3 AK3 AK3 AK3 AK5 AK3 AK5 AK3 AK3 AK3 AK3 AK3 AK3 AK3 AK3	STANDARD SIGNS PADDLE			



Annex 4: Code of Conduct

Table J Contractor Code of Conduct Form

Contractor Code of Conduct:

- 1. All employees, associates, and representatives commit to treating women, children (under the age of 18), and men with respect, regardless of race; color; language; religion; political or other opinion; national, ethnic or social origin; sexual orientation or gender identity; disability; birth or other status.
- 2. GBV constitutes acts of gross misconduct and is therefore grounds for sanction, which may include penalties and/or termination of employment. All forms of GBV are unacceptable, regardless of whether they take place on the worksite, the worksite surroundings, or off-site. In addition to the potential sanctions listed above, legal prosecution will be pursued, if appropriate, for any employees, associates, and representatives alleged to have committed GBV.
- 3. Demeaning, threatening, harassing, abusive, or sexually provocative language and behavior are prohibited among all company employees, associates, and representatives.
- 4. Sexual favors, making promises or favorable treatment dependent on sexual acts are prohibited.
- 5. Unless there is the full consent by all parties involved, sexual interactions between the company's employees (at any level) and members of the surrounding communities are prohibited. This includes relationships involving the withholding or promise of any kind of reward.
- 6. All employees, including volunteers and sub-Contractors are expected to report suspected or actual GBV by a fellow worker, whether in the same company or not. Reports must be made in accordance with GBV allegation procedures.
- 7. All employees are required to attend an induction training course prior to commencing work on site to ensure they are familiar with the GBV Code of Conduct.
- 8. All employees must attend a mandatory training course once a month for the duration of the contract starting from the first induction training prior to commencement of work to reinforce the understanding of the institutional GBV Code of Conduct.
- 9. All employees will be required to sign an individual code of conduct confirming their agreement to support GBV activities.

I do hereby acknowledge that I have read the foregoing GBV Code of Conduct, and on behalf of the company agree to comply with the standards contained therein. I understand my role and responsibilities to prevent and respond to GBV. I understand that any action inconsistent with this Code of Conduct or failure to take action mandated by this Code of Conduct may result in disciplinary action.

Company Name: Signed by: Title: Date:

Table K Individual Code of Conduct Form

- This individual Code of Conduct should be signed by all employees, from senior managers through the operational staff, and should also be required from any Contractors working with the company.
- I,______acknowledge that preventing gender-based violence (GBV) is important, and that preventing it is my responsibility. At [Company], GBV activities constitute acts of gross misconduct and are therefore grounds for sanctions, penalties or potential termination of employment. All forms of GBV are unacceptable, be it on the worksite, the worksite surroundings, or in the community. Prosecution of those who commit GBV may be pursued if appropriate.
- I agree that while working on the [Project], I will:
- Consent to a police background check.
- Treat women, children (persons under the age of 18), and men with respect regardless of race; color; language; religion; political or other opinion; national, ethnic or social origin; sexual orientation or gender identity; disability; birth or other status.
- Not use language or behavior towards women, children or men that is inappropriate, harassing, abusive, sexually provocative, demeaning or culturally inappropriate.
- Not request or engage in sexual favors—for instance, making promises or favorable treatment dependent on sexual acts.
- Understand that unless there is the full consent by all parties involved, sexual interactions between the company's employees (at any level) and members of the surrounding communities are prohibited. This includes relationships involving the withholding or promise of monetary or non-monetary reward.
- Attend and actively partake in training courses related to HIV/AIDS and GBV as requested by my employer.
- Report through the grievance redress mechanism or to my manager any suspected or actual GBV by a fellow worker, whether in my company or not, or any breaches of this Code of Conduct.

Sanctions

[Company] has established a grievance redress mechanism for receiving, reviewing, and addressing allegations of GBV. If an employee has breached the Code of Conduct, the employer will take disciplinary action which could include:

- Informal warning
- Formal warning
- Additional training
- Loss of up to one week's salary
- Suspension of employment (without payment of salary), for a minimum period of one month up to a maximum of six months
- Termination of employment

In addition to the above, if warranted, [Company] will report the employee to the police as per local legal regulations.

I understand that it is my responsibility to use common sense and avoid actions or behaviors that could be construed as GBV or breach this Code of Conduct. I do hereby acknowledge that I have read the foregoing Code of Conduct, do agree to comply with the standards contained therein and understand my roles and responsibilities to prevent and respond to GBV. I understand that any action inconsistent with this Code of Conduct or failure to take action mandated by this Code of Conduct may result in disciplinary action and may affect my ongoing employment.

Individual Name: Signed by: Title: Date:

Annex 5: Complaint Register Form

Table L ComplainName(optional),phoneaddressofComplainant	Date of the complaint	Complaint issue and action taken	Corrective Action	Nameofemployer/representativenotifiedofcomplaint	Type of Complaint	Date of close out
<u> </u>						

Table L Complaints Registration Form

Annex 6: Public Consultation: Notes, Presentation, Invitation Letters, and Attendance Sheets

Notes:

The concerned municipalities were firstly concerned about the selection of roads within the scope of REP. According to them, there are roads that are in greater need for rehabilitation. They asked about the selection process as they were not consulted at the beginning of the project. In this context, the consultant explained that the Government prioritized roads in Chouf Caza based on municipalities' official requests beside several technical criteria.

Further, Municpalities were concerned regarding their main role in this project and in monitoring any potential law violations by the Contractor during the rehabilitation phase. In particular, they asked about the procedure of sending their complaints in case the Contractor did not abide by the ESMP guidelines. In this context, the consultant and the representative of CDR explained that the head of municipalities have a main role that is to inform people about the project and at a later stage. Moreover, they have a major role in assisting CDR in monitoring the Contractor during project implementation. Any violation observed must be reported to CDR. Moreover, the representative of CDR explained to the concerned parties that:

- The project will include a GRM that will register and address grievances and complaints from individuals and households who are affected by the project. Any complaints must be reported to CDR.
- Project monitoring and verification will be undertaken by CDR, the implementing agency, to ensure the project is being implemented in line with the proposed objectives (a supervisory consultant will be monitoring the Contractor during the rehabilitation phase ensuring he is abiding by the ESMP). Moreover, it was explained that if the Contractor did not comply with the set social and environmental guidelines, they will face penalties.
- Progress reports will be prepared by CDR to the Bank for review. Moreover, the World Bank will ensure continuous implementation support.
- World Bank specialists who are based in Beirut will have regular interaction with CDR. This will allow the Bank to perform continuous monitoring of works.

Finally, female attendees (9 women) were asked separately about their concerns. Women were concerned about the employment issue. According to them, the REP project must prioritize Lebanese workers. In this context, the Consultant explained that this ESMP will recommend the Contractor to hire local labors, with a fair distribution between Lebanese and Syrians, during all of the project's phases. The NGOs that were present in the meeting expressed the same concern of the rest of the public.

Photos:

Public Participation meeting for Chouf roads



Attendees at Chouf Public participation



Attendees at Chouf Pubic meeting



Presentation:

نقاط حوار الجلسة	مشروع الطرق والعمالة في لبنان
 المقدمة أهداف اللقاء الجهات المعنية بالمشروع 	تعديد المعنية الم
 وصف المشروع ماذا يتضمن المشروع خلال مرحلة التنفيذ؟ الأثار البينية والاجتماعية الإيجابية للمشروع الأثار البينية والاجتماعية السلبية المحتملة للمشروع 	قضاء الشوف جلسة مشاركة العامة
 خطة الإدارة البيئية والإجتماعية أسئلة ومناقشة عامة 	
مقدمة	مقدمة

· تتمتع شبكة الطرق في لبنان بنطاق وتغطية كافيين بشكل عام

• لكن نسبة كبيرة من تلك الطرق في حالة سيئة و هو الأمر الذي يؤدي إلى إعاقة التنمية المحلية والاقتصادية، خاصة في المناطق الريفية التي تعتبر فيها حالة شبكة الطرق أدنى مستوىً من حالة الطرقات على المستوى الوطنى ككل

يخطّط مجلس الانماء والاعمار لتنفيذ مشروع الطرق والعمالة في لبنان
 عبر تمويل من البنك الدولي

 يشمل المشروع أعمال تأهيل عدة طرق في بلدات من كافة الأقضية اللبنانية

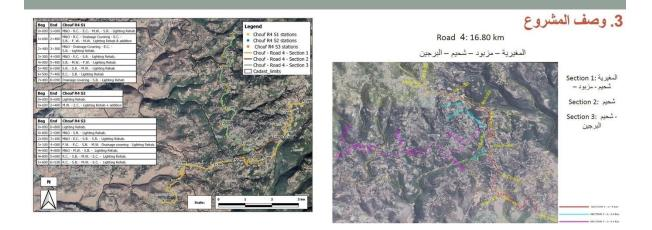
 ويهدف هذا المشروع إلى تحسين كفاءة قطاع الطرق من خلال تحديد أولويات أعمال الطرق وتحسين تقنيات إدارة شبكة الطرق والسلامة العامة


1. أهداف اللقاء

- تحقيق الشفافية عبر إعلام الرأي العام بالمشروع لإبداء ملاحظاتهم
 وذلك وفقاً لسياسة ضمانات البنك الدولي (سياسة تشغيلية رقم 4.01)
 - عرض لأهم الاثار البيئية والاجتماعية والتدابير التخفيفية المرتبطة بتنفيذ المشروع
- مناقشة خطة الإدارة البيئية والإجتماعية للمشروع التي تهدف لحماية
 الصحة البشرية، السلامة العامة والموارد البيئية

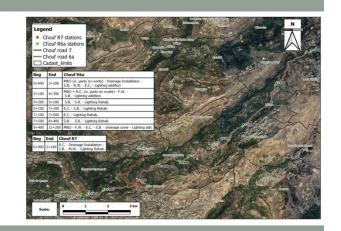
2. الجهات المعنية بالمشروع

الصفة	الجهة
مموّل المشروع	البنك الدولي
إدارة وتنفيذ	مجلس الانماء والاعمار
استشاري هندسي	دار الهندسة نزيه طالب وشركاه
استشاري بيئي	جبو فلنت ش.م.م.











ماذا يتضمن المشروع خلال مرحلة التنفيذ؟

	الأنشطة خلال مرحلة التنفيذ:	
	 استبدال أو تأهيل طبقات الإسفلت بحسب نتائج اختبار من أجل إعادة تأهيل 	
	 إحادة تأهيل شبكة تجميع مياه الأمطار عند الحاجة 	
And a second second	 وضع إشارات السير وتخطيط الطرقات 	
American O	 وضع إشارات السير وتخطيط الطرقات بناء جدران دعم وحاجز السلامة عند الحاجة 	

5. الآثار البيئية والاجتماعية الإيجابية للمشروع

مشاريع الطرق:

000

○ ◎ ◎

 \bigcirc

- تقال أو تمنع الغبار، وتحسن التصريف، وتقلل العقبات المرورية
 - تضمن سلامة الطرق وخاصة القريبة على المدارس والمحلات
 - تحد من الحوادث المرورية
 - تشجع الناس على الحفاظ على نظافة وأمانة أحيائهم
- ترفع قيمة الأراضي وتزيد الخيارات للأنشطة التجارية على طول الطريق

الآثار البيئية والاجتماعية السلبية المحتملة للمشروع خلال مرحلة التنفيذ

	-	
التدابير التخفيفية		الآثار المحتملة على البينة
استخدام ألات ذات انبعائات منخفضة توجيه مصادر الإنبعائات بيوا عن المماكن المحيطة رش الطرق بإبتطام بالمياه لمكافحة الغيار تعطيه مركبات نقل الموا الأولية والمخلفات من وإلى موقع المشروع تحديد سر عة الشاحفات والمركبات	• • •	تلوث الهواء
استخدام حواجز لمنع وصول الترسبات الرملية الى قنوات المياه تغطية مواد البناء لتجنب محسلها إلى المسطحات المانية تطبيق ممارسات ترشيد المياه من قبل عمّل البناء	:	تلوث المياه
التُلكه من صيانة المركبات والمعدات ومن عدم وجود أي تسرب للوقود وتغير المقدم في الموقع لمحالية أي انتدكب عرضي على للغر تعيين مسؤرلين عن الممارسات الجيدة في الموقع بما في ذلك العلاج السريع لأي انتشكب عرضي		تلوث الترية
تدريب الموظفين على إدارة النفايات إز الم المخلفات الصلبة من الموقع خلال 24 ساعة، والتخلص منها في مكيات قانونية محددة.	:	إنشاء المخلفات الصلبة

الآثار البيئية والاجتماعية السلبية المحتملة للمشروع خلال مرحلة التنفيذ

التدابير التخفيفية	الآثار المحتملة على المجتمع
التخطيط والتشغيل السليمين للتحويلات المرورية إعادة تأهيل الطريق بشكل تدريجي وضع علامات سير وأنظسة إضاءة في الأماكن الحساسة لضمان سلامة النقل	تغير في حركة السير
تطوير خطة للتأكد من التزام المقاولين بالمبادئ التوجيهية للصحة والسلامة المينية توفير المعدات المناسبة للحماية الشخصية تتوفير التربيب على الصحة والسلامة المينية للعمال تتوفير ارشادات السلامة فيما يخص الأضواء والشرائط البرتقالية والبيضاء	حصول اي حادث)
تسريع العمل من خلال الوضع والالتز ام بأهداف ومقاييس واضحة لتقييم الأداء ومتابعة سير العمل إعداد تأهيل الطريق بشكل تدريجي	تأثر الحركة التجارية للمؤسسات والمحال القائمة على جانبي الطريق
حصر الأعسل في ساعة محددة ومصرح عنها سابقاً صيانة دورية للمعدات وتجنب تعطلها الدد من استخدام الأجهزة والمعالت التي تسبب الضوضاء خصوصاً بالقرب من المنشأت الحساسة (الدارس وأماكن الصلاة)	الضوضاء

الآثار البيئية والاجتماعية السلبية المحتملة للمشروع خلال مرحلة التشغيل

الآثار المحتملة على البينة		التدابير التخفيفية
اضطراب الأنظمة الايكولوجية (زيادة مستويات التلوث الضوني)	• است الص	استخدام مصادر الإضاءة الصديقة للطيور بدلاً من الأضواء الصناعية للطرق العامة
زيادة الجريان السطحي Increased) (runoff تسريب محتمل للمعادن الثقيلة	. (ak	إعادة تأهيل شبكة تجميع مياه الأمطار عند الحاجة
زيادة سرعة السائقين	ه وظ	وضع إشارات المرور و تعيين الحد الاقصى لسرعة المركبات

7. خطة الإدارة البيئية والإجتماعية

<u>هدف الخطة الادارة البينية</u>: مراقبة المشروع والتأكّد من مطابقته مع جميع المعايير البينية. بعد در اسة الاثار المحتملة للمشروع متقوم الدراسة باقتراح اساليب تخفيفية لهذه الاثار وسبل أمر التبتها.

خطة الادارة البينية تتضمن:

- مراقبة نوعية المياه مراقبة نوعية التربة

- مراقبة نوعية النرية مراقبة نوعية اليواب مراقبة نوعية التنوع البيولوجي مراقبة الصحة والسلامة العامة خطة طوارئ في حال حدوث اي حادث مفاجئ.

أسئلة ومناقشة عامة

يمكنكم إبداء رأيكم

عبر التواصل مع شركة جيوفلنت ش.م.م. هاتف: 3/4 / 662 654 05 فاكس: 801 Ext. 08 059 50 بريد الكتروني: m.ballouk@geoflint.com

أو عبر التواصل مع وحدة مشروع الطرق والعمالة في مجلس الانماء والاعمار هاتف: 01 980096 Ext. 317 rstephan@cdr.gov.lb بريد الكتروني:

شكراً لحضوركم ومشاركتكم

Attendance sheet:

1

	REP F	Project – Chouf Caza	July 09, 202
	ESMI	P-Public Participation قائمة حضور	
رقم الهاتف	البريد الإلكتروني	المنصب	الإسم
714/0038		PNJ = Madai	vister any
71.382111		Lee iee	ورزالغزال
03/6201248	JUIV'S	NEILINDEIC	, 4, 5, 5, 1
1/202929	Sheffer mikan D gniel, or	will le int vini	Au all
1786440	reem@rurolentrepreneurs.org	Rural Entrepreneurs	ريم خطار
3/407317	najal-sd Souarjani,	a) w a) / inel	in los al
3/940276	Vitephen @ cdr. gov. 16	مد الانجاد ماري	ريتيا الطفان
16038755	Stadi law aftmed uni	ins x in all and	and sul sin
0730808		white a service	al for site
3/240851	lahout sq q.g. mal	is mailings	1 de no rang
	V O Com	2-	

	REP P	roject – Chouf Caza	July 09, 202
	ESMP	P-Public Participation . قائمة حضور	
رقم الهاتف	البريد الإلكتروني	المنصب	الاسم
Ycalac		المس الموب المضرب	2 ho no
351702	U555 farraji@hatmal	الأسال الجازالي	pliell VIA.
10-11-		1212 12 12 10-00	Cherly 1
2619012	ountobern an	chay le loba	2
50/171767	Jo le	الم إن الأن المريدا	N
0171707		المحار مي ماد مليان	عدر ماده
1322825	lora, thebian 3@ gmail, com	Rural ceriaine	·).:!.d
		Entrepreneurs 2:	-0.1 12
	rachashwey egmail. co.	arteane - 5 - 20	09-1-1
1343736	Sheannehanzi Egnul		2 Alio

GE [®] flint	REP Project – Chouf Caza	July 09, 2020
	ESMP-Public Participation قائمة حضور	
1	المنصب البريد الإل	الاسم
03 383910	Imout o latar	mar sy
71/01-686	معظم کارد در العالی در ای	الم از راسل
70/90/393	المدين الحديدة	فريد الفطايرى
3/56964	دار السوسية فريده ال	-ile (1)
	00502	

Invitation letter



حور اللت في م م . علو بي ١٩٠ (٢٩١١- ٥٠٠ مالك بي ١٩٦ (٢٩٠ - ٢٩١٠ - ٢٩٠ ٢٠ - ٢٩٢ (٢٩ (٢٠٠ - ٢٠ - ٢٩٢ منذوع بريد ٢٥ - ٢١٦ بيروت - ١٩٩ شهاد تسجيل شركة رام ٢٢٣٣٣٦٢

Geoffint s.a.c.l. Cell.: 00961-3-219 059 Phone: 00961-5-954 662/3/4 Fax: Est. 108 GF floor - center Mar Roukoz-Hazmeih P.O.Boo: 45 - 165 SUGRUT - L.BEANON website: www.geoflint.com

الموضوع: دعوة لحضور إجتماع مشاركة عامة حول مشروع "الطرق والعمالة"

تحية طيبة وبعد،

بِما أن مجلس الإنماء والإعمار يقوم بتمويل من البنك الدولي بتنفيذ مشروع "الطرق والعمالة" لتأهيل طرقات في جميع المحافظات اللبنانية، بإستثناء محافظة بيروت؟

ولما كانت تكلفت شركة دار الهندسة نزيه طائب وشركاه من قبل مجلس الإنماء والإعمار للقيام بالدراسات الهندسية والبينية المتعلقة بالمشروع والتي بدورها كلفت شركة جيوفلنت ش.م.م. للإستشارات البينية بإعداد خطة ادارة بينية وإجتماعية للمشروع المذكورة

وحيث أنه برزت الضرورة لعقد اجتماعات تشاورية مع الجهات المعنية والعامة بشؤون البينة والأمور الإجتماعية ذات الصلة بمشاريع الطرق والإستماع إلى آرانهم المتعلقة بالمشروع؛

ويما أن قضاء الشوف يتضمن أربعة طرقات من مجموع الطرقات الملحوظة للتأهيل في هذا المشروع ا

لذلك

ندعوكم لحضور اجتماع مشاركة للعامة في تمام الساعة الحلاية عشر صباحاً من يوم الخميس الواقع في ٩ تموز في مبنى إتحاد بلديات الشوف السويجاني ٩ ونتمنى على المواطنين الكرام، إبداء الملاحظات الخطيّة، في حال وجودها، حول المشروع المذكور، وإرسالها إلى شركة جيوفلنت ش.م.م. بواسطة الفاكس على الرقم التالي: ٥/٩٥٤٦٦٢ أو إيداعها في مبنى إتحاد بلديات الشوف السويجاني.

وتفضلوا بقبول فانق الاحترام



Annex 7 Archeological Chance Find Procedures

These procedures were developed in accordance with the Lebanese regulations and the World Bank Guidelines - OP 4.11.

These procedures must be included as standard provisions in REP contract of Chouf to ensure the protection of cultural heritage.

A clause for "Protection of Archaeological and Historical Sites' was added to all bidding documents for the works contract which explains the steps to follow whenever new archaeological remains, antiquity or any other object of cultural or archaeological importance are encountered during rehabilitation.

Protection of Archaeological and Historical Sites'

- A. Excavation in sites of known archaeological interest should be avoided. Where this is unavoidable, prior discussions must be held with the Directorate of Antiquities in order to assign an archaeologist to log discoveries as rehabilitation activities proceed. Where historical remains, antiquity or any other object of cultural or archaeological importance are unexpectedly discovered during rehabilitation works in area that is known for its archaeological interest and in an area that is not previously known for its archaeological interest, the following procedures should be applied:
 - a) Stop rehabilitation activities.
 - b) Delineate the discovered site area.
 - c) Secure the site to prevent any damage or loss of removable objects. In case of removable antiquities or sensitive remains, a night guard should be present until the responsible authority takes over.
 - d) Notify the responsible authorities, the General Directorate of Antiquities and local authorities (within less than 24 hours).
 - e) Responsible authorities would be in charge of protecting and preserving the site before deciding on the proper procedures to be carried out.
 - f) An evaluation of the finding will be performed by the General Directorate of Antiquities. The significance and importance of the findings will be assessed. cultural heritage experts will determine whether archaeological material discovered during the project life-cycle requires: (a) documentation only; (b) excavation and documentation: or (c) conservation in place; and will manage the archaeological material accordingly.
 - g) Decision on how to handle the finding will be reached based on the assessment and could include changes in the project layout in case of finding an irrevocable remain of cultural or archaeological importance
 - h) Implementation of the authority decision concerning the management of the finding.
 - i) Rehabilitation work could resume only when permission is given from the General Directorate of Antiquities after the decision concerning the safeguard of the heritage is fully implemented.

B. In case of delay incurred in direct relation to Archeological findings not stipulated in the contract (and affecting the overall schedule of works), the contractor may apply for an extension of time. However, the contractor will not be entitled for any kind of compensation other than what is directly related to the execution of the archeological findings works and protections.