

Republic of Lebanon - Council for Development and Reconstruction

Road and Employment Project (REP)

Environmental and Social Management Plan (ESMP)

LOT 6: Caza of Baalbek

Final October 2020





Table of Contents

Li	st of T	Cables	4
Li	st of F	'igures	5
Ab	obrevia	ations and Acronyms	6
EX	KECU	TIVE SUMMARY	7
،ي	ەتنغىيا	ملخص	14
1.	Intr	oduction	20
	1.1	Project Background	20
	1.2	Project Rationale	21
	1.3	Report Objectives	22
	1.4	Methodology	22
	1.4.1 1.4.2		
2.		sting Policies, Legal and Administrative Framework	
	2.1	Applicable Legal and Regulatory Framework	
	2.2	Institutional Framework	
	2.3	Environmental Standards	
	2.4	World Bank Policies and Guidelines	
	2.4.1	Safeguard Policies	
	2.4.2		
	2.4.3 2.4.4	5	
	2.5	Gap Analysis	
	2.5 2.6	Gap Analysis International treaties and conventions	
<i>3</i> .		cription of the Proposed Project	
э.	Des		
	3.1	Roads Location and Classification	
	3.1.1 3.1.2	Baalbek R3 (Douris – Ain Bourday – Baalbek – Haouch Tall Safiye – Haouch Barada) Baalbek R6b (Tamnine Al-Tahta – Tamnine Al-Faouqa)	
	3.1.2		
	3.2	Project Activities	42
•	3.2.1		
	3.2.2		
	3.2.3	Baalbek R12	
	3.3	Contractor's Equipment and Materials	52
	3.4	Site Rehabilitation Staffing	52
	3.5	Site Facilities & Infrastructure	53
<i>4</i> .	Des	cription of the Environment and Social Context	54
	4.1	Physical Environment	
	4.1.1	Topography	54

4.1.2	2 Geology	
4.1.		
4.1.4	4 Climate and Meteorology	
4.1.	5 Air quality and Noise	
4.2	Biological Environment and Land use/Land Cover	
4.2.		
4.2.2	2 Evaluation Criteria	
4.2.3		
4.2.4	4 Summary of Results	
4.3	Socio-Economic Condition	
4.3.	Summary of Relevant Caza Background	
4.3.2	1	
4.3.	3 Traffic Survey	
5. Pot	ential Environmental and Social Impacts	
5.1	Positive Impacts during Rehabilitation	
5.1.		
5.2	Detential Negative Impacts during Dehabilitation	74
5.2	Potential Negative Impacts during Rehabilitation	····· /4
5.2.		
5.3	Potential Positive Impacts during Operation	
5.3.		
5.3.2	1	
5.4	Potential Negative Impacts during Operation	
5.4.	Potential Negative Environmental Impacts	
5.5	Summary of Potential Environmental Impacts	
5.5 5.6	Summary of Potential Environmental Impacts Summary of Potential Social Impacts	
5.6	Summary of Potential Social Impacts	
5.6 6. Mit	Summary of Potential Social Impacts	
5.6	Summary of Potential Social Impacts <i>igation of Environmental and Social Impacts</i> Mitigation Measures during Rehabilitation	
5.6 6. Mit 6.1	Summary of Potential Social Impacts <i>igation of Environmental and Social Impacts</i> Mitigation Measures during Rehabilitation Water and Soil Quality	
5.6 6. <i>Mit</i> 6.1 6.1.	Summary of Potential Social Impacts <i>igation of Environmental and Social Impacts</i> Mitigation Measures during Rehabilitation Water and Soil Quality Air Quality	92 93 93 93 93 94
5.6 6. <i>Mit</i> 6.1 6.1.1	Summary of Potential Social Impacts <i>igation of Environmental and Social Impacts</i> Mitigation Measures during Rehabilitation 1 Water and Soil Quality 2 Air Quality 3 Acoustic Environment 4 Biodiversity	92 93 93 93 93 93 94
5.6 6. <i>Mit</i> 6.1 6.1. 6.1. 6.1. 6.1. 6.1.	Summary of Potential Social Impacts <i>igation of Environmental and Social Impacts</i> Mitigation Measures during Rehabilitation I Water and Soil Quality 2 Air Quality 3 Acoustic Environment 4 Biodiversity 5 Existing Infrastructure	92 93 93 93 93 94 94 95 95 95 96
5.6 6. <i>Mit</i> 6.1 6.1. 6.1. 6.1. 6.1. 6.1. 6.1. 6.1.	Summary of Potential Social Impacts igation of Environmental and Social Impacts Mitigation Measures during Rehabilitation I Water and Soil Quality 2 Air Quality 3 Acoustic Environment 4 Biodiversity 5 Existing Infrastructure 6 Visual Amenity	92 93 93 93 93 94 95 95 96 96
5.6 6. <i>Mit</i> 6.1 6.1. 6.1. 6.1. 6.1. 6.1. 6.1. 6.1.	Summary of Potential Social Impacts igation of Environmental and Social Impacts Mitigation Measures during Rehabilitation 1 Water and Soil Quality 2 Air Quality 3 Acoustic Environment 4 Biodiversity 5 Existing Infrastructure 6 Visual Amenity 7 Resource Consumption	92 93 93 93 93 94 95 95 95 95 96 96 96 96
5.6 6. <i>Mit</i> 6.1 6.1. 6.1. 6.1. 6.1. 6.1. 6.1. 6.1.	Summary of Potential Social Impacts igation of Environmental and Social Impacts Mitigation Measures during Rehabilitation 1 Water and Soil Quality 2 Air Quality 3 Acoustic Environment 4 Biodiversity 5 Existing Infrastructure 6 Visual Amenity 7 Resource Consumption	92 93 93 93 93 94 95 95 95 95 96 96 96 96
5.6 6. <i>Mit</i> 6.1 6.1. 6.1. 6.1. 6.1. 6.1. 6.1. 6.1.	Summary of Potential Social Impacts <i>igation of Environmental and Social Impacts</i> Mitigation Measures during Rehabilitation Water and Soil Quality Air Quality Air Quality Acoustic Environment Biodiversity Existing Infrastructure Visual Amenity Resource Consumption Health and Safety Mitigation Measures during Operation	92 93 93 93 93 93 94 95 95 95 95 96 96 96 96 97 101
5.6 6. <i>Mit</i> 6.1 6.1. 6.2.	Summary of Potential Social Impacts igation of Environmental and Social Impacts Mitigation Measures during Rehabilitation 1 Water and Soil Quality 2 Air Quality 3 Acoustic Environment 4 Biodiversity 5 Existing Infrastructure 6 Visual Amenity 7 Resource Consumption 8 Health and Safety 1 Water and Soil Quality	92 93 93 93 94 95 95 95 95 96 96 96 97 101 101
5.6 6. <i>Mit</i> 6.1 6.1. 6.2.	Summary of Potential Social Impacts	92 93 93 93 94 95 95 95 96 96 96 97 101 101 101
5.6 6. <i>Mit</i> 6.1 6.1. 6.2.	Summary of Potential Social Impacts	92 93 93 93 94 95 95 95 96 96 96 97 101 101 101 101
5.6 6. <i>Mit</i> 6.1 6.1. 6.2.	Summary of Potential Social Impacts igation of Environmental and Social Impacts Mitigation Measures during Rehabilitation 1 Water and Soil Quality 2 Air Quality 3 Acoustic Environment 4 Biodiversity 5 Existing Infrastructure 6 Visual Amenity 7 Resource Consumption 8 Health and Safety 1 Water and Soil Quality 2 Air Quality 3 Acoustic Environment 4 Biodiversity 5 Existing Infrastructure 6 Visual Amenity 7 Resource Consumption 8 Health and Safety 1 Water and Soil Quality 2 Air Quality 3 Acoustic Environment 4 Biodiversity	92 93 93 93 94 95 95 95 96 96 96 97 101 101 101 101 102 102
5.6 6. Mit 6.1 6.1. 6.2.	Summary of Potential Social Impacts	92 93 93 93 94 95 95 95 96 96 96 96 97 101 101 101 101 102 102 102 102
5.6 6. Mit 6.1 6.1. 6.2.	Summary of Potential Social Impacts	92 93 93 93 94 95 95 95 96 96 96 96 97 101 101 101 101 101 102 102 102
5.6 6. Mit 6.1 6.1.3 6.1.3 6.1.3 6.1.3 6.1.4 6.1.3 6.1.4 6.1.3 6.1.4 6.1.3 6.1.4 6.1.3 6.1.4 6.2.4 6.3	Summary of Potential Social Impacts	92 93 93 93 94 95 95 95 96 96 96 97 101 101 101 101 101 101 102 102 102 102 102 103
5.6 6. Mit 6.1 6.1.3 6.1.3 6.1.3 6.1.3 6.1.4 6.1.3 6.1.3 6.1.4 6.1.3 6.1.4 6.1.3 6.1.4 6.1.3 6.1.4 6.1.3 6.1.4 6.1.3 6.1.4 6.1.3 6.1.4 6.1.3 6.1.4 6.1.3 6.1.4 6.1.3 6.1.4 6.1.3 6.1.4 6.2.4 6.4	Summary of Potential Social Impacts igation of Environmental and Social Impacts Mitigation Measures during Rehabilitation Water and Soil Quality. Air Quality Acoustic Environment. Biodiversity Existing Infrastructure. Visual Amenity Resource Consumption Health and Safety Water and Soil Quality. Air Quality Acoustic Environment. Biodiversity Existing Infrastructure Visual Amenity Resource Consumption Health and Safety Mitigation Measures during Operation Acoustic Environment Biodiversity Energy Consumption Public and Workers Health and Safety Social Mitigation Measures during Rehabilitation Social Mitigation Measures during Operation	92 93 93 93 93 94 95 95 95 96 96 96 96 97 97 101 101 101 101 102 102 102 102 102 102
5.6 6. Mit 6.1 6.1.3 6.1.3 6.1.3 6.1.3 6.1.4 6.1.3 6.1.3 6.1.4 6.1.3 6.1.4 6.1.3 6.1.4 6.1.3 6.1.4 6.1.3 6.1.4 6.1.3 6.1.4 6.1.3 6.1.4 6.1.3 6.1.4 6.1.3 6.1.4 6.1.3 6.1.4 6.1.3 6.1.4 6.2.4 6.4	Summary of Potential Social Impacts	92 93 93 93 93 94 95 95 95 96 96 96 96 97 97 101 101 101 101 102 102 102 102 102 102

7.1.1 Training	
7.2 Mitigation Plans	
7.2.1 Environmental and Social Mitigation Plans	
7.3 Monitoring Plan	
7.3.1 Monitoring Plan Implementation	
7.3.2 Documentation and Reporting	
7.3.3 Guidelines for Health and Safety Plan during Rehabilitation	
8. Consultation, Disclosure and GRM	
8.1 Public Consultation	
8.2 . Grievance Redress Mechanism (GRM)	
8.2.1 GRM for Surrounding Communities	
8.2.2 GRM for Workers	
9. Conclusion	
References	
Annex	
Annex 1: Figures and Tables Related to Chapter 4	
Annex 2: Assessment Methodology	
Annex 3: Road signs, markings, lights, and barricades to be used works (detour plans)	-
Annex 4: Code of Conduct	
Annex 5: Public Consultation Notes, Presentation, Invitation Let Sheets	
Annex 6: Complaint Register Form	
Annex 7 Archeological Chance Find Procedures	

List of Tables

Table 2-1 National Applicable Legal Framework 27	7
Table 2-2 National Institutions in relation to REP project	
Table 2-3 The allowable contaminants concentration for wastewater when discharged into	
different bodies	
Table 2-4 Maximum allowable limits for outdoor air pollutants 31	1
Table 2-5 Sound pressure limits according to MoE Decision 52/1, 1996	
Table 2-6 Noise exposure limits	
Table 2-7 Lebanese noise guidelines for different zones (MoE 52/1, 1996)	2
Table 2-8 Comparison of ambient air quality standards between Lebanese and WE	
standards	
Table 2-9 Comparison of allowable noise level standards between Lebanese and WE	3
standards	
Table 2-10 Comparison of allowable wastewater discharge levels standards between	n
Lebanese and WB standards	5
Table 2-11 International Treaties and Conventions in relation to REP	7
Table 2-12 Labors conventions 37	7
Table 3-1 Roads to be rehabilitated within Baalbek Caza	9
Table 3-2American Association of State Highway and Transportation Officials AASHTC)
2018	
Table 3-3 Legend for work station activities	2
Table 3-4 Existing road condition survey – Baalbek R3 Section 1 43	
Table 3-5 Existing road condition survey – Baalbek R3 Section 2 43	3
Table 3-6 Existing road condition survey – Baalbek R3 Section 3 43	
Table 3-7 Existing road condition survey – Baalbek R6b – Section 1 47	7
Table 3-8 Existing road condition survey – Baalbek R6b – Section 2 47	7
Table 3-9 Existing road condition survey – Baalbek R12 50	C
Table 3-10 Contractor's Equipment to be used	2
Table 3-11 Quantities of main materials to be used during the whole period of the	
rehabilitation works	
Table 3-12 Contractor's Personnel	2
Table 4-1 Mean sea level elevations of Baalbek roads 54	4
Table 4-2 Geological outcrops exposed along Baalbek R3 alignment	5
Table 4-3 Legend of the hydrogeology maps (in Annex 1)	8
Table 4-4 Hydrogeology classes passing in Baalbek roads 58	8
Table 4-5 Ambient air quality in $\mu g/m^3$ for Baalbek roads	0
Table 4-6 Main Habitats encountered along Baalbek R3	4
Table 4-7 Main Habitats encountered along Baalbek R6b	5
Table 4-8 Main Habitats encountered along Baalbek R12	5
Table 4-9 Number of Syrians Displaced 68	8
Table 5-1 Emission factors for construction equipment (Ahn, Pan, et.al, 2010)76	5
Table 5-2 Sources of acoustic pollution during road operation	8
Table 5-3 Summary of potential negative environmental impacts during rehabilitation 90	0
Table 5-4 Summary of potential negative environmental impacts during operation	
Table 5-5 Summary of positive environmental impacts during operation	1
Table 5-6 Summary of potential positive and negative social impacts during rehabilitation	n
	2

Table 5-7 Summary of potential positive social impacts during operation	
Table 7-1 Environmental Management Plan in Rehabilitation Phase	
Table 7-2 Environmental and Social Management Plan in Operation Phase	122
Table 7-3 Key performance indicators for the monitoring plan	125
Table 7-4 Environmental Monitoring Plan in Rehabilitation Phase	127
Table 7-5 Environmental and Social Monitoring Plan in Operation Phase	131
Table 8-1 List of Contacted Local NGOs	133
Table 8-2: Consulted International NGOs and their Activities	

List of Figures

Figure 1-1 Lot 6 – Roads Key Plan Drawing (Baalbek roads)	
Figure 3-1 Classification of road segments among Baalbek roads	
Figure 3-2 Work stations with road rehabilitation activities along Baalbek R3 a	U
Figure 3-3 Work stations with road rehabilitation activities along Baalbek R6b a	lignments
Figure 3-4 Work stations with road rehabilitation activities along Baalbek R12	alignment
-	
Figure 4-1 Air quality cells for Baalbek roads	
Figure 4-2 Agricultural lands bordering the Baalbek R3	64
Figure 4-3 Cultivated trees and degraded grasslands bordering Baalbek R6b	65
Figure 4-4 Agriculture poly tunnel greenhouse bordering Baalbek R12	66
Figure 4-5 Residential units and agricultural terraces bordering Baalbek R12	67
Figure 5-1 Alternative roads map for Baalbek Road 3 section 3	
Figure 7-1 Institutional setup	108
Figure 8-1 Schematic illustration of the GRM	

Abbreviations and Acronyms

ATC	Automatic Traffic Count
CDR	Council for Development and Reconstruction
CoC	Code of Conduct
CoM	Council of Ministers
DLIPS	Department of Labour Inspection, Prevention and Safety
EHS	Environment Health and Safety
ESMP	Environmental and Social Management Plan
EIA	Environmental Impact Assessment
EMoP	Environmental Monitoring Plan
ESMF	Environmental and Social Management Framework
EU	European Union
GBV	Gender Based Violence
GDP	Gross Domestic Product
GOL	Government of Lebanon
GRM	Grievance Redress Mechanism
IFC	International Finance Cooperation
IUCN	International Union for Conservation of Nature and Natural Resources
ILO	International Labour Organization
LULC	Land Use Land Cover Map
MoA	Ministry of Agriculture
MOE	Ministry of Environment
MoIM	Ministry of Interior and Municipalities
MoL	Ministry of Labour
MOPH	Ministry of Public Health
MOPWT	Ministry of Public Works and Transportation
MoSA	Ministry of Social Affairs
NGOs	Non-Governmental Organizations
OP	Operational Plan
OHS	Occupational Health and Safety
PAPs	Project Affected Persons
PHS	Public Health and Safety
PIU	Project Implementation Unit
PM	Particulate Matter
REP	Roads and Employment Project
SAP	Safeguards Action Plan
SEA	Sexual Exploitation and Abuse
SH	Sexual Harassment
UNESCO	United Nations Educational, Scientific and Cultural Organization
WB	World Bank
WBG	World Bank Group
WEF	World Economic Forum
WWTP	Waste Water Treatment Plant

EXECUTIVE SUMMARY

Introduction

Lebanon Roads and Employment Project (REP), funded by the World Bank (WB), aims to improve the roads conditions and traffic safety by rehabilitation of road networks in Lebanon, especially in rural lagging regions, and to create job opportunities for displaced Syrians and Lebanese citizens through the labor-intensive works of rehabilitation.

The project works will be executed on the main road network which is under the jurisdiction of the Ministry of Public Works and Transportation (MoPWT). In this context, the Lebanese Council for Development and Reconstruction (CDR) will implement Lebanon REP on behalf of the government/MoPWT.

Considering that the anticipated civil works will result in environmental and social impacts, an Environmental and Social Management Plan (ESMP) shall be prepared under the requirements of OP4.01 that classifies the project as Category B to limit potential implications. Accordingly, TEAM International developed in this report a specific ESMP for Baalbek Caza.

The objective of the ESMP is to identify and assess the potential environmental and social impacts of REP and consult relevant stakeholders to prepare a management plan that includes mitigation measures for the expected social and environmental risks and a monitoring plan, as well as to define responsibilities in the operationalization of the ESMP.

Project Description

The project covers classified roads in 25 Cazas throughout Lebanon with an expected total length of 835 km. Three of the proposed roads fall in Baalbek Caza.

This ESMP is specific to three selected roads for rehabilitation in Baalbek with a total length of 46.0 km:

- Baalbek R3 (Douris- Ain Bourday-Baalbek- Haouch Tall Safiye-Haouch Barada) consists of three sections or alignments that have a combined length of 24.0 km.
 - Section 1 starts at Baalbek descends to reach Haouch Tall Safiye and ends in Haouch Barada
 - Section 2 consists of a short 2.2 km segment in Douris
 - Section 3 starts at Douris passes through Ain Bourday and Baalbek, and then briefly re-enters Douris where it ends
- **Baalbek R12 (Baalbek-Nahle-Younine)** consists of a single alignment with a total length of 17.0 km. It starts at Baalbek passes through Nahle then descends until it ends in Younine.
- **Baalbek R6b (Tamnine Al-Tahta Tamnine Al-Faouqa)** consists of two alignments or sections that have a combined length of 5.0 km.
 - Section 1 starts at Tamnine Al-Tahta then ascends until it briefly enters and ends at Tamnine Al-Faouqa
 - Section 2 consists of a short 1 km segment in Tamnine Al-Faouqa

Road upgrading activities are limited to maintenance, minor construction, as well as to traffic management and regulation. In the case of Baalbek Caza, rehabilitation activities to be performed vary between Baalbek R3, Baalbek R6b and Baalbek R12; depending on the current state of each surveyed road. In summary, activities to be performed in Baalbek Caza include pavement works (complete reconstruction when needed and milling and overlay for roads that are in better condition); improvement and installation of drainage facilities, construction of retaining walls installation of safety barriers, marking and signing, and fixing of lighting poles. Rehabilitation works will involve 199 workers and require a total of 18 months.

Legal Framework

This ESMP was conducted in accordance with the World Bank safeguards and the Lebanese laws and regulations namely Law No. 444 (2002) about Environmental Protection.

Three World Bank safeguards policies apply to Lebanon Road and Employment Project (1) OP 4.01 Environmental Assessment and, (2) OP 4.11 Physical Cultural Resources and (3) OP 4.12 Involuntary Resettlement. The OP 4.01 is triggered as the project could have impacts on the environment due to the rehabilitation of roads infrastructures and associated civil works. Specifically for the Baalbek ESMP, the Work Bank Policy on Physical Cultural Resources (PCR) OP 4.11 has been triggered. The rehabilitation works for Baalbek road R3 section 3 will be executed in the proximity of Baalbek Archeological site which includes two of the largest and grandest Roman temple ruins: the Temple of Bacchus and the Temple of Jupiter. The ESMP provides measures in accordance with the Lebanese regulations and the World Bank Guidelines - OP 4.11 to avoid potential impacts on physical cultural resources. The Contractor must follow the indicated steps in the Archeological Chance Finds Procedure. OP 4.12 was triggered by this project and a Resettlement Policy Framework' was accordingly prepared and disclosed on the CDR website:

https://www.cdr.gov.lb/CDR/media/CDR/StudiesandReports/Roads%20and%20Employment/ <u>RPF.pdf</u>. However, in the case of Baalbek, the design of roads under study did not implicate land acquisition. Accordingly no involuntary resettlement or land acquisition will take place. In other words, the project will be implemented primarily within the existing "right of way" there will be no displaced persons by the project activities (this includes local and Syrian refugees).

Consultation

Consulting with the main stakeholders and ensuring they agree on sensitive issues improves the chances that the project will not be subject to last-minute dispute.

This ESMP was publicly consulted where a public participation meeting was arranged for Baalbek Caza. The public participation meeting was held at the Municipality of Baalbek on Thursday February 27, 2020. The number of attendees was 29 of which 5 were women. During the meeting, attendees were informed about the project objectives, the identified natural, economic, and social resources of importance in the area, the project's possible environmental and social risks, the planned mitigation measures and Grievance Redress Mechanism (GRM).

The concerned municipalities were firstly concerned about the employment issue. According to them, the REP project must prioritize Lebanese workers. More specifically, they warned the Consultant about the Syrian-Lebanese conflicts on job opportunities in the area. In this context, the Consultant explained that this ESMP will recommend the Contractor to hire local labors, with

a fair distribution between Lebanese and Syrians, during all of the project's phases.

Second, local authorities were not satisfied about the selection of roads within the scope of REP. According to them, there are roads that are in greater need for rehabilitation. They asked about the selection process as they were not consulted at the beginning of the project. Further, they requested as well the roads' detailed alignment maps from the Consultant Engineer. In this context, the consultant explained that the Government prioritized roads in Baalbek Caza based on municipalities' official requests beside several technical criteria. Further, the Consultant Engineer promised to send them more detailed maps than the ones shown during the public meeting.

Finally, female attendees (five women) were asked separately about their concerns. The female attendees were mainly concerned regarding their main role in this project and in monitoring any potential law violations by the Contractor during the rehabilitation phase. In particular, they asked about the procedure of sending their complaints in case the Contractor did not abide by the ESMP guidelines. In this context, the consultant and the representative of CDR explained the head of municipalities have a main role to inform people about the project and at a later stage, they have a major role in assisting CDR in monitoring the Contractor during project implementation. Any violation observed must be reported to CDR. Further, the CDR explained that this ESMP includes a GRM to ensure the management of any project-related complaints. This GRM was communicated to the attendees.

As for NGOs Consultation, this ESMP has targeted them according to their position in Lebanon. They consist of two levels as follows: (1) Local: they are specific to each Caza. Their mission is to address different concerns and issues among the local society including social, economic, gender equality, environment, poverty, women empowerment, etc. and (2) International: They are covering the whole country and their consultation will be applied to all the ESMPs of the REP. When the crisis in Syria erupted in early 2011, numerous International NGOs responded to the humanitarian crisis and worked directly with the Syrian in Lebanon by providing aid and responding to their critical situation.

Invited local NGOs include Himaya, Kafa, and Lost, all of which cover Baalbek area. As for international NGOs, ACTED, ANERA, and DRC were invited. Out of all invited NGOs, only Lost and ANERA attended the consultation meeting and expressed their wish to cooperate on this project. DRC suggested to provide guidance in relation to job employment, whereas Lost (a local NGO), notified us that the Contractor must coordinate with them to avoid any possible overlap once the project started as they are working on rehabilitating certain roads in the area.

Baseline assessment

The environmental and social assessment recorded the existing conditions within the project area including physical, biological, and socioeconomic conditions prior the project implementation and operation. Baseline data and field surveys were conducted to describe the status of the following environmental receptors: air quality, water quality, soil quality, geological conditions, climate and meteorology, natural habitats and biodiversity, land-use/land-cover, acoustic environment, cultural resources, and socio-economic conditions (employment opportunities, labor influx, social tensions, labor induced Sexual Exploitation and Abuse (SEA), Sexual Harassment (SH), occupational health and safety).

The geology of the studied roads was investigated for outcropping formations, subsurface stratigraphy, structure (faults, folds, seismic, etc.), hydrogeology (groundwater and sea water intrusions) and hydrology (surface water). Assessments showed that Baalbek roads are not considered highly sensitive in terms of likelihood of groundwater contamination due to the nature of the surface outcrops. However, there are some sensitive locations that need special attention such as the crossing of the road with the Litani River (section 1 of Baalbek R6b) and when roads are in close proximity to springs (Ain Allaq (Baalbek R3 section 1) and Ain Younine (Baalbek R12)).

Air quality is also an essential component in assessing social wellbeing and health status of a community. The study relied on UNDP/MoE project "Air quality assessment in an East Mediterranean country: the case of Lebanon" and showed that the levels of CO, SO₂, O₃, NO₂, and PM₁₀ are within the national limit values (Decision 52/1 dated 1996) confirming that the studied areas for the four roads do not include major air polluting activities.

Regarding natural habitats and biodiversity, given the nature of the project, the direct influence area concerns existing roads. Consequently, a rapid biological assessment has been carried out to draw the ecological profile of the adjacent areas to the concerned roads. The field investigation did not aim for an exhaustive inventory of the biodiversity of the project area but a general overview of present species (mainly flora) and habitats. The assessment showed that Baalbek roads involve a path that is already under anthropogenic influences. The road is mainly bordered by human settlements, agricultural terraces, fallow lands and degraded grasslands.

Despite the importance of Semi-arid Mediterranean grasslands, these systems are generally degraded in the studied area due to land use changes. Special attention is needed during the rehabilitation phase of the project in relation to rivers and groundwater that support the delivery of crucial ecosystem services (e.g. water provisioning, purification of water and its storage in good quality, active biodegradation of anthropogenic contaminants etc.). Sensitive segments lie where section 1 of Baalbek R6b intersects with the Litani River and when the studied roads are in close proximity to springs (Ain Allaq (Baalbek R3 section 1) and Ain Younine (Baalbek R12)).

Finally, a socio-economic survey was conducted in the project area to map the demographic, social, and economic baseline conditions at the level of Baalbek Caza. A set of social indicators were investigated including Baalbek's demographic profile (age and gender distribution), employment and livelihood, the availability of public and private education and health institutions, the global level of education (educational attainment) and standards of public health, access to public utility and community services, land use patterns, archeology and cultural heritage, and impacts of the Syrian crisis. The assessment allowed drawing conclusions regarding the project's potential impacts on the socio-economic conditions of the study area. The majority of the roads in Baalbek Caza are surrounded by agricultural lands. Some segments of Baalbek R3 section 1 and 2, R6b section 1 and R12 are dominantly surrounded by residential areas and other nearby sensitive receptors (schools and places of worship) at a distance of less than 10 m. Additionally, a small segment of Baalbek R3 section 3 (after station 5+020) is adjacent to the archeological site, Baalbek ruins. However, the project is not expected to significantly impact the archeological site, knowing that the proposed rehabilitation activities (from station 5+020 to stations 6+710) are limited to pavement overlay and lighting rehabilitation. Further, it is important to note that access to the archeological site will not be hindered, since the site is accessible through other locations that are far from the roads to be rehabilitated. Traffic will be temporarily diverted and three alternative roads that lead to Baalbek ruins can be used during the rehabilitation period.

Impacts Evaluation

The purpose of this section is to identify and quantify all potential impacts, both adverse and beneficial, of the project on the existing environment during both rehabilitation and operational phases. The assessment studied the impacts of the proposed project on air quality, water quality, soil quality, acoustic environment, visual intrusion, land-use/land- cover and socio-economic impacts.

Regarding the operation phase, the assessment entails the "**Defects Liability Period**' during which the Contractor is responsible for maintenance activities (if needed).

Given that the project aims to upgrade existing roads, the environmental impacts are expected to include dust raised during rehabilitation, increase in noise pollution derived from rehabilitation machinery, degradation of water quality, disruption to traffic movement, potential damage to existing utilities, and disturbance of local biodiversity. During the rehabilitation phase, impacts on air and water quality have been evaluated as direct and irreversible. The rehabilitation phase requires the use of many heavy machinery and equipment which are usually associated with impacts on air quality. Dust and odor emissions are expected to be high during this phase. Moreover, potential impacts on water quality from rehabilitation activities are aligned with accidental spillages and contaminated storm water runoff.

Finally, in addition to the expected temporary disturbance of the natural ecosystems (noise pollution and potential soil and water contamination), direct destruction of vegetation and population might occur if waste (excavated materials) was discharged directly into the roadside shrub-lands and riparian ecosystems. However, given that the concerned roads generally involve paths that are already under anthropogenic influences, the potential impacts of the project on the local biodiversity are expected to be limited due to potential illegal dumping and discharge of wastes into springs and rivers (Litani river, Ain Allaq, and Younine) if the contractor did not abide by the waste management plan, in addition to dust accumulation on nearby agricultural terraces (all Baalbek roads).

Potential social risks related to the project include (1) labor influx (in case the Contractor doesn't recruit labor from the surrounding community) and potential risk of labor induced SH towards female workers and SEA towards women in the surrounding community; (2) Potential risk of child labor; (3) Poor labor conditions; (4) Dissatisfaction with job allocation; (5) Risk of underparticipation or underemployment of women; (6) Nuisance and traffic disturbance as roads under study will not be closed or shutdown, access and traffic will be secured via other alternative routes and means (in particular for Baalbek R3 section 2 and section 3, Baalbek R6b section 1 and Baalbek R12 that are mostly surrounded by residential areas, schools, and places of worship). Further, dust emission excavation, movement, or disturbance of soils during the rehabilitation works has the potential to impact archaeological materials, if present within the project area (possibly near Baalbek World Heritage site, an area of archaeological potential).

Whereas, the potential positive impacts of the project are to create direct and indirect short-term jobs for Lebanese and Syrians living in the surrounding community and enhance the economic development and livelihood opportunities. In addition, the project may positively impact the commercial shops surrounding the roads in Baalbek Caza (mainly Baalbek R3 section 2, R3

section 3, R6b section 1 and R12) by the rehabilitation activities as workers will buy goods from local shops. However, it is to be noted that this a temporary potential positive impact during construction works and not all shops may necessarily benefit from this.

It is important to mention, the community surrounding the roads will not experience economic displacement, for instance, loss of assets or loss of income sources or means of likelihood. Once roads are rehabilitated, the project is expected to improve drainage systems (less runoff water), road safety conditions, reduce traffic congestion, and ultimately enhance livelihood opportunities. On the other hand, the main expected environmental impacts on water and soil could result in from maintenance activities during the "**Defects Liability Period**' (during which the Contractor is responsible for maintenance activities), if activities were not managed properly.

Development of the ESMP

An ESMP is essential to ensure that the identified impacts are maintained within the allowable levels, unanticipated impacts are mitigated at an early stage, and the expected project benefits are realized. Thus, to mitigate the identified impacts/risks, the prepared ESMP for roads in Baalbek Caza was prepared before initiating any civil works. The aim of this ESMP is to assist in the systematic and prompt recognition of problems, encouraging effective actions to correct them and ultimately achieve the goal of good environmental and social performance. A sound understanding of environmental priorities and policies, properly managing the project, acknowledging the regulatory requirements and keeping updated operational information are fundamental to ensure the effective and satisfactory environmental performance.

A proper management plan was provided for specific concerns regarding the roads in Baalbek, as shown in the conducted environmental and social assessment. The plan includes measures and equipment to control exhaust emissions, dust and odor emissions, and soil manipulation activities during the rehabilitation phase. Moreover, proper measures and guidelines on the control of accidental spills of construction material were provided to prevent soil contamination. Any accidental spillage of wastewater onto open ground can easily infiltrate the karstic limestone and is highly likely to pollute water present in the subsurface.

Although the proposed rehabilitation activities (from station 5+020 to stations 6+710) for Baalbek R3 section 3, which is located near a Baalbek archeological site, are limited to pavement overlay and lighting rehabilitation, this ESMP provides procedures to be followed by the Contractor whenever new archaeological remains are encountered to ensure the protection of cultural heritage (i.e. standard provisions). A chance-find procedure was developed to address the possibility of archaeological deposits becoming exposed during ground altering activities within the project area and to provide protocols to follow in the case of a chance archaeological find to ensure that discoveries are documented and protected as required. It is recommended that due to the archaeological potential of the area, all on site personnel and contractors be informed of the Archaeological Chance Find Procedure and have access to a copy while on site. This includes a close coordination between the Contractor and the Directorate General of Antiquities if needed for Baalbek R3 section 3.

Regarding biodiversity, recommendations are provided to guide the project Contractor in reducing the negative impacts on natural habitats and biodiversity. Mitigation actions suggested in this ESMP include recommendations regarding rehabilitation work and solid waste management in order to avoid degrading the sites or disturbing the local fauna. Although the

concerned roads are mainly under anthropogenic influences, Contractor s must be careful during the rehabilitation work so that the direct impacts (direct destruction) on ecosystems and associated fauna would be minimal. Waste management plan must be adopted to avoid soil and water contamination that could have irreversible impacts on biodiversity. In other words, no wastes, including rehabilitation debris, should be dumped into the natural habitat (e.g. streams and river encountered in Baalbek Caza along the studied roads).

As for the diversions and detours, exact locations and distances of detours will be set by the site engineer, later during the rehabilitation phase. Accordingly, general precautionary measures are recommended to be considered when selecting the detour. It is important to note that the project will not use or rent land for the purpose of diversions.

The social risks of this project can be mitigated through periodic monitoring of labor conditions, specific required clauses within contracts that aim to protect workers, and the Code of Conduct (CoC) for Gender Based Violence (GBV) issues. This ESMP guides the Contractor (1) to preferably hire local workers, (2) not to hire individuals below the legal working age in accordance with the labor law of Lebanon, and (3) to ensure proper compliance and implementation of the CoC. Similarly, close coordination with the affected municipalities is recommended in relation to road obstruction issues. In addition, a robust GRM must be clearly communicated to all project-affected persons before and during project implementation.

Further, the ESMP generated key project indicators to monitor project implementation success. It is designed to guarantee effectiveness in the measurement of major project outcomes and outputs based on measurable indicators. The risk of environmental and social impacts can be monitored (e.g. monitoring of solid waste disposal and wastewater discharge, monitoring of underage labor, and monitoring of worker behaviors during the rehabilitation work.). Project monitoring will be undertaken by the implementing agency (CDR) to ensure the project is being implemented in line with the proposed objectives and is on track to achieve expected results. Project progress reports will be prepared by CDR and submitted to the WB for review.

Finally, a multi-layer GRM was established for the concerned roads in Baalbek Caza. GRM will ensure that any complaint is identified and handled properly and within specified timeline.

Conclusion

Assessments showed that the proposed project has potential implications, both adverse and beneficial, on the concerned environmental and social issues. In this context, the Contractor shall be committed to putting in place several measures to mitigate the negative environmental, safety, health, and social impacts associated with the development cycle of the project, adhering to WB social and environmental standards and policies.

ملخص تنفيذي

مقدمة

يهدف مشروع الطرق والعمالة في لبنان الممول من البنك الدولي إلى تحسين أحوال الطرق والسلامة المرورية من خلال إعادة تأهيل شبكة الطرق في لبنان، وخاصة في المناطق الريفية النائية، كما ويهدف إلى خلق فرص عمل للمواطنين اللبنانيين والنازحين السوريين من خلال مشاركة العمالة في أعمال إعادة التأهيل.

سيتم تنفيذ أعمال المشروع ضمن شبكة الطرق الرئيسية الخاضعة لسلطة وزارة الأشغال العامة والنقل. في هذا السياق، سينفّذ مجلس الإنماء والإعمار المشروع بالنيابة عن الحكومة / وزارة الأشغال العام والنقل.

تجدر الإشارة إلى أن الأعمال المتوقعة قد تؤدي إلى آثار بيئية واجتماعية سلبية مرافقة لأعمال التنفيذ، وعليه وجب إعداد خطة إدارة بيئية واجتماعية وفقًا لمتطلبات سياسة العمليات في البنك الدولي رقم (OP4.01)، والتي تصنف المشروع على أنه الفئة B وذلك من أجل الحد من التداعيات الممكن حدوثها وتخفيف الأثار السلبية وتطوير الأثار الإيجابية. وبناءً على ذلك، طورت شركة TEAM International في هذا التقرير خطة إدارة بيئية واجتماعية مخصصة لتأهيل الطرقات صنات الم

إن الهدف من خطة الإدارة البيئية والاجتماعية هو تحديد وتقييم التأثيرات البيئية والاجتماعية المحتملة لـلمشروع والتباحث مع الأطراف المعنيين لإعداد خطة إدارة تتضمن تدابير وسبل التخفيف من المخاطر الاجتماعية والبيئية المتوقعة، كما وتطوير خطة رصد ومراقبة، بالإضافة إلى تحديد المسؤوليات في تفعيل خطة الإدارة البيئية والاجتماعية.

وصف المشروع

يشمل المشروع الطرق المصنفة في ٢٥ قضاء في جميع أنحاء لبنان بطول إجمالي يصل إلى حوالي ٨٣٥ كم تقريباً، بحيث يوجد طريقين مقترحة في قضاء بعلبك.

تم تطوير خطة الإدارة البيئية والاجتماعية مخصصة لأعمال التأهيل ضمن هذه الطريق في قضاء بعلبك بطول إجمالي يصل إلى حوالي ٤٦ كم تقربيا، مقسمة على الشكل التالي:

- طريق بعلبك المسمى (R3): يتكون الطريق من ثلاثة أقسام ويمتد بطول إجمالي يبلغ ٢٤ كم، وهو عبارة عن الأقسام التالية:
 - · الْقسم الأول يبدأ في بعلبك ويمر عبر حوش تل صافي وينتهي في حوش برده.
 - القسم الثاني يتكون من ٢,٢ كم في دورس.
 - القسم الثالث يبدأ في دورس ويمر عبر عين بورضاي وبعلبك ويعود وينتهى في دورس
- طريق بعلبك المسمى (R12): يمتد الطريق من قسم واحد بطول إجمالي يبلغ ١٧ كم، بحيث يبدأ في بعلبك ويمر عبر نحلة وينتهي في يونين.
- طريق بعلبك المسمى (R6b): يتكون الطريق من قسمين ويمتد بطول إجمالي يبلغ ٥ كم، وهو عبارة عن
 الأقسام التالية:
 - القسم الأول يبدأ في تمنين التحتا وينتهى في تمنين الفوقا.
 - القسم الثاني يتكون من أكم في تمنين ألفوقًا.

تقتصر أنشطة تطوير الطرق على الصيانة والإنشاءات الصغيرة وكذلك إدارة وتنظيم حركة المرور. في حالة قضاء بعلبك ، تتنوع أنشطة إعادة التأهيل بين بعلبك R3 ، بعلبك R6b ، بعلبك R12 ؛ اعتمادًا على الحالة الحالية لكل طريق تم مسحه. باختصار، بحيث تشمل الأنشطة التي يتعين القيام بها في قضاء بعلبك أعمال الرصف الإسفلتي (على مثال رصف كامل الطريق عند الحاجة وإزالت الأسفلت القديم) ؛ أعمال الإنارة (إعادة تأهيل أعمدة الإضاءة وتوفير أعمدة جديدة عند الحاجة)، وتحسين وتركيب مجاري الصرف الصحي، وبناء الجدران الدعم، وتركيب حواجز الأمان، ووضع العلامات وإشارة المرور. سوف توفر أعمال إعادة التأهيل فرص عمل لحوالي ١٩٩ عاملاً وسوف تتطلب حوالي ١٨ شهراً لإنهاء الأعمال.

الإطر القانونية

تم إجراء خطة الإدارة البيئية والاجتماعية هذه وفقًا لإجراءات وسياسات البنك الدولي والقوانين واللوائح اللبنانية وهي القانون رقم ٤٤٤ (٢٠٠٢) بشأن حماية البيئة.

> تنطبق ثلاث سياسات وقائية للبنك الدولي على مشروع الطرق والتوظيف في لبنان وهي التالية: (١) OP 4.01 التقييم البيئي (٢) OP 4.11 الموارد الثقافية المادية (٣) OP 4.12 إعادة التوطين غير الطوعي.

تم تفعيل سياسة العمليات OP 4.01 حيث يمكن أن يكون للمشروع تأثيرات على البيئة بسبب إعادة تأهيل البنى التحتية للطرق والأعمال المدنية المرتبطة بها. على وجه التحديد بالنسبة لخطة الإدارة البيئية والاجتماعية بعلبك ، تم تفعيل سياسة بنك العمل بشأن الموارد الثقافية المادية OP 4.11 (PCR). سيتم تنفيذ أعمال إعادة تأهيل طريق بعلبك R3 المقطع ٣ بالقرب من موقع بعلبك الأثري الذي يضم اثنتين من أكبر وأكبر آثار المعابد الرومانية: معبد باخوس ومعبد جوبيتر. توفر خطة الإدارة البيئية والاجتماعية تدابير تتوافق مع اللوائح اللبنانية وإرشادات البنك الدولي - سياسة العمليات ٤,١١ لتجنب الآثار المحتملة على الموارد الثقافية المادية. يجب على المقاول البنانية وإرشادات البنك الدولي - سياسة العمليات ٤,١١ لتجنب الآثار المحتملة على والاجتماعية تدابير تتوافق مع اللوائح اللبنانية وإرشادات البنك الدولي - سياسة العمليات ٤,١١ لتجنب الآثار المحتملة على والاجتماعية المادية. يجب على المقاول اتباع الخطوات الموضحة في إجراء اكتشافات الصدفة الأثرية. تم تشغيل OP 4.12 بواسطة هذا المشروع وتم إعداد إطار سياسة إعادة التوطين وفقًا لذلك وتم الكشف عنه على موقع مجلس الإنماء والإعمار: 20Employment/R^{*}20and^{*}.https://www.cdr.gov.lb/CDR/media/CDR/StudiesandReports/Roads .PF.pdf

ومع ذلك ، فإنه في حالة بعلبك ، فإن تصميم الطرق قيد الدراسة لا ينطوي على الاستحواذ على الأراضي ولن تتم إعادة توطين قسري أو حيازة أرض. بمعنى آخر، سيتم تنفيذ المشروع في المقام الأول ضمن "حق المرور" الحالي ولن يكون هناك أي نازحين بسبب أنشطة المشروع (وهذا يشمل اللاجئين المحليين والسوريين).

إجتماعات المشاركة العامة

إن الهدف الرئيسي للتشاور مع أصحاب العلاقة المعنيين هو التأكد من مدى موافقتهم على القضايا الحساسة لأجل تحسين فرص عدم تعرض للمشروع وخلق نزاعات تؤدي لتوقفة و/او إلغائه.

تمت مشاركة خطة الإدارة البيئية والاجتماعية هذه علنًا بحيث تم ترتيب اجتماع للمشاركة العامة في قضاء بعلبك. و عقد اجتماع المشاركة العامة في قضاء بعلبك. و عقد اجتماع المشاركة العامة في بلدية بعلبك يوم الخميس ٢٧ شباط ٢٠٢٠ وبلغ عدد الحاضرين ٢٩ من بينهم ٥ نساء. خلال الاجتماع ، تم إبلاغ الحضور بأهداف المشروع ، والموارد الطبيعية والاقتصادية والاجتماعية المحددة ذات الأهمية في المنطقة ، والمخاطر تم إبلاغ الحضور بأهداف المشروع ، والموارد الطبيعية والاقتصادية والاجتماعية المحددة ذات الأهمية من المنطقة ، والمخاطر الربية والاجتماعية والمنابعة من المينية والاجتماعية المحتملة للمشروع ، وتدابير التخفيف المخطط لها وآلية معالجة المخالم (GRM).

اهتمت البلديات المعنية أولاً بقضية التشغيل، إذ طلبت أن يعطي مشروع إعادة التأهيل الأولوية للعمال اللبنانيين. وبشكل أكثر تحديدًا ، حذروا من إمكانية نشوء نزاعات بين الاجئيين السوريين والمواطنين اللبنانية بشأن فرص العمل في المنطقة. في هذا السياق ، أوضح الإستشاري أن خطة الإدارة البيئية والاجتماعية هذه ستوصي المقاول بتوظيف عمال محليين ، مع توزيع عادل بين اللبنانيين والسوريين واللبنانيين وستوطيف المقاول بتوظيف عمال محليين ، مع توزيع عادل السياق ، أوضح الإستشاري أن خطة الإدارة البيئية والاجتماعية هذه ستوصي المقاول بتوظيف عمال محليين ، مع توزيع عادل بين اللبنانيين والسوريين واللبنانيين والسوريين والسوريين والمواطنين اللبنانية بشأن فرص العمل في المنطقة. في هذا السياق ، أوضح الإستشاري أن خطة الإدارة البيئية والاجتماعية هذه ستوصي المقاول بتوظيف عمال محليين ، مع توزيع عادل بين اللبنانيين والسوريين خلال جميع مراحل المشروع.

ثانيًا ، لم تكن السلطات المحلية راضية عن اختيار الطرق ضمن نطاق REP، إذ أبدوا الرأي بإن هناك طرق بحاجة أكبر إلى إعادة التأهيل. كما وسألوا عن عملية الاختيار حيث لم يتم استشارتهم في بداية المشروع، وطلبوا أيضًا الخرائط التفصيلية للطرق من المهندس الاستشاري. وفي هذا السياق أوضح الإستشاري أن الحكومة أعطت الأولوية للطرق في قضاء بعلبك بناءً على طلبات البلديات الرسمية إلى جانب عدة معايير فنية. كما، وعد المهندس الاستشاري بإرسال خرائط أكثر تفصيلاً من نلك التي ظهرت خلال الاجتماع العام.

أخيرًا ، تم سؤال الحاضرات (خمس نساء) بشكل منفصل عن مخاوفهن. كانت الحاضرات قلقات بشكل رئيسي فيما يتعلق بدور هن الرئيسي في هذا المشروع وفي مراقبة أي انتهاكات محتملة للقانون من قبل المقاول خلال مرحلة إعادة التأهيل. على وجه الخصوص ، سألوا عن إجراءات إرسال شكاواهم في حالة عدم التزام المقاول بإرشادات ESMP. في هذا السياق أوضح الإستشاري وممثل مجلس الإنماء والإعمار أن رؤساء البلديات لهم دور رئيسي في إطلاع الناس على المشروع وفي مرحلة لأحقة في مساعدة مجلس الإنماء والإعمار على مراقبة المقاول أثناء تنفيذ المشروع. يجب إبلاغ مجلس الإنماء والإعمار بأي انتهاك يتم ملاحظتها. كما وأوضح ممثل مجلس الإنماء والإعمار أن خطة الإدارة المقاول البيئية والاجتماعية تتضمن آلية معالجة Republic of Lebanon - Council for Development and Reconstruction Team International- Engineering & Management Consultants

المظالم لضمان إدارة أي شكاوى متعلقة بالمشروع. وقد م إطلاع الحضور على هذه الآلية.

أما بالنسبة لاستشارات المنظمات غير الحكومية ، فقد استهدفتهم خطة الإدارة البيئية والاجتماعية بحسب موقعهم في لبنان. وهي تتكون من مستويين على النحو التالي: (١) محلي: خاص بكل قضاء. مهمتهم هي معالجة الاهتمامات والقضايا المختلفة بين المجتمع المحلي بما في ذلك الاجتماعية ، والاقتصادية ، والمساواة بين الجنسين ، والبيئة ، والفقر ، وتمكين المرأة ، وما إلى ذلك. (٢) دولي: يغطي لبنان بأكمله وسيتم تطبيق استشاراتهم على الجميع خطط الإدارة البيئية والاجتماعية الخاصة بالتقرير. عندما اندلعت الأزمة في سوريا في أوائل عام ٢٠١١ ، استجابت العديد من المنظمات غير الحكومية الدولية للأزمة الإنسانية وعملت مباشرة مع السوريين في لبنان من خلال تقديم المساعدة والاستجابة لحالتهم المرحمة الحرمية.

تشمل المنظمات غير الحكومية المحلية المدعوة "حماية" و "كفى" و "lost" ، وجميعها تغطي منطقة بعلبك. أما بالنسبة للمنظمات غير الحكومية الدولية ، فقد تمت دعوة ACTED و ANERA و DRC. من بين جميع المنظمات غير الحكومية المدعوة ، حضر الاجتماع التشاوري Lost و ANERA فقط وأعربا عن ر غبتهما في التعاون في هذا المشروع. اقترح DRC تقديم إرشادات فيما يتعلق بالتوظيف ، في حين أخطرتنا Lost (منظمة غير حكومية محلية) أنه يجب على المقاول التنسيق معهم لتجنب أي تداخل محتمل بمجرد بدء المشروع حيث أنهم يعملون على إعادة تأهيل بعض الطرق في المنطقة.

وصف البيئة المحيطة بالمشروع

تمت دراسة البيئة الفيزيائية والكيميائية والبيولوجية والاجتماعية والاقتصادية ضمن منطقة المشروع في الوضع الحالي وقبل تنفيذ المشروع. إذ قام فريق العمل بجمع البيانات الأساسية وإجراء المسح الميداني للعناصر البيئية التالية: جودة الهواء وجودة المياه وجودة التربة والظروف الجيولوجية ووضع المناخ والأرصاد الجوية والموائل الطبيعية والتنوع البيولوجي واستخدام الأراضي / الغطاء الأرضي ونسبة الضوضاء والموارد الثقافية والظروف الاجتماعية الاقتصادية (فرص العمل وتوفر اليد العاملة والمشاكل الاجتماعية والاستغلال و/أو الانتهاك الجنسيين الناجمين عن العمل والتحرش الجنسي والسحة والسلامة المهنية).

أظهرت الدراسة أن الوضع الجيولوجي ضمن الطرق المقترحة لناحية الطبقات الصخرية المتكشفة والطبقات الجوفية و والتكوينات التكتونية (فوالق ، طيات ، الوضع الزلزالي ، إلخ) ، الهيدروجيولوجيا (المياه الجوفية ومياه البحر) والهيدرولوجيا (المياه السطحية والأنهر). أن طرق بعلبك لا تعتبر شديدة الحساسية من حيث احتمالية تلوث المياه الجوفية بسبب طبيعة النتوءات السطحية، ولكن هناك بعض المواقع الحساسة التي تحتاج إلى اهتمام خاص مثل عبور الطريق مع نهر الليطاني (القسم ١ من بعلبك R6b) وعندما تكون الطرق قريبة من الينابيع (عين علاق (بعلبك R3 قسم ١) و عين يونين (بعلبك R12)).

تعد جودة الهواء أيضًا عنصرًا أساسيًا في تقييم الرفاهية الاجتماعية والحالة الصحية للمجتمع. وقد اعتمدت الدراسة على مشروع برنامج الأمم المتحدة الإنمائي / وزارة البيئة "تقييم جودة الهواء في بلد شرق البحر الأبيض المتوسط: حالة لبنان" وأظهرت أن مستويات ثاني أكسيد الكربون وثاني أكسيد الكبريت وثاني أكسيد الكبريت وأكسيد النيتروجين وأكسيد النيتروجين و 9M10 تقع ضمن قيم الحدود الوطنية (القرار ١/٥٢ بتاريخ ١٩٩٦ م) مؤكداً أن المناطق المدروسة للطرق الأربعة لا تحتوي على أنشطة ملوثة للهواء.

فيما يتعلق بالموائل الطبيعية والتنوع البيولوجي، ونظرًا لطبيعة المشروع، فإن منطقة التأثير المباشر تتعلق بالطرق الحالية. وبالتالي ، تم إجراء تقييم بيولوجي سريع لرسم الصورة البيئية للمناطق المجاورة للطرق المعنية لتقييم الموائل والأنواع المعرضة لخطر إضافي من المشروع المقترح. لم يهدف البحث الميداني إلى إجراء جرد شامل للتنوع البيولوجي لمنطقة المشروع ولكن يهدف إلى نظرة عامة على الأنواع الحالية (النباتات بشكل أساسي) والموائل. وتبين بأن طرق بعلبك تشتمل على مسار خاضع بالفعل لتأثيرات بشرية، إذ يحد الطريق أساساً المستوطنات البشرية والمدرجات الزراعية والأراضي البور والأراضي العشبية المتدهورة.

على الرغم من أهمية الأراضي العشبية المتوسطية شبه القاحلة ، فإن هذه الأنظمة تتدهور بشكل عام في المنطقة المدروسة بسبب التغيرات في استخدام الأراضي. هناك حاجة إلى اهتمام خاص خلال مرحلة إعادة تأهيل المشروع فيما يتعلق بالأنهار والمياه الجوفية التي تدعم تقديم خدمات النظم البيئية الحيوية (مثل توفير المياه ، وتنقية المياه وتخزينها بجودة جيدة ، والتحلل البيولوجي النشط للملوثات البشرية ... إلخ). . تقع الأجزاء الحساسة حيث يتقاطع القسم ١ من بعلبك R6b مع نهر الليطاني وعندما تكون الطرق المدروسة قريبة من الينابيع (عين علق (بعلبك قسم ١) وعين يونين (بعلبك R1)). أخيرًا ، تم إجراء تقييم اجتماعي اقتصادي في منطقة المشروع لرسم خريطة للظروف الأساسية الديمو غرافية والاجتماعية والاقتصادية على مستوى قضاء بعلبك. وتم التحقيق في مجموعة من المؤشرات الاجتماعية بما في ذلك التوظيف وسبل العيش في بعلبك وتوافر مؤسسات التعليم والصحة العامة والخاصة والوصول إلى المرافق العامة والخدمات المجتمعية وأنماط استخدام الأراضي وتأثيرات الأزمة السورية.

تم استخلاص النتائج من هذا لاالتقييم فيما يتعلق بالتأثيرات المحتملة للمشروع على الظروف الاجتماعية والاقتصادية لمنطقة الدراسة، بحيث وجد بأن غالبية الطرق في قضاء بعلبك محاطة بالأراضي الزراعية وبعض أجزاء بعلبك R3 القسم ۱ و ۲، R6b القسم ۱ و R12 محاطة بشكل كبير بالمناطق السكنية وغيرها من المستقبلات الحساسة القريبة (المدارس ودور العبادة) على مسافة أقل من ۱۰ أمتار.

بالإضافة إلى ذلك ، يوجد جزء صغير من طريق بعلبك R3 قسم ٣ (بعد محطة ٥ + ٢٠) يمر بجوار الموقع الأثري ، أطلال بعلبك. ومع ذلك ، ليس من المتوقع أن يؤثر المشروع بشكل كبير على الموقع الأثري ، مع العلم أن أنشطة إعادة التأهيل المقترحة (من المحطة ٥ + ٢٠٠ إلى المحطات ٢ + ٢٠) تقتصر على تغطية الرصيف وإعادة تأهيل الإضاءة فقط. كما، ومن المهم ملاحظة أنه لن يتم إعاقة الوصول إلى الموقع الأثري ، كونه يمكن الوصول إلى الموقع من خلال مواقع أخرى بعيدة عن الطرق المراد إعادة تأهيلها. سيتم تحويل حركة المرور بشكل مؤقت ويمكن استخدام ثلاث طرق بديلة تؤدي إلى آثار بعلبك خلال فترة إعادة التأهيل.

وصف الأثار المحتملة للمشروع

إن الهدف من هذا القسم هو تحديد وتقدير جميع الآثار المحتملة، السلبية والإيجابية للمشروع على الوضع البيئي خلال مرحلتي إعادة التأهيل والتشغيل. ولذلك تم دراسة تقييم آثار المشروع المقترح على جودة الهواء وجودة المياه وجودة التربة وجودة الهواء ونسبة الضوضاء والتلوث النظري واستخدام الأراضي / الغطاء الأرضى والآثار الاجتماعية والاقتصادية.

فيما يتعلق بمرحلة التشغيل ، يستلزم التقييم "فترة الضمان" التي يتحمل خلالها المقاول مسؤولية أنشطة الصيانة.

كون المشروع يهدف بشكل أساسي إلى تحديث الطرق القائمة، فمن المتوقع أن تشمل الأثار البيئية الغبار الناتج أثناء أعمال إعادة التأهيل وزيادة التلوث الضوضائي الناتج عن آلات البناء وتدهور جودة المياه وتعطيل حركة المرور والحركة السياحية والأضرار المحتملة للمرافق القائمة واضطراب التنوع البيولوجي.

و عليه فإنه تم تقييم الآثار خلال مرحلة إعادة التأهيل على جودة الهواء والمياه على أنها مباشرة ولا رجعة فيها. تتطلب مرحلة إعادة التأهيل استخدام العديد من الآلات والمعدات الثقيلة التي ترتبط عادةً بالتأثيرات على جودة الهواء. من المتوقع أن تكون انبعاثات الغبار والروائح عالية خلال هذه المرحلة. أما الآثار المحتملة على جودة المياه من أنشطة إعادة التأهيل فهي مرتبطة بحدوث تسرب ملوثات عرضية وعند جريان المياه السطحية.

أخيرًا ، بالإضافة إلى الاضطراب المؤقت المتوقع للنظم البيئية الطبيعية (التلوث الضوضائي واحتمال تلوث التربة والمياه) ، قد يحدث تدمير مباشر للنباتات والمواقع السكانية إذا تم تصريف النفايات (المواد المحفورة) مباشرة في النظم البيئية على جانب الطريق. ومع ذلك ، ونظرًا لأن الطرق المعنية تشتمل بشكل عام على مسارات تخضع بالفعل لتأثيرات بشرية ، فمن المتوقع أن تكون الآثار المحتملة للمشروع على التنوع البيولوجي المحلي محدودة بسبب الإغراق غير القانوني المحتمل وتصريف النفايات في الينابيع والأنهار (نهر الليطاني ، عين. العلاق ويونين) إذا لم يلتزم المقاول بخطة إدارة النفايات ، بالإضافة إلى تراكم الغبار على المدرجات الزراعية المجاورة (جميع طرق بعلبك).

تشمل المخاطر الاجتماعية المحتملة المتعلقة بالمشروع:

(1) تدفق اليد العاملة (في حالة عدم توظيف المقاول للعمالة من المجتمع المحيط بها) والمخاطر المحتملة تجاه العاملات من النساء في المجتمع المحيط (بسبب قرب السكان والمدارس من الطرق المراد إصلاحها) ؛ (٢) الخطر المحتمل لعمل الأطفال ؛ (٣) ظروف العمل السيئة ؛ (٤) عدم الرضا عن تخصيص الوظائف ؛ (٥) خطر نقص مشاركة المرأة أو قلة تقدير دور (٣) ظروف العمل السيئة ؛ (٤) عدم الرضا عن تخصيص الوظائف ؛ (٥) خطر نقص مشاركة المرأة أو قلة تقدير دور النساء ؛ (٣) الزوعاج بشكل عام وإضطراب المرور، نظرًا لأن الطرق قيد الدراسة لن يتم إغلاقها أو إغلاقها إلا أنه وسوف النساء ؛ (٦) الزوعاج بشكل عام وإضطراب المرور، نظرًا لأن الطرق قيد الدراسة لن يتم إغلاقها أو إغلاقها إلا أنه وسوف يتم تأمين الوصول وحركة المرور عبر طرق ووسائل بديلة أخرى (لا سيما بالنسبة لبعلبك R3 القسم ٢ والنعار بها هي العالم واضطراب المرام وسائل بديلة أخرى الا سيما بالنسبة لبعلبك R3

التربة أثناء أعمال إعادة التأهيل يمكن أن يؤثر على المواد الأثرية ، إذا كانت موجودة داخل منطقة المشروع (ربما بالقرب من موقع التراث العالمي في بعلبك ، وهي منطقة ذات إمكانات أثرية).

أما من الناحية الإيجابية فإنه من المتوقع أن تتمثل في خلق وظائف قصيرة الأجل مباشرة وغير مباشرة للبنانيين والسوريين الذين يعيشون في المجتمع المحيط وتعزيز التنمية الاقتصادية وفرص كسب العيش. بالإضافة إلى ذلك ، قد يؤثر المشروع بشكل إيجابي على المحلات التجارية المحيطة بالطرق في قضاء بعلبك (بشكل رئيسي بعلبك R3 القسم ۲ ، R3 القسم ۳ ، R6b القسم ۱ و R12) من خلال أنشطة إعادة التأهيل حيث سيشتري العمال البضائع من المتاجر المحلية. كما، وتجدر الإشارة إلى أن هذا الأثر الإيجابي هو مؤقت محتمل أثناء أعمال البناء وليس بالضرورة أن تستفيد كل المحلات من ذلك.

من المهم الإشارة إلى أن المجتمع المحيط بالطرق لن يعاني من أزمة اقتصادية ، على سبيل المثال ، فقدان الأصول أو فقدان مصادر الدخل أو وسائل الاحتمال.

بمجرد إتمام أعمال التأهيل، فإنه من المتوقع أن يؤدي المشروع إلى تحسين ظروف السلامة على الطرق والحد من حوادث المرور وازدحام المرور وفي نهاية المطاف تعزيز فرص كسب العيش. من ناحية أخرى ، يمكن أن تنتج الآثار البيئية المتوقعة الرئيسية على المياه والتربة من أنشطة الصيانة خلال "فترة الضمان" التي يتحمل خلالها المقاول مسؤولية أنشطة الصيانة إذا لم تتم إدارتها بشكل صحيح.

خطة الإدارة البيئية

تعتبر خطة الإدارة البيئية والاجتماعية ضرورية لضمان الحفاظ على التأثيرات المحددة ضمن المستويات المسموح بها وتخفيف الآثار السلبية غير المتوقعة في مرحلة مبكرة وتحقيق فوائد المشروع المتوقعة. وبالتالي فإنه من أجل التخفيف من الآثار السلبية و/أو المخاطر المحددة، فقد تم إعداد خطة الإدارة البيئية والاجتماعية لطرق قضاء بعلبك قبل البدأ الشروع في أي أعمال مدانية. إن الهدف من خطة الإدارة البيئية والاجتماعية هو المساعدة في التعرف السريع على المشكلات وتشجيع الإجراءات الفعالة لتصحيحها وتحقيق الهدف من تطبيق الخطة البيئية والاجتماعية لطرق قضاء بعلبك قبل البدأ الشروع في أي أعمال مدانية. وإدارة المشروع بشكل صحيح وتحديد المتطلبات التنظيمية وتحديث المعلومات المتعلقة بقترة التشريع على على المشكلات و الإدارة المشروع بشكل صحيح وتحديد المتطلبات التنظيمية وتحديث المعلومات المتعلقة بفترة التشغيل هي أمور أساسية لضمان الأداء البيئي الفعال والمرضي.

قد تم توفير خطة إدارة مناسبة لمتطلبات محددة ضمن مشروع طرق بعلبك الموضحة في التقييم البيئي والاجتماعي الذي تم إجراؤه. تتضمن الخطة تدابير ومعدات للتحكم في انبعاثات العوادم وانبعاثات الغبار والروائح وأنشطة معالجة التربة خلال مرحلة إعادة التأهيل. علاوة على ذلك، تم توفير التدابير والمبادئ التوجيهية المناسبة بشأن التحكم في التسرب العرضي لمواد البناء لمنع تلوث التربة. يمكن لأي تسرب عرضي لمياه الصرف الصحي على أرض مفتوحة أن يتسلل بسهولة إلى التكوين الكارستي ومن المرجح بشدة أن يلوث المياه الموجودة في باطن الأرض.

على الرغم من أن أنشطة إعادة التأهيل المقترحة (من المحطة ٥ + ٢٠ إلى المحطات ٢ + ٢١) لبعلبك R3 القسم ٢ ، والتي تقع بالقرب من موقع أثري بعلبك ، تقتصر على إنشاء الرصيف وإعادة تأهيل الإضاءة ، فإن خطة الإدارة البيئية والاجتماعية توفر الإجراءات التي يجب اتباعها من قبل المقاول عند العثور على بقايا أثرية جديدة لضمان حماية التراث الثقافي (أي الأحكام القياسية). تم تطوير إجراء للعثور على فرصة لمعالجة إمكانية تعرض الرواسب الأثرية خلال أنشطة تغيير الأرض داخل منطقة المشروع ولتوفير البروتوكولات التي يجب اتباعها في حالة العثور على الأثرية لمنات الثرية خلال أنشطة تغيير الكتشافات وحمايتها على النحو المطلوب. من المستحسن أنه نظرًا للإمكانات الأثرية للمنطقة أن يتم إبلاغ جميع الموظفين والمقاولين في الموقع بإجراء البحث عن فرصة أثرية والحصول على نسخة أثناء التواجد في الموقع. وهذا يشمل تنسيقًا وثيقًا

فيما يتعلق بالتنوع البيولوجي ، يتم تقديم التوصيات لتوجيه مقاول المشروع في الحد من الآثار السلبية على الموائل الطبيعية والتنوع البيولوجي. تضمنت إجراءات التخفيف المقترحة في خطة الإدارة البيئية والاجتماعية توصيات بشأن أعمال إعادة التأهيل والجداول الزمنية وإدارة النفايات الصلبة لتجنب تدهور المواقع أو إزعاج الحيوانات المحلية. يجب أن يلتزم المقاولون بالحذر أثناء أعمال إعادة التأهيل حتى تكون الأثار المباشرة على الأنظمة البيئية والحيوانات المرتبطة بها ضئيلة. يجب اعتماد خطة إدارة النفايات لتجنب تلوث التربة والمياه التي يمكن أن يكون لها آثار لا رجعة فيها على التنوع علي ويشكل أخص، لا يجب إلقاء بقايا حفريات في الموائل الطبيعية (مثل الجداول المائية والقنوات المائية في قضاء بعليك على طول الطرق المؤهله). بالنسبة للتحويلات والالتفافات ، سيتم تحديد المواقع والمسافات الدقيقة للالتفافات من قبل مهندس الموقع ، في وقت لاحق أثناء مرحلة إعادة التأهيل. وفقًا لذلك ، يوصى باتخاذ الإجراءات الاحترازية العامة عند اختيار الالتفاف، مع الأخذ بالإعتبار بأن المشروع لن يستخدم أو يؤجر الأرض لغرض التحويل.

يمكن التخفيف من المخاطر الاجتماعية لهذا المشروع من خلال المراقبة الدورية لظروف العمل والبنود المحددة المطلوبة ضمن العقود لحماية العمالة وتجنب العنف القائم على نوع الجنس . توجد الخطة القواعد السلوكية البيئية والاجتماعية للمقاول على النحو التالي:

(١) الأفضل تو ظيف عمال محليين ، (٢) عدم توظيف أفراد دون سن العمل القانوني وفقًا لقانون العمل في لبنان (٣) ضمان الامتثال والتنفيذ المناسبين لقواعد السلوك وبالمثل ، يوصى بالتنسيق الوثيق مع البلديات المتضررة فيما يتعلق بقضايا عرقلة الطرق. بالإضافة إلى ذلك ، يجب إبلاغ آلية معالجة المظالم بوضوح لجميع الأشخاص المتأثرين بالمشروع أثناء تنفيذ المشروع وقله.

علاوة على ذلك، أنتجت خطة الإدارة البيئية والاجتماعية مؤشرات رئيسية للمشروع لرصد نجاح تنفيذ المشروع وهي مصممة لضمان الفعالية في قياس النتائج الرئيسية للمشروع على أساس مؤشرات قابلة للقياس. يمكن رصد مخاطر الأثار البيئية والاجتماعية (مثل مراقبة التخلص من النفايات الصلبة وتصريف مياه الصرف الصحي ومراقبة العمالة القاصرة ومراقبة سلوكيات العمال أثناء أعمال إعادة التأهيل). ستقوم مجلس الإنماء والإعمار بمراقبة المشروع لضمان تنفيذ المشروع مع الأهداف المقترحة وأنه يسير على الطريق الصحيح لتحقيق النتائج المتوقعة. كما وسيقوم بإعداد التقارير المرحلية للمشروع وتقديمها إلى البنك الدولي للمراجعة.

وأخيراً ، تم إنشاء آلية معالجة المظالم متعددة البنود للطرق المعنية في قضاء بعلبك. بحيث تتضمن تحديد أي شكوى والتعامل معها بشكل صحيح وضمن الجدول الزمني المحدد.

(http://www.cdr.gov.lb/study/RoadsEmp/RoadsEmp.htm)

الخلاصة

أظهرت التقييمات أن للمشروع المقترح آثارا محتملة، سلبية وإيجابية على حد سواء على كافة الأطر الاجتماعية والبيئية . وعليه، يجب أن يلتزم المعتهد بتنفيذ التدابير التخفيفية للآثار السلبية البيئية والاجتماعية والصحية والسلامة العامة والاجتماعية المرتبطة بعمل المشروع مع الالتزام بالمعايير والسياسات الاجتماعية والبيئية للبنك الدولي

1. Introduction

1.1 Project Background

The Roads and Employment Project (REP) funded by the World Bank (WB) aims to improve the efficiency of road sector expenditures through the prioritization of road works and the improvement of road asset management techniques.

The project will have the following components:

- Component 1: Roads Rehabilitation and Maintenance
- Component 2: Improving Road Emergency Response Capacity
- Component 3: Capacity Building and Implementation Support

This ESMP report only deals with the first component of the REP project. This includes the rehabilitation and maintenance of primary, secondary, and tertiary roads, including road safety and spot improvements. The investments under this component will improve transport connectivity and create jobs for Lebanese and Syrians.

A set of criteria were decided upon to objectively select the roads to be rehabilitated. The main criteria are pavement and road safety condition; traffic level; road functional classification; fairness in road distribution between different towns; and finally, potential for job creation and other socioeconomic benefits.

The project covers classified roads in 25 Cazas¹ throughout Lebanon with an expected total length of 835 km and grouped into six lots as follows:

- Lot 1: roads in Cazas of Jbeil, Kesrouane and El Maten.
- Lot 2: roads in the Cazas of Aley, Baabda, Chouf and Zahle.
- Lot 3: roads in the Cazas of Bent jbeil, Hasbaya, Jezzine, Marjaoun, Nabatiye, Rachaya, Saida, Sour and Bekaa West.
- Lot 4: roads in the Cazas of Akkar, Minieh-Danniyeh and Zgharta.
- Lot 5: roads in the Cazas of Batroun, Bcharre, Koura and Tripoli.
- Lot 6: roads in the Cazas of Baalbek and Hermel.

The maintenance and rehabilitation activities include asphalt overlays, drainage works, base and subbase reconstruction on selected sections, slope stabilization works, retaining walls, road safety activities (edge safety barriers, marking, signing, etc...) as well as roadside improvements.

Considering that the anticipated civil works will result in environmental and social impacts, an environmental and social management plan (ESMP) shall be prepared under the requirements of OP4.01, that classifies the project as Category B. Accordingly, TEAM International will develop an Environmental and Social Management Plan for Lot 5 and Lot 6 as it was assigned by the

¹ Caza is a synonym of District: Second largest administrative division below the national level. Each governorate is divided into districts or cazas (REACH, 2015). Lebanon is divided into six administrative regions (called Governorate or Mouhafaza) and 25 sub-regions (called Caza) not including Beirut.

CDR to prepare all the tender documents needed for the rehabilitation of roads included in these lots.

This report is the specific ESMP for Baalbek Caza (LOT 6) and is structured as follows:

Executive Summary

- Chapter 1 Introduction;
- Chapter 2 Existing Policies and Regulatory Framework

Chapter 3 – Description of the Proposed Project

- Chapter 4 Description of the Environment and Social Context
- Chapter 5 Potential Environmental and Social Impact
- Chapter 6 Mitigation of Environmental and Social Impacts
- Chapter 7 Environmental and social Management and Monitoring Plan
- Chapter 8 Consultation, Disclosure and GRM
- Chapter 9 Conclusion

References

Annexes

1.2 Project Rationale

According to the World Economic Forum's (WEF) Competitiveness Index 3, Lebanon's infrastructure is the second main restriction to growth and its supply and quality is substantially below various sets of comparator countries. This situation can further threaten the country's delicate political, social, and economic situation. As the influx of Syrian refugees continues to increase, the capacity of the existing and deteriorating infrastructure will no longer be appropriate to meet the excess demand, and pressing public investments will be needed. In other words, road rehabilitation needs have been heightened by the influx of Syrian refugees, which has substantially increased traffic demand and the utilization of the road network.

More specifically, according to the Global Competitiveness Report of the World Economic Forum in year 2018, Lebanon ranked as the 127th for quality of roads out of 140 studied countries, and achieved a very low score of 2.6 out of 7. Moreover, in terms of road connectivity, Lebanon ranked 95th and achieved a poor connectivity score index of 48.7 out of 100 (Schwab, 2017). In terms of road conditions, approximately 95% of the roads are paved but lack proper maintenance. In Lebanon, road traffic injuries are growing to be a public health and developmental concern. Yearly, more than 1,000 people are killed due to road conditions, where one-third of the mortality cases happen to pedestrians, motorcyclists, and other vulnerable groups (Choueiri et al., 2013). Moreover, Lebanon has one of the highest per capita rates of road accidents in the world. The World Health Organization estimated that the total number of road traffic fatalities in 2015 to be 1,088, and their associated economic cost is between 3 percent and 5 percent of GDP (World Bank, 2017).

To deal with increasing road traffic and safety challenges, the Lebanese Government announced the implementation of "Road and Employment Project" which aims to improve transport connectivity and to create direct and indirect jobs for Lebanese and Syrians.

However, infrastructure projects can exert a substantial strain on the environment and natural resources. Sustainable infrastructure designs are the only solution to reduce the built-up pressure and promote the well-being of local communities. With sustainable practices and proper waste

management plans enforced, the burden on the environment can be reduced. Sustainable construction can generally be defined and achieved by satisfying the following criteria: increase the lifetime; limit material consumption; use durable materials; and; consider the environmental impact of the construction process (Hoeckman et al, 2012). Similarly, the socio-economic effects of infrastructure projects can be reduced through transparency and fair compensation processes (Morris, 2007). In this context, integrating environmental and social issues and concerns in development plans and strategies would be crucial in the context of Lebanon's commitment to sustainable development. This ESMP is prepared for economic decisions and development to go hand in hand with environmental and social protection. Accordingly, the developed ESMP should be viewed as a decision-making instrument for growth and environmental protection and should not be considered as a development restraint.

1.3 Report Objectives

The main aim of this study is to bring into focus all the environmental and social aspects that could affect directly and indirectly the project area and the society and to ultimately provide mitigation measures and monitoring plans for the identified negative impacts of REP project.

This ESMP for Baalbek Caza was developed in accordance with environmental laws and regulations in Lebanon and WB guidelines to ensure that all environmental and social requirements related to the project are properly implemented by the selected Contractor during the rehabilitation phase of the project and by the concerned municipalities and MoPWT during the operation of the project.

The specific objectives of this ESMP are to:

- 1. Establish an environmental and socio-economic baseline
- 2. Set the Legal, Institutional, Standards & Policies Frameworks
- 3. Conduct an inclusive public consultation session that takes into consideration the views of Project-Affected People (PAPs) to feed into project design
- 4. Identify potential social and environmental impacts caused by the project
- 5. Manage the various environmental and social impacts by specifying several project specific mitigation measures, as stated in the Environmental and Social Management Framework (ESMF) document prepared by CDR;
- 6. Achieve feasible and applicable mitigation measures during all the project's phases;
- 7. Provide appropriate compensation for any loss caused by project implementation;
- 8. Emphasize, improve, and enhance the positive outcomes of the project;
- 9. Guide on creating short term jobs for communities within a gender workforce equality environment;
- 10. Identify the responsible authorities and assign roles for different organizations in the efficient implementation of this ESMP.
- 11. Ensure transparency throughout the project preparation and implementation
- 12. Implement a robust GRM that is clearly communicated to all PAPs.

1.4 Methodology

This ESMP report was prepared by Geoflint s.a.r.l at the request of TEAM International, as a fulfillment of the environmental and social requirements stated in component 1 (Road Rehabilitation and Maintenance) of the REP project.

The report (1) provides the relevant information regarding the environmental and social baseline conditions prevailing along the chosen roads to be rehabilitated in Baalbek (Baalbek R3, Baalbek R6b, and Baalbek R12) that are part of Lot 6 and have a total length of 46.0 km, refer to Figure 1-1), (2) discusses the project activities, (3) identifies the possible adverse impacts during both roads rehabilitation and operation, and (4) sets out an ESMP for the four roads within Baalbek Caza to alleviate or prevent any likely negative impacts on the local environment.

The methods used for data collection and stakeholders' engagement are elaborated in this chapter.

1.4.1 <u>Collection of Environmental and Social Baseline Information</u>

Baseline data (environmental and social baseline information) were collated in conjunction with the project design concept and plans to highlight issues and opportunities identified within the site location and to inform the project proponents about any constraints or potential impacts.

Available data was collected from concerned municipalities, literature review, and field survey and side meetings when needed for the social assessment.

Meteorological data, which play a vital role in transport and dispersion of air pollutants, were investigated and collected in shape of a statistical distribution of weather conditions over a period of time. Also, the ambient air quality for the targeted areas was acquired from the Ministry of Environment (MoE) in order to assess the social wellbeing and health status of the communities. In addition, water quality of nearby water resources was investigated in order to accurately assess the potential impacts of the rehabilitation works. The geology, hydrogeology and seismicity of the targeted areas were studied in order to identify any viable water resources and define the level of seismic hazards of the area.

Two site visits were conducted during February 2020 for road, social, acoustic environment and natural habitat assessments. Regarding natural habitat assessment, a single field visit was set for each road (given the limited timeframe of this study). The field investigation did not aim for an exhaustive inventory of the biodiversity of the project area but a general overview of present species (mainly flora) and key habitats. This general approach allows the identification of the conservation status of the natural habitats. Walking transects were recognized to obtain an understanding of the vegetation communities in the area and record existing species. Knowing that a single visit is not enough, the study had to consider some species as potentially present and it was difficult to perform a complete faunal survey. Further, Land Use Land Cover (LULC) maps were generated for the concerned areas.

Regarding the social assessment, socio-economic information about the area was obtained from several national sources and studies, as well as from the Ministry of Social Affairs (MoSA), and informal meetings with municipal council members during the field visits. Moreover, sensitive receptor maps were generated for the concerned roads in Baalbek for a better understanding of the project potential environmental and social implications.

1.4.2 <u>Methodlogy for Stakeholders Engagement</u>

According to Bourne (2016), every stakeholder and every stakeholder community is unique and has their own distinct set of expectations and perceptions. Engaging with and influencing such

diverse parts within a community through a traditional "one-size-fits-all" approach is no longer deemed effective. As a result, an operative communication strategy was set, accounting for the complexity of the people whose support and involvement are vital to project success.

Multiple communication means were used to secure stakeholder involvement. The aim was that project's stakeholders become aware of the project's components and results, and that they get prepared to have the needed involvement in the work.

The Stakeholder Circle methodology was used as it provides a flexible approach for defining the stakeholder community, and recognizing the information and communication needed to influence each stakeholder's prospects and actions.

The five steps to the Stakeholder Circle methodology (Bourne, 2016) were conducted and are listed below.

- 1. Identification of all stakeholders
- 2. Prioritization to determine who is important
- 3. Visualization to understand the overall stakeholder community
- 4. Engagement through effective communications
- 5. Monitoring the effect of the engagement.

The aim was to understand stakeholders' needs, identify support from the key positive stakeholders, and reduce opposition from negative stakeholders.

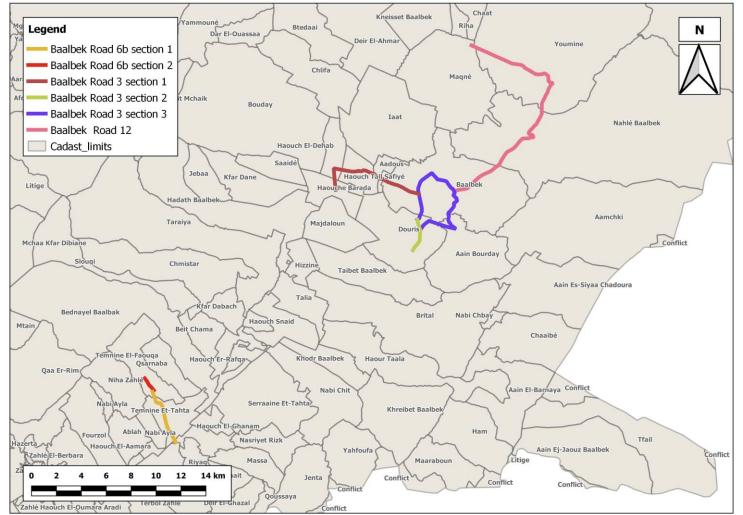
Subsequently, a directed communication with the identified important stakeholders was conducted. The aim was to make as much information as possible easily accessible. Additional different channels to deliver information were used (this includes formal and informal channels).

Emails and direct phone calls to personalize the direct communication with identified stakeholders were adopted. Further, formal invitation letters were sent to these stakeholders for the arranged public meeting in Baalbek Municipality.

Road and Employment Project (REP) Republic of Lebanon - Council for Development and Reconstruction

Team International- Engineering & Management Consultants





Source: Geoflint s.a.r.l. & TEAM International, 2020

Existing Policies, Legal and Administrative Framework

The environmental, economic and social implications of the proposed project must be addressed within the context of applicable legal and policy framework impacting the decision-making process at the national, regional and international levels. More specifically, the ESMP is conducted in accordance with the World Bank Safeguards and national and international laws/regulations that are related to social and environmental impact assessments (EIAs).

The project must comply with environmental regulations, labor and occupational health and safety laws to avoid adverse impacts on the environment, health and safety of workers and affected communities. More specifically, it must comply with Lebanese Labor laws, International Labour Organization (ILO) Labor standards, applicable collective agreements and international Human rights conventions.

1.5 Applicable Legal and Regulatory Framework

This section detailing the applicable legal provisions aims to provide a review of relevant national and international legal instruments as well as legislation, regulations, and policy documents, which are applicable to the proposed project in the Republic of Lebanon. The following table presents an overview of the main Lebanese environmental legislations dealing with the management of natural resources, solid waste and wastewater as well as air quality and pollution control. Moreover, laws, decisions in relation labors, human rights and biodiversity are elaborated in this section as well.

Relevant Sector	Legislation			Relevance to The Project
	Decree 2761	19/12/1933	Guidelines related to Wastewater Management and Disposal	Wastewater generated by the project activities should be managed and disposed of according to this decree. This decree provides guidelines related to wastewater management and disposal to avoid pollution caused by the discharge of liquid waste illegally into water streams and valleys.
	Decree 8735		All generated rehabilitation solid wastes are to be properly collected, handled and disposed	Solid wastes generated by project activities should by managed according to guidelines set in this decree.
Environment	Decision 52/1	29/06/1996	Environment quality standards and criteria for air, water and soil pollution. Revised standards for water, air and soil pollution (partly updated in Decision 8/1 dated 30/1/2001).	
	Decision 8/1	30/01/2001	Amendment to part of MoE Decision 52/1 dated 29/6/1996. National Standards for Environmental Quality (NSEQ) that covered air and liquid emissions for all sectors.	This decision will be used to monitor air and water quality during implementation of project activities.
	Law 444	29/07/2002	Environment Protection Law: Fundamental principles and public rules (7 parts, 68 articles), Organization of environmental protection, Environmental information system and participation in the management and protection of the environment, Environmental Impact Assessment, Protection of environmental media, Responsibilities and fines, Other regulations (miscellaneous, institutional).	It is essential for the proposed project as the protection of the environment is a must throughout all of the steps of the project.
	MOE Decree 8803/2002 and its amendments	04/10/2002	Organizes the activity of quarries and crushers, licensing procedures, as well as the operation, management and rehabilitation of quarries.	Ensures the provision of construction material and the disposal of construction waste comply with the decree
	Law 77	13/04/2018	Water Resources Law	Penalizes unauthorized discharges or disposal of any

Table 0-1 National Applicable Legal Framework

Republic of Lebanon - Council for Development and Reconstruction Team International- Engineering & Management Consultants

				kind of waste in water resources
	Law 78	13/04/2018	Law for the protection of air quality	The requirements of the law shall be adhered to for the management of air emissions from the project
	Law 80	10/10/2018	management principles and provides guidelines for the management of waste	Solid waste generated during the project should be managed in accordance with Law 80, which includes limiting quantities generated when possible, as well as properly disposing of any generated waste.
Health and	Law 64	$1 / x / 1 \mathbf{y} \mathbf{x} \mathbf{x}$	Protection against hazardous wastes that could harm air, water, biodiversity soil and people	Precautionary measures should be taken to limit any potential damage from generated hazardous wastes (if any)
safety	Decree 11802			The occupation health and safety conditions during the rehabilitation period should comply with this decree.
	Labor Law	23/09/1946	Labor Law that sets basic labor rights in Lebanon including minimum working age, working and resting hours etc	It protects employees from any sort of violations dictated in this law
	Law 335	2/8/2001	This law is the ratification of ILO convention No. 182: The agreement required the ratifying country to take immediate and effective measures to prohibit the worst forms of labor and eliminate it and specify the types of work that harm the health, safety or ethical behavior of children and their location.	Does not allow the employment of children and protects them from engaging in any work activities
Labor Laws	Law 400	5/6/2002	This law is the ratification of ILO convention No. 138: This agreement aims to develop a general instrument on the subject of minimum age for employment to gradually replace the instruments applied in specific economic sectors, aiming to completely eliminate child labor	Minimum age of employment on tasks and works that
	Decree 8987		Prohibition of employment of minors under the age of 18 in work that may harm their health, safety or morals	Adhere to the requirements of this decree with regards to employment for this project.
	Decree 3791	30/06/2016	Sets minimum wage for employees and workers	Adhere to the requirements of this decree with regards to wages of employees on this project.
Traffic	Law 243	22/10/2012	Aims at the elimination of any kind of traffic violations such as: exceeding the speed limit, driving without a license or driving under any substance alternating the normal mental and physical state.	
General	Decree law 166	7/11/1933		Defines chance find procedures that should be followed in case antiquities were identified in the project site

Decree 434	1942	Baalbek Heritage Constructions	The Project area is located nearby Baalbek Heritage Constructions. In particular, Baalbek R3 section 3, between station 5+020 and station 6+710, passes somewhat near the Temple of Venus (45 m), Temple of Jupiter (250 m), and Temple of Bacchus (290 m).
Decree 340	01/03/1943	The text of Article 522 of the Lebanese Penal Code, applies to cases of assault of women, by force, violence, and manipulations which are acts that affect a woman's dignity, physical health, psychological state, and moral integrity.	This law was mentioned as the project may hold risks
Law 118		Municipalities Law. It stipulates the role of the Municipalities and Municipalities councils.	Defines the roles of municipalities in the provision of environmental services such as solid waste management, wastewater management, etc.
Law 58	29/05/1991		Despite that no expropriation activities will be done; this law is added because OP 4.12 was triggered by the project
Law 53	14/09/2017	Abolishment of article 522 of the penal code that exempts a rapist from punishments if he marries a victim	This law was mentioned as the project may hold risks on women during rehabilitation works (influx of workers (men) to the concerned area).

Lebanon's legislative body is represented by the Lebanese Parliament that approves and issues Laws. Lebanon's executive body is represented by the Council of Ministers (COM) and is headed by the Presidency of the Council of Ministers. The COM enacts regulations in the form of Decisions (denoted COM Decision Number) and Decrees. Decisions are issued by a specific minister and are limited to the affairs of the ministry that promulgated it. Ministerial Decisions are subject specific.

1.6 Institutional Framework

Institutional and Implementation Arrangements

The project works will be executed on the main road network which is under the jurisdiction of the Ministry of Public Works and Transport (MoPWT). MoPWT is in charge of the construction and maintenance of the main road network, consisting of the primary, secondary, and tertiary roads.

In Lebanon, donor-funded road works projects are implemented by CDR upon the request of the Council of Ministers (CoM). Therefore, in the context of REP project, CDR will execute the project on behalf of the government/MoPWT.

The main national institutions that are in relation to this project and their corresponding mandates are presented in the table below.

Institutions	Roles and Responsibilities
MoPWT	MoPWT is responsible for the management of public roads, and for developing a sustainable strategy for the transportation sector within the urban and rural areas. MoPWT will work closely with CDR during project implementation to ensure that important decisions on road (selection priorities, road designs, equipment specifications, and road asset management) are well coordinated. MoPWT will be responsible to manage the rehabilitated roads upon the completion of the project.
CDR	The Council for Development and Reconstruction is a public institution established through Decree No. 5 dated 31st January 1977. CDR's main responsibilities is to: Coordinate with relevant government agencies and with the relevant government agencies, particularly MoPWT, regarding roads priorities, technical aspects, and project's requirements. Monitor the project. In particular, every six months CDR must submit to the Bank project progress reports summarizing all project aspects and progress achieved in project implementation.
Municipalities ²	Municipalities are responsible for their municipal area. According to Decree 118/1977, municipalities are responsible for supervising projects' implementation in their municipal territories. In this context they were consulted for this project.
Ministry of Environment (MoE)	MoE is responsible for planning and monitoring of environmental issues. MoE is in charge of protecting the environment in general, setting regulations and standards, and advising on implementing projects and programs in a sustainable manner. Accordingly, this ESMP must comply with the Lebanese environmental standards and regulations issued by MoE.
Ministry of Agriculture (MoA)	MoA is responsible for monitoring all activities related to forestry and agriculture. It regulates the introduction of new species in agriculture and livestock, protects, supervises and manages natural resources and provide technical assistance whenever necessary. The REP will not involve the construction of new roads or widening of existing ones (i.e. no tree cutting will occur). However, in the context of building retaining walls, if the Contractor had to cut trees, the MoA must be consulted. Tree cutting permits are provided by MoA.
Ministry of Labour (MoL)	MoL is responsible for all labour and employment issues. Labour inspection is the responsibility of the Department of Labour Inspection, Prevention and Safety (DLIPS) under the Labour Relations Authority of the MoL.

² Concerned Municipalities in Baalbek Caza Douris- Ain Bourday-Baalbek- Haouch Tall Safiye-Haouch Barada Baalbek-Nahle-Younine – Tamnine Al-Tahta – Tamnine Al-Faouqa

DLIPS supervises the implementation of all laws, regulations, decrees and rules pertaining
to the terms and conditions of employment, and the protection of workers in the workplace,
including the provisions of international labour Conventions ratified. Labour inspectors
ensure the supervision of compliance with regulations regarding conditions of employment
and protection of workers including occupational safety and health. This ESMP must be in
accordance with labor laws, regulations and conventions.

1.7 Environmental Standards

The National emission levels for wastewater effluent, ambient noise and ambient air quality are provided in this section.

Wastewater Discharge Targets

The allowable contaminants concentration for wastewater when discharged into the sewage network, sea or surface water are indicated in the MoE decision 8/1 dated 30/1/2001. The table below shows a list of allowable contaminants concentrations.

Contaminants	Surface Water	Sewage Network	Sea Water
pH	6-9	6-9	6-9
BOD mg/l	25	125	25
COD mg/l	125	500	125
temperature Co	30	35	35
Total nitrogen mg/l	30	60	30
Total phosphorus mg/l	10	10	10
Oil and grease mg/l	30	50	30
Mercury mg/l	0.05	0.05	0.05
Total suspended solids mg/l	60	600	60
Total coliform bacteria (Most Probable Number/100 ml)	2,000	-	2,000

Table 0-3 The allowable contaminants concentration for wastewater when discharged into different bodies

Air Emissions Targets

The maximum allowable limits for outdoor air pollutants are specified in Annex 14 of the MoE Decision No. 52/1 dated 1996. The table below shows the list of allowable criteria pollutants concentrations.

Pollutants	Maximum Limit (µg/m ³)	Exposure duration	
	350	1 hr	
Sulphur dioxide (SO ₂)	120	24 hrs	
	80	1 yr	
	200	1 hr	
Nitrogen dioxide (NO ₂)	150	24 hrs	
	100	1 yr	
	150	1 hr	
Ozone (O_3)	100	8 hrs	
Contrar manarity (CO)	30,000	1 hr	
Carbon monoxide (CO)	10,000	8 hrs	
Total Suspended Particles (TSP)	120	24 hrs	

PM ₁₀	80	24 hrs
Lead (Pb)	1	1 yr
Benzene	5 ppb	1 yr

Noise Emissions Targets

The expected noise pollution levels should not exceed the values listed in the MoE Decision 52/1 dated 1996. The limited; values are presented in the table below.

Table 0-5 Sound pressure limits according to MoE Decision 52/1, 1996

Phase	Sound Pressure Level dB(A)
Working Location (less than 8 working hrs.)	90
Working Location (requires good speech hearing)	80

Therefore, the maximum national standard of 90 (dB) for occupational noise exposure limits should not exceed an average duration of 8 hours working days. If the limits are higher than the acceptable limits, then the exposure duration should be reduced as mentioned in the table below.

Table 0-6 Noise exposure limits

	Sound Pressure Level dB(A)	Exposure Duration (hrs.)
95		4
100		2
105		1
110		0.5
115		0.25

Moreover, the following table indicates the Lebanese noise guidelines in different zones and at different periods of the day.

Table 0-7 Lebanese noise guidelines for different zones (MoE 52/1, 1996)

Area classification	Maximum accepted noise level dB(A)			
Area classification	Day ¹	Evening ²	Night ³	
Residential area with few construction sites, activities or on a highway	50 - 60	45 – 55	40 - 50	
Urban residential area	45 - 55	40 - 50	35 - 45	
Residential suburb	40 - 50	35 - 45	30 - 40	
Rural residential, hospital, public garden	35 - 45	30 - 40	25 - 35	
⁽¹⁾ 7 a.m. to 6 p.m. ⁽²⁾ 6 p.m. to 10 p.m.	⁽³⁾ 10 p.m. to 7 a.	n.		

1.8 World Bank Policies and Guidelines

1.8.1 <u>Safeguard Policies</u>

In addition to the Lebanese legislation, three World Bank safeguards policies apply to Lebanon Road and Employment Project (1) OP 4.01 Environmental Assessment, (2) OP 4.11 Physical Cultural Resources and (3) OP 4.12 Involuntary Resettlement.

OP 4.01 Environmental Assessment.

The ESMP for the selected roads in Baalbek should comply with the safeguard policy of the

World Bank, specifically, the OP/BP 4.01 regarding Environmental Assessment. The OP 4.01 is triggered as the project could have impacts on the environment due to the rehabilitation of roads infrastructures and associated civil works.

Under the requirements of OP4.01, the proposed project is classified as Category B (impacts are localized, short-term, and reversible and have no severe effects on the environment). Simple and low/moderate cost mitigation measures will be sufficient to restore the potential damage or keep it to the lowest possible) since the environmental impacts are expected to be minimal, during the rehabilitation phase, and can be mitigated via an environmental management plan.

OP 4.11 Physical Cultural Resources

Specifically for the Baalbek ESMP, the Bank Policy on Physical Cultural Resources (PCR) OP 4.11 has been triggered. The rehabilitation works for Baalbek road R3 section 3 will be executed in the proximity of Baalbek Archeological site which includes two of the largest and grandest Roman temple ruins: the Temple of Bacchus and the Temple of Jupiter.

The policy requires the project to include procedures for dealing with PCR which may be encountered unexpectedly during project implementation. In the case of Baalbek, a PCR Management Plan will not be required especially that no major excavations are expected. Instead, a Chance Find Procedures would apply (see more details in Section 6.3.1.3).

OP 4.12 Involuntary Resettlement

The project will rehabilitate and maintain roads on the existing right of way. Minor realignments or other small - scale construction may require land, however, and could impact squatters or encroachers on government - owned lands or otherwise result in the involuntary taking of land. Therefore, the World Bank policy on Involuntary Resettlement OP 4.12 has been triggered in this project and a Resettlement Policy Framework' was accordingly prepared and disclosed on the CDR website:

https://www.cdr.gov.lb/CDR/media/CDR/StudiesandReports/Roads%20and%20Employment/ RPF.pdf.

However, in the case of Baalbek, the design of roads under study did not implicate land acquisition. Accordingly, no involuntary resettlement or land acquisition will take place. In other words, the project will be implemented primarily within the existing "right of way" there will be no displaced persons by the project activities (this includes local and Syrian refugees).

1.8.2 Access to Information

This Policy governs the public accessibility of information in the WB's possession. The World Bank allows access to any information in its possession that is not on a list of exceptions. This Policy is based on five principles:

- 1. Maximizing access to information;
- 2. Setting out a clear list of exceptions;
- 3. Safeguarding the deliberative process;
- 4. Providing clear procedures for making information available; and
- 5. Recognizing requesters' right to an appeals process.

1.8.3 <u>Consultations and Disclosure Policy</u>

Transparency is essential to building and maintaining communal dialogue, and increasing public awareness about the WBG's development role and mission. It is also critical for enhancing good governance, accountability, and development effectiveness.

Openness promotes engagement with stakeholders, which, in turn, improves the design and implementation of projects and policies, and strengthens development outcomes. In this context, a formal consultation process with the public took place during the preparation of this ESMP for Baalbek Caza. A public participation meeting was held at the Municipality of Baalbek on Thursday February 27, 2020. The number of attendees was 29 of which 5 were women. During the meeting, attendees were informed about the project objectives, the identified natural, economic, and social resources of importance in the area, the project's possible environmental and social risks, the planned mitigation measures and Grievance Redress Mechanism (GRM).

Finally, his ESMP will be disclosed on CDR's on the following link https://cdr-lebanon.com/en-US/Studies-and-reports/Roads-and-Employment.aspx

1.8.4 <u>Useful Guidelines and Manuals</u>

This ESMP was based on Environment Health and Safety (EHS) Guidelines that are referred to in the WB's Environmental and Social Framework. The EHS Guidelines contain the performance levels and measures that are normally acceptable to the WB Group, and that are generally considered to be achievable.

The management plan must meet as well the IFC Performance Standard 6 (PC6) in relation to Biodiversity Conservation and Sustainable Management of Living Natural Resources (IFC, 2012). Finally, guidelines from World Bank handbook on roads and environment were used for this ESMP.

1.9 Gap Analysis

The only national Decree 8633 in relation to social and environmental impact assessment does not impose any environmental study for road rehabilitation projects, however, WB guidelines impose conducting an ESMP for such projects.

Some of the WB's policies and emission limits are more stringent than those of the Lebanese Government. The Lebanese wastewater emission standards are, in general, less strict than World Bank standards (

Table 0-10), but more strict for ambient air quality and similar for noise (Table 0-8 and Table 0-9). In this context, the stricter limits will prevail.

-	Lebanese Standards		WHO Standards	
Pollutants	Maximum Limit (µg/m³)	Exposure duration	Maximum Limit (µg/m³)	Exposure duration
Sulfur dioxide (SQ)	350	1 hr	500	10 mins
Sulfur dioxide (SO ₂)	120	24 hrs	20	24 hrs

Table 0-8 Comparison of ambient air quality standards between Lebanese and WB standards

Geoflint s.a.r.l, Lebanon

Road and Employment Project (REP)

Republic of Lebanon - Council for Development and Reconstruction Team International- Engineering & Management Consultants

	I	1	1	1
	80	1 yr	-	-
	200	1 hr	200	1 hr
Nitrogen dioxide (NO ₂)	150	24 hrs	-	-
	100	1 yr	40	1 yr
0	150	1 hr	-	-
Ozone (O ₃)	100	8 hrs	100	8 hrs
Carbon monoxide (CO)	30,000	1 hr	30,000	1 hr
()	10,000	8 hrs	10,000	8 hrs
Total Suspended Particles	120	24 hrs	-	-
DM	-	-	25	24 hrs
PM _{2.5}	-	-	10	1 yr
PM ₁₀	80	24 hrs	50	24 hrs
Lead (Pb)	1	1 yr	0.5	1 yr
Benzene	5 ppb	1 yr	1.7	1 yr
Benzo[a]Pyrene (BaP)	-	-	0.00012	1 yr
Arsenic (As)	-	-	0.0066	1 yr
Cadmium (Cd)	-	-	0.005	1yr
Nickel (Ni)	-	-	0.025	1 yr

Table 0-9 Comparison of allowable noise level standards between Lebanese and WB st	andards
Table 0-7 Comparison of anowable noise level standards between Lebanese and wild st	anuarus

	limit for ambient noise levels dB(A)					
Region type (receptor)	Day time (7 a.m 6 p.m.)		Evening time (6 p.m 10 p.m.)		Night time (10 p.m 7 a.m.)	
	Lebanese standards	WB standards	Lebanese standards	WB standards	Lebanese standards	WB standards
commercial an administrative area in town centers	55-65	70	50-60	70	45-55	70
residential areas with some construction sites or along a main road	50-60	55	45-55	55	40-50	45
urban residential areas	45-55	-	40-50	-	35-45	-
residential suburbs with slight traffic	40-50	55	35-45	55	30-40	45
industrial area	60-70	70	55-65	70	50-60	70

Road and Employment Project (REP)

Republic of Lebanon - Council for Development and Reconstruction Team International- Engineering & Management Consultants

rural residential areas, public gardens and hospitals	35-45	-	30-40	-	25-35	-
---	-------	---	-------	---	-------	---

Table 0-10 Comparison of allowable wastewater discharge levels standards between Lebanese and WB
standards

	Wastewater Effluent Pollutants Threshold							
Parameters/pollutant	Lebanese requirements		WD					
	Surface Water	Sewage Network	Sea Water	- WB requirements				
pН	6-9	6 – 9	6 – 9	6 – 9				
BOD mg/l	25	125	25	30				
COD mg/l	125	500	125	125				
temperature Co	30	35	35	-				
Total nitrogen mg/l	30	60	30	10				
Total phosphorus mg/l	10	10	10	2				
Oil and grease mg/l	30	50	30	10				
Mercury mg/l	0.05	0.05	0.05	0.01				
Total suspended solids mg/l	60	600	60	50				
Total coliform bacteria (Most Probable Number/100 ml)	2,000	-	2,000	400				

1.10 International treaties and conventions

The main international treaties and conventions in relation to REP are listed in Table 0-11 and Table 0-12 below.

Date	Convention/Agreement	Status	Relevance to Project
1992	United Nations Framework Convention on Climate Change.	Covered by Law No. 359 dated 11th August 1994.	This project must control activities that release green-house gases such as emissions from machineries used (most of which rely on fuel) and excavation activities, among others. (Refer to section 5.3.1.3)
1992	Rio de Janeiro Convention on Biological Diversity.	Covered by Law No. 360 dated 11th August 1994.	This project should abide by this convention to avoid or control activities that may pose a threat on biodiversity at all levels, since improvement of roads sometimes leads, directly or indirectly, to the loss and degradation of natural habitats and biodiversity (refer to section 5.3.1.6).

Table 0-12 Labors conventions

ILO Convention	Name	Entry into force	Ratification Date	Description	Relevance to Project
ILO no. 29	Convention Concerning Forced or Compulsory Labor	01/05/1932	25/06/1977	Its object and purpose are to suppress the use of forced labor in all its forms irrespective of the nature of the work or the sector of activity in which it may be performed. With some exceptions such as military service.	This project should abide by this convention to protect employees from being forced into any type of work activity that they do not want to engage in.
ILO no. 105	Abolition of Forced Labor Convention	17/01/1959	25/06/1977	Aims at the elimination of forced labor and cancels certain forms of forced labor still allowed under the Forced Labor Convention of 1930	This project should comply with the guidelines of this convention in order to protect employees from being forced into any type of work activity without their will.
ILO no. 111	Discrimination (Employment and Occupation) Convention	15/06/1960	25/06/1977	Enable legislation which prohibits all discrimination and exclusion on any basis including of race/color, sex, religion, political opinion, national or social origin in employment.	This project should abide by this convention to ensure a healthy environment between the employees and between the employer and employees in the work place by enforcing equality and respect between them.
ILO no. 122	Employment Policy Convention	09/07/1965	25/06/1977	Aim at ensuring that there is freedom of choice of employment and the fullest possible opportunity for each	This project should comply with the guidelines of this convention to

Road and Employment Project (REP)

ESMP Report Baalbek Caza

Republic of Lebanon - Council for Development and Reconstruction Team International- Engineering & Management Consultants

					worker to qualify for, and to use his skills and endowments in, a job for which he is well suited, irrespective of race, color, sex, religion, political opinion, national extraction or social origin.	right opportunities, based on their
ILO no. 138	Minimum Convention Admission Employment Work	Age for to and	19/06/1976	25/06/1977	It stipulates that States should progressively raise the minimum age to a level consistent with the fullest physical and mental development of young people. It establishes 15 as the minimum age for work in general and 18 as the minimum age for hazardous work.	This project should ablde by this convention in order to abolish the

Republic of Lebanon - Council for Development and Reconstruction Team International- Engineering & Management Consultants

Description of the Proposed Project

The first element of the REP includes the rehabilitation and maintenance of primary, secondary, and tertiary roads, including road safety and spot improvements. During the execution of rehabilitation activities, roads will not be closed or shutdown. Works will be executed on the road right of way/passageway only and will not use or undermine any existing adjacent facilities. In addition, the rehabilitation activities will maintain a passing corridor within the alignment to grant access to nearby properties.

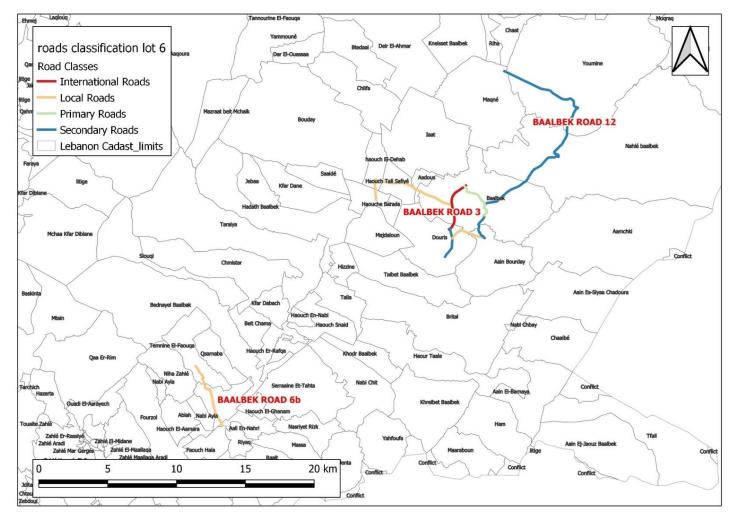
In case the works imply any temporary closure of the road, traffic will be secured by the project Contractor via alternative routes to reach relevant destinations. Detours and diversions were not included in the design. Therefore, before the execution of rehabilitation works, the Contractor, based on the schedule of works and if needed, will secure the access and traffic movement via other alternative routes and means in coordination with the related Municipality. Accordingly, all detours will be on existing alternative roads (public domain properties) and there is no need to use or rent some land to create the detour.

As mentioned before, the subject of this report is the selected roads for rehabilitation in Baalbek Caza. Three roads with a total length of 46.0 km will be rehabilitated in Baalbek Caza (Table 0-1).

Caza		Road Code Cadastral Area Name		Length (km)	Road Classification (refer to Figure 0-1)	
		1	Baalbek – Haouch Tall Safiye – Haouch Barada		Local	
	3	2	Douris	24.0	Secondary	
		3	Douris – Ain Bourday – Baalbek		International, Primary, Secondary, & Local	
Baalbek	6b	1	Tamnine Al-Tahta – Tamnine Al- Faouqa	5.0	Local	
		2	Tamnine Al-Faouqa			
	12		Baalbek – Nahle – Younine	17.0	Secondary	

Table 0-1 Roads to be rehabilitated within Baalbek Caza

Road and Employment Project (REP) Republic of Lebanon - Council for Development and Reconstruction Team International- Engineering & Management Consultants



1.11 Roads Location and Classification

1.11.1 <u>Baalbek R3 (Douris – Ain Bourday – Baalbek – Haouch Tall Safiye – Haouch Barada)</u>

Baalbek R3 is located in Baalbek Caza and consists of three sections or alignments that have a combined length of 24.0 km.

- Section 1 starts at Baalbek, at an elevation of 1,088 m, descends to reach its minimum elevation of 1,009 m at Haouch Tall Safiye, and ends in Haouch Barada (at 1,014 m).
- Section 2 consists of a short 2.2 km segment in Douris that starts at an elevation of 1,114 m, slowly ascends to reach 1,127 m midway, then descends slightly before re-ascending until it ends at its highest elevation of 1,138 m.
- Section 3 starts at Douris (at 1,123 m), passes through Ain Bourday where it reaches its maximum elevation of 1,219 m, descends to a minimum of 1,078 m as it passes through Baalbek, and then briefly re-enters Douris where it ends at an elevation of 1,115 m.

The road consists of all four classifications: international (section 3), primary (section 3), secondary (sections 2 and 3), and local (sections 1 and 3), where secondary roads have a roadway width varying between 5 m and 8 m, and local sections have a width varying between 4 m and 6 m, as shown in Table 0-2. Refer to Figure 0-1 for road classification and Figure 0-2 for the road alignment.

Classification	Width (m)
International Roads	10-14
Local Roads	4-6
Primary Roads	8-10
Primary Roads (highways)	10-14
Secondary Roads	5-8

Table 0-2American Association of State Highway and Transportation Officials AASHTO 2018

1.11.2 Baalbek R6b (Tamnine Al-Tahta – Tamnine Al-Faouqa)

Baalbek R6b is located in Baalbek Caza and consists of two alignments or sections that have a combined length of 5.0 km.

- Section 1 starts at Tamnine Al-Tahta, at an elevation of 927 m, slightly descends to reach its minimum elevation of 909 m, then ascends until it briefly enters and ends at Tamnine Al-Faouqa (at 989 m)
- Section 2 consists of a short 1 km segment in Tamnine Al-Faouqa that starts at an elevation of 990 m and ascends, ending at its maximum elevation of 1,037 m.

The road is classified as a local road (Figure 0-1). Refer to Figure 0-3 for the road alignment.

1.11.3 Baalbek R12 (Baalbek – Nahle – Younine)

Baalbek R12 is located in Baalbek Caza and consists of a single alignment with a total length

of 17.0 km.

It starts at Baalbek, at an elevation of 1,141 m, ascends to reach Nahle at 1,278 m, where it witnesses minor changes in elevation to reach a maximum of 1,304 m, then descends until it ends in Younine at its lowest elevation of 1,023 m.

The road is classified as a secondary road (Figure 0-1). Refer to Figure 0-4 for the road alignment.

1.12 **Project Activities**

1.12.1 <u>Baalbek R3</u>

The road cross sections and safety conditions assessment are provided in a separate technical report provided by the engineers (TEAM International).

In summary, the safety assessment showed that maintenance and addition of safety barriers (such as above retaining walls) is required at some locations (mainly in section 3). Traffic signs and marking were also not in a satisfactory condition on most of the road.

Drainage maintenance is required, mostly on section 1 and section 3, while lighting rehabilitation is necessary throughout the three sections.

As for pavement conditions, milling and overlay is generally required on all three sections throughout their lengths, barring small parts of sections 1 and 3 and a large part of section 2 which require pavement reconstruction.

For relevant data regarding this road, refer to Table 0-4, Table 0-5, Table 0-6, and Figure 0-2.

The legend for abbreviations used in Figure 0-2 and latter maps showing work activities is displayed in Table 0-3 below.

Abbreviation	Description
P.R.C.	Pavement Reconstruction
M&O	Milling & Overlay
0	Overlay
E.C.	Edge Curb Construction
S.B.	Safety Barrier Construction
R.W.	Retaining Wall Construction
F.W.	Foot Wall Construction
C.C.C.	Covered Concrete Channel Installation
SR	Steel Guard Rail

Table 0-3 Legend for work station activities

Beg	End	Cadastral Area Name	Road Classification	Urban / Rural	Drainage Assessment	Pavement Assessment	Road Safety Assessment		Lighting Assessment
0+000	0+400	Baalbek	Local	Rural	Rehabilitation	Milling & Overlay	Marking & Improvements	Signage	Acceptable
0+400	1+300	Baalbek	Local	Rural	Covering	Reconstruction	Marking & Improvements	Signage	Acceptable
1+300	2+200	Baalbek	Local	Rural	Installation	Milling & Overlay	Marking & Improvements	Signage	Acceptable
2+200	6+400	Baalbek - Haouch Tall Safiye	Local	Rural	Acceptable	Overlay	Marking & Improvements	Signage	Rehabilitation & Addition
6+400	7+540	Haouch Tall Safiye - Haouch Barada	Local	Rural	Acceptable	Milling & Overlay	Marking & Improvements	Signage	Rehabilitation & Addition

Table 0-4 Existing road condition survey – Baalbek R3 Section 1

Source: TEAM International, processed by Geoflint

Table 0-5 Existing road condition survey – Baalbek R3 Section 2

Beg	End	Cadastral Area Name	Road Classification	Urban / Rural	Drainage Assessment	Pavement Assessment	Road Safety Assessment	Lighting Assessment
0+000	0+600	Douris	Secondary	Urban	Acceptable	Overlay	Marking & Signage Improvements	Rehabilitation
0+600	2+200	Douris	Secondary	Rural	Acceptable	Reconstruction	Marking & Signage Improvements	Rehabilitation

Source: TEAM International, processed by Geoflint

Table 0-6 Existing road condition survey – Baalbek R3 Section 3

Beg	End	Cadastral Area Name	Road Classification	Urban / Rural	Drainage Assessment	Pavement Assessment	Road Safety Assessment	Lighting Assessment
0+000	1+920	Douris – Ain Bourday	Local	Rural	Rehabilitation	Overlay	Marking & Signage Improvements	Acceptable
1+920	2+620	Ain Bourday - Baalbek	Local	Rural	Acceptable	Overlay	Marking & Signage Improvements	Acceptable
2+620	4+220	Ain Bourday	Secondary	Rural	Installation	Milling & Overlay	Safety barrier rehabilitation	Acceptable

Geoflint s.a.r.l, Lebanon

Road and Employment Project (REP)

ESMP Report Baalbek Caza

Republic of Lebanon - Council for Development and Reconstruction Team International- Engineering & Management Consultants

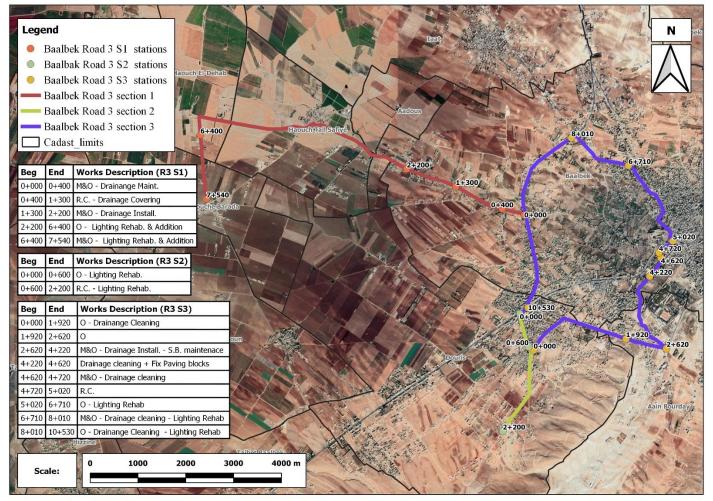
8+010	10+550	Douris	International	Kurai	Kenadintation	Overlay	Marking & Improvements	Signage	Kenaoimation
8+010	10+530	Baalbek -	International	Rural	Rehabilitation	Overlay	Improvements Marking &	Signago	Rehabilitation
6+710	8+010	Baalbek	Primary	Urban	Rehabilitation	Milling & Overlay	Marking &	Signage	Rehabilitation
							Improvements		
5+020	6+710	Baalbek	Primary	Urban	Acceptable	Overlay	Marking &	Signage	Rehabilitation
			-		-		Improvements	2 0	-
4+720	5+020	Baalbek	Primary	Urban	Acceptable	Reconstruction	Marking &	Signage	Acceptable
							Improvements		-
4+620	4+720	Baalbek	Primary	Urban	Rehabilitation	Milling & Overlay	Marking &	Signage	Acceptable
							Improvements		_
4+220	4+620	Baalbek	Secondary	Urban	Rehabilitation	Acceptable	Marking &	Signage	Acceptable

Source: TEAM International, processed by Geoflint

Road and Employment Project (REP)

Republic of Lebanon - Council for Development and Reconstruction Team International- Engineering & Management Consultants

Figure 0-2 Work stations with road rehabilitation activities along Baalbek R3 alignments



Source: Geoflint s.a.r.l. & TEAM International, 2020

1.12.2 Baalbek R6b

In summary, the safety assessment showed that maintenance and addition of safety barriers (such as above retaining walls) is required at some locations, most notably near section 1 which contains a crossing with the Litani river. Traffic signs, information signs, and marking are absent all throughout the road's length.

Although the present drainage channels are generally sufficient, drainage maintenance is required on both sections in order to ensure proper drainage and that no overflow occurs to the nearby channels leading to the Litani River. Also, additional lighting is required on the first half of section 1.

As for pavement conditions, milling and overlay is required on section 2 and the second half of section 1 while pavement reconstruction is required on the first half of section 1.

For relevant data regarding this road, refer to Table 0-7, Table 0-8, and Figure 0-3.

Table 0-7 Existing road condition survey – Baalbek R6b – Section 1

Beg	End	Cadastral Area Name	Road Classification	Urban / Rural	Drainage Assessment	Pavement Assessment	Road Safety Assessment	Lighting Assessment
0+000	2+100	Tamnine Al-Tahta	Local	Rural	Rehabilitation	Reconstruction	Marking & Signage Improvements	Addition
2+100	3+900	Tamnine Al-Tahta – Tamnine Al-Faouqa	Local	Urban	Rehabilitation	Overlay	Marking & Signage Improvements	Acceptable

Source: TEAM International, processed by Geoflint

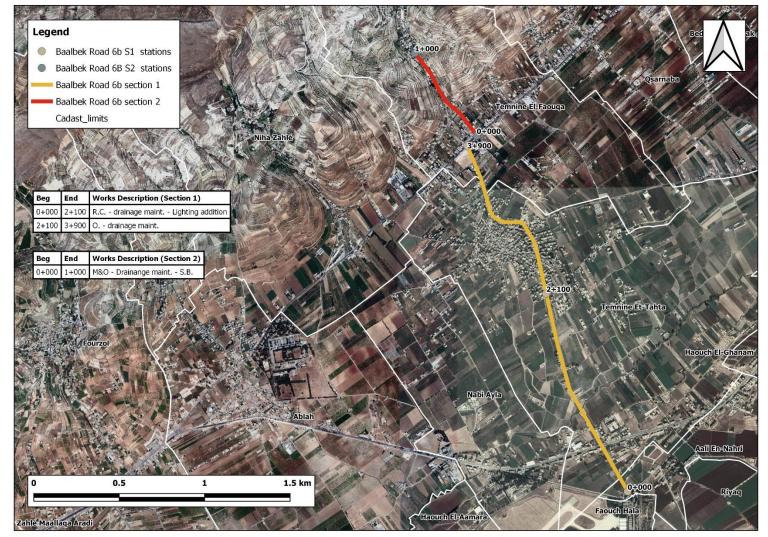
Table 0-8 Existing road condition survey – Baalbek R6b – Section 2

Beg	End	Cadastral Area Name	Road Classification	Urban / Rural	Drainage Assessment	Pavement Assessment	Road Safety Assessment	Lighting Assessment
0+000	1+000	Tamnine Al-Faouqa	Local	Rural	Rehabilitation	Milling & Overlay	Construction of Safety Barrier	Acceptable

Source: TEAM International, processed by Geoflint

Road and Employment Project (REP) Republic of Lebanon - Council for Development and Reconstruction Team International- Engineering & Management Consultants ESMP Report Baalbek Caza

Figure 0-3 Work stations with road rehabilitation activities along Baalbek R6b alignments



Source: Geoflint s.a.r.l. & TEAM International, 2020

1.12.3 <u>Baalbek R12</u>

In summary, the safety assessment showed that, while some concrete barriers were encountered near culverts and retaining walls, the majority of the road length is flat and does not require any safety barriers. Traffic signs, information signs, and marking are absent throughout the road's length. Therefore, traffic signs and marking will be added as needed taking into account the rural nature of the road.

No existing drainage system was seen except at the start of the road near Baalbek and in the towns of Nahle and Younine. Other sections do not seem to have any utilities. Very few earth ditches were encountered which seems to be normal in agricultural areas. Thus, some drainage channel covering and installation is required on some sections of the road. Also, lighting rehabilitation is required throughout the road's length.

As for pavement conditions, some milling and overlay is required on the first half of the road while the second half is in a generally acceptable condition.

For relevant data regarding this road, refer to Table 0-9 and Figure 0-4.

Road and Employment Project (REP) Republic of Lebanon - Council for Development and Reconstruction Team International- Engineering & Management Consultants

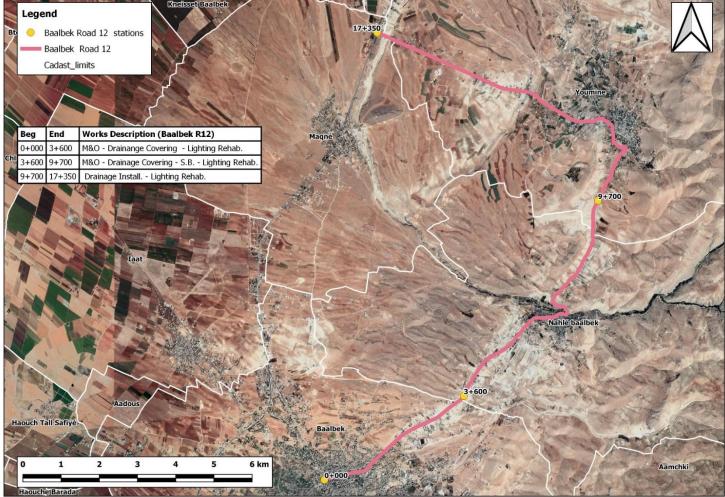
Table 0-9 Existing road condition survey – Baalbek R12

Beg	End	Cadastral Area Name	Road Classification	Urban / Rural	Drainage Assessment	Pavement Assessment	Road Safety Assessment	Lighting Assessment
0+000	3+600	Baalbek	Secondary	Rural	Covering	Milling & Overlay	Marking & Signage Improvements	Rehabilitation
3+600	9+700	Nahle – Younine	Secondary	Rural	Covering	Milling & Overlay	Marking & Signage Improvements	Rehabilitation
9+700	17+350	Younine	Secondary	Rural	Installation	Acceptable	Marking & Signage Improvements	Rehabilitation

Source: TEAM International, processed by Geoflint

Road and Employment Project (REP) Republic of Lebanon - Council for Development and Reconstruction Team International- Engineering & Management Consultants ESMP Report Baalbek Caza





Source: Geoflint s.a.r.l. & TEAM International, 2020

1.13 Contractor's Equipment and Materials

The contactor's equipment needed for the rehabilitation activities are presented in Table 0-10. The quantities of raw materials to be used during the rehabilitation phase are presented in Table 0-11).

Contractor 's Equipment	
Description	No
Excavator	5
Shovel	5
Bob cat	7
Pick-up	6
Truck	9
Water tank	6
Steel roller	5
Conc. transit mixer	5
Asphalt cutter	6
4x4 Vehicles	6
Vehicles	8
Plate compactor	8
Asphalt Paver	3
Jack Hammer	5

Table 0-11 Quantities of main materials to be used during the whole period of the rehabilitation works

Material	Unit	Quantity
Excavated Volume	m ³	29,000
Retaining Walls	m	140
Culverts	Number	12
Sidewalks	m	9,500
Construction Material	m ³	104,900

1.14 Site Rehabilitation Staffing

It is estimated that rehabilitation works for Baalbek roads will require a total of 18 months. Moreover, around 199 workers will be involved in rehabilitation activities. These workers must be hired preferably from the surrounding local communities (including Syrian labors that reside in the concerned project areas) (Table 0-12)

Table 0-1	2 Contractor	's Personnel
-----------	--------------	--------------

Contractor 's Personnel					
Project Manager	1				
Civil Engineer	6				
Surveyor	6				
Foreman	6				
Watchman	6				
Skilled labor	30				
Labor	84				
Steel fixer	12				
Carpenter	12				
Operator	30				

Office boy	6
Total	199

1.15 Site Facilities & Infrastructure

The Project site will not include any facilities on-site including site offices for Engineers and for the Contractor, laborers camps, lodging on site, containers, power generators and repair garages.

During the work implementation, the Contractor will have to rent a flat located in the Project area to serve as a Project Offices. These offices will be used by the Contractor Engineers, technical skilled workers and Supervising Consultants. The flat will be equipped with toilet, kitchen (including drinking water and appliances), lockers and other supplies needed for the daily administrative activities. It might also serve as a meeting point for all Project workers at the start and end of their shifts.

The work implementation will also require unskilled workers (laborers) needed to perform earthworks on-site. The Contractor will be encouraged to hire laborers from the local community living in the Project area. During working hours, laborers will be entitled with a one-hour break on-site. Usually, every laborer brings from home his own food and drinking water. The on-site rest point will be decided by the Contractor at the time of works.

The Contractor will have to service the on-site with portable cabin toilet. The porta cabin will be mobile and its placement depends on the length of the work zone. Accordingly, the Contractor will have to move it based on the progress of rehabilitation works. The Contractor should link the porta cabin toilet to the existing wastewater network. In case the network is not available within the work zone, the Contractor will need to link it to a polyethylene storage tank and the Supervising Consultant shall inspect it on a regular basis and ensure the application of proper mitigation measures as guided in section 6.1.1. Mitigation measures include inspecting for leaks and ensuring that the tank is either transported to a nearby WWTP or taken (pumped out) by a specialized contractor.

For vehicles and equipment, the Contractor will have to rent a land within the Project area. This land should be fenced and used for parking purpose only. The Contractor shall not perform any repair on site and is obliged to execute vehicles and equipment maintenance in a repair shop preferably located within the Project area.

Description of the Environment and Social Context

The environmental and social baseline assessment is a key component in any ESMP study. This assessment will grant an initial assessment of all existing phenomena and conditions in the study area and within the area of influence before the implementation of the project. The aim is to identify key environmental and social issues/impacts that need to be mitigated and monitored during project implementation.

1.16 Physical Environment

1.16.1 <u>Topography</u>

Roads under consideration are Baalbek R3 (Douris – Ain Bourday – Baalbek – Haouch Tall Safiye – Haouch Barada), R6b (Tamnine Al-Tahta – Tamnine Al-Faouqa), and R12 (Baalbek – Nahle – Younine) located in Baalbek caza. The variation in mean sea level elevations of the vertical alignments are shown in Table 0-1 and the elevation contour lines are shown consecutively in (Figure A to Figure F in Annex 1).

Road	Cadastral Area Name		Altitude Range (m)	Mean Elevation (m)	
	Section 1	Baalbek – Haouch Tall Safiye – Haouch Barada			
Baalbek R3	Section 2	Douris	1,009 - 1,208	1,098	
	Section 3	Douris – Ain Bourday – Baalbek			
Baalbek R6b	Section 1	Tamnine Al-Tahta – Tamnine Al-Faouqa	909 - 1.037	956	
	Section 2	Tamnine Al-Faouqa	,057		
Baalbek R12	Baalbek – N	Nahle – Younine	1,023 - 1,304	1,190	

Table 0-1 Mean sea level elevations of Baalbek roads

1.16.2 <u>Geology</u>

The geology of the studied roads was investigated for outcropping formations, subsurface stratigraphy, structure (faults, folds, seismic, etc.), hydrogeology (groundwater and sea water intrusions) and hydrology (surface water).

(1)Baalbek R3

The outcropping lithological formations in and around the study area belong to the Quaternary, Neogene, Paleogene, and Cretaceous geological time periods (Figure G, Figure H, and Figure I in Annex 1). The road crosses the formations shown in Table 0-2.

Geology	Name	Description
Q	Quaternary formation belonging to the Quaternary age	This formation can reach a thickness of 100 m and typically consists of sandy beaches, detrital LS, conglomerates, volcanic coastal or alluvial deposits
N- mL	Middle Miocene Neogene	Thickness between 300m to 400m. Consists of reefy marl limestone with continental conglomerates and a sequence on fractured limestone.
E _{2b}	Eocene	Thickness between 200m to 600m. This layers mainly consists of chalky limestone with some marly nummulitic limestone.
C5	Maameltain / Ghazir Limestone, Turonian unit	mainly composed of hard crystalline and micritic limestone to dolomitic limestone, creamish white to brown in color, while the weathered color is mainly gray. Limestone / dolomitic limestone are highly karstified and within this formation, geodes of different sizes filled or voided are recorded. This Formation is combined with C4c outcrop and can only be distinguished by microfossils. Thickness between 200m to 300m.
C ₆	Chekka	Chalky marl, chalky marly limestone, and sometimes siliceous limestone, thin to medium bedded, highly jointed. Thickness between 100m to 500m.

Table 0-2 Geological outcro	ons exposed	along Baalbek R	3 alignment
Table 0-2 Ocological outer	ps caposcu	along Daalber h	5 angiment

Source: Dubertret, (1945)

(2)Baalbek R6b

The outcropping lithological formations in and around the study area belong to the Quaternary and Neogene time periods (Figure J and Figure K in Annex 1). The road crosses formations Q and N-mL shown in Table 0-2.

(3)Baalbek R12

The outcropping lithological formations in and around the study area belong to the Quaternary, Neogene and Cretaceous geological time periods (Figure L in Annex 1). The road crosses formations Q, N-mL, and C6 shown in Table 0-2.

1.16.3 <u>Hydrogeology</u>

Geological units can be defined as aquifer or aquiclude in terms of storing and transmitting water, and these types depend on the geological environment in which they occur.

An aquifer can be a subsurface rock or sediment unit that is porous and permeable, high enough that it stores and transmits useful quantities of water. Aquifers are divided into the following categories:

- Confined: overlain by an impermeable rock unit,
- Unconfined: that is not overlain by an -impermeable rock unit, where the water in this aquifer is under atmospheric pressure and is recharged by precipitation that falls on the land surface directly above the aquifer,
- or Semi-confined: partially confined, or overlain, by gravel, sand, silt or soil layers of low permeability through which recharge and discharge can still occur.

Aquiclude is a geological formation which, although porous and capable of absorbing water, does not permit its movement at rates sufficient to furnish an appreciable supply for a well or spring. Alternatively, it could be an impermeable body of rock or stratum of sediment that acts as a barrier to the flow of groundwater.

The study area for Baalbek Caza roads is characterized by the presence of aquifer, aquiclude and open semi-aquifers within the various formations:

- Aquifers in the area are Maameltain / Ghazir Limestone, Turonian unit (C5), and Eocene E2b. The limestone formation forms a main part to the study area and is the most important karstic system in the study area characterized by a significant amount of groundwater flowing in channels, faults and fractures. These fractures include solution joints, solution pits, lapiaz, grooves and sinkholes. Cavities in the rocks are often filled with calcite and cave deposits.
- Aquiclude along the area is the (C6) Chekka formation. These deposits constitute an aquiclude due to the presence of marls and marlstones with low hydraulic conductivity. However, low to medium discharge springs are present in this formation.
- Semi-Aquifers in the area are the N- mL Middle Miocene Neogene and Quaternary (Q) formations, which are composed of sand, with very high permeability, and clay, with low permeability are present within these deposits. In relation to permeability and porosity, there are no important fractures or joints within these formations that is why they are classified as a semi-aquifer.

(1)Baalbek R3

Section 1

The road alternates between 7 (Neogene semi aquifer) and 9 (Quaternary semi aquifer). The latter outcrops exhibit both porous formations with good permeability (class 7) and poor permeability (class 9). Good permeability increases the likelihood that any accidental spilled liquids on the surface percolate or infiltrate to the subsurface aquifers therefore increasing groundwater contamination. In addition, the ability of particles to flow inside the recorded aquifer depend on its transmissivity. In the context of this road, both aquifers have a poor variable transmissivity, therefore the ability of a contaminated particle to spread is limited and contamination if any will stay local. Refer to Figure M in Annex 1.

This section is in close proximity of Ain Allaq spring at station 6+400 which is considered a sensitive location due to the possible presence of surface channels or other water bodies.

Section 2

The road alternates between 7 (Neogene semi aquifer) and 20 (Neogene non-aquiferous). The class 20 formation consists of a semi-permeable material but with very weak transmissivity, and it does not host any water holding aquifer. In this case contamination is highly unlikely. Refer to Figure N.

Section 3

The road alternates between 4 (Eocene aquifer), 6 (Eocene semi aquifer), and 17 (cretaceous non-aquifer). Both 6 and 17 classes have a low to weak permeability limiting the infiltration of any accidental spillages. However, if contamination was able to reach the subsurface, the Eocene aquifer of class 4 exhibits a high transmissivity which increases the magnitude of groundwater contamination and spread (if any). Refer to Figure O.

Solid waste disposal or wastewater discharge on open ground should be avoided in general and banned in sensitive location such as aquiferous formations with high transmissivity

(2)Baalbek R6b

Section 1 of this road falls on a porous formation but with poor permeability (9 - Quaternary semi aquifer). The formation exhibits a subsurface semi-aquifer with poor transmissivity. Section 2 alternates between 7, 9, and 20. Class 7 (Neogene semi aquifer) exhibits a porous formation with good permeability therefore increasing the risk of contamination if accidental spills occur.

Moreover, section 1 of this road crosses several winter drainage channels and the Litani River in between stations [0+000 and 2+100]. This crossing is considered a sensitive location as accidental spills easily find their way into the river.

(3)Baalbek R12

This road alternated between all the aforementioned formations of Baalbek R3 and R6b, therefore similar reasoning applies. Moreover, the road is in close proximity to Younine spring (<200m) after station 9+700.

Summary

In general, Baalbek roads are not considered highly sensitive in terms of likelihood of groundwater contamination due to the nature of the surface outcrops. However, there are some sensitive locations that might affect surface water bodies for example the crossing with the Litani River (section 1 of Baalbek R6b) and proximity to two springs (Ain Allaq (Baalbek R3 section 1) and Ain Younine (Baalbek R12).

Republic of Lebanon - Council for Development and Reconstruction Team International- Engineering & Management Consultants

Table 0-3 Legend of the hydrogeology maps (in Annex 1)

Geology	Geology Class Groundwater Sheets		Permeability	LITHOLOGIE		FLOWS OF the	PROBABLE INSTANTANEOUS	Transmissivity m ² /sec
Class				FACIES		SOURCES I/sec.	FLOWS OF THE WORKS I/sec.	
4	Karstic Wide watertable	Formations and rich	High	ReeflimestonesThickness:100 to 800m.	Nummulitic - Eocene	100-1000	<100	$\begin{array}{rrrr} 10^{-4} & \leq & T & \leq & 10^{-2} \\ Often High \end{array}$
6	Wide wa Group Formation	ter table in Karstic 18	Low	Limestone, marl Thickness: 100 to 300 m.	Nummulitic - Eocene	<100	<50	$10^{-4} \le T \le 10^{-3}$ Poor
7	IN POROUS FORMATIONS	Water Table extended	Medium	Coarse conglomerate torrential - marly conglomerates Thickness: 500 to 600 m.	Neogene Miocene and Pliocene (continental facies)	<100 OR discharges diffuse dispersed	<30	<10 ⁻³ Poor or changing
9			Poor	Silt and "terra rossa" Thickness: 600 m.	Quaternary	Diffuse Discharge	<10	Poor with weak very changing
17	Areas generally without water table or a very local water table		Weak	Marl and marl- limestone thickness: 100 to 200 m.	Cretaceous, Senonian, and Eocene base	-	Very weak	Very weak
20			Semi permeable	Marl and calcites Thickness: ~ 900 m.	Neogene (Facies continental).			Weak with very weak

Table 0-4 Hydrogeology classes passing in Baalbek roads

Road (Baalbek)	Geology Class						
	4	6	7	9	17	20	
R3	Х	Х	Х	Х	Х	Х	
R6b			Х	Х		Х	
R12	X	X	Х		X		

1.16.4 <u>Climate and Meteorology</u>

The climate and meteorological parameters play a vital role in transport and dispersion of pollutants in the atmosphere. Thus, the collection and analysis of meteorological information, including primarily precipitation, ambient temperature, wind direction and speed, are essential data for adequately assessing environmental impacts. The most significant meteorological parameters that influence the direct environmental impacts at the proposed project are: wind due to its ability to carry dust and odors to nearby communities; and precipitation due to its ability to enhance the infiltration of accidental spills and contaminated rehabilitation wastewater within the area depending on site operation procedures. Meteorological data are obtained either from the closest available stations and whenever not available satellite data are used and referenced in the text.

(1)Baalbek R3 & R12

Precipitation rates

Precipitation in the summer season between the month of June and September is negligible (~ 12.5 mm) along the road (Figure S in Annex 1). The highest precipitation is recorded in February with an average value of 137 mm and the total annual precipitation is 631 mm.

<u>Temperature (Land Surface)</u>

The hottest month in the area is August (30.7 °C) and the coldest month is January (1.9 °C). Fluctuations in the temperature values are shown in Figure T (see Annex 1).

(2)Baalbek R6b

Precipitation Rates

Precipitation in the summer season between the month of June and September is negligible (~8.4 mm) along the road (Figure U in Annex 1). The highest precipitation is recorded in February with an average value of 128 mm and the total annual precipitation is 552 mm.

<u>Temperature (Land Surface)</u>

The hottest month in the area is August (30.4 °C) and the coldest month is January (1 °C). Fluctuations in the temperature values are shown in Figure V (in Annex 1).

Wind Records

Dominant wind in the area is wind that blows from the West towards the East with speeds varying between 0.3 m/s and 8m/s. Refer to Figure W for distribution of wind speed, direction, and frequency.

1.16.5 <u>Air quality and Noise</u>

a) Air Quality

Air quality is an essential component in assessing social wellbeing and health status of a community. Developing baseline information will help in comparing the impacts of the project relative to the existing conditions. Ambient air quality data was gathered from the UNDP project "Air quality assessment in an East Mediterranean country: the case of Lebanon" which is based at the Ministry of Environment. The UNDP/MoE monitors the criteria pollutants: Particulate Matter (PM), Ozone (O₃), Carbon monoxide (CO), Nitrogen dioxide (NO₂), Sulfur dioxide (SO₂) which are recognized by national and international organizations as good indicators of anthropogenic emissions.



Figure 0-1 Air quality cells for Baalbek roads

Source: MoE, 2019

Cell ID	NO ₂	O 3	PM10	PM2.5	SO ₂	СО
1	11.45	77.74	13.89	12.31	7.23	240.79
2	17.33	74.05	14.69	13.04	9.95	312.72
3	7.34	83.95	12.73	11.17	5.26	209.81
4	12.65	76.22	14.85	13.29	7.62	264.34
5	16.39	74.73	15.31	13.64	9.53	290.55
6	27.86	66.35	16.71	14.97	17.14	383.82
7	7.34	85.43	12.74	11.19	5.44	209.67
8	19.28	73.94	15.50	13.80	10.04	344.52
9	9.92	82.99	13.63	12.02	6.68	238.04
10	33.02	61.53	18.62	16.76	15.85	588.35
11	31.19	63.88	18.65	16.70	14.63	549.72
Average	17.62	74.62	15.21	13.54	9.94	330.21
Lebanese Ambient Air Quality standards, Decision 52/1	100	100	80	-	80	10,000
NAAQS, EPA	107.6	147.7	150	35	84.6	11,070
Exposure Duration	1 year	8 hours	24 hours	24 hours	1 year	8 hours

Table 0-5 Ambient air quality in µg/m³ for Baalbek roads

The average concentration of the chosen criteria pollutants presented in Table 0-5 above show good ambient air quality along the roads as the numbers are much less than permissible limits

presented in the national guidelines (Decision 52/1) and the international USEPA National Ambient Air Quality Standards (NAAQS) standards.

b) Noise

Noise levels were measured at each of the road sections using a handheld decibel meter. The meter used is of type Nady DSM-1X Specs having an accuracy of ± 1.4 dB with a frequency range of 31.5 to 8,000 Hz.

Measurements were taken based on the working stations assigned by TEAM INTERNATIONAL. The schedule of the acoustic survey was planned based on availability of transportation, availability of the handheld decibel meter, availability of staff, and availability of time.

(1)Baalbek R3

Results are reported in Table A (in Annex 1), showing minimum, equivalent continuous A-weighted sound level, maximum, allowable noise level according to Lebanese guidelines, and date and time of acquisition per road work station. Measured sound exposure levels varied from as low as 33.9 decibels (dB) to as high as 91.9 (dB), where the equivalent continuous noise level (L_{eq}) varied between 51.2 (dB) and 72.4 (dB) along the whole road section. The road has an average L_{eq} of 60.6 (dB).

A study done in 2004 aimed at comparing magnitudes of different sound pressure values (dB) with the noise generated from an ordinary conversation (refer to Table D in Annex 1). In this context, on average, a person walking along Baalbek R3 will experience an average sound magnitude of 60 (dB), which is equivalent to the sound pressure generated by an ordinary conversation.

(2)Baalbek R6b

Similar to the above, measured sound exposure levels (Table B in Annex 1) varied from as low as 45.4 decibels (dB) to as high as 84.4 (dB), where the equivalent continuous noise level (L_{eq}) has an average of 64.6 (dB).

Similarly, with reference to Table D (in Annex 1), a person walking along Baalbek R6b will experience a sound magnitude of 64.6 (dB), which falls between the sound generated by an ordinary conversation or twice as loud.

(3)Baalbek R12

Similar to the above, measured sound exposure levels (Table C in Annex 1) varied from as low as 34.9 decibels (dB) to as high as 69.8 (dB), where the equivalent continuous noise level (L_{eq}) has an average of 52.4(dB).

Similarly, with reference to Table D (in Annex 1), a walking along Baalbek R12 will experience a sound magnitude of 52 (dB), which is half as loud as an ordinary conversation.

Wind Records

Several weather monitoring stations are distributed all over Lebanon. However, many stations have malfunctioned over the years due to lack of maintenance. In addition, the data is not freely or easily available due to various logistical reasons.

In the context of Baalbek Caza, weather monitoring stations are absent. In this case, this report will use publicly available modelled or prognostic data provided by meteoblue. Meteoblue is a prognostic climate model that has more than 220 million data points and a resolution of 30 arc seconds, with a spatial resolution of maximum 30 km, and has been collecting climate data from the year 1982 until 2012 (30-year period).

1.17 Biological Environment and Land use/Land Cover

In the context of this ESMP for the road rehabilitation project in Baalbek Caza, the direct influence area concerns existing roads. Consequently, a rapid biological assessment has been carried out to draw the ecological profile of the adjacent areas to the concerned road, assess key habitats and flora diversity to identify those species endangered or IUCN-listed that are at added risk from the proposed project. This will serve the management plan and the mitigation measures that will be taken in order to reduce the project's potential impact on the local environment.

The assessment was based on field surveys and generated Land use/Land Cover (LULC) maps for each studied road.

1.17.1 Field Survey

Dates, Methodology, and Limitations

Given the limited timeframe of this study, a single field visit was set for each road (not necessarily during the best period for field visits due to time limitations). The field investigation did not aim for an exhaustive inventory of the biodiversity of the project area but a general overview of present species (mainly flora) and habitats. This general approach allows the identification of the conservation status of the natural habitats.

Moreover, LULC maps were generated for each road and compiled with site visits observations with respect to adjacent key habitats to the concerned roads.

Walking transects were recognized to obtain an understanding of the vegetation communities in the area and record existing species. Knowing that a single visit is not enough, the study had to consider some species as potentially present. Moreover, it was difficult to perform a complete faunal survey. Thus, information on fauna does not only include the encountered species during the field visit, but also potential species were considered in this assessment (fauna listing is only provided for roads that involve rich habitats). The potentiality of presence of a species was based on: (a) the occurrence of the species habitat; (b) observations of the species; and (d) related scientific papers.

1.17.2 Evaluation Criteria

Various regulatory and scientific criteria allow organizing in a hierarchy the importance of

habitats and species observed in a given area. These criteria include the endemism, rarity, the ecological importance (key species, specialized species, etc.); the biological status (migratory species, breeding species, etc.); and the biological susceptibility.

There is no list of protected species in Lebanon. The protected species are therefore considered based on international conventions for which Lebanon is part of and the IUCN Middle East red list. In this assessment, the ecological value of species was based on their local ecological importance (distribution of species and degree of endemism (Tohmé and Tohmé, 2014) and IUCN classification).

1.17.3 <u>Results</u>

Study Area

Baalbek R3 (Douris – Ain Bourday – Baalbek – Haouch Tall Safiye – Haouch Barada)

Project settlement

Baalbek R3 is located in Baalbek Caza and consists of three sections or alignments that have a combined length of 24.0 km.

- Section 1 starts at Baalbek, passes through Haouch Tall Safiye, and ends in Haouch Barada
- Section 2 consists of a short 2.2 km segment in Douris that starts at an elevation of 1,114 m, slowly ascends to reach 1,127 m midway, ends at its highest elevation of 1,138 m.
- Section 3 starts at Douris (at 1,123 m), passes through Ain Bourday passes through Baalbek, and then briefly re-enters Douris where it ends at an elevation of 1,115 m.

The road is settled at an altitude ranging between 1,114 and 1,127 m, thus the studied area covers the Supra-Mediterranean' zones. According to CORINE classification, the Supra-Mediterranean zone ranges from 1,000 to 1,500. The altitudinal range plays an important role in plant composition (Abi Saleh, 1996).

Natural Habitats and Associated Flora

The main encountered habitats that are adjacent to Baalbek R3 are primarily artificial areas, agricultural areas and grasslands as per field visit and the LULC map provided by the National Center for Scientific Research. Refer to Figure X, Figure Y, and Figure Z (in Annex 1).

The studied road involves a path that is already under anthropogenic influences. The road is mainly bordered by human settlements and agricultural lands. More specifically, section 1 of Baalbek R3 consists of agricultural terraces and fallow lands. Further section 1 is in close proximity to Ain Allaq spring at station 6+400 which is considered a sensitive location due to the possible presence of surface channels or other water bodies. Similarly, section 2 consists mainly of agricultural and bare lands and section 3 consists of greenhouses, agricultural terraces (including orchards and vineyards) between stations 0+000 and 8+010, residential areas between stations 6+710 and 4+220 and degraded grasslands and scrublands where grazing is practiced – riparian ecosystems are also found between stations 4+220 and 1+920.

Given that the studied road does not involve rich ecosystems, no listing of flora or fauna will be provided for this road.

Habitats types in LULC Map	Field visit observation
	Agricultural terraces
Agricultural areas	Fallow lands
	Cultivated trees
	Degraded grasslands
Grasslands	Scrublands and grasslands used for grazing, agriculture and forage
	Riparian habitats
Artificial areas	Residential and industrial areas

Table 0-6 Main	Habitats encounte	ered along Baalbek R3

Figure 0-2 Agricultural lands bordering the Baalbek R3



Baalbek R6b (Tamnine Al-Tahta – Tamnine Al-Faouqa)

Project Settlement

Baalbek R6b is located in Baalbek Caza and consists of two alignments or sections that have a combined length of 5.0 km.

- Section 1 starts at Tamnine Al-Tahta, at an elevation of 927 m, slightly descends to reach its minimum elevation of 909 m, then ascends until it briefly enters and ends at Tamnine Al-Faouqa (at 989 m)
- Section 2 consists of a short 1 km segment in Tamnine Al-Faouqa that starts at an elevation of 990 m and ascends, ending at its maximum elevation of 1,037 m

The road is settled at an altitude ranging between 909 and 1,037 m, thus the studied area covers the 'Eu-Mediterranean' and 'Supra-Mediterranean' zones. According to CORINE classification, the Eu-Mediterranean' zone ranges from 500 to 1,000 m, whereas, the Supra-Mediterranean zone ranges from 1,000 to 1,500. The altitudinal range plays an important role in plant composition (Abi Saleh, 1996).

Natural Habitats and Associated Flora

The main encountered habitats that are adjacent to Baalbek R6b are primarily artificial areas and agricultural areas as per field visit and the LULC map provided by the National Center for Scientific Research. Refer to Figure AA and Figure BB (in Annex 1).

The studied road involves a path that is already under anthropogenic influences. The road is mainly bordered by human settlements and agricultural lands. More specifically, section 1 of Baalbek R6b consists of agricultural terraces and fallow lands, whereas section 2 consists of residential and agricultural areas (agricultural terraces, cultivate trees bordering the roads and bare lands). It is important to note that section 1 crosses several winter drainage channels and the Litani River in between stations [0+000 and 2+100]. This crossing is considered a sensitive location as accidental spills easily find their way into the river.

Given that both sections do not involve rich ecosystems, no listing of flora or fauna will be provided for this road.

Habitats types in LULC Map	Field visit observation
Agricultural areas	Agricultural terraces Fallow lands Cultivated trees Riparian habitats
Artificial areas	Residential and industrial areas

Table 0-7 Main Habitats encountered along Baalbek R6b

Figure 0-3 Cultivated trees and degraded grasslands bordering Baalbek R6b



Baalbek R12 (Baalbek – Nahle – Younine)

Project Settlement

Baalbek R12 is located in Baalbek Caza and consists of a single alignment with a total length of 17.0 km. It starts at Baalbek, at an elevation of 1,141 m, ascends to reach Nahle at 1,278 m, where it witnesses minor changes in elevation to reach a maximum of 1,304 m, then descends until it ends in Younine at its lowest elevation of 1,023 m.

The road is settled at an altitude ranging between 1,023 and 1,304 m, thus the studied area covers the 'Supra-Mediterranean' zone. According to CORINE classification, the Supra-

Mediterranean zone ranges from 1,000 to 1,500. The altitudinal range plays an important role in plant composition (Abi Saleh, 1996).

Natural Habitats and Associated Flora

The main encountered habitats that are adjacent to Baalbek R12 are primarily artificial areas and agricultural areas as per field visit and the LULC map provided by the National Center for Scientific Research. Refer to Figure CC (in Annex 1).

The studied road involves a path that is already under anthropogenic influences. The road is mainly bordered by human settlements, agricultural terraces and fallow lands. Given that the roads do not involve rich ecosystems, no listing of flora or fauna will be provided for this road.

It is important to mention that the road is in close proximity to Younine spring (<200m) after station 9+700.

Table 0-8 Main Habitats encountered along Baalbek R12

Habitats types in LULC Map	Field visit observation
Agricultural areas	Agricultural terraces Fallow lands
Agricultural areas	Cultivated trees Greenhouses,
Artificial areas	Residential and industrial areas

Figure 0-4 Agriculture poly tunnel greenhouse bordering Baalbek R12



Figure 0-5 Residential units and agricultural terraces bordering Baalbek R12



1.17.4 Summary of Results

The assessment showed that Baalbek roads involve a path that is already under anthropogenic influences. The road is mainly bordered by human settlements, agricultural terraces, fallow lands and degraded grasslands.

Despite the importance of Semi-arid Mediterranean grasslands, these systems are generally degraded in the studied area due to land use changes. Special attention is needed during the rehabilitation phase of the project in relation to rivers and groundwater that support the delivery of crucial ecosystem services (e.g. water provisioning, purification of water and its storage in good quality, active biodegradation of anthropogenic contaminants etc.). Sensitive segments (segments of high ecological significance) lie where section 1 of Baalbek R6b intersects with the Litani River and when the studied roads are in close proximity to springs (Ain Allaq (Baalbek R3 section 1) and Ain Younine (Baalbek R12)).

1.18 Socio-Economic Condition

This section describes the social and economic conditions of Baalbek Caza where Baalbek R3 (Douris – Ain Bourday – Baalbek – Haouch Tall Safiye – Haouch Barada), R6b (Tamnine Al-Tahta – Tamnine Al-Faouqa), R12 (Baalbek – Nahle – Younine) will be rehabilitated.

1.18.1 <u>Summary of Relevant Caza Background</u>

Demographical Profile

Baalbek governorate has a total population of 416,427. Most of the population live in the Baalbek city as it is the administrative and economic capital of the region. The city holds the largest human concentration in the area, with 93,000 inhabitants and a population density of 234 persons/hectare. Of the total resident population in Baalbek region, 5,117 are displaced Palestinian (OCHA, 2015).

The resident population of Baalbek is composed of 50.5% males and 49.5% female, almost identical to the wider Baalbek/Hermel region. The age-sex pyramid indicates a more even pattern of growth in the female side of the pyramid rather than that of males in the same age group. This pyramid also indicates an overall decline in the "youth" population. Those in the 0-4 years old age group form 8% of the total population, while 5-9 age group and 15-19 age cohort form, respectively, 11.6% and 13.7% of the total population. There is also a substantial decrease in the younger adult age groups (22-44) which constitute the bulk of the labor force (OCHA, 2015).

Syrian Refugees

Out of the total population of 416,427 in Baalbek, 123,788 are registered Syrian displaced. Out of the total registered displaced Syrians, 54.5% are living in substandard shelter, including the 37.4% residing in informal settlements in Bekaa and Baalbek-Hermel governorates. For instance, the 532 informal settlements are hosting 53,585 registered Syrians displaced. Also, 2.5% of the displaced people live in collective shelters (OCHA, 2015). The remainder live in rented apartments within the existing communities.

Table 0-9 Number of Syrians Displaced

Caza	Total No. of Persons	Total No. of Families
Baalbek	123,788	28,466

Source: UNHCR, 2016

Infrastructure

Baalbek suffers from poor physical infrastructure. Most of the region's infrastructure is in deprived conditions (CDR, 2001)³.

- Electricity cables are usually seen to be hanging across the streets. In addition, some financially strained residents have illegally diverted power supplies from electricity poles in the streets to their households.
- Lack of pipe connections between potable water distribution facilities and many households. Inhabitants highly depend on polluted wells to maintain their water needs. Very frequent shortage of water supply is seen within the region, as in some areas, fresh water supplies average only 15 minutes per week. Most businesses resort to buying water from private distributers every two or three days, and pay LL10,000 to LL15,000 per each delivery.
- Sewage is discharged into the Ras al-Ain river and the Litani River. The river runs through the grounds of the temple complex, damaging the archeological remains. Also, farmers irrigate the fields around the complex with the polluted water from the river.
- Baalbek suffers from acute traffic congestion, especially at peak hours. The poorly asphalted and barely maintained roads aggravate the problem.
- Lack of garbage bins in the streets, increasing the haphazard disposal of solid waste in the area.

³Despite its date, this is the latest source that is published, available online, and contains comprehensive information regarding different aspects of Baalbek's caza background (the situation remains the same based on site visit of February 2020).

Education

Baalbek suffers from low school enrollment rates, as well as from high levels of illiteracy with about 13.6% of those over 10 years old classified as totally illiterate. The number of illiterates increases with age, likewise in significantly higher numbers among the females. The educational level of the overall population varies significantly across age groups and amongst the sexes. The percentage of individuals with elementary level education only is considerably high especially among females. While the percentage of university graduates in the 20-24 and 25-44 age groups seems the same across genders, yet the percentage of male university graduates is higher. This can be attributed to the large number of professionals and civil servants in the area (CDR, 2001).

Further, the region includes 130 public schools (CDR, 2001). There are several schools and universities in Baalbek such as Al-Bashaer School, Green School, Lebanese University, ثانوية تمنين التحتا الرسمية, Younine National school, متوسطة تمنين التحتا الرسمية. The schools that are close to the roads to be rehabilitated are Green School (15 m away from Baalbek R3 section 3), ثانوية تمنين التحتا الرسمية (8 m away from Baalbek R6b section 1) and Younine National school (10 m away from Baalbek R12).

Healthcare Facilities

Regarding healthcare facilities, Baalbek caza consists of different facilities ranging from private and public hospitals, and private clinics. However, the number of these facilities is not very high. Some of the main healthcare centers in Baalbek are: Douris Hospital, Al-Rayan Hospital, Tamnine General Hospital (6 m away from Baalbek R6b section 1), and Tatari Hospital (18 m away from Baalbek R3 section 3).

Economic Background

The primary economic sector of the region is agriculture which draws only 21% of the active population. Industrial production, including local industries, construction, artisanal products and commerce attracts 25% of the active population, while 54% are employed in services including public (administration, health, education, and army) and private sectors (private medical services, banks, and tourism or leisure activities). Moreover, the percentage of military personnel is significantly high, attaining 14% (CDR, 2001⁴).

Currently, majority of Baalbek's population is employed in the agricultural sector, scattered in population clusters with strong tribal traditions. However, agro-industrial outlets are scarce and number of existing small-scale handicraft industries are decreasing due to the lack of market opportunities and competition from imported goods from neighboring countries and the Far East. The region also lacks major visitor-related shopping or activities other than the headwear of Bedouin Arabs, local handicrafts, small-scale manual labor based industrial enterprises (such as blacksmiths, carpet weavers). High unemployment rate continues to prevail, with around 30% of the active population unemployed, superseding the national figure of 24%. The two largest agro-industrial enterprises in the region, a diary and meat enterprise and a plastic factory

⁴ Despite its date, this is the latest source that is published, available online, and contains comprehensive information regarding different aspects of Baalbek's caza background (the situation remains the same based on site visit of February 2020).

hire less than 50 employees. In city of Baalbek itself, 2,316 small-scale enterprises employ less than 5 individuals as opposed to 131 enterprises which employ more than 5 workers. Majority of the commercial enterprises are mainly located in the old city, consisting of barbers (40), tailors (23) and carpenters (17). Moreover, around 136 private offices and institutions are located in this zone, as well as 17 government institutions, 90 health institutions (of which 69 are clinics, 5 dispensaries, and 1 hospital) (CDR, 2001).

Distribution of Labor Force

The traditional societal structure of the city's residents can be revealed through the dramatic difference in participation in the active labor force among the sexes. Of the total population in the city center, only 5% of the total female population is employed, as opposed to 35% of total male population employment. In addition, of the young adult population (15-19), 12% and 2.8% of the males and females, respectively, are employed. While 41.8% of the 20-24 year old males are employed, only 6.8% of the females of the same age group are employed. Concerning the active labor force (25-44), the difference between the sexes increases dramatically, with 79.9% of males working as opposed to 11.4% of females. Similarly, 81.8% of males in the 45-54 years age group and 66.7% of those in the 55-65 years age group also work, while the female employment within the same age groups is significantly less with 9.8% and 2.9% respectively (CDR, 2001).

These characteristics can be attributed to several possible influences such as religiously conservative social structure of the city, higher school dropout rates among females and others.

Archeology and Cultural Heritage

The Baalbek Municipality includes the Baalbek ruins, a heritage site listed by the UNESCO as World Heritage Site since 1984 and classified as a protected site by the Lebanese Government according to Decree 434/1942, is one of the most internationally renowned archaeological sites. It attracts an estimated 80,000 visitors yearly. The site includes three Temples: Jupiter, Bacchus and Venus as well as ruins that stand tall as an archaeological wonder with towering monuments and impressive columns. The tourism sector is important in the area of Baalbek especially during the occasion of Baalbek International Festival in the summer (July and August). The Festival is an important cultural event in Lebanon, where classical music, dance, theatre, opera, and jazz as well as modern world music plays are performed in the ancient temples of Baalbek ruins.

A small segment of Baalbek R3 section 3 (after station 5+020) is adjacent to the archeological site of Baalbek. However, the roads to be rehabilitated are far from the three Temples. Only Baalbek R3 section 3 is close to the archeological area (Baalbek R3 section 3 at 45 m, 250 m, and 290 m away from Temple of Venus, Temple of Jupiter and Temple of Bacchus respectively).

1.18.2 <u>Road Sensitive Receptors</u>

Sensitive receptors were collected during the field visits and previous surveys for similar projects. The data was analyzed using ArcGIS. Categories considered as sensitive receptors during road rehabilitation are schools, churches, hospitals, mosques, closest residential buildings, and other archeological features (refer to Figure DD, Figure EE, Figure FF, Figure

GG, Figure HH and Figure II in Annex 1).

The main sensitive receptors encountered along the Baalbek roads are presented as follows:

<u>Baalbek R3</u>

Baalbek R3 section 1

- The road is mainly surrounded by bare surfaces, agricultural areas, and dispersed residential units.
- Sensitive receptors (such as schools and places of worship) are not located in close proximity to the road. For instance, مقام السيدة صفية is located 175 m away from the road.

Baalbek R3 section 2

- The first half segment of the road starting at station 0+000 is dominantly surrounded by residential and commercial areas.
- The rest of the road towards station 2+200 is surrounded by agricultural and bare lands in addition to few residential areas.
- Sensitive receptors (such as schools and places of worship) are located in the surrounding communities of the road and on the borders of the road.

Baalbek R3 section 3

- The road is mainly surrounded by residential areas, nearby schools such as Green school (15 m away), and followed by bare lands from station 0+000 to station 2+620.
- The road segment between stations [2+620 6+710] is mainly bordered by residential agglomerations and few bare lands. Other sensitive receptors such as the Lebanese Red Cross (10 m away), Al Waleed Amawi Mosque (10 m away) and the archeological site, Baalbek ruins, are located in close proximity to the road.
- The road segment at a distance of 4 km from station 6+710 is mainly surrounded by general bare lands, dispersed residential units in addition to sensitive receptors in close proximity to the road such as الجامعة الإسلامية بعلبك (10 m away). The rest of the road reaching to station 10+530 is bordered by residential agglomerations, industrial/business areas.

<u>Baalbek R6b</u>

Baalbek R6b section 1

- Agricultural areas and dispersed residential units in addition to Tamnine General Hospital (6 m away) from station 0+000 to station 2+100.
- Residential agglomerations and ثانوية تمنين التحتا الرسمية (8 m away) starting station 2+100 and agricultural lands towards station 3+900.

Baalbek R6b section 2

- The road is bordered by agricultural terraces and dispersed residential areas.
- The road is not surrounded by other sensitive receptors such as schools and places of

worship

Baalbek R12

- Residential agglomerations and commercial areas followed by agriculture terraces between the stations [0+000 3+600].
- The road segment between stations [3+600 9+700] is mainly surrounded by agricultural terraces in addition to residential areas at the middle section of these two stations.
- Agricultural terraces, residential areas in addition to other sensitive receptors such as Younine National school (10 m away) from station 9+700 to station 17+350

A summary of the nearby schools and places of worship surrounding the studied roads along with their respective distances is shown in Table E, Table F, and Table G (in Annex 1).

1.18.3 <u>Traffic Survey</u>

For the purpose of road rehabilitation; which requires pavement analysis and design, a traffic survey was conducted by TEAM INTERNATIONAL. The survey focused on the gathering of baseline data for the existing road conditions, and the Average Daily Traffic (ADT) was the main parameter collected.

The data collection program consists of automatic classified counts with wide range of traffic count conditions and road characteristics.

The distribution of the ATC Stations throughout Baalbek caza is shown in Figure JJ and Figure KK (in Annex 1).

(1)Baalbek R3

Two ATC stations were installed along Baalbek R3 in order to determine level of traffic. The ADT counts showed a minimum of 2,699, a maximum of 24,283, and an average of 13,491 vehicles per day (refer to Table H in Annex 1).

(2)Baalbek R6b

One ATC station was installed along Baalbek R6b in order to determine level of traffic. The ADT counts showed an average of 3,311 vehicles per day (refer to Table H in Annex 1).

(3)Baalbek R12

Two ATC stations were installed along Baalbek R12 in order to determine level of traffic. The ADT counts showed a minimum of 4,993, a maximum of 8,471, and an average of 6,732 vehicles per day (refer to Table H in Annex 1).

Potential Environmental and Social Impacts

The expected social and environmental impacts were assessed during both the rehabilitation and operation phases of the project (refer to impact methodology in Annex 2). Regarding the operation phase, this assessment entails the "**Defects Liability Period**' during which the Contractor is responsible for maintenance activities.

Regarding the social assessment, potential beneficiaries of the project and the adversely affected groups, including Lebanese and Syrians involved in the project and/or living in the surrounding communities of Baalbek R3 (Douris – Ain Bourday – Baalbek – Haouch Tall Safiye – Haouch Barada), R6b (Tamnine Al-Tahta – Tamnine Al-Faouqa), and R12 (Baalbek – Nahle – Younine) were considered in this assessment.

Moreover, concerning refugee camps, during the site visits to Baalbek R3, R6b, and R12, refugee camps of vulnerable groups such as Syrians were not observed (one camp is present in Aarsal, that is far from the project area). As such, impacts on socio economic conditions of vulnerable groups (poor households, elderly and Syrian refugees) were assessed as part of the impacts on the surrounding residential areas. At the project area, displaced Syrians are not living in specific camps and thus are considered as part of the local communities of Baalbek. Moreover, it is important to mention that rehabilitation and maintenance works in Baalbek R3, R6b, and R12 will not require land acquisition, therefore, vulnerable groups (poor households, elderly and Syrian refugees) along the roads to be rehabilitated in Baalbek Caza will not be relocated.

1.19 Positive Impacts during Rehabilitation

1.19.1 **Positive Social Impacts**

Positive socio-economic impacts, during rehabilitation, is creating direct and indirect shortterm jobs for Lebanese and Syrians living in the community around the selected roads. In turn, local economic development and livelihood opportunities will be enhanced. Direct job opportunities at the selected road rehabilitation sites will be offered to poor communities and vulnerable groups (low skilled Lebanese and Syrians) in order to enhance their socio-economic conditions. The roads rehabilitation project will also create indirect jobs for low skilled Lebanese and Syrians in supporting industries and services (such as production of construction materials at local shops and factories, transportation of materials, maintenance of equipment).

In addition, the project may positively impact the commercial shops surrounding the roads in Baalbek Caza (mainly Baalbek R3 section 2, R3 section 3, R6b section 1 and R12) by the rehabilitation activities as workers will buy goods from local shops. However, it is to be noted that this a temporary potential positive impact during construction works and not all shops may necessarily benefit from this. It is important to mention, the community surrounding the roads will not experience economic displacement, for instance, loss of assets or loss of income sources or means of likelihood.

Moreover, the road rehabilitation project will also enhance the local economic development of the surrounding community in the following three cases:

- Knowing that the Contractor will not perform vehicle and equipment repair onsite, preferably maintenance activities will be done in repair shops surrounding the Baalbek R3, R6b and R12.
- The Contractor will rent a fenced land in the surrounding area of Baalbek R3, R6b and R12 to be used for parking purposes.
- The Contractor might rent an apartment for the low skilled workers (in case hiring of low skilled workers from the surrounding community is not possible) from the nearby community.

Further, Lebanese and Syrian workers' skills and experience in road rehabilitation and maintenance will be strengthened, as a result of the learning and training programs of the job onsite.

1.20 Potential Negative Impacts during Rehabilitation

1.20.1 <u>Potential Negative Environmental Impacts</u>

Negative impacts that may derive from the project rehabilitation phase are namely adverse impacts on the local environment. This section elaborates the potential impacts on each environmental component.

1.20.1.1 Impacts on Water Quality

The outcropping lithological formations in and around the study area belong to the Quaternary, Neogene, Paleogene, and Cretaceous geological time periods. In general, Baalbek roads are not considered highly sensitive in terms of likelihood of groundwater contamination due to the nature of the surface outcrops. Only few segments of the roads in Baalbek Caza fall on formations that have good permeability but weak transmissivity, for instance, the road segments between stations [1+300 - 7+540] of Baalbek R3 section 1, Baalbek R6b section 1 and around station 0+000 of Baalbek R6b section 2.

However, there are some sensitive locations that might affect surface water bodies for example the crossing with the Litani River (Baalbek R6b section 1) and proximity to two springs (Ain Allaq (Baalbek R3 section 1) and Ain Younine (Baalbek R12). Any accidental spillage of wastewater (from the port cabin toilet), chemicals, or toxic substances onto open ground can easily pollute the surrounding surface water bodies (refer to Figure M, Figure N, Figure O, Figure P, Figure Q and Figure R in Annex 1).

The major impacts on groundwater and surface water during the rehabilitation works can be associated with the following activities:

- During installation of concrete barriers, on-site concrete pouring may leach and get deposited in nearby streams, drainage canals, springs and Litani River, specifically, for Baalbek R3 section 1, R6b section 1 and R12.
- During paving of road, any accidental deposition of toxic asphalt substances into nearby streams can cause pollution of surface water.
- During installation of road markings, spillage of chemical paint substances can also pollute open channel watercourses.
- Excavations, drilling, and milling produce substantial amounts of dust and scattered

pavement materials. Dust can enter water courses when it is mixed and directed by rain or it can be deposited naturally. This can cause cloudiness and increased water turbidity.

- The port cabin toilet is a source of wastewater generation. Improper management of the generated waste will pollute nearby surface water bodies including streams, springs and Litani River mainly around Baalbek R3 section 1, R6b section 1 and R12, thus, proper management practices should be implemented to avoid contamination of surface and groundwater resources (in case of the road segments between stations [1+300 7+540] of Baalbek R3 section 1, Baalbek R6b section 1 and around station 0+000 of Baalbek R6b section 2)
- Contaminated stormwater runoff along with sediment transport from the rehabilitation site into the surrounding streams is possible. Storm water runoff or a direct point source discharge can transport pollutants, deposits and residues as well as eroded materials from the site into the receiving environment. Storm water may carry with it the following:
 - Spilled fuels
 - Slurry from pavement milling, drillings, and excavations for drainage ditches
 - Suspended particles, such as sand, slits, bentonite, cements
 - Solid waste, such as plastic, paper, bottles, wood

All of the aforementioned discharges can significantly impact water quality in the area. Proper management modalities would be crucial in order to reduce and prevent contamination of water resources surrounding the roads to be rehabilitated in Baalbek Caza.

Accordingly, the impacts on water quality are assessed as: direct, moderate, local, short-term, irreversible, of high likelihood of occurrence and of medium significance.

1.20.1.2 Impacts on Soil Quality

Excavation

Excavation of soil to install new drainage ditches will result in disturbance of soil structure and thus may cause an increase in soil erosion and release of sediments. This will permanently change the structure of the soil and surface geology.

Mismanagement of Solid Waste and Wastewater

Rehabilitation activities, specifically pavement reconstruction will result in the generation of solid and hazardous wastes; mainly rehabilitation waste such as old asphalt layers, crushed sub base aggregates, etc....Improper management of the waste generated from the rehabilitation works, direct disposal of the domestic-like solid waste (mainly plastic, paper, bottles...), and the direct discharge of domestic-like wastewater (from the portable toilet) generated by the engineers and workers onsite will significantly impact soil quality.

Accidental Leakages

Accidental spills of bituminous materials with construction runoff and storm water might result in soil quality deterioration.

Accordingly, the impacts on soil quality are assessed as: direct, moderate, local, short-term, irreversible, of high likelihood of occurrence and of medium significance.

1.20.1.3 Impacts on Air Quality

Exhaust emissions

Impacts on air quality during the rehabilitation works include exhaust emissions of CO, CO_2 , NOx, and SO_2 due to increased traffic flow, combustion of diesel for the movement of vehicles/machinery. Constructions vehicles involved in pavement works include but are not limited to:

- Excavators (emission factors presented in Table 0-1)
- Vehicles transporting workers to/from site (i.e. buses, mini-vans, cars).
- Delivery vehicles (i.e. aggregate delivery trucks, trucks transporting removed pavement, and light delivery vehicles)

Combustion and vehicle exhaust gases constitute a complex mixture of organic and inorganic substances such as: PM10, NO₂, SO₂ Toluene, Xylenes, and Ozone. These combustion sources are likely to be extremely difficult to quantify due to the unpredicted operational needs throughout the rehabilitation process.

Equipment	HC (g/hr)	CO (g/hr)	NO _x (g/hr)	PM (g/hr)	CO_2 (g/hr)
Bulldozer	130.09	270.01	806.53	5.56	55.13
Dumper	100.53	272.45	962.29	8.78	83.44
Excavator	56.78	128.26	385.64	2.94	28.84
Grader	75.52	200.45	655.43	5.86	56.48
All equipment	18.34	63.00	105.96	0.367	6.72

Table 0-1 Emission factors for construction equipment (Ahn, Pan, et.al, 2010)

Dust emissions

Dust is an almost inevitable consequence of roadwork. Gravel and crushed gravel and hard rock aggregates always contain a proportion of fines, and if the material is dry, a fairly heavy dust cloud can be raised when it is mobilized.

The following activities associated with the rehabilitation phase are anticipated to lead to the generation of dust:

- Excavation and leveling works
- Movement of raw materials transporting vehicles on unpaved surfaces
- Unloading of raw materials
- Open storage of raw materials
- Disturbances to material stockpiles by local winds and material handling, which is of great significance depending on the road location.
- Wind blow during transportation of materials by vehicles and specifically when transporting on unpaved roads.

Dust emissions from each of the sources described above will be largely dictated by the wind conditions in the area. Emission of large quantities of fugitive dust may adversely impact air

quality, construction workers and surrounding communities.

Nearby receptors such as churches, schools and residential buildings (shown in Figure DD, Figure EE, Figure FF, Figure GG, Figure HH and Figure II in Annex 1) to be disturbed by the generated fugitive emissions are presented in section 1.18.2. Almost all the roads in Baalbek Caza are surrounded by agricultural lands that will be mostly affected by the generated fugitive emissions. Moreover, the assessment showed that the segments of the roads that are dominantly surrounded by residential units are between stations [0+000 - 2+620], [2+620 - 6+710] and the last segment of Baalbek R3 section 3. In addition, the roads around station 0+000 of Baalbek R3 section 2, station 2+100 of Baalbek R6b section 1, around station 0+000, and the middle section of stations [3+600 - 9+700] of Baalbek R12 are highly surrounded by residential areas. In this context, sensitive receptors, other than the nearby residential units, that are located in close proximity to the roads include the Al Waleed Amawi Mosque (10 m away), Lebanese Red Cross (10 m away), the Islamic University of Baalbek R3 section 1 and Younine National school (10 m away) along Baalbek R3 section 3, Tamnine General Hospital (6 m away), Lower Tamnine public school m away) along Baalbek R12.

Further, the archeological site, Baalbek ruins, might be impacted due to the generated fugitive emissions, knowing that a very small segment of Baalbek R3 section 3 (after station 5+020) is adjacent to the site. However, the proposed rehabilitation activities from station 5+020 to stations 6+710 are limited to pavement overlay and lighting rehabilitation. This means that the impact of the air emissions on the archeological site is negligible.

Odor emission

Odors from asphalt fumes can cause unpleasant smells to the surrounding. Sensitive receptors such as churches and schools near the roads at a distance of less than 10 m (Table E, Table F, and Table G in Annex 1) can be highly affected.

Accordingly, the impacts on air quality can be assessed as: direct, high, local, medium-term, irreversible, of high likelihood of occurrence and of high significance.

1.20.1.4 Impacts on Acoustic Environment

A significant increase in noise is expected during pavement reconstruction along the road sections. Rehabilitation activities may create a problem of noise and vibration generated by construction equipment, truck traffic, and other similar sources. Noise will be mainly generated while mobilizing equipment for the transportation, excavation of land, and raw material transportation.

The road rehabilitation noise and vibration levels highly depend on the type of the equipment/heavy machinery, magnitude and duration of the rehabilitation activities. The main sources of noise are heavy machinery such as, excavators, bob cat, steel roller, pick- up, dump trucks (i.e. truck transporting materials), etc.... Noise generating activities, such as pavement milling and drilling, can cause unpleasant noise levels and disrupt teaching activities at nearby schools. The potential impact depends on the magnitude and duration of rehabilitation-related activities. Works such as road markings, signing, etc...., do not generate high noise levels and do not disturb the surrounding environment.

Nearby receptors such as churches, schools and residential buildings (shown in Figure DD, Figure EE, Figure FF, Figure GG, Figure HH and Figure II in Annex 1) to be disturbed by the generated noise are presented in section 1.18.2. For instance, the assessment showed that residential areas between stations [0+000 - 2+620], [2+620 - 6+710] and the last segment of Baalbek R3 section 3 in addition to the roads around station 0+000 of Baalbek R3 section 2, station 2+100 of Baalbek R6b section 1, around station 0+000 and the middle section of stations [3+600 - 9+700] of Baalbek R12 will be adversely impacted by the noise emissions of the rehabilitation works. In specific, the sensitive receptors that are at a distance of less than 10 m namely, Al Waleed Amawi Mosque (10 m away), Lebanese Red Cross (10 m away), the Islamic University of Baalbek (6 m away), lower Tamnine Public School (10 m away) along Baalbek R6 section 3, Tamnine General Hospital (6 m away), lower Tamnine Public School (10 m away) along Baalbek R12 will be highly impacted by the noise emissions. Other residential units that might be disturbed by the noise levels are dispersed around Baalbek R3 section 1 and R6b section 2.

Therefore, high noise levels should be minimized to avoid nuisance of the surrounding residents and minimize the health effects of vibration and high noise levels on the construction workers.

Accordingly, the impacts on the acoustic environment are assessed as: direct, moderate, local, short-term, reversible, of high likelihood of occurrence and of moderate significance.

1.20.1.5 Impacts on Visual Intrusion

Visual impacts relate to changes in available views of the landscape, and the effect of those changes on the surrounding environment. Visual intrusion during road rehabilitation works is unlikely to be significant. The road already exists and no major excavation works will be taking place to block a natural scenery view. Impacts on visual intrusion are of very low significance.

Accordingly, the impacts on visual intrusion are assessed as: direct, low, local, short-term, reversible, of low likelihood of occurrence and of negligible significance

1.20.1.6 Impacts on Biodiversity

Given that the project aims to upgrade existing roads by improving drainage, slopes, embankments, traffic signs, shoulders, and other structures; strengthening pavements; and completing resurfacing (i.e. no widening of roads will take place), expected impacts on natural habitats are potential spillages of wastes, dust raised, and increase in noise, light, and traffic movement during rehabilitation work.

In particular, direct effects on wildlife include the generation of emissions and disturbances such as noise, dust, and pollutants in the soil and vegetation (Rajvanshi *et al.* 2001). In fact, it was shown that dust particles reduce the pigmentation in plant leaves (affect photosynthesis and growth rate of plants) and dust fall on open lands reduces their fertility (Supe et al, 2013). Similarly, noise from construction equipment influences animal behavior, altering activity patterns, and causing stress, loss of reproductive success, and physiological disturbance. Normally, some animals may vacate the area, while, others may get used to the noise (responses

may vary among species). Further, wastewater discharge and illegal dumping of solid waste into the roadside shrublands and riparian habitats can severely affect the local fauna and flora and eventually lead to population destruction. In addition, given that lighting poles will be rehabilitated when needed, additional lighting might affect local fauna in sensitive habitats.

Finally, during rehabilitation, there is an increase in traffic movement; this can induce increased roadkill (i.e. mortality due to vehicular collisions). Animals that are attracted to roads or that need to cross them are more vulnerable.

However, given that the concerned roads generally involve paths that are already under anthropogenic influences, the potential impacts of the project on the local biodiversity are expected to be limited to (A) potential illegal dumping and discharge of wastes into springs and rivers (Section 1 of Baalbek R3 is in close proximity of Ain Allaq spring at station 6+400, section 1 of Baalbek R6b crosses several winter drainage channels and the Litani River in between stations [0+000 and 2+100] and Baalbek R12 is in close proximity to Younine spring (<200m) after station 9+700) and (B) dust accumulation on nearby vegetation and agricultural lands (all Baalbek roads).

Accordingly, the impacts on biodiversity are assessed as: direct, moderate, local, short-term, irreversible, of medium likelihood of occurrence and of medium significance

1.20.1.7 Impacts on Existing Infrastructure

The road rehabilitation works might have adverse impacts on the existing infrastructure, however, in the case of Baalbek, there are no underground cables or sewage networks under the road pavements. However, previous investigation of possible existence of underground appliances must be done before random digging and milling of deteriorated road pavement. This will avoid damaging existing infrastructure that is possibly serving nearby surrounding residential and agricultural areas. Damage of existing infrastructure, for instance wastewater infrastructure or water networks, can cause several undesirable impacts such as cutting off water supply for irrigation, generation of bad smells, and attraction of water borne diseases and vectors due contaminated water accumulation.

Accordingly, impacts on existing infrastructure are assessed as direct, moderate, local, shortterm, reversible, of medium likelihood of occurrence, and of low significance

1.20.1.8 Impacts on Resources Consumption

Freshwater Demand

During the rehabilitation phase, water will be supplied by tankers. Freshwater will be mainly used for dust suppression of the temporary stockpiles onsite.

Worker camps will not be installed since the Contractor will employ low skilled Syrians and Lebanese from the surrounding communities of Baalbek R3, R6b and R12. As a result, the unskilled workers will get their food and water supply from their homes. In addition, the nearby office will provide water for the Contractor's engineers, technical/skilled labor, and the supervising consultants. Consequently, water resources will not be required for domestic purposes.

Water consumption varies and it cannot be estimated as it highly depends on the rehabilitation activities, working days per year and other factors. Rehabilitation activities will consume moderate volumes of water, it will only be for a relatively short finite period.

Energy Demand

During the rehabilitation phase, required works will require the use of several heavy equipment/machinery that highly consume energy in the form of fossil fuel, leading to the depletion of fossil fuel resources. However, the rehabilitation phase will be of short-term.

Raw Materials Demand

During the rehabilitation phase, required works will necessitate the use of raw materials (refer to Table 0-11), leading to depletion of natural resources such as aggregates from unsustainable quarries.

Accordingly, the impacts on resource consumption are assessed as: direct, moderate, local, short-term, irreversible, of high likelihood of occurrence and of medium significance.

1.20.1.9 Impacts on Public and Workers Health and Safety

a) Occupational Health and Safety

Occupational hazards during the rehabilitation works are associated with working in all weather conditions, handling heavy machinery and other sophisticated rehabilitation equipment and long hours of work. In addition, continuous exposure to environmental emissions resulting from the rehabilitation activities can induce health problems. Moreover, a badly planned site can increase the risk of accidents and injuries from falls of materials and collisions between workers and machinery or equipment. Finally, prevention and protective measures should be introduced according to priorities. The potential types of occupational hazards that might occur during the rehabilitation works of the roads include the following:

Physical hazards

Physical hazards are potential accidents or injuries or illnesses that occur due to repetitive exposure to mechanical action or work activity (WBG, 2007). Forms of physical hazards are but not limited to the following:

<u>Slips, Trips and Falls:</u> Slips, trips and falls have been identified as being the most hazardous feature of survey sites. Occasionally, as a survey progresses, increasing numbers of people crossing these areas results in gradually worsening conditions.

<u>Unplanned Trenching</u>: Vibration may be caused from heavy equipment or from street traffic. Moving heavy equipment may include bulldozers, backhoes, loaders, and/or dump trucks. Equipment and materials may collapse trench walls if operated or stored too close to the trench edge. Water and temperature changes can pose a serious threat to excavations and trenches. Sources of water on job sites include surface water, the level of the water table, moisture content, rain, and cities with existing utilities in the right-of-way. <u>Environment Hazard</u>: those types of hazards are due to environmental factors like the weather, sun and similar factors and they may lead to the following:

- Hypothermia and Hyperthermia due to sun exposure or sudden temperature change
- Hypotension and Hypertension due to lack of nutrients and medical history
- Dehydration lost due to lack of fluids and excess loss of body water through urine, tears, stool and sweat. An individual can sweat an average of 1.1 liters / hour when exposed to sun.
- Fire caused by accident or ignited by outsiders that will lead to external and internal burns.
- Bites and stings from the wilderness and most common are bees and snakes.

<u>Noise:</u> Extended exposure to excessive noise levels can cause noise-induced hearing loss specifically noise levels above 85 (dB) can cause hearing loss.

<u>Vibrations</u>: Earthwork activities and material loading / unloading activities generate levels of vibrations. Exposure to high level of vibrations for a significant duration will affect workers' health such as carpal tunnel syndrome and permanent damage to the nerves. Whole-body vibration can occur from operating large mobile equipment such as drillers, air hammers, pile drivers, tractors, graders, excavators and many more. Hand-arm vibration can result from using hand-held equipment such as drills, hammers and disc grinders. Hand-arm vibration may cause carpal tunnel syndrome, a disease that affects the fingers and hands.

<u>Vehicle Hazards</u>

Vehicles transporting personnel and equipment to the study area are subject to vehicle hazards (transport impacts, road accidents, vehicle crashes). Vehicle crashes can be divided into the following types:

- Frontal and rear impact
- Rotational impact
- Rollover

<u>Chemical Hazards</u>

Chemical hazards occur due to exposure to toxic, corrosive, sensitizing or oxidative substances. During rehabilitation activities, employees are mainly at risk of being exposed to asphalt fumes from pavement works among other solvents. Exposure to asphalt fumes is linked to acute effects such as headache, fatigue, reduced appetite, breathing problems, and skin irritation (Norseth et al, 1991).

<u>Ergonomic Hazard</u>

Ergonomic factors, such as repetitive motion, overexertion, and manual handling lead to occupational injuries such as strains, low back pain, fatigue and others. According to Sang et al (2007), there has been, for years, an increase in rates of work-related musculoskeletal disorders in highway construction specifically and the construction industry in general. Common causes are manual material handling and awkward postures, especially when lifting.

b) Public Health and Safety

Most of the potential impacts on public health and safety comprise of those described in the previous sections. For instance, the impacts on water quality and availability, air quality soil quality, etc... all have consequences on human health. Nonetheless, some potential impacts, which were not yet discussed, are addressed in this section. First, during the rehabilitation activities, risk of road traffic accidents might increase in between vehicles, pedestrians and vehicles, specifically in highly populated areas surrounded by residential buildings and schools. Second, the proximity of the roads to communities and the open access to rehabilitation sites consist of a potential risk to the public, namely the risk of injuries as a consequence of falls or contact with heavy equipment. This might occur in case of unauthorized or accidental entry of residents into areas where the rehabilitation activities are taking place. This risk, however, is commonly encountered in cases of road rehabilitation projects and will be addressed through a standard set of best practices. This includes the usage of proper signage and barriers, in addition to flagmen and temporary traffic signs when necessary (refer to section 1.25.8).

Accordingly, impacts on health and safety are assessed as: negative, moderate, local, shortterm, irreversible, of high likelihood of occurrence and of medium significance.

1.20.2 Potential Negative Social Impacts during Rehabilitation

Generally, during the rehabilitation activities, adverse impacts on socio-economic conditions are associated with nuisance, traffic disturbance, labor influx and increase in GBV risks mainly Sexual Exploitation and Abuse (SEA) and Sexual Harassment (SH), inappropriate labor conditions, potential child labor, social tensions, and obstruction of temporary access routes to sensitive receptors and others. The potential impacts on socio-economic conditions of laborers onsite and the residents of the surrounding communities of Baalbek R3 (Douris – Ain Bourday – Baalbek – Haouch Tall Safiye – Haouch Barada), R6b (Tamnine Al-Tahta – Tamnine Al-Faouqa), and R12 (Baalbek – Nahle – Younine) are presented below.

The adverse impacts of the project on socio-economic conditions will be temporary in nature, however, implementing appropriate measures to mitigate these impacts is the core responsibility of the Contractor.

1.20.2.1 Impacts on Socio-Economic Conditions of Surrounding Communities

(1) Traffic Disturbance and Nuisance

Roads under study will not be closed or shutdown, access and traffic will be secured via other alternative routes and means. This would be the case if the Contractor will be obliged to temporary close the road. As mentioned before, the location of these detours will be specified by the contractor during the rehabilitation phase. However all detours (if needed) will be on existing alternative roads (public domain properties). During the rehabilitation works of the Baalbek R3, R6b and R12, potential socioeconomic impacts include, nuisance and traffic disturbance from the rehabilitation activities onsite and from traffic disturbance. As a result of rehabilitation works, the road width might become narrower and might experience a delay in traffic. The most significant sources of noise and traffic are heavy machinery and the movement

of transport vehicles into and from the rehabilitation site, leading to increase in commuting time and inconvenience to roads users.

(2) Labor Influx and Labor Induced SEA

Potential labor influx will increase the risk of labor induced SEA towards women in the surrounding communities. SEA is defined as "any actual or attempted abuse of a position of vulnerability, differential power, or trust, for sexual purposes, including, but not limited to, profiting monetarily, socially or politically from the sexual exploitation of another". Sexual abuse is further defined as "the actual or threatened physical intrusion of a sexual nature, whether by force or under unequal or coercive conditions" (World Bank, 2018). In this context, project beneficiaries or members of project-affected communities may experience SEA (World Bank, 2018).

Knowing that the project is expected to employ low skilled Syrians and Lebanese already living in the community around the selected roads for rehabilitation, large labor influx of outsiders into the communities might not occur. Therefore, SEA risks towards women in the surrounding community is anticipated to be low.

(3) Obstruction of Access Routes to Sensitive Receptors

Impacts on sensitive receptors include, temporary obstruction of access routes to residential units, schools, places of worship and hospitals (refer to Figure DD, Figure EE, Figure FF, Figure GG, Figure HH and Figure II in Annex 1), as presented in section 1.18.2. The assessment showed that the segments of the roads that are dominantly surrounded by residential units to be affected by the temporary obstruction of sensitive receptors are between stations [0+000 - 2+620], [2+620 - 6+710] and the last segment of Baalbek R3 section 3 in addition to the roads around station 0+000 of Baalbek R3 section 2, station 2+100 of Baalbek R6b section 1, around station 0+000 and the middle section of stations [3+600 - 9+700] of Baalbek R12.

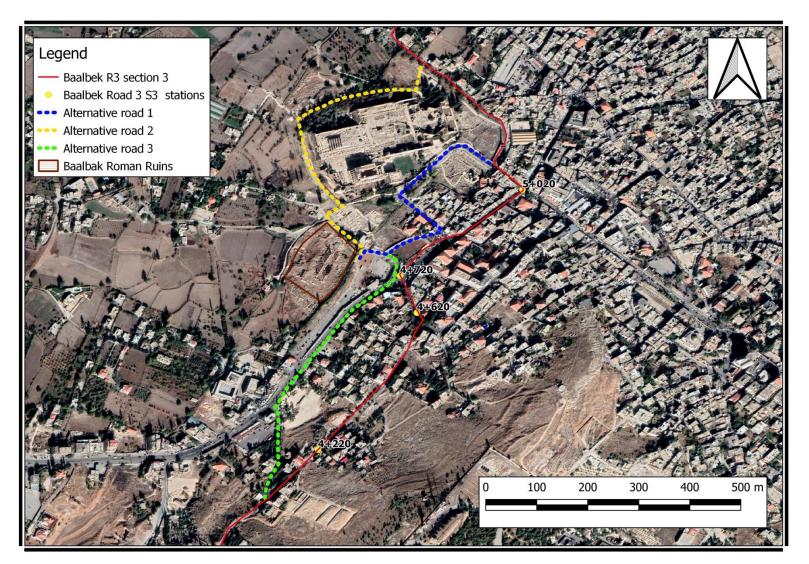
In specific, the sensitive receptors that are at a distance of less than 10 m (refer to in Table E, Table F, and Table G in Annex 1) namely, Al Waleed Amawi Mosque (10 m away), Lebanese Red Cross (10 m away), الجامعة الإسلامية بعلبك (10 m away) along Baalbek R3 section 3, Tamnine General Hospital (6 m away), أنوية تمنين التحتا الرسمية (8 m away) along Baalbek R6b section 1 and Younine National school (10 m away) along Baalbek R12 will be impacted by the temporary obstruction of routes.

It is important to note that access to the archeological site of Baalbek, will not be hindered, knowing that the site is accessible through other locations (refer to Figure 0-1) that are far from the roads to be rehabilitated. Therefore, touristic activity will not be disturbed in the area and the impact on the Archeology and Cultural Heritage will be considered as null.

Road and Employment Project (REP)

Republic of Lebanon - Council for Development and Reconstruction Team International- Engineering & Management Consultants

Figure 0-1 Alternative roads map for Baalbek Road 3 section 3



1.20.2.2 Impacts on Socio-Economic Conditions of Labor

(1) Labor Induced SH

The employment of both men and women in REP project might increase the risk of SH towards female employees at the workplace. SH is defined as "Unwelcome sexual advances, requests for sexual favors, and other unwanted verbal or physical conduct of a sexual nature occurring between personnel/staff working on the project" (World Bank, 2018).

(2) Child Labor

The immense needs of vulnerable communities may result in underage workers making themselves available for work. This could result in the employment of child laborers. Employment of underage labors is a violation of the Lebanese Labor Law dated 1946. Given the type of planned rehabilitation works, children can get injured in the workplace. In this context, employers are subject to the youth employment provisions under Labor Law.

(3) Inadequate Labor Conditions

The project can result in poor labor conditions in the case of the violation of labor law. The project beneficiaries, Lebanese and Syrian communities, might not have work permissions or contractual protections with Contractors and their wages are to be set by the market. While Contractors should follow local labor laws, in Lebanon, monitoring of whether local labor laws are followed is not always performed. Therefore, large and vulnerable population of beneficiaries may be at risk of working for wages that are less than those recognized by the law and may be forced into accords that are not consistent with the law (e.g. work schedules or rest periods).

(4) Social tensions and conflict over job-sharing and dissatisfaction with allocation of project-generated jobs.

The project is expected provide job opportunities for both Syrians and low-skilled Lebanese in host communities. Syrians already tend to work in low-paid work, often decreasing the rate of salaries in the formal labor market and inducing conflicts within local communities. Moreover, potential perceptions that project employment ratios favor Syrian communities might further worsen the social tensions between the two groups.

(5) Risk of under-participation or underemployment or discrimination of women

The risk of under-participation or underemployment or discrimination of women in the context of REP project will be high, if the Contractor doesn't set specific percentage of women employment to benefit from the project. Moreover, women's engagement in construction works is not common and also not encouraged, according to Lebanon's social and cultural norms.

1.20.2.3 Potential Impacts on Physical Cultural Resources

The main expected impacts on Baalbek Archeological site which is near Baalbek road R3 section 3, include dust emissions and vibration.

Republic of Lebanon - Council for Development and Reconstruction Team International- Engineering & Management Consultants

In case the rehabilitation activities will include excavation (shallow and deep) and other geotechnical works, there is a potential to impact archaeological materials, if present. In this context, a chance-find procedure was developed to address the management of archaeological deposits that are exposed during ground altering activities within the project area and to provide for the Contractor protocols to follow in the case of a chance archaeological find. The archaeological chance find procedure is presented in Annex 7 and should ensure that discoveries will be documented and protected as required.

Finally, it is important to mention that the site will remain accessible to tourists through alternative roads.

1.21 Potential Positive Impacts during Operation

1.21.1 <u>Potential Positive Environmental Impacts</u>

The potential positive environmental impacts of the project are associated with enhanced road conditions.

First, improved drainage helps in decreasing contaminated storm water run-off and consequently helps limit the impact on the streams surrounding Baalbek R3, R6b and R12. Further, slope stabilization activities will result in a positive impact as it decreases the chances of soil erosion. Improved drainage decreases likelihood of run-off water to reach and contaminate nearby soil. As a result, the project is expected to have a positive impact on soil quality during operation. Finally, the proposed rehabilitation works will result in less congestion and delays. Moreover, it is predicted that the project will increase the average speed per vehicle and reduce travel time which would typically improve the overall air quality through potential reduction in CO_2 emissions.

1.21.2 <u>Potential Positive Social Impacts</u>

The social benefits of the rehabilitation work, during operation, include transport connectivity and easier access to rural, peri-urban and urban areas. Additionally, the rehabilitated roads will result in potential reduction in traffic congestion, reduced travel time and transport cost. The improvement in the safety conditions of the roads (due to improved drainage and lighting, additional safety barriers, fixing appropriate speed limit, and slope protection measures) will improve driving conditions in the area. Moreover, employment opportunities will be offered for a short period of time, knowing that the Contractor will be responsible for the routine maintenance of the roads, during the one year of Defects Liability Period (post rehabilitation phase).

1.22 Potential Negative Impacts during Operation

The negative impacts assessment, during the operation phase, are mainly associated with any maintenance activities that might be required during the Defects Liability Period (one-year period). Since maintenance activities are equivalent to additional rehabilitation works, then the impacts of any future maintenance would subsequently be similar in nature to those discussed for the rehabilitation phase. In this context, any negative impacts discussed in the rehabilitation phase apply for the operation phase in case maintenance is needed during the Defects Liability Period. However, it is important to mention that the Contractor might not perform any maintenance activities, if not necessary.

1.22.1 <u>Potential Negative Environmental Impacts</u>

1.22.1.1 Impacts on Water and Soil Quality

As discussed in the impacts during the rehabilitation phase, potential impacts on water quality should be considered due to the particularity of the project area, knowing that Baalbek R3 section 1, R6b section 1 and R12 are surrounded by streams, springs and Litani and some of the segments of the roads fall on permeable formations. Spills of chemicals and pollutants during maintenance activities can affect soil and water quality, if such activities are not managed properly.

Moreover, contaminated storm-water runoff along with sediment transport from the maintenance site into the surrounding streams is possible. Storm water runoff or a direct point source discharge can transport pollutants, deposits and residues as well as eroded materials from the site into the receiving environment. Storm water may carry with it the following:

- Spilled fuels
- Slurry from pavement milling, drillings, and excavations for drainage ditches
- Suspended particles, such as sand, slits, bentonite, cements
- Solid waste, such as plastic, paper, bottles, wood

All of the aforementioned discharges can significantly impact water quality in the area. Proper management modalities would be crucial in order to reduce and prevent contamination of water resources surrounding the maintenance sites in Baalbek Caza.

Accordingly, impacts on water and soil quality are assessed as: direct, moderate, long-term, local, and irreversible, of medium likelihood of occurrence and of medium significance

1.22.1.2 Impacts on Air Quality and Odor Emission

During the operation phase of the project, impacts on air quality are associated with maintenance activities and movement of vehicles. This includes dust and exhaust emissions. The extent of the impact will depend on type and duration of required maintenance activities.

Moreover, the main expected vehicle emissions are (World Bank, 1997):

- Nitrogen oxides (NOx) which is a by-product of fuel combustion in combustion chambers, under conditions of extreme heat and pressure,
- Hydrocarbons (HC) which are produced due to the incomplete combustion of fuel and its evaporation. The emissions of hydrocarbons are strongly correlated with the type of fuel used. The most notorious HC produced are benzene and ethylene.
- Carbon monoxide (CO) which is the result of incomplete combustion in engines
- Sulfur dioxides (SOx) emissions which are directly linked to the sulfur content of the fuel.

Accordingly, impacts on air quality are assessed as: direct, moderate, short-term, local, and irreversible, of medium likelihood of occurrence and of medium significance

1.22.1.3 Impacts on Acoustic Environment

The operational phase is expected to be associated with increased noise levels during maintenance activities. Noise is mainly associated with four main sources: a) vehicles noise, b) friction between vehicles and the road surface, c) driver behavior, and d) maintenance activities (Table 0-2) (World Bank, 1997).

Noise Source	Impacts						
Transportation vehicles generally produce noise from the engine, tr							
Vehicle noise	suspension, braking, and stop-and go traffic conditions. The noise levels are expected to increase with the poor maintenance of vehicles						
	accessing the road.						
	Contact between tires and pavement significantly contributes to overall traffic						
Road noise	noise. The level depends on the type and condition of tires and pavement. The						
	frictional noise increases with higher speed and during sudden braking.						
Driver behavior	Vehicles' horns, loud music, shouting, sudden braking or accelerating						
Driver benavior	contributes to traffic noise.						
Road maintenance	Periodically, road maintenance is generally required. Such activities will utilize						
Road maintenance	heavy machinery which will contribute to noise pollution.						

 Table 0-2 Sources of acoustic pollution during road operation

The exposure to increased noise levels can affect the wellbeing of local residents, both physiologically and psychologically. Noise exposure is considered a source of annoyance which might result in increased stress levels and health impacts. It can cause auditory fatigue, temporary and permanent lessening of hearing ability and sleep disorders (World Bank, 1997).

Accordingly, impacts on acoustic environment are assessed as: direct, moderate, short-term, local, and reversible, of high likelihood of occurrence and of medium significance

1.22.1.4 Impacts on Biodiversity

During the operation phase of the project, in general, the impacts on biodiversity are expected to be very limited as no additional roads will be built. On the contrary, rehabilitation of existing roads will probably improve the conditions of adjacent lands and plant communities (the impacts of vehicle-generated dust from unpaved roads will be reduced).

The main expected impacts during operation on the local ecosystem include (1) the potential sedimentation of heavy metals due to surface runoff (Batool et al, 2012) if drainage systems were not fixed; and (2) the potential spills during maintenance activities.

However, given that the concerned roads generally involve paths that are already under anthropogenic influences, potential impacts are expected to be of low significance. Only limited segments of ecological significance can witness further disturbance from the project. Section 1 of Baalbek R3 is in close proximity of Ain Allaq spring at station 6+400 which is considered a sensitive location due to the possible presence of surface channels or other water bodies. Moreover, section 1 of Baalbek R6b crosses several winter drainage channels and the Litani River in between stations [0+000 and 2+100]. This crossing is considered a sensitive location as accidental spills easily find their way into the river. Moreover, Baalbek R12 is in close proximity to Younine spring (<200m) after station 9+700.

<u>Accordingly, impacts on biodiversity are assessed as: direct, moderate, local, long-term,</u> <u>irreversible, of high likelihood of occurrence, and of medium significance</u>

1.22.1.5 Impacts on Energy Consumption

Energy consumption is expected to be high during the operation phase of the project due to additional lightings. Moreover, maintenance works will require the use of several heavy equipment/machinery that highly consume energy in the form of fossil fuel, leading to the depletion of fossil fuel resources.

Accordingly, impacts on energy consumption were assessed as: direct, low, short-term, local, and reversible, of moderate likelihood of occurrence and of medium significance.

1.22.1.6 Impacts on Public and Workers Health and Safety

During the operation phase of the project, occupational health hazards can be attributed to maintenance-related accidents. Proper supervision and the implementation of adequate safety measures will limit the occurrence of accidents from maintenance activities. Any maintenance works and their potential impacts are expected to be similar in nature to those of this project's rehabilitation phase (disturbance of traffic and road accidents).

Accordingly, impacts on health and safety are assessed as: direct, moderate, local, short-term, reversible, of medium likelihood of occurrence and of medium significance

1.23 Summary of Potential Environmental Impacts

Rehabilitation phase

During the rehabilitation phase of the project, the impact on air quality is expected to be of high significance.

Environment	Imp		<u>tentn</u>	ii neg	<u>uure</u>	CHVI		ciitui	mpa	icts u		<u>1 chu</u>	omu			Significanc
al Receptor	_		1											1		e
Sources	Accidental leakages of concrete pouring, toxic asphalt substances,	Excavations, milling and drillings	Contaminated storm water runoff	Domestic-like solid waste (plastic, paper, bottles and others)	Waste such as old asphalt layers, crushed sub base aggregates	Vehicles transporting workers	Delivery vehicles	Unloading and open storage of raw materials	Odors from asphalt fumes	Mobilization and use of are heavy machinery	Changes in available views of the landscape	Exposure to environmental emissions	Road traffic accidents	Handling heavy machinery	Physical, chemical, biological and ergonomic hazards	
Water Quality	x	х	x	х												
Soil Quality	X	х	х	х	х											
Air Quality	~	X	~	-	~	х	х	х	х							
Acoustic																
Environment		х				х	х			х						
Biodiversity	Х	х	х	х	Х						х					
Visual											v					
Amenity											х					
Existing																
Infrastructur		х														
e																
Resources										v						
Consumption										х						
Health and												х	х	х	х	
Safety												л	Λ	л	Λ	

Table 0-3 Summar	v of notenti	al negative environi	nental impacts dur	ing rehabilitation
Table 0-5 Summar	y or potentia	ai negative environ	nentai impacts uur.	ing renabilitation

Operation phase

Summary of negative environmental impacts during the operation phase are presented in Table 0-4.

Environmental Receptor	Impa			•	0	•	Significance
	Accidental spills of chemicals and pollutants	Dust and exhaust emissions	Use of vehicles heavy equipment and machinery	Accidents from Handling of heavy machinery	Disturbance of traffic and road accidents	Light and noise pollution	
Water and Soil Quality	Х						
Air Quality	_	Х	Х				
Acoustic Environment			х				
Biodiversity	х	х				х	
Resources Consumption			х				
Health and Safety				х	х		
Significance							
High							
Medium							
Low							
Negligible							

Table 0-4 Summary of poter	itial negative environmental in	npacts during operation

During the operation phase of the project, the main environmental positive impacts are presented in Table 0-5.

Environmental Component	Positive Impacts
Water quality	Decreased contaminated stormwater runoff due to the improved drainage
Soil quality	Decreased chances of soil erosion due to slope stabilization
Air quality	Improvement in the overall air quality through potential reduction in CO_2 emissions, as a result of increased the average speed per vehicle and reduced travel time

1.24 Summary of Potential Social Impacts

Rehabilitation Phase

Summary of expected positive and negative social impacts of the project during its rehabilitation are presented in Table 0-6

Table 0-6 Summary of potential positive and negative social impacts during rehabilitation

Potential Positive Social Impacts

- Creating direct and indirect short-term jobs for Lebanese and Syrians living in the surrounding community
- Enhancing economic development and livelihood opportunities
- Strengthening Lebanese and Syrian workers' skills and experience in road rehabilitation and maintenance

Potential Negative Social Impacts

- Labor influx (in case the Contractor doesn't recruit labor from the surrounding community) and potential risk of labor induced SH towards female workers and SEA towards women in the surrounding community.
- Potential risk of child labor
- Poor labor conditions
- Dissatisfaction with job allocation (i.e. social tension)
- Risk of under-participation or underemployment of women
- Nuisance and traffic disturbance
- Temporary obstruction of access routes to sensitive receptors

Operation Phase

Summary of expected positive social impacts of the project during its operation are presented in and Table 0-7.

Table 0-7 Summary of potential positive social impacts during operation

Potential Positive Social Impacts
Enhanced transport connectivity
• Potential reduction in traffic congestion, reduced travel time and transport cost

- Economic savings from the reduced cost of road crash injuries and fatalities
- Short-term employment opportunities for routine maintenance (during the first year of operation)

Mitigation of Environmental and Social Impacts

1.25 Mitigation Measures during Rehabilitation

As part of the ESMP, mitigation refers to the set of measures taken to eliminate, reduce, or remedy potential undesirable effects resulting from the rehabilitation of the proposed project.

Generally, mitigation measures are to be considered in all the developmental stages of the project. Mitigation is a description of the measures visualized in order to avoid, reduce and where practicable remedy significant adverse impacts. In this context, this section lists the recommended mitigation measures to be implemented during the rehabilitation of the concerned roads in Baalbek, namely Baalbek R3 (Douris – Ain Bourday – Baalbek – Haouch Tall Safiye – Haouch Barada), R6b (Tamnine Al-Tahta – Tamnine Al-Faouqa), and R12 (Baalbek – Nahle – Younine).

1.25.1 <u>Water and Soil Quality</u>

Impacts on water and soil quality were assessed as: direct, high, local, short-term, irreversible, of high likelihood of occurrence and of medium significance. Thus, the proposed mitigation measures include:

Control of Soil Manipulation Activities

- Installation of retaining walls before starting with drainage ditch excavations to block soil erosion
- Excavations for drainage channels should be carried out in complete precision
- Placement of geotextile silt traps as appropriate, especially in areas close to water bodies (specifically for Baalbek R3 section 1, R6b section 1 and R12)

Control of Accidental Spills

- All refueling and maintenance operations shall take place off-site, vehicles should be fueled up before arriving to the road section
- A spill response plan shall be in place and all workers should be trained on its implementation.

Management of Solid Waste and Wastewater

- Good site practices including the effective disposal of all wastes generated on-site should be adopted:
- The generated waste onsite should be properly segregated at source into recyclables and organic waste in appropriately labelled waste bins. Sorting at source of domestic and general waste should be implemented.
- Sufficient waste disposal points must be provided and regular collection for disposal must take place near the road.
- Adequate bins for collection and storage of waste materials should be provided.
- Prevent the overfilling of the waste containers.
- Wastewater shall not be discharged onto the open ground or into any water body. In case the port cabin toilet is not close enough to the existing network to be linked directly

to it, the port cabin toilet will be linked to a polyethylene storage tank. If so, the following should be done:

- A specialized Contractor will be selected to periodically collect (pump out) the wastewater from the polyethylene tank.
- The supervising consultant should inspect it regularly to check for any leakages and to ensure that the generated wastewater is properly collected before it's full.
- Domestic-like waste shall be removed daily from the site.
- Excavated soil should be stored and transported offsite to a nearest controlled dumpsite (e.g. Douris, Makne, or Nahle controlled dumpsites that are near the project area).
- Any excavated unsuitable material should be removed from site within 24 hours. Reuse of contaminated soil material is prohibited and random disposal of this material in open abandoned areas is never allowed.

Control of Stormwater Runoff

In case of temporary storage of excavated materials, accidental contamination or spills of the removed soil should be avoided to limit contamination of storm water runoff and in turn the surrounding streams.

Any stockpiled construction material should be covered with an impermeable layer to avoid contamination of stormwater runoff.

1.25.2 Air Quality

Impacts on air quality were assessed as: direct, high, local, medium-term, irreversible, of high likelihood of occurrence and of high significance. Thus, the proposed mitigation measures include:

Control of Exhaust Emissions

- Ensuring maintenance of all rehabilitation equipment regularly, at least once a month.
- Machinery and equipment should be equipped with air pollution control equipment that should be monitored regularly to ensure its effective operation.
- Avoiding idling time of machinery.
- Ensuring regular maintenance of vehicles.

Control of Dust Emissions

- Using dust-suppression methods to reduce emission of particulate matter into the surrounding (e.g. Water the road)
- Prohibit dust-generating activities during excessively windy periods.
- Prohibit burning of generated waste material.
- Covering raw materials stockpiles with plastic impermeable layers, when raw materials are not in use.
- Avoid excessive vehicular movement on unpaved roads.
- Vehicle maximum speed limit in work zones should be decreased to 25 km/hr.
- Trucks hauling raw materials into the rehabilitation site should be covered properly

with tarpaulins.

- All trucks and vehicles exiting the rehabilitation site should be dust-free.
- Stockpiles of fine material such as topsoil material, aggregates etc. shall be protected from wind.
- In case of asphalt milling, spray water on exposed surfaces during dry periods especially near schools, hospitals, rural communities, agricultural areas, etc....
- Maintaining stockpiles at minimum heights
- Contractor shall regularly inspect stockpiles, exposed work areas and rehabilitation work practices.
- Spills or leakages are effectively recorded and reported to the adequate management entity, along with immediate clean-up.
- Daily cleaning of streets and pathways in vicinity of rehabilitation site that are affected by soil and dust

Control of Odor Emissions

• Transport trucks, specifically trucks transporting asphalt, are to be tightly covered at all hauling times to reduce as much as possible release of unpleasant odors.

1.25.3 Acoustic Environment

Impacts on acoustic environment were assessed as: direct, moderate, local, short-term, reversible, of high likelihood of occurrence and of medium significance. Thus, the proposed mitigation measures include:

During the road bypass rehabilitation works, excessive noise emissions can be reduced by adopting the following measures:

- Applying an appropriate schedule such as from 8 am to 4 pm to avoid any works that may cause noise and vibration during nighttime. Additionally, nighttime activities should be done using noise reducing means or low-noise technologies.
- Using vehicles and equipment that meet national standards for noise and vibration.
- Regular maintenance of the machinery, equipment and vehicle should be carried out to prevent excessive noise.
- Publishing and registering allowed working time of rehabilitation machines with local authorities and ensuring strict compliance with set times.
- Restricting the use of noisy machines and/or adopting noise-reducing means (silencers) for rehabilitation machines, especially near sensitive areas.

1.25.4 Biodiversity

Impacts on biodiversity were assessed as: direct, moderate, local, medium-term, irreversible, of medium likelihood of occurrence and of medium significance. Thus, the proposed mitigation measures are:

Induced negative impacts of road projects on biodiversity can be minimized by taking special care when passing through rich or critical natural ecosystems (rivers).

• A waste management plan must be adopted to avoid contaminating the soil and water

and hence affecting the local biota;

- Workers should be instructed to protect flora and fauna when feasible as well as their habitats;
- Washing of vehicles and machinery should be done offsite and away from particular biotopes (habitats near springs and rivers); More specifically special attention is needed when section 1 of Baalbek R3 is in close proximity of Ain Allaq spring at station 6+400, section 1 of Baalbek R6b crosses several winter drainage channels and the Litani River in between stations [0+000 and 2+100] and Baalbek R12 is in close proximity to Younine spring (<200m) after station 9+700);
- Solid waste, rehabilitation debris should not be dumped into the natural habitat;
- Restricting the use of noisy machines and/or adopting noise-reducing means (silencers) for rehabilitation machines, especially near sensitive areas (riparian habitats);
- Water spraying must be done frequently in order to avoid dust accumulation on adjacent agricultural terraces (all Baalbek Roads).
- Road cross-section must be fixed during the rehabilitation phase to reduce the impact on biodiversity, for example, by flattening side slopes. This makes crossing easier for animals that find roads a physical barrier (WB). Also, providing longer sight lines for drivers is recommended as it can reduce collisions with animals by allowing more reaction time.
- Lamps shall comply with the minimum intensity required

1.25.5 Existing Infrastructure

The impacts on the existing infrastructure were assessed as direct, moderate, local, short-term, reversible, of medium likelihood of occurrence, and of low significance. Following are the mitigation measures:

Prepare procedures for rapid notification to the concerned Municipality or public entity and assistance with re-instatement, in the event of any disruption of public utilities.

Splitting works into the road segments will be done to ensure quick progression through roads while causing minimal disruption to traffic. Moreover, in the case of Baalbek R3 section 3 temporary diversions will take place (refer to alternative road map Figure 0-1)

1.25.6 Visual Amenity

The impacts on visual intrusion were assessed as of negligible significance. Thus, the proposed mitigation measures are:

- Covering of temporary stockpiled excavations on the side of the road
- Ensuring that the light source is the minimum intensity for the required purpose;
- Ensuring that lights are turned off by timer or manually when they are not needed;
- Ensuring that fittings are chosen that direct light accurately to where it is needed;
- Ensuring that the type of light chosen is the least likely to cause light pollution;

1.25.7 <u>Resource Consumption</u>

Impacts on resource consumption were assessed as: direct, high, moderate, short-term, irreversible, of high likelihood of occurrence and of medium significance. Thus, the proposed

Energy Demand Control

- Ensuring that equipment that are not in use are turned off.
- Conducting regular maintenance and efficient operation of machinery.
- Vehicles should not be allowed to remain idle for long periods.
- Recording monthly fuel consumption.

Raw Material Demand Control

In the context of the project, the Contractor must acquire the required raw materials from a licensed quarry.

1.25.8 <u>Health and Safety</u>

6.1.8.1.Occupational Health and Safety (OHS)

Impacts on health and safety were assessed as: negative, moderate, local, short-term, irreversible, of high likelihood of occurrence and of medium significance.

According to WBG (2007), preventive and protective measures should be introduced according to the following order of priority:

- Elimination through eradicating the activity or source of risk from the work process, such as by substituting a hazardous chemical by a safer chemical.
- Control through adopting engineering controls at the source of impact, such as by acoustic insulation.
- Minimization through designing safe work systems and administrative or institutional control measures, such as by job rotation or training safe work procedures.
- Limitation through providing, using, and maintaining appropriate PPE in conjunction with training, such as by using masks and gloves.

Specific measures according to WBG (2007) to limit impacts due to the open nature of rehabilitation sites and their proximity to the community include:

- Measures to prevent unauthorized access to dangerous areas should be in place
- Openings should be sealed by gates or removable chains
- Fall prevention and protection measures should be implemented, such as the installation of guardrails with mid-rails and toe boards at the edge of any fall hazard area
- Signage should be in accordance with international standards and be well known to, and easily understood by workers, visitors and the general public as appropriate
- Marking all energized electrical devices and lines with warning signs
- Establishing rights-of-way, site speed limits, vehicle inspection requirements, operating rules and procedures, and control of traffic patterns or direction

Training of Personnel

Training is an essential component of safety and health management since workers who

perform tasks without adequate training can cause themselves or others serious injuries or even death. Therefore, the following trainings should be implemented (Muiruri & Mulinge, 2014):

- Ensure that all workers are given proper site-specific instructions on occupational health and safety prior to commencing work.
- The Occupational Health and Safety training should consist of hazard awareness and control measures.
- The training should ensure proper usage of personal protective equipment (PPE).
- The trainees should acquire knowledge of emergency procedures and preventive actions.
- There should also be job-specific health and safety training.
- Additional training should be provided if risks change.
- Refresher training should be provided periodically, if skills are not frequently used.

Noise Emissions

According to WBG (2007), the following should be implemented:

- Employees should not be exposed to a noise level greater than 85 dB (A) for a duration of more than 8 hours per day without hearing protection.
- Another way of protection can be achieved through limiting the duration of noise exposure. For instance, for every 3 dB (A) increase in sound levels, the allowed exposure period should be reduced by 50 percent.
- Periodic medical hearing checks should be performed on employees who are exposed to high noise levels.

Health and Safety Signs

Examples of signs that must be present at the rehabilitation site include but are not limited to the following (DOLIDAR, 2017):

- Wear safety helmets and reflective jackets
- Permit to work areas
- Falling Hazard, Use safety belt
- Watch for moving equipment
- Wear safety footwear
- Wear hearing protection
- Wear eye protection
- First aid
- Danger of electricity
- No smoking
- Work in progress
- Stop and go

First Aid and Injuries

The availability of first aid kits and the adoption of the following recommendations is essential in order to respond quickly and efficiently to any accident or injury:

- At least one laborer per each group of workers onsite should be appointed to respond to emergency cases, on condition that adequate first aid training is provided.
- One employee for every 25 employees on site should be trained in first aid. The assigned personnel should be provided with appropriate identification, including a red hard hat with a white "red cross" symbol and an identification badge (CDR, 2007).
- All workers onsite should know where the first aid facilities are located and how to adequately use first aid kits.
- A full list of nearby hospitals, medical centers and emergency contact numbers should be provided to workers onsite.
- All injuries or accidents at the rehabilitation site should be reported immediately and the Contractor should maintain and keep a record of accidents or illnesses.
- Designing machines to eliminate trap hazards and ensuring that extremities are kept out of harm's way under normal operating conditions.
- Turning off or disconnecting machinery with exposed moving parts.
- Marking all energized electrical devices and lines with warning signs.
- Checking all electrical cords, cables and hand power tools for frayed and exposed cords and following manufacture recommendations for maximum permitted operational voltage.
- Protecting power cords and extensions from physical damages like traffic and environmental factors like getting wet from rain.
- Use mechanical assists to eliminate or reduce exertions required to lift heavy material, hold tools and work objects.

Personal Protective Equipment (PPE)

Proper use of PPEs is essential to limit the occurrence of occupational hazards. Accordingly, the following should be implemented (DOLIDAR, 2017):

- An adequate supply of suitable personnel protective equipment (PPE) such as hard hats, safety boots, reflective jackets, and others should be maintained.
- The PPEs (specifically hard hat and reflective jacket) provided to managers and safety officers should have a different color than the PPEs of the rehabilitation workers onsite.
- Ensure that workers wear PPEs all the time during working hours.
- Workers must be trained on the proper and effective use of personal protective equipment.
- Workers should be aware of the potential risks that they might encounter, in case of not wearing their PPEs.
- Where there is a risk of injury from falling objects, safety helmets must be provided, and worn by the workers.
- Adequate eye protection should be provided and worn whenever there is a possibility of eye injuries.
- When working in an area or with machines that have high noise levels, hearing protection must be worn.
- Gloves must be provided to the workers and the type of the gloves must be appropriate to the type of work being executed.
- Respiratory protection appropriate to a given working activity should be provided to the workers who are exposed to respiratory hazards.

The following PPE should be used when handling and working with asphalt (NIOSH, 2003):

- Wearing thermally insulated gloves to keep asphalt from burning or irritating the skin.
- Wearing long-sleeve shirts and long pants without cuffs and keeping the sleeves rolled down and close to the collar.
- Wearing Steel-toed safety shoes.
- Wearing a face shield, not just safety glasses.

The following mitigation measures should be adopted by labor when handling and working with asphalt (NIOSH, 2003):

- Never stick your head in an asphalt tank or mixing container.
- Never lean over a kettle. Stay upwind from asphalt if possible.
- Enclosing mixing and stirring operations.
- Stop what you're doing if you notice symptoms. Ask your foreman for advice.
- Keep asphalt off your skin and out of your eyes.
- If you do get asphalt in your eyes, flush with water for 15 minutes.
- Eating, drinking and smoking are prohibited during any asphalt activity.

6.1.8.2.Public Health and Safety (PHS)

Site Layout and Planning

- Designing carefully the rehabilitation site in order to avoid or reduce accidents due to trips, slips, and collisions (General layouts are set in Annex 3).
- Providing roads within the zones being rehabilitated with speed limits signs of 25 km/hr to decrease risks of collisions and accidents.
- Restricting access to the zones of unfinished works and providing guards to control entrances and exits.
- No work activities are to be conducted without the presence of barriers, temporary traffic lights, and flagmen if necessary, which are required to warn the public of the existing rehabilitation site and its activities.

Traffic Diversion

Exact locations and distances of detours are to be set by the site engineer. These points are set according to work progress, location and traffic. As such, general precautionary measures are provided to be considered when selecting the detour. It is important to note that the project will not use or rent land for the purpose of diversions.

Moreover, illustrated detour signage should be displayed around the site as necessary. In addition, the approximate location of signs is shown on the drawings (Annex 3). Exact locations are to be determined on site upon engineer's approval.

- The contractor must make informed route choices, thereby avoiding areas with a high risk of erosion or slope instability, or which are particularly sensitive of fuel spills, and to contamination, where feasible.
- The Contractor has to ensure access diversions for traffic at each stage of work and to provide all necessary requirements to facilitate the continuity of traffic circulation
- Prior to any works, the Contractor shall submit to the engineer a detailed method statement showing and describing the following:

- The division of the works into phases and sections
- The various traffic diversions related to each phase of the works.
- The temporary diversion of the different services and utilities (avoid continuous disturbance).
- Adequate warning signs and security of the site, namely through barriers, should be provided during non-working hours.
- Where the pavement crosses service entrances (houses or shops) which are higher or lower than the pavement edge level, the Contractor has to construct concrete steps as directed by the engineer on site. Steps are constructed wherever the difference in elevation between the entrance and pavement levels are more than 250 mm.
- In case where the pavement edge limit crosses a parking or a pedestrian footpath, a depressed sidewalk curb shall be applied as shown on drawings (Annex 3) and directed by the engineer.

Noise Emissions

- Noise levels should be maintained within the national permissible limits (presented in Table 2-4) and limited to working hours as allowed by obtained permits.
- Transportation of construction material during regular working hours should be minimized, when possible.

1.26 Mitigation Measures during Operation

1.26.1 <u>Water and Soil Quality</u>

The impacts of the project on water and soil quality were assessed as: direct, moderate, longterm, local, and irreversible, of medium likelihood of occurrence and of moderate significance. Therefore, the proposed mitigation measures include the following:

- All refueling and maintenance operations shall take place off-site, vehicles should be fueled up before arriving to the road section
- A spill response plan shall be in place and all workers should be trained on its implementation.
- Provision of adequate bins for collection and storage of waste material including litterbins and waste skips
- Preventing the overfilling of the waste containers placed on the road

Also, regarding the control of Storm-water Runoff in the case of maintenance and cleaning activities, it is recommended to maintain the cleaning of the stormwater channels especially before the start of the rainy season and continually collect solid waste in order to prevent the blockage of the drainage system.

1.26.2 Air Quality

The impacts on the air quality were assessed as: direct, moderate, short-term, local, and irreversible, of medium likelihood of occurrence and of medium significance. Therefore, the proposed mitigation measures include the following:

- Ensuring maintenance of all construction equipment regularly, at least once a month.
- Machinery and equipment should be equipped with air pollution control equipment that should be monitored regularly to ensure its effective operation.
- Avoiding idling time of machinery.
- Using dust-suppression methods to reduce emission of particulate matter into the surroundings.
- Prohibit dust-generating activities during excessively windy periods.
- Vehicle maximum speed limit in work zones should be decreased to 25 km/hr.

1.26.3 Acoustic Environment

The impacts on the acoustic environment were assessed as: direct, moderate, short-term, local, and reversible, of high likelihood of occurrence and of medium significance. Therefore, the main proposed mitigation measure includes applying an appropriate schedule for maintenance activities, for instance, from 8 am to 4 pm in order to avoid any works that may cause noise and vibration during nighttime. In addition, nighttime activities should be done using noise reducing means or low-noise technologies.

1.26.4 <u>Biodiversity</u>

Impacts were assessed as direct, moderate, local, long-term, irreversible, of high likelihood of occurrence, and of medium significance.

During the operation of the project, maintenance activities must be conducted properly in order to avoid spillages and natural habitats contamination. Moreover, road cross-section must be fixed during the rehabilitation phase to reduce the impact on biodiversity when roads are operational, for example, by flattening side slopes. This makes crossing easier for animals that find roads a physical barrier. Also, providing longer sight lines for drivers is recommended as it can reduce collisions with animals by allowing more reaction time.

1.26.5 <u>Energy Consumption</u>

The impacts on energy consumption were assessed as: direct, low, short-term, local, and reversible, of moderate likelihood of occurrence and of medium significance. Therefore, in order to reduce energy consumption, the following should be applied:

- Equipment should be turned off when not in use.
- Vehicles should not be allowed to remain idle for long periods.
- Recording monthly fuel consumption.

1.26.6 Public and Workers Health and Safety

The impacts on health and safety are assessed as: direct, low, local, short-term, reversible, of medium likelihood of occurrence and of medium significance. Thus, in order to reduce the impacts on health and safety, the following mitigation measures should be applied:

• Ensure that during maintenance all employees utilize appropriate personal protective equipment (e.g. hard hats, steel toe boots, respirators) and are well trained on occupational health and safety.

• Ensure public safety by informing local citizens of the maintenance activities to be performed through the use of media, public announcements, and signage.

1.27 Social Mitigation Measures during Rehabilitation

6.3.1.1. Mitigation Measures on Socio-Economic Conditions of Surrounding Communities

(1) Traffic Disturbance and Nuisance

In order to reduce the impact of traffic disturbance and nuisance on the surrounding communities, the following measures should be implemented:

- Full coordination with the Municipality before and during the rehabilitation to avoid/minimize any potential impact
- Adequate warning, signing, delineation and channeling at least 500 m down and upgradient from the rehabilitation site must be provided by the project proponents.
- Movement of delivery vehicles outside the site should be restricted to off-peak traffic hours.
- Speed limitation signs should be installed at the access points.
- Full road closures won't be done as all closures will be of partial nature; detours will comprise of merely temporary diversions. In this context, the Contractor has to prepare rehabilitation methods and program of work taking into consideration safety and non-stop traffic along the road (refer to Annex 3)
- Commencement of works should not be allowed prior to placing all the required temporary signs, traffic lights, flagmen, etc... wherever and whenever required. Typical signs used are those that indicate the presence of a diversion ahead, the end of diversion, in addition to signs indicating there are works ahead, among others.
- Clear communication with all PAPs and a robust GRM are essential before commencement of work in order to mitigate traffic nuisance
- The Contractor has to ensure access diversions for traffic at each stage of work and to provide all necessary requirements to facilitate the continuity of traffic circulation.

(2) Labor Influx and Labor Induced SEA

Although SEA risks towards women in the surrounding community is anticipated to be low, implementing measure to avoid the risk of SEA is essential.

Avoiding the risk of SEA will ensure that labor uphold acceptable behavioral manners when interacting with local communities. Therefore, in order to avoid the risk of SEA incidents towards female inhabitants of the surrounding communities, the following measures are highly recommended:

- Providing workers with the necessary training and awareness raising session on issues regarding SEA, prior to signing the CoC (refer Annex 4).
- Obliging employees to attend an induction training course prior to commencing work on site to ensure they are familiar with the company's commitments to address GBV, in specific, SEA and the project's CoC.
- Repeating training and awareness raising on a regular basis as new staff commence work on the project.

- Informing laborers regarding national laws that prosecute perpetrators of SEA
- Providing CoC in a language understood by the workers who will sign the CoC.
- Ensuring requirements in CoCs are clearly understood by those signing it.
- Ensuring that the sanctions embodied in the CoC are be clearly explained.
- Ensuring that workers at the rehabilitation site sign the Code of Conduct (CoC) (refer to Annex 4) that targets GBV risks, specifically SEA induced by labor influx, and penalizes the perpetrators of SEA.
- Verifying that GRM (refer to 8.2.1) is adequately implemented to record complaints from the surrounding communities, to find adequate resolutions and implement corrective actions.

(3) Obstruction of Access Routes to Sensitive Receptors

In order to minimize the temporary obstruction of access routes to residential units, schools, places of worship and hospitals, and touristic sites, the Contractor should ensure adequate and timely communication with the concerned municipalities and dissemination of project-related work schedule with the surrounding community. In other words, the nearby communities will be informed of the exact timing of activities prior to the commencement of works. Additionally, GRM should be clearly communicated and adequately disseminated.

Further the rehabilitation works should not be performed during peak traffic hours (e.g. works can take place when students are already at school) nor in summer or during Baalbek festivals. It is preferable to perform some of the works at night to ensure that access to surrounding schools and residential areas is not hindered. Clear communication with all PAPs and a robust GRM are essential to mitigate the potential risk of obstruction. Also, during rehabilitation of long roads, the Contractor should work on one small segment at a time, to avoid disturbance of the surrounding sensitive receptors for a long period of time. Finally, traffic will be diverted to other alternative roads when needed, namely during the rehabilitation of Baalbek R3 section 3 that is near Baalbek ruins.

6.3.1.2. Mitigation Measures on Socio-Economic Conditions of Labor

(1) Labor Induced SH

Although women participation in rehabilitation works is expected to be low, adequate measures should be addressed to avoid the risk for labor induced SH.

Therefore, laborers should be provided with training sessions and awareness campaigns on SH to ensure that they are aware of issues related to women, social norms and the importance of maintaining and respecting gender equality.

The CoC should be enforced to project laborers (in a language understood by all workers). Additionally, the Contractor should ensure that CoC requirements and sanctions to be applied, if breached, are well understood by signatories, prior to signing the CoC. Further, it is important to ensure that a proper GRM is established to address any kind of violations to the signed CoC.

(2) Child labor

The project should closely monitor the risk of child labor and should have measures in contracts to ensure that those below the working age are not hired and ensure that labor law of Lebanon

Republic of Lebanon - Council for Development and Reconstruction Team International- Engineering & Management Consultants

is followed. In this context, a labor registry and age verification must be maintained during the whole rehabilitation phase. Also, penalty provisions should be available for hiring child labor.

Additionally, during the employment procedure, the Contractor or sub-contractor should abide by the Lebanese Law No.0 dated 1946.

(3) Inadequate Labor Conditions

Safety and protection of workers should be ensured within the contracts provided by the Contractor and continuous monitoring is required to maintain adequate labor conditions. Further, in order to counter inadequate working circumstances that would make both Syrian and low-skilled Lebanese worker at higher risk of exploitation, appropriate rules and regulations should be implemented in order to ensure the protection of laborers.

(4) Social tensions and conflict over job-sharing and dissatisfaction with allocation of project-generated jobs.

Clear criteria for job selection and allocation should be adopted accounting for the ratio of Syrian and Lebanese community workers in Baalbek Caza and types of positions available. Moreover, it is important to avoid competition between Syrian workforce willing to accept lower wages and skilled Lebanese labor. Hence, the Contractor should ensure a fair allocation of job opportunities, and most importantly non-discrimination and fair treatment (such as equal wages/benefits and working conditions) should be ensured among workers. In this context, the Contractor must comply with Decision 29/1 dated 2018 which restricts significant number of jobs to Lebanese only and allows Syrians to occupy jobs that are not restricted to Lebanese, these are mainly covering the construction sector. Finally, clear communication with all affected workers and a robust GRM are essential to mitigate the potential risk of social tensions or dissatisfaction among Syrian and Lebanese workers.

(5) Under-participation or underemployment or discrimination of women

The following measures should be adopted to ensure women employment by the Contractor:

- Setting minimum percentage of women at the employment phase.
- The project should ensure that gender equality is attained when it comes to recruitment, salary levels and others
- Promoting the employment of females in appropriate jobs such as managerial or administrative positions and giving the opportunity to women to decide the suitable operations that they can perform
- Encouraging women through awareness campaigns on the importance of employment in such project in order to enhance their livelihoods.

6.3.1.3. Mitigation Measures on Cultural Resources

A chance-find procedure was developed to address the possibility of archaeological deposits becoming exposed during ground altering activities within the project area and to provide protocols to follow in the case of a chance archaeological find to ensure that archaeological sites are documented and protected as required (refer to Annex 7).

All on site personnel and contractors should be informed of the Archaeological Chance Find

Procedure and have access to a copy while on site. Further, the ESMP requests (1) close coordination between the Contractor and the Directorate General of Antiquities if needed for Baalbek R3 section 3 and (2) a Work Method Statement for section 3 must be provided by the contractor. Some of the main measures to avoid any impacts on the temples include:

- Designate a guard to monitor work activities for this specific section of Baalbek R3
- Delineate the site area in order to prevent any damage or loss of removable objects
- Leaving a buffer zone between the site and the road to be rehabilitated
- Spray water on exposed surfaces during dry periods especially near schools, hospitals, rural communities, etc.
- Cover all dust generating loads carried in open trucks.

1.28 Social Mitigation Measures during Operation

Rehabilitation works under RAP will lead to positive social impacts due to improvement in road conditions such as lighting. This will increase visibility which will contribute to safer environment for women and reduce the probability of SEA. However, some measures are necessary to ensure that positive impacts are maximized. These measures include the following:

- Ensure that workers during the maintenance phase are trained and well understood prior to signing the CoC that targets GBV risks (mainly SEA and SH) and penalizes the perpetrators of GBV.
- Ensure that GRM mechanism is functional to receive any public concerns throughout this phase and to address the received complaints within the set timeframes (specified in section 8.2).

Environmental and Social Management and Monitoring Plan

Environmental and social management and monitoring are essential to ensure that the identified impacts are maintained within the allowable levels, unanticipated impacts are mitigated at an early stage, and the expected project benefits are realized. Thus, the main aim is to assist in the systematic and prompt recognition of problems, encouraging effective preventive and mitigation measures and ultimately achieving the goal of good environmental and social performance. A sound understanding of environmental priorities and policies, properly managing the project, acknowledging the regulatory requirements and keeping updated operational information are fundamental to ensure the effective and satisfactory environmental performance.

1.29 Institutional Setup and Capacity Building

The project works will be executed on the main road network which is under the jurisdiction of the MoPWT. In Lebanon, donor-funded road works projects are implemented by CDR upon the request of the Council of Ministers (CoM). Therefore, in the context of REP project, CDR (Road and Transport Department) will execute the project on behalf of the Government/MoPWT.

In order to achieve proper environmental management and monitoring, a clear, functional institutional structure was defined (refer to Figure 0-1). During the rehabilitation phase, the Contractor would be the primary actor; ensuring compliance of works with the different items specified in the environmental and social management plan. Accordingly, the Contractor will be supervised by several entities appointed by CDR. CDR will be responsible for constant monitoring of the rehabilitation works through weekly reports (sent by the Contractor) and site visits, ensuring and enforcing mitigation measures.

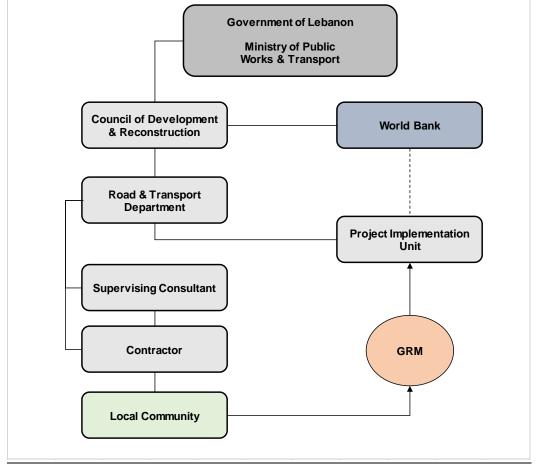
More specifically, the CDR will develop a Project Implementation Unit (PIU) dedicated to the project, which includes social and environmental specialists to monitor and evaluate the project. Moreover, it will engage a supervising consultant to directly monitor the Contractor. In this context, planning, implementation and supervision of environmental safeguards will thus take place at different stages (a) PIU, (b) Supervising Consultant, and (c) Contractor.

PIU will be responsible for providing the overall plan direction, technical support, appraisal and validation of environmental and social management plans, and monitoring of environmental compliance and progress reporting to the World Bank. The responsibility of implementation and management of environmental/social safeguards by the PIU will be coupled with the assignment of supervising consultant (focal point(s) for environmental and social safeguards) who will be in charge of ensuring sound application of the ESMP. Finally, implementation of the ESMPs will mainly be the Contractor s' duty and consequently the Contractor will have to appoint qualified environmental, health and safety consultant and a social development consultant in order to ensure compliance with the ESMPs during the rehabilitation phase of the project.

The main concerned municipalities will be involved in managing and communicating citizens' potential complaints to the CDR (PIU).

Republic of Lebanon - Council for Development and Reconstruction Team International- Engineering & Management Consultants

Figure 0-1 Institutional setup



1.29.1 <u>Training</u>

Despite the institutions' previous experiences in implementing similar projects, institutional capacity development would be beneficial to ensure proper implementation and supervision of the suggested mitigation measures and monitoring program. For instance, human resources can be improved through training and regular follow-up.

In order to ensure safeguard procedure, instruments and monitoring needs of the REP are well understood by the Contractor staff, CDR (i.e. the supervising consultant) will provide trainings. Trainings will aim to familiarize the Contractor's staff on the following guidelines and instruments:

- World Bank's safeguard policies;
- National environmental regulations (the main social and environmental legal texts listed in the legal section of this ESMP);
- Safeguards planning, management and monitoring requirements of the REP as specified in the ESMP; and
- GRM

1.30 Mitigation Plans

Republic of Lebanon - Council for Development and Reconstruction Team International- Engineering & Management Consultants ESMP Report Baalbek Caza

1.30.1 Environmental and Social Mitigation Plans

Table 0-1 Environmental Management Plan in Rehabilitation Phase

Source of Impact	Project Activities	Proposed Mitigation Measures	Responsibility	Cost Estimation (USD)
Emission				
Air Emissions/Odors	Generation of dusts, exhaust gases, and odors from pavement reconstruction and others activities	 Ensuring maintenance of all construction equipment regularly, at least once a month. Machinery and equipment should be equipped with air pollution control equipment that should be monitored regularly to ensure its effective operation. Avoiding idling time of machinery. Ensuring regular maintenance of vehicles. 	Project Contractor / consultant	Included in the rehabilitation Cost
Acoustic Environment	Construction equipment noise and vibrations, earth manipulating activities from pavement milling and drainage excavations	 Applying an appropriate schedule for maintenance activities, for instance, from 8 am to 4 pm in order to avoid any works that may cause noise and vibration during nighttime. Nighttime activities should be done using noise reducing means or low-noise technologies. Using vehicles and equipment that meet national standards for noise and vibration. Regular maintenance of the machinery, equipment and vehicle should be carried out to prevent excessive noise. Publishing and registering allowed working time of construction machines with local authorities and ensuring strict compliance with set times. Restricting the use of noisy machines and/or adopting noise-reducing means (silencers) for construction machines, especially near sensitive areas. 	Project Contractor / consultant	Included in the rehabilitation Cost

Solid Waste and Wastewater Generation	Generation of rehabilitation wastes and domestic-like wastes and wastewater	 Good site practices including the effective disposal of all wastes generated on-site should be adopted. The generated waste onsite should be properly segregated at source into recyclables and organic waste in appropriately labelled waste bins. Sorting at source of domestic and general waste should be implemented. Sufficient waste disposal points must be provided and regular collection for disposal must take place near the road. Adequate bins for collection and storage of waste materials should be provided. Prevent the overfilling of the waste containers. Domestic-like waste shall be removed daily from the site and should be collected by either the concerned municipality or the waste collection company Excavated soil should be stored and transported offsite to a nearest licensed dumpsite due to possible heavy metal contamination. Any excavated unsuitable material should be removed from site within 24 hours. Reuse of contaminated soil material is prohibited and random disposal of this material in open abandoned areas is never allowed. In case of linking the port cabin toilet to a polyethylene storage tank, the following should be done: A specialized Contractor should be selected to periodically collect the wastewater from the polyethylene tank. The supervising consultant should inspect it regularly to check for any leakages and to ensure that the generated wastewater is properly collected before it's full. 	Project Contractor / consultant	Included in the rehabilitation Cost
Accidental Releases	Accidental spills of construction material, and storm water runoff	 Control of Accidental Spills All refueling and maintenance operations shall take place offsite, vehicles should be fueled up before arriving to the road section A spill response plan shall be in place and all workers should be trained on its implementation. 	Project Contractor / consultant	Included in the rehabilitation Cost

		 Control of Stormwater Runoff In case of temporary storage of excavated materials, accidental contamination or spills of the removed soil should be avoided to limit contamination of storm water runoff and in turn the surrounding streams. Any stockpiled construction material should be covered with an impermeable layer to avoid contamination of stormwater runoff. 		
Soil Manipulation	Soil erosion and sedimentation from drainage or sidewalks excavations	 Installation of retaining walls before starting with drainage ditch excavations to block soil erosion Excavations for drainage channels should be carried out in complete precision Placement of geotextile silt traps as appropriate, especially in areas close to water bodies (i.e. Baalbek R3 section 1, R6b section 1 and R12). 	Project Contractor / consultant	Included in the rehabilitation Cost
Existing Infrastructure	Interference of pavement drilling and milling with infrastructure	 Prepare procedures for rapid notification to the concerned Municipality or public entity and assistance with re- instatement, in the event of any disruption of public utilities. Splitting works into the road segments will be done to ensure quick progression through road while causing minimal disruption to traffic. 	Project Contractor / consultant	Included in the rehabilitation Cost
Resources Consumption	Increase energy demand	 Ensuring that equipment that are not in use are turned off. Conducting regular maintenance and efficient operation of machinery. Vehicles should not be allowed to remain idle for long periods. Recording monthly fuel consumption. 	Project Contractor / consultant	Included in the rehabilitation Cost
Biological Resources	Changes in natural habitat and biodiversity	 A waste management plan must be adopted to avoid contaminating the soil and water and hence affecting the local biota; Workers should be instructed to protect flora and fauna when feasible as well as their habitats; Washing of vehicles and machinery should be done offsite and away from particular biotopes (riparian ecosystems); Solid waste, rehabilitation debris should not be dumped into the natural habitats (Section 1 of Baalbek R3 is in close 	Project Contractor / consultant	Included in the rehabilitation Cost

		 proximity of Ain Allaq spring at station 6+400; section 1 of Baalbek R6b crosses several winter drainage channels and the Litani River in between stations [0+000 and 2+100]. Baalbek R12 is in close proximity to Younine spring (<200m) after station 9+700); Restricting the use of noisy machines and/or adopting noise- reducing means (silencers) for construction machines; Water spraying must be done frequently in order to avoid dust accumulation on adjacent vegetation (namely for agricultural lands along Baalbek roads). Road cross-section must be fixed during the rehabilitation phase to reduce the impact on biodiversity, for example, by flattening side slopes. This makes crossing easier for animals that find roads a physical barrier (WB). Also, providing longer sight lines for drivers is recommended as it can reduce collisions with animals by allowing more reaction time. 		
Visual intrusion	Day time and night time rehabilitation works	 Covering of temporary stockpiled excavations on the side of the road Ensuring that the light source is the minimum intensity for the required purpose; Ensuring that lights are turned off by timer or manually when they are not needed; Ensuring that fittings are chosen that direct light accurately to where it is needed; Ensuring that the type of light chosen is the least likely to cause light pollution; 	Project Contractor / consultant	Included in the rehabilitation Cost
Cultural Resources	Movement, or disturbance of soils during the rehabilitation works have the potential to impact archaeological materials, if present	 Where historical remains, antiquity, or any other object of cultural or archaeological importance are unexpectedly discovered during rehabilitation works in an area that is previously known for its archaeological interest (area near Baalbek ruins), or in areas that are not known for their archeological interest, the procedures indicated in the Archeological chance Find procedure (Annex 7) should be applied. Stop rehabilitation activities and notify the responsible authorities, the General Directorate of Antiquities and local authorities (within less than 24 hours). 	Project Contractor / consultant	Not included in the cost

		 Socio-Economic Conditions of Surrounding Communities Traffic Disturbance and Nuisance Full coordination with the Municipality before and during the rehabilitation to aviad/minimize any potential impact Adequate warning, signing, delineation and channeling at least 500 m down and up-gradient from the rehabilitation site must be provided by the project proponents. Movement of delivery vehicles outside the site should be restricted to off-peak traffic hours. Speed limitation signs should be installed at the access points. 		
Social Risks	 ratio) Child labor Inadequate labor conditions Traffic disturbance Obstruction of Access Routes to Sensitive Receptors 	 to Annex 3) Commencement of works should not be allowed prior to placing all the required temporary signs, traffic lights, flagmen, etc wherever and whenever required. Typical signs used are those that indicate the presence of a diversion ahead, the end of diversion, in addition to signs indicating there are works ahead, among others. The Contractor has to ensure access diversions for traffic at each stage of work and to provide all necessary requirements to facilitate the continuity of traffic circulation. Clear communication with all PAPs and a robust GRM are essential to mitigate the traffic nuisance Labor Influx and Labor Induced SEA Providing workers with the necessary training and awareness raising session on issues regarding SEA, prior to signing the CoC (refer to Annex 4). Obliging employees to attend an induction training course prior to commencing work on site to ensure they are familiar 	Project Contractor / consultant	Included in the rehabilitation Cost

 with the company's commitments to address GBV, in specific, SEA and the project's CoC. Repeating training and awareness raising on a regular basis as new staff commence work on the project. Informing laborers regarding national laws that prosecute perpetrators of SEA Providing CoC in a language understood by the workers who will sign the CoC. Ensuring requirements in CoCs are clearly understood by those signing it. Ensuring that sanctions embodied in the CoC are be clearly explained. Ensuring that workers at the rehabilitation site sign the Code of Conduct (CoC) (refer to Annex 4) that targets GBV risks, specifically SEA induced by labor influx, and penalizes the perpetrators of SEA. Verifying that GRM is adequately implemented to record complaints from the surrounding communities, to find adequate resolutions and implement corrective actions Obstruction of Access Routes to Sensitive Receptors In order to minimize the temporary obstruction of access routes to residential units, schools, places of worship and hospitals, the Contractor should ensure adequate and timely communication with the concerned municipalities and dissemination of project-related work schedule with the currounding communicipalities and dissemination of project-related work schedule with the currounding communicipalities and dissemination of project-related work schedule with the currounding communicipalities and dissemination of project-related work schedule with the currounding communicipalities and dissemination of project-related work schedule with the currounding communicipalities and dissemination of project-related work schedule with the currounding communicipalities and dissemination of project-related work schedule with the currounding communicipalities and dissemination of project-related work schedule with the currounding communicipalities and dissemination of project-related work schedule with the currounding communicipalities and disseminat	
• In order to minimize the temporary obstruction of access routes to residential units, schools, places of worship and hospitals, the Contractor should ensure adequate and timely communication with the concerned municipalities and	
 Nearby communities should be informed of the exact timing of activities prior to the commencement of works. The rehabilitation works should not be performed during peak traffic hours (e.g. works can take place when students are already at school). It is preferable to perform some of the works that are not noisy at night to ensure that access to surrounding schools and residential areas is not hindered. During rehabilitation of long roads, the Contractor should 	

· · · · · · · · · · · · · · · · · · ·	
	 work on one small segment at a time, to avoid disturbance of the surrounding sensitive receptors for a long period of time. Clear communication with all PAPs and a robust GRM are essential to mitigate the potential risk of obstruction
	Socio-Economic Conditions of Labor
	Labor Induced SH
	 Laborers should be provided with training sessions and awareness campaigns on SH CoC should be enforced to project laborers (in a language understood by all workers).
	 The Contractor should ensure that CoC requirements and sanctions to be applied, if breached, are well understood by signatories, prior to signing the CoC. The Contractor should ensure that a proper GRM is
	established to address any kind of violations to the signed CoC.
	Child Labor
	• The project should closely monitor the risk of child labor and should have measures in contracts to ensure that those below the working age are not hired and ensure that labor law of Lebanon is followed.
	 Labor registry and age verification must be maintained during the whole rehabilitation phase. Density graviting about the serificities shild be an
	 Penalty provisions should be available for hiring child labor. During the employment procedure, the Contractor or sub- contractor should abide by the Lebanese Law No.0 dated 1946.
	Inadequate Labor Conditions
	Safety and protection of workers should be ensured within the contracts provided by the Contractor

 Continuous monitoring is required to maintain adequate labor conditions. Appropriate rules and regulations should be implemented in order to ensure the protection of laborers. 	
Social tensions and conflict over job-sharing and dissatisfaction with allocation of project-generated jobs.	
 Clear criteria for job selection and allocation should be adopted accounting for the ratio of Syrian and Lebanese community workers in Baalbek Caza and types of positions available. It is important to avoid competition between Syrian workforce willing to accept lower wages and skilled Lebanese labor. The Contractor should ensure a fair allocation of job opportunities, and most importantly non-discrimination and fair treatment should be ensured among workers. (such as equal contractual wages/benefits and working conditions) should be also ensured among workers. Contractors should be forced to abide by the specified Lebanese law determining the minimum wage and minimum working age for children. Clear communication with all affected workers and a robust GRM are essential to mitigate the potential risk of social 	
tensions or dissatisfaction among Syrian and Lebanese workers.	
Under-participation or underemployment or discrimination of women	
 Setting minimum percentage of women at the employment phase. The project should ensure that gender equality is attained. 	
 The project should ensure that gender equality is attained when it comes to recruitment, salary levels and others Promoting the employment of females in appropriate jobs 	
such as managerial or administrative positions and giving the opportunity to women to decide the suitable operations that	

 The training should ensure proper usage of personal protective equipment (PPE). The trainees should acquire knowledge of emergency 	Occupational Health and Safety Hazards	Rehabilitation activities	equipment (PPE).	Project Contractor / consultant	Included in the rehabilitation Cost
---	---	---------------------------	------------------	---------------------------------------	-------------------------------------

	-	
• Refresher training should be provided periodically, if skills are not frequently used.		
Noise Emissions		
According to WBG (2007), the following should be implemented:		
 Employees should not be exposed to a noise level greater than 85 dB (A) for a duration of more than 8 hours per day without hearing protection. Another way of protection can be achieved through limiting the duration of noise exposure. For instance, for every 3 dB (A) increase in sound levels, the allowed exposure period should be reduced by 50 percent. Periodic medical hearing checks should be performed on employees who are exposed to high noise levels. 		
Health and Safety Signs		
Examples of signs that must be present at the rehabilitation site include but are not limited to the following (DOLIDAR, 2017):		
 Wear safety helmets and reflective jackets Permit to work areas Falling Hazard, Use safety belt Watch for moving equipment Wear safety footwear 		
 Wear hearing protection Wear eye protection First aid Danger of electricity 		
No smokingWork in progressStop and go		
First Aid and Injuries		

		 equipment (PPE) such as hard hats, safety boots, reflective jackets, and others should be maintained. The PPEs (specifically hard hat and reflective jacket) provided to managers and safety officers should have a different color than the PPEs of the rehabilitation workers onsite. Ensure that workers wear PPEs all the time during working hours. The following PPE should be used when handling and working with asphalt (NIOSH, 2003): Wearing thermally-insulated gloves to keep asphalt from burning or irritating the skin. Wearing long-sleeve shirts and long pants without cuffs and keeping the sleeves rolled down and close to the collar. Wearing a face shield, not just safety glasses. The following mitigation measures should be adopted by labor when handling and working with asphalt (NIOSH, 2003): Never stick your head in an asphalt tank or mixing container. Never lean over a kettle. Stay upwind from asphalt if possible. Enclosing mixing and stirring operations. Stop what you're doing if you notice symptoms. Ask your foreman for advice. Keep asphalt off your skin and out of your eyes. If you do get asphalt in your eyes, flush with water for 15 minutes. Eating, drinking and smoking are prohibited during any asphalt activity. 		
Public Health and Safety	Rehabilitation activities	 Designing carefully the rehabilitation site in order to avoid or reduce accidents due to trips, slips, and collisions Providing roads within the zones being rehabilitated with 	Project Contractor / consultant	Included in the rehabilitation Cost

 speed limits signs of 25 km/hr to decrease risks of collisions and accidents. Restricting access to the zones of unfinished works and providing guards to control entrances and exits. No work activities are to be conducted without the presence of barriers, temporary traffic lights, and flagmen if necessary, which are required to warn the public of the existing rehabilitation site and its activities
Traffic Diversion
• Exact locations and distances of detours are to be set by the site engineer. These points are set according to work progress, location and traffic. As such, general precautionary measures are provided to be considered when selecting the detour. It is important to note that the project will not use or rent land for the purpose of diversions Moreover, illustrated detour signage should be displayed around the site as necessary. In addition, the approximate location of signs is shown on the drawings (Annex 3). Exact locations are to be determined on site upon engineer's approval.
 The Contractor has to ensure access diversions for traffic at each stage of work and to provide all necessary requirements to facilitate the continuity of traffic circulation. Prior to any works, the Contractor shall submit to the engineer a detailed method statement showing and describing the following: The division of the works into phases and sections The various traffic diversions related to each phase of the works. The temporary diversion of the different services and utilities (avoid continuous disturbance). Adequate warning signs and security of the site, namely through barriers, should be provided during non-working
hours.Where the pavement crosses service entrance (houses or

 shops) which are higher or lower than the pavement edge level, the Contractor has to construct concrete steps as directed by the engineer on site. Steps are constructed wherever the difference in elevation between the entrance and pavement levels are more than 250 mm. In case where the pavement edge limit crosses a parking or a pedestrian footpath, depressed sidewalk curb shall be applied as shown on drawings (Annex 3) and directed by the engineer. 	
Noise Emissions	
• Noise levels should be maintained within the national permissible limits (presented in Table 2-4) and limited to working hours as allowed by obtained permits.	
• Transportation of construction material during regular working hours should be minimized, when possible.	

Table 0-2 Environmental and Social Management Plan in Operation Phase

Source of Impact	Project Activities	Mitigation Measures	Responsibility	Cost Estimation (USD)
Emission				
Air Emissions	Dust and exhaust emissions	 Ensuring maintenance of equipment used in road maintenance activities (e.g. shovel, steel roller, excavator) regularly, at least once a month. Machinery and equipment should be equipped with air pollution control equipment that should be monitored regularly to ensure its effective operation. Avoiding idling time of machinery. Using dust-suppression methods to reduce emission of particulate matter into the surroundings. Prohibit dust-generating activities during excessively windy periods. Vehicle maximum speed limit in work zones should be decreased to 25 km/hr. 	Project Contractor / consultant	Included in the rehabilitation Cost

Acoustic pollution	Vehicle and equipment noise from maintenance activity	 Applying an appropriate schedule for maintenance activities, for instance, from 8 am to 4 pm in order to avoid any works that may cause noise and vibration during nighttime. Nighttime activities should be done using noise reducing means or low-noise technologies. 	 Contractor during the first year Municipalities and MoPWT after the one- year period 	Secured by responsible party
Solid waste and Wastewater Generation	Accidental spills and Generated domestic solid waste and wastewater during maintenance	 All refueling and maintenance operations shall take place off-site, vehicles should be fueled up before arriving to the road section A spill response plan shall be in place and all workers should be trained on its implementation. Provision of adequate bins for collection and storage of waste material including litterbins and waste skips Preventing the overfilling of the waste containers placed on the road Proper disposal of any generated wastewater during maintenance activities Maintain the cleaning of the stormwater channels especially before the start of the rainy season and continually remove debris and solid waste in order to prevent the blockage of the drainage system 	 Contractor during the first year Municipalities and MoPWT after the one- year period 	Secured by responsible party
Depletion of Resources				
Biological Resources Light and n pollution negative effect biodiversity (fa and flora)		 When conducting maintenance activities, a waste management plan must be set to avoid contaminating the nearby streams and affecting the local biodiversity. Install silencers to the maintenance machines Road cross-section must be fixed during the rehabilitation phase to reduce the impact on biodiversity when roads are operational, for example, by flattening side slopes. This makes crossing easier for animals that find roads a physical barrier (WB). Also, providing longer sight lines for drivers is recommended as it can reduce collisions with animals by allowing more reaction time. 	 Contractor during the first year Municipalities and MoPWT after the one- year period 	Secured by responsible party

Resources Consumption	Energy Consumption	 Equipment should be turned off when not in use. Vehicles should not be allowed to remain idle for long periods. Recording monthly fuel consumption. 	•	Contractor during the first year Municipalities and MoPWT after the one- year period	Included in Construction Cost	
Other Impacts	_					
Health and Safety Hazards	Maintenance related accidents	 Ensure that during maintenance all employees utilize appropriate personal protective equipment (e.g. hard hats, steel toe boots, respirators) and are well trained on occupational health and safety. Ensure public safety by informing local citizens of the maintenance activities to be performed provided through the use of media, public announcements, and signage Signage should be in accordance with international standards and be well known to, and easily understood by workers, visitors and the general public as appropriate Marking all energized electrical devices and lines with warning signs Establishing rights-of-way, site speed limits, vehicle inspection requirements, operating rules and procedures, and control of traffic patterns or direction Ensure that all workers are given proper site-specific instructions on occupational health and safety prior to commencing work. The Occupational Health and Safety training should consist of hazard awareness and control measures. The training should ensure proper usage of personal protective equipment (PPE). 	•	Contractor during the first year Municipalities and MoPWT after the one- year period	Secured responsible party	by
Social	GBV risks and public complaints	 Ensure that workers during the maintenance phase sign the CoC that targets GBV risks and penalizes the perpetrators of GBV. Ensure that GRM mechanism is functional to receive any public concerns throughout this phase and to address the received complaints within the set timeframe (specified in section 8.2) 	•	Contractor during the first year Municipalities and MoPWT after the one- year period	Secured responsible party	by

1.31 Monitoring Plan

Environmental and social monitoring is one of the most important parts of an efficient and coherent operation of a project. All environmental and social requirements and restrictions from authorities, project owners and local communities are interlinked and form the primary reference for monitoring and evaluation. In other words, monitoring aims to ensure that all project activities undertaken are environmentally and socially sound, while considering the mitigation measures discussed in the previous section.

It does so by defining a clear set of measurable indicators in an attempt to properly evaluate the project's performance from both an environmental and a social aspect. These indicators, also known as Key Performance Indicators (KPIs), can then be used to assess the project's implementation in a timely manner. Consequently, they assist in the early detection of any deviations from the project's goals. It is important to note that the assessment of all proposed measures is vital to ensure their proper implementation and the optimal operation of the project.

This allows the involved parties to take any corrective measures and limit any unsatisfactory performance if such a case arises. It also allows them to accurately communicate the performance of the project with regulators, the public, or other stakeholders.

Monitoring involves the observation, review, and assessment of onsite activities (including parameters) to ensure adherence to regulatory standards and the suggestions made to lessen negative impacts.

1.31.1 Monitoring Plan Implementation

Contractor s shall employ qualified environmental and health officers/inspectors responsible for monitoring project activities. Their aim is to ensure that the proposed activities, including the suggested mitigation measures, are properly implemented during the rehabilitation phase. The relevant ministries would also be expected to follow up, if deemed necessary, on the proper implementation and abidance by the relevant laws and regulations.

Monitoring during the operational phase is mainly the responsibility of CDR and any concerned local authorities, namely the relevant municipalities. The KPIs for this project are listed in Table 0-3.

Parameter	Standard/Indicator	Phase			
Air quality	Lebanese Stack Emission Standards				
7 in quanty	Lebanese Exhaust Emissions Standards for Vehicles				
Occupational health	Number of accidents and working days lost				
-	Health and Safety Guidelines				
and safety	Compliance with Lebanese Labor Law				
Public safety	Number of accidents involving public safety	Rehabilitation and post			
Noise levels	Lebanese Noise Emission Limits for Outdoor Areas	rehabilitation phase			
Soil and water	Compliance with Lebanese Standards for the Discharge of				
quality	wastewater to sewage network/ surface water				
	Labor age, labor wage, percentage of women in labor, work				
Others	injuries, code of conduct trainings, number of grievances				
	(internal and/or external)				

Table 0-3 Key performance indicators for the monitoring plan

The monitoring requirements associated with the management strategies which should be implemented during rehabilitation and operation are outlined in Table 0-4 and Table 0-5.

Impact	Parameters to Monitor	Frequency	Monitoring Location	Monitoring Method	Standard/Guidelines National/International	Monitoring Responsibility	Institution al Follow- up	Approximate Cost (USD/year)
Emissions		-		-				
Air Emissions/ GHG/Dust	PM2.5-10, SOx, NOx, O3, CO, Total Suspended Particles (TSP)	Testing once during the project life and weekly inspection	 Construction vehicles exhaust Around rehabilitation site for dust 	 Single point sampling (at one quarter the diameter across the stack/source) Visual opacity measurement (smoke inspection) 	Particulate Matter (PM<10) 80 µg/m3 Sulfur dioxide (SO2) 120 µg/m3 Nitrogen dioxide (NO2) 150 µg/m3	Supervising Consultant	CDR (PIU)	104,000 (2000 per test)
Noise	Noise Levels (Lmin, Lmax, and Leq)	Monthly during noisy operation	Around the rehabilitation site, especially near loud machinery and major rehabilitation activities	One sample per location (near sensitive receptors)	Refer to Table 0-7	Supervising Consultant	CDR (PIU)	Included in rehabilitation Cost
WW Generation	pH, Temperature: max, BOD, COD, Sulfate, Fecal Coliform, Total Coliform, Suspended solids, Oil and grease	Before commence ment of work and bi-annually	Sediment trap at downstream assigned for contaminated stormwater runoff	Two samples at effluent of chosen sediment trap	pH: 6-9 Temperature: max 30 °C BOD: 25 mg/L COD: 125 mg/L Sulfate: 1 mg/L Fecal Coliform: 0 CFU/100ml Total Coliform: 0CFU/100ml at 370C Suspended solids: 60 mg/L Oil and grease: 50 mg/L	Supervising Consultant	CDR (PIU)	600

Table 0-4 Environmental Monitoring Plan in Rehabilitation Phase

Impact	Parameters to Monitor	Frequency	Monitoring Location	Monitoring Method	Standard/Guidelines National/International	Monitoring Responsibility	Institution al Follow- up	Approximate Cost (USD/year)
	Domestic-like wastewater	Daily	Polyethylene storage tank (in case portacabin toilet is not linked to WW network)	Visual inspection	Prohibit leaks from tank Prohibit overfilling of tank	Supervising Consultant	CDR (PIU)	Included in rehabilitation Cost
Accidental Releases	Number of spills/leaks (of lubricants, oil, fuel, or other chemicals)	Weekly	Around the rehabilitation site, especially near equipment, material, and storage tanks	Visual inspection	N.A.	Supervising Consultant	CDR (PIU)	Included in rehabilitation Cost
Depletion	of Resources	1			1	1	1	
Energy Resources	Fuel consumption rates	Monthly	At fuel storage tanks area	Respective to fuel consumed	N.A	Supervising Consultant	CDR (PIU)	Included in rehabilitation Cost
Biological Resources	Audit for particular biotopes	Weekly	Riparian habitats near water channels and streams	Samples and photos per location and GPS point	N.A	Supervising Consultant	CDR (PIU)	Included in rehabilitation Cost
Socio-Eco	nomic	•		-			•	
GBV	Code of conduct trainings Signed forms Dates of training	Bi-annually	At training locations	Respective to the amounts of trainings conducted	N.A.	Supervising Consultant	CDR (PIU)	Included in rehabilitation Cost
	GBV-related internal grievances	Monthly	At each rehabilitation zone	Received complaints and GRM records	N.A.	Supervising Consultant	CDR (PIU)	Included in rehabilitation Cost
OHS	Total number of work injuries OHS-related internal grievances OHS-related trainings	Continuous ly	At each rehabilitation zone	Visual inspection Employee records	N.A.	Supervising Consultant	CDR (PIU)	Included in rehabilitation Cost
	Visual field inspections	Continuous ly	Around rehabilitation site and used roads	Continuous visual inspection	N.A	Supervising Consultant	CDR (PIU)	Included in rehabilitation Cost

Impact	Parameters to Monitor	Frequency	Monitoring Location	Monitoring Method	Standard/Guidelines National/International	Monitoring Responsibility	Institution al Follow- up	Approximate Cost (USD/year)
	Verbal complaints by workers Ensure use of PPE							
Social Tensions and Conflicts over Job- Sharing	Number of related grievances Percentage of workers (based on gender, nationality)	Monthly	Around the rehabilitation sites Employee records	Received complaints and records	N.A.	Supervising Consultant	CDR (PIU)	-
Obstructing Access to Amenities	Type, location, and duration of amenity to which access was obstructed	Daily	At rehabilitation sites	Visual inspection	N.A.	Supervising Consultant	CDR (PIU)	Included in rehabilitation Cost
Working conditions	Labor's wages	Monthly	Laborers' contracts	Workers complaints records Labor law verification	N.A.	Supervising Consultant	CDR (PIU)	-
Child labor	Labor's age	Monthly	Laborers' records/ files	Labor registry and age verification Labor law verification	N.A.	Supervising Consultant	CDR (PIU)	-
Underempl oyment of Women	Percentage of female employees in workforce	Bi-annually	Laborers' records/ files	Labor registry	N.A.	Supervising Consultant	CDR (PIU	-
Other Grievances	Internal and external grievance reports	Weekly or upon grievance occurrence	At each rehabilitation zone	Complaints records	N.A.	Supervising Consultant	CDR (PIU	Included in rehabilitation Cost
Other Impa	<u>ncts</u>							

Impact	Parameters to Monitor	Frequency	Monitoring Location	Monitoring Method	Standard/Guidelines National/International	Monitoring Responsibility	Institution al Follow- up	Approximate Cost (USD/year)
Visual intrusion	Dust pollution (opacity)	Daily	At dust generating activities	Several photographs per location + opacity measurement	N.A	Supervising Consultant	CDR (PIU)	Included in rehabilitation Cost
Damage to existing infrastructu re	Type, size, and number of damaged infrastructure entities	Daily	Around the rehabilitation site.	Visual inspection	N.A.	Supervising Consultant	CDR (PIU)	

Impacts	Parameters to Monitor	Frequency	Monitoring Location	Monitoring Method	Standard/Guidelines National/International	Monitoring Responsibility	Approximate Cost (USD/year)
Emissions							
Noise	Noise Levels (Lmin, Lmax, and Leq)	Bi-annually or upon complaints	Along the two concerned roads near sensitive receptors and complainers	One sample per location	Refer to Table 0-7	Supervising Consultant	Included in rehabilitation Cost
WW Generation	Leakages, spillages, improper discharges, etc.	Annually	Upon maintenance routine, at wastewater piping system	Visual Inspection	N.A.	Supervising Consultant	Included in rehabilitation Cost
Other Impacts							
Social Satisfaction	External complaints or grievances	Bi-annually or upon complaints	Along the two concerned roads	Received complaints and records	N.A.	Supervising Consultant	Included in rehabilitation Cost
Road Safety	Accidents: number, dates, frequency, and causes	Annually	Along the two concerned roads	Visual inspection (of accident logs containing the mentioned data)	N.A.	Supervising Consultant	Included in rehabilitation Cost

Table 0-5 Environmental and Social Monitoring Plan in Operation Phase

1.31.2 Documentation and Reporting

Monitoring yields lots of data regarding project performance. As a result, proper documentation is necessary for two reasons: first to prepare and send performance reports to the concerned parties and second to analyze the acquired data and implement changes when necessary. In this context, monitoring reports will take place as described below.

Contractor's Health and Safety officers submit compliance reports to the Environmental Supervision Consultants on <u>a monthly basis</u>.

The Environmental Supervision Consultants review and approve Contractor reports and submit them to PIU on <u>a monthly basis</u>.

PIU submits environmental/social progress as part of their quarterly project progress reports to the WB on <u>a quarterly basis</u>.

In case of severe incidents (e.g. fatality on site) immediate reporting within 24 hours to CDR and within 48 hours to the WB must be done.

1.31.3 <u>Guidelines for Health and Safety Plan during Rehabilitation</u>

An effective Occupational Health and Safety Plan, in line with World Bank guidelines, for rehabilitation be submitted by the Contractor and approved by the appointed supervising Consultant prior commencement of works. The plan should include at least the following components:

- Proper signage in and around the sites (local language to be understood by all);
- Fire response and spill response measures;
- Proper storage and signage of materials including Material Safety Data Sheets;
- Safety measures according to type of equipment;
- Train workers on lifting and material handling techniques;
- Plan work site layout to reduce the need for manual transfer of heavy objects,
- Personal safety equipment;
- Medical services which includes first aid kits;
- Mobile sanitary facilities;
- Safe drinking water in accordance with regulations.

In addition, the plan should also incorporate all of the previously mentioned measures stated in section 1.25.8 which address in great detail OHS and PHS measures. All rehabilitation staff should be trained on the Health & Safety Plan and the specific safety measures related to their own activities.

Consultation, Disclosure and GRM

1.32 Public Consultation

Project-affected groups, mainly municipalities and local NGOs were consulted on the project's environmental and social aspects.

This ESMP was publicly consulted where a public meeting was arranged for Baalbek Caza and was held at Baalbek Municipality on Thursday February 27, 2020. The number of attendees was 29 of which five were women.

Invitations were sent by the consultant on behalf of CDR to concerned municipalities and NGOs through official letters, emails and direct phone calls. The invitation letter is attached in Annex 5. Invitations were sent to the concerned parties at least one week before the meeting date.

As for NGOs Consultation, this ESMP has targeted them according to their position in Lebanon. They consist of two levels as follows:

a) Local NGOs: they are specific to each Caza. Their mission is to address different concerns and issues among the local society including social, economic, gender equality, environment, poverty, women empowerment, etc. Local NGOs were invited to the public hearings. Table 8 1 represents the name of the invited NGOs and their field of activity. Those local NGOs may play a role of advocates to reduce projects' social and environmental risks.

Organization	Contacts	Activities
Kafa	Maya Haddad maya.haddad@kafa.org.lb kafa@kafa.org.lb	KAFA (enough) Violence & Exploitation is a feminist, secular, Lebanese, non-profit, non-governmental civil society organization seeking to create a society that is free of social, economic and legal patriarchal structures that discriminate against women. KAFA has been aiming to eliminate all forms of gender-based violence and exploitation since its establishment in 2005.
Himaya	Lama Yazbek himaya@himaya.org 01 395 315	Himaya was founded in 2008 with the notification number 748/2009. The organization has continued to grow, responding to child protection needs on a national level. The dedicated & multidisciplinary team of professionals covers all Lebanese territory with offices in Mount Lebanon, South Lebanon, North Lebanon and the Bekaa; ensuring accessible services to children across Lebanon. In order to achieve its mission, Himaya works with children as well as their families and environment as a whole. Himaya strives for a radical change on a national level in order to improve the lives of children in Lebanon.
Lost	Rabih Allam rallam@lostlb.org	Lebanese NGO that works with people, particularly women and youth to create a more developed and equitable society through reducing poverty, eliminating exclusion, and fostering a culture of peace.

Table 0-1 List of Contacted Local NGOs

b) International NGOs: they are covering the whole country and their consultation will be

applied to all the ESMPs of the REP. They provide relief and developmental aid to many developing countries. They support the society in responding to crises and helps people whose lives and livelihoods are shattered by conflict and disaster to survive, recover and gain control of their future. When the crisis in Syria erupted in early 2011, numerous International NGOs responded to the humanitarian crisis and worked directly with the Syrian in Lebanon by providing aid and responding to their critical situation.

This ESMP consulted International NGOs (see Table 8-2) to inform them about the Project, disseminate it, ask them to circulate its impacts and activities among Syrian and tell them that they can inquire about additional information and/or submit a complaint (if any) by contacting the Grievance Redress Mechanism (GRM) Unit on 01980096 ext.: 317 or send an Email to rstephan@cdr.gov.lb or register by hand an official letter at the CDR.

In Baalbek Caza, the total number of registered Syrian is 123,788 (UNHCR, 2016). They were contacted through the International NGOs to seek their feedback about the Project. Accordingly, this ESMP did not receive any concern about the Project.

NGO Name	Contacts	Intervention Sector(s)	Comments
ANERA Lebanon	Mrs. Dima Zayat Deputy Country Director T: 01382590 (ext: 105) M: 70051813 E: dzayat@aneralebanon.org	 Children & Youth Development Education Relief Services Water sanitation and hygiene 	Mrs. Zayat received the Project information sheet and explained that recently Anera operations in Lebanon have grown substantially to cope with the Syrian crisis. They have six offices throughout Lebanon. She welcomed the idea of the Project and will disseminate it across her organization.
ACTED	Mr. Jack French Deputy Country Director T: 01324331 M: 79160375 E: jack.french@acted.org	 Development Infrastructure & Services Rehabilitation Labor & Livelihoods Shelter Water sanitation and hygiene 	Mr. French received the Project information sheet and explained that ACTED is working with Syrian in Beirut and northern districts of Mount Lebanon (Baabda, Metn, Keserwane and Jbeil), as well as in Akkar District. He welcomed the idea of the Project and will disseminate it across his organization.
Danish Refugee Council (DRC)	Mr. Rickard Hartmann Country Director T: 01339052 (ext: 201) E: rickard.hartmann@drc.ngo	 Direct Assistance Protection Shelter Community Empowerment and Livelihoods 	Mr. Hartmann received the Project information sheet and explained that DRC is working with Syrian on many sectors in different locations across Lebanon including Beirut, Tripoli, Kobayat and Zahle. He welcomed the idea of the Project and

Table 0-2: Consulted International NGOs and their Activities

	will disseminate it across
	his organization.

During the public participation, project details and design, impacts and mitigation measures were presented in a 35-minute presentation (see more details in Annex 5), which has followed by an open discussion with the attendees. In particular, the consultant informed the attendees about the project objectives, the identified natural, economic, and social resources of importance in the area, the project's possible environmental and social risks, the project GRM mechanism and the planned mitigation measures. The GRM was communicated to all attendees. Potential complaints from work activities can be sent to CDR in the context of the project GRM mechanism.

The main attendees of the meeting were namely the heads of concerned municipalities, women, citizens and relevant local and international NGOs (refer to the lists of attendees in Annex 5). Out of the invited NGOs, Lost and ANERA joined the meeting.

The concerned municipalities were firstly concerned about the employment issue. According to them, this project must prioritize Lebanese workers. More specifically, they warned the Consultant about the Syrian-Lebanese conflicts on job opportunities in the area. Further, local authorities were not satisfied about the selection of roads within the scope of REP. According to them, there are roads that are in greater need for rehabilitation.

A separate meeting with women was organized to further consult them and understand their concerns in relation to the project. Women were concerned regarding their main role in this project and in monitoring any potential law violations by the Contractor during the rehabilitation phase. In particular, they asked about the procedure of sending their complaints in case the Contractor did not abide by the ESMP guidelines. In this context, the consultant and the representative of CDR explained to the concerned parties that the project includes a GRM that will register and address grievances and complaints from individuals and households who are affected by the project. Any complaints must be reported to CDR.

Finally, the NGOs that were present in the meeting expressed their wish to cooperate on this project. DRC suggested to provide guidance in relation to job employment, whereas, Lost (a local NGO), notified that the Contractor must coordinate with them once the project started as they are working on rehabilitating certain roads in the area that according to them overlap with REP roads.

1.33 . Grievance Redress Mechanism (GRM)

The project will include a project-wide GRM that will register and address grievances and complaints from individuals and households who are affected by the project. Anonymous grievances will be addressed in both GRMs for communities and workers. The maximum anticipated time needed to close a GRM case is 45 days.

1.33.1 GRM for Surrounding Communities

The primary purpose of the GRM will be to provide clear and accountable means for project beneficiaries and affected persons to raise concerns of possible tensions and feelings of exclusion and complaints and seek solutions when they believe they have been harmed by the project. As such, the GRM will allow citizens to directly voice concerns or grievances to the implementing agency and ensure that these concerns are responded to and addressed in a timely manner.

The key objectives of the GRM are:

- Record, categorize and prioritize the grievances;
- Resolve the grievances via consultation with all stakeholders (and notify those stakeholders of the resolutions)
- Relay any unresolved cases to the relevant authority.

The GRM will be accessible to all relevant stakeholders who can use this mechanism to send their suggestions, concerns and complaints related to the project. The complaints, suggestions and concerns can be sent by email, mail, phone (through a hotline), in person and other means such as a grievance compliant logging sheet where grievances are registered in writing and maintained as a database. The phone number, e-mail address, and address for receiving complaints will be disclosed among the population and will be posted at the rehabilitation sites in Baalbek Caza, before commencement of project implementation. Moreover, the information on how to access the GRM should be available through billboards, CDR website, etc. The GRM levels of the project are the following (see Figure 8-1):

- <u>Level 1:</u> If any person has any complaint, concern or suggestion regarding the project implementation, he or she can lodge an oral or written grievance through e-mail (GRM.REP@cdr.gov.lb), phone call or text message (01980096 ext:317), or website link (http://www.cdr.gov.lb/study/RoadsEmp/RoadsEmp.htm) to the site engineer or manager of the roads to be rehabilitated in Baalbek Caza. In case an oral complaint is made, it should be written on paper by the receiving unit. The above issue will be resolved within a maximum duration of one week.
- <u>Level 2</u>: If the person is not satisfied with the action of the site manager's Office, he or she can bring the complaint to the attention of the Environmental and Social Specialist of the PIU for the project through e-mail (rstephan@cdr.gov.lb), phone call or text message (01980096 ext: 317), or website link (http://www.cdr.gov.lb/study/RoadsEmp/RoadsEmp.htm). The issue shall be resolved within a maximum of two weeks.
- <u>Level 3</u>: If the person is not satisfied with the decision of the Environmental and Social Specialist of PMU, he or she can bring the complaint to the attention of the PMU Director's Office through e-mail (elieh@cdr.gov.lb), phone call or text message (01980096 ext:159), or website link (http://www.cdr.gov.lb/study/RoadsEmp/RoadsEmp.htm). Once the PIU Director receives the complaint, it needs to be resolved within a maximum of two weeks.

Meanwhile, it is recommended that the aggrieved party is consulted and be informed of the course of act ion being taken, and when a result may be expected.

Moreover, reporting of the complaints to the PIU should be done regularly. The designated person at each level should report to the PIU on the number and subject of new complaints received, and the status of the already existing complaints, if any. The report should also inform the PIU of complaints that could not be resolved at the lower levels and are being elevated to

the PIU Director's attention. The PIU aggregates information received into a status report each quarter, indicating the number and subject of complaints. The quarterly status report also provides up-to-date information on the number and subject of complaints that have been resolved, and the manner in which they have been resolved. This information will be shared with the Bank.

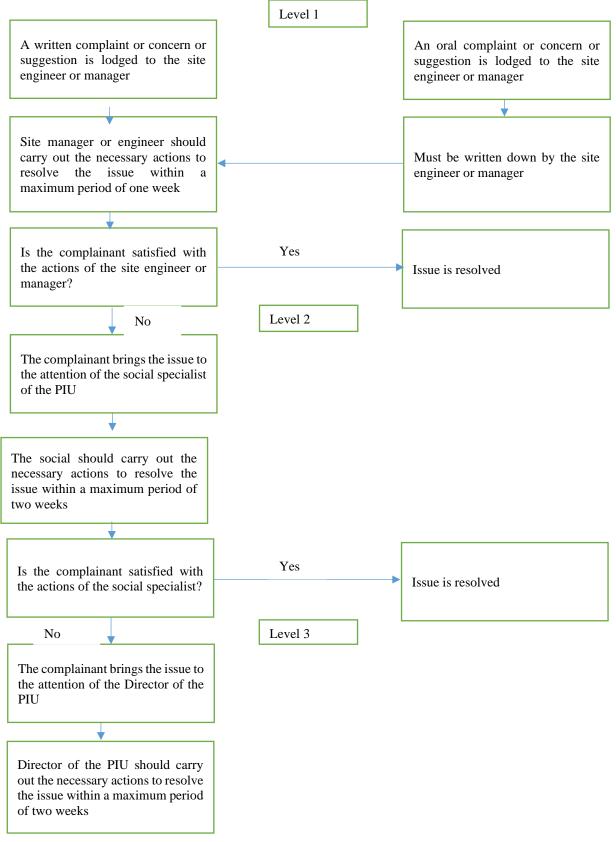
The Complaints Register form (refer to Annex 6) includes the following:

- i) details and nature of the complaint
- ii) the complainant name and their contact details
- iii) date
- iv) Corrective actions taken in response to the complaint.

The GRM does not exclude the formal legal process of the national law. If a grievance remains unresolved following application of the project GRM process, the affected person can initiate legal proceedings in accordance with national law and may have recourse to the Appeals Court as warranted.

Republic of Lebanon - Council for Development and Reconstruction Team International- Engineering & Management Consultants

Figure 0-1 Schematic illustration of the GRM



1.33.2 GRM for Workers

Similar to the GRM for surrounding communities, a GRM for internal employees is necessary, namely the labors onsite. It aims to allow labors to report any wrongdoings in their favor or important concerns they might have. This internal GRM is similar in nature to the one previously discussed (in terms of accessibility, reporting means, etc...). The only main difference is the contact people for each level. In this context, the first level involves reporting to the health and safety officer and has a duration of one week. The second level involves reporting to the PIU Director and should be resolved within one week. It also follows the Complaints Register form (refer to Annex 6).

Conclusion

The ESMP identified and assessed the potential environmental and social impacts of REP and consulted relevant stakeholders when preparing the management plan.

In specific, this ESMP report addresses three selected roads for rehabilitation in Baalbek Caza (R3, R6b, and R12) with a total length of 46 km. The rehabilitation activities include: pavement works, improvement and installation of road surface drainage, construction of retaining walls and installation of safety barriers, marking and signing, and installation and maintenance of lighting poles. Works will involve around 199 workers and the project will extend for a total of 18 months.

Road rehabilitation activities are expected to incur environmental impacts that are similar among all Baalbek Caza roads. Common environmental impacts include fugitive dust emissions, increase in noise, contamination of water quality, disruption to traffic movement, potential damages to existing utilities, and disturbance of local biodiversity. Once roads are rehabilitated, the project is expected to improve drainage systems (less runoff water), road safety conditions, reduce traffic accidents and traffic congestion, and ultimately enhance livelihood opportunities. On the other hand, the main expected environmental impacts on water and soil could result from maintenance activities if not managed properly during the "**Defects Liability Period'** during which the Contractor is responsible for maintenance activities.

In this context the Contractor must implement proper waste and safety plans and all the environmental mitigation measures provided in this ESMP.

A proper management plan was provided for specific concerns regarding the roads in Baalbek. The plan includes measures to control exhaust emissions, dust and odor emissions, and soil manipulation activities during the rehabilitation phase. Moreover, proper measures and guidelines on the control of accidental spills of construction materials were provided to prevent soil contamination were provided. Regarding biodiversity, although the concerned roads are mainly under anthropogenic influences, Contractor s must be careful during the rehabilitation work so that the direct impacts (direct destruction) on ecosystems and associated fauna would be minimal. Waste management plan must be adopted to avoid soil and water contamination that could have irreversible impacts on biodiversity. In other words, rehabilitation debris should not be dumped into the natural habitat (e.g. streams and water channels encountered in Baalbek Caza along the studied roads).

The potential social risks of the project include labor influx, potential risk of labor induced SH towards female workers and SEA towards women in the surrounding community, potential risk of child labor and poor labor conditions; unfair job allocation; underemployment of women; traffic disturbance; and provisional obstruction of access routes to sensitive receptors which is expected to be high specifically for Baalbek R3 section 1 and 2, R6b section 1 and R12 that are dominantly surrounded by residential areas and other nearby sensitive receptors (schools and places of worship) at a distance of less than 10 m. Additionally, Baalbek R3 section 3 is close to the archeological site, Baalbek ruins. In this context, the ESMP provided measures to mitigate these risks through periodic monitoring of labor conditions, specific required clauses within contracts that aim to protect workers, and the CoC for GBV issues. In addition, a robust GRM must be clearly communicated to all project-affected persons before and during project implementation.

Moreover, a monitoring plan was set along with defined responsibilities for the operationalization of the ESMP. In other words, the ESMP generated key project environmental and social indicators to monitor project implementation success. It is designed to guarantee effectiveness in the measurement of major project outcomes and outputs based on measurable indicators.

Lastly, a Construction Environmental and Social Management Plan must be prepared once the Contractor s are appointed. This CESMP must account as well for the recommendations and guidelines provided within this ESMP to ensure protection of the surrounding environment and the society.

References

Abdallah, S. M., Habib, R. R., Nuwayhid, R. Y., Chatila, M., & Katul, G. (2007). Radon measurements in well and spring water in Lebanon.

Abi-Saleh, B., Safi, S. et al. 1996. La Flore Terrestre: Habitats Forestiers et Ecosystèmes Naturels. In: UNDP - Ministère de l'Agriculture (Liban), Étude de la Diversité Biologique du Liban, T. III, Projet PNUE / GF / 6105-92-72.

Ahn, C., Pan, W., Lee, S., & Peña-Mora, F. (2010). Enhanced estimation of air emissions from construction operations based on discrete-event simulation. In Proceedings of the International Conference on Computing in Civil and Building Engineering, Nottingham, UK (Vol. 30).

Bourne, L. (2016). Targeted communication: The key to effective stakeholder engagement. Procedia-Social and Behavioral Sciences, 226, 431-438.

Council for Development and Reconstruction (CDR). (2007). Safety, Health and Environmental Regulations. Beirut, Lebanon.

DOLIDAR (2017). Occupational Safety and Health Guidelines. Government of Nepal

Gerilla, G. P., Takeyama, Y., & Inamura, H. (2000). Environmental impacts of the road and building construction industry in Japan. In Proceedings of the International Symposium on Lowland Technology (pp. 4-6).

International Labour Office (ILO). (1999). Safety, health and welfare on construction sites: A training manual. Geneva: ILO.

- Ledec, G., and Posas, P. 2003. Biodiversity conservation in road projects: lessons from World Bank experience in Latin
- Mao, P., Li, J., Jin, L., & Qi, J. Evaluation on Effects of Construction Dust Pollution on Economic Loss. In ICCREM 2017 (pp. 346-353).

MOEW, UNDP, (2014). "Assessment of Groundwater Resources of Lebanon"

- Morris, S. (2007), Towards reform of the land acquisition framework in India. Indian Institute of Management: Working Paper no. 2007–05–04
- Muiruri, G., & Mulinge, C. (2014). Health and safety management on construction project sites in Kenya. A Case Study of Construction Projects in Nairobi County, Engaging the Challenges–Enhancing the Relevance, 16-21.
- National Institute for Occupational Safety and Health (NIOSH). (2003). Asphalt Fume Exposures During the Application of Hot Asphalt to Roofs: Current Practices for Reducing Exposures.

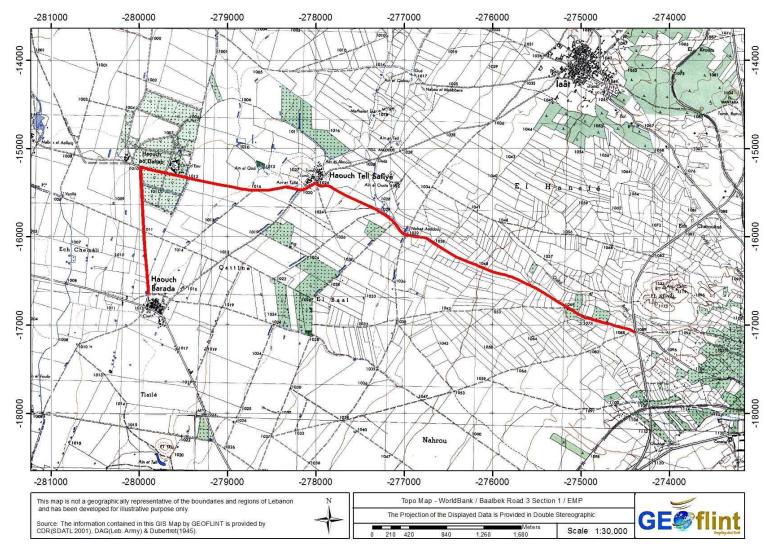
Norseth T, Waage J, and Dale I. (1991). Acute Effects and Exposure to Organic Compounds in Road Maintenance Workers Exposed to Asphalt. Am J Ind Med.

- Rich, C., and Longcore T. (2006). Ecological consequences of artificial night lighting. Island Press, Washington, D.C.
- Sang D. CHOI, Lisa HUDSON, Peter KANGAS, Brett JUNGEN, Jennifer MAPLE and Chevon BOWEN. (2007). Occupational Ergonomic Issues in Highway Construction Surveyed in Wisconsin, United States. Industrial Health 2007, 45, 487–493
- Schwab, K. (2017). The Global Competitiveness Report 2017★ 2018. World Economic Forum.
- Supe, S.M. Gawande (2013). Effect of dust fall on vegetation. International Journal of Science and Research (IJSR) 4: 2319 7064.
- Tohmé G, Tohmé H. (2014). Illustrated Flora of Lebanon, CNRS publications
- Tohmé G, Tohmé H. (1985). Les Mammifères Sauvages du Liban. Publications de l'Université Libanaise, Beirut, 189 pp.
- UNDP. (2008). "Poverty, Growth & Income Distribution in Lebanon"
- UNHCR. (2017). "Vulnerability Assessment of Syrian Refugees in Lebanon 2017"
- World Bank (2018). Good Practice Note Addressing Gender Based Violence in Investment Project Financing involving Major Civil Works.
- World Bank Group (2007). Environmental, Health, and Safety (EHS) Guidelines GENERAL EHS GUIDELINES: OCCUPATIONAL HEALTH AND SAFETY.

Annex

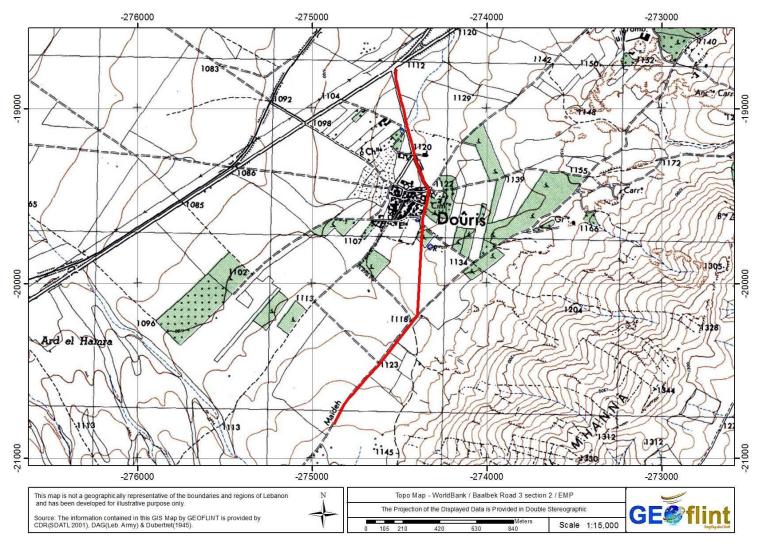
Annex 1: Figures and Tables Related to Chapter 4

Figure A Elevation contour lines for Baalbek R3 section 1 and its surrounding



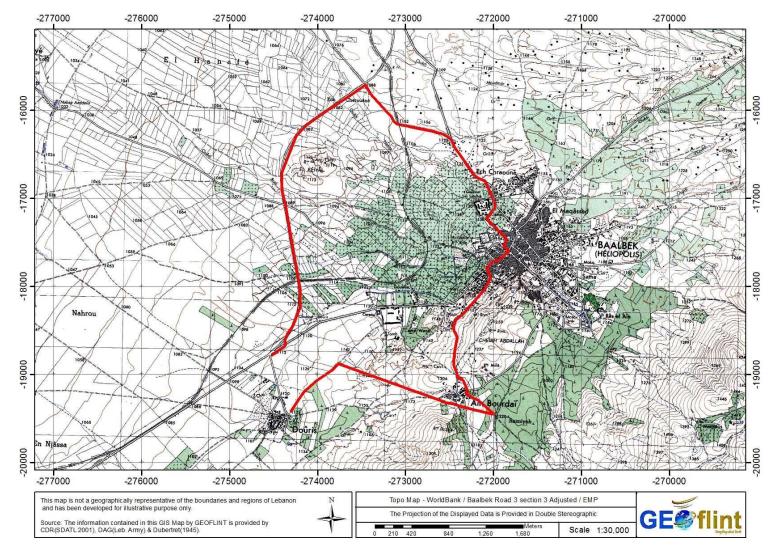
Source: CDR, DAG, & Dubertret; processed by Geoflint

Figure B Elevation contour lines for Baalbek R3 section 2 and its surrounding



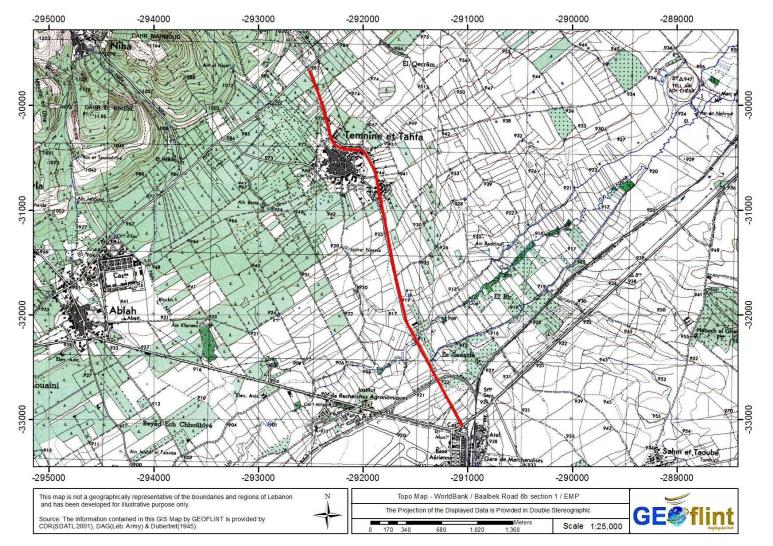
Source: CDR, DAG, & Dubertret; processed by Geoflint

Figure C Elevation contour lines for Baalbek R3 section 3 and its surrounding



Source: CDR, DAG, & Dubertret; processed by Geoflint

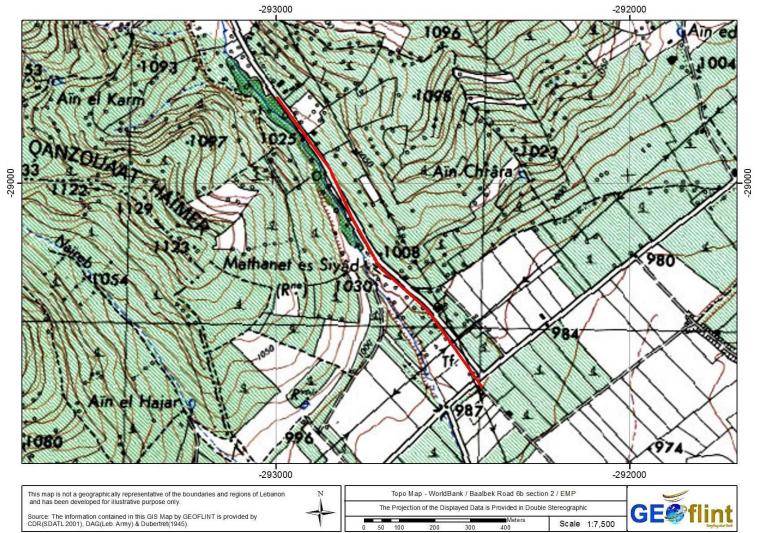
Figure D Elevation contour lines for Baalbek R6b section 1and its surrounding



Source: CDR, DAG, & Dubertret; processed by Geoflint

Republic of Lebanon - Council for Development and Reconstruction Team International- Engineering & Management Consultants

Figure E Elevation contour lines for Baalbek R6b section 2 and its surrounding



Source: CDR, DAG, & Dubertret; processed by Geoflint

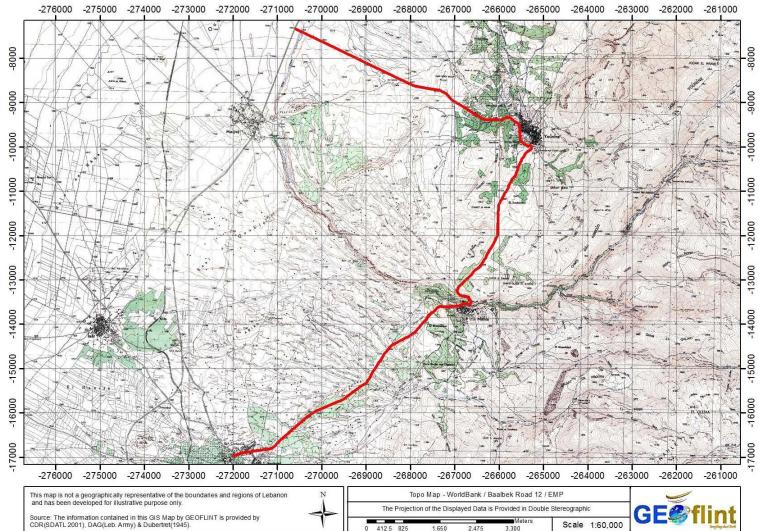


Figure F Elevation contour lines for Baalbek R12 and its surrounding

Source: CDR, DAG, & Dubertret; processed by Geoflint

Republic of Lebanon - Council for Development and Reconstruction Team International- Engineering & Management Consultants

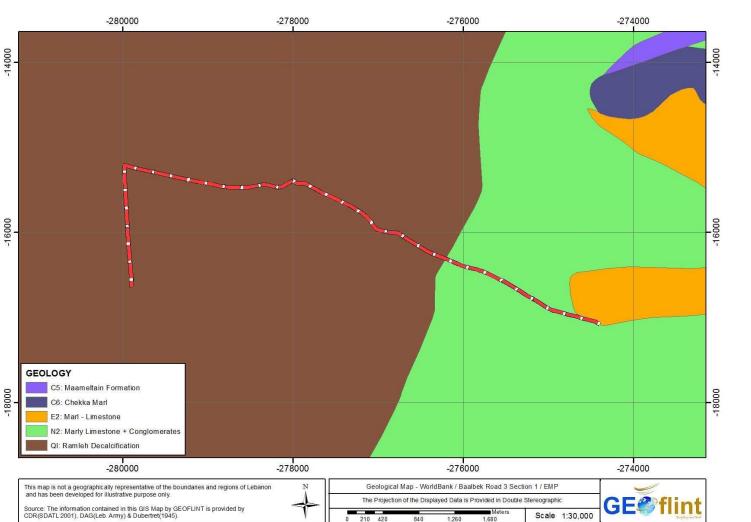
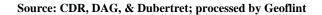
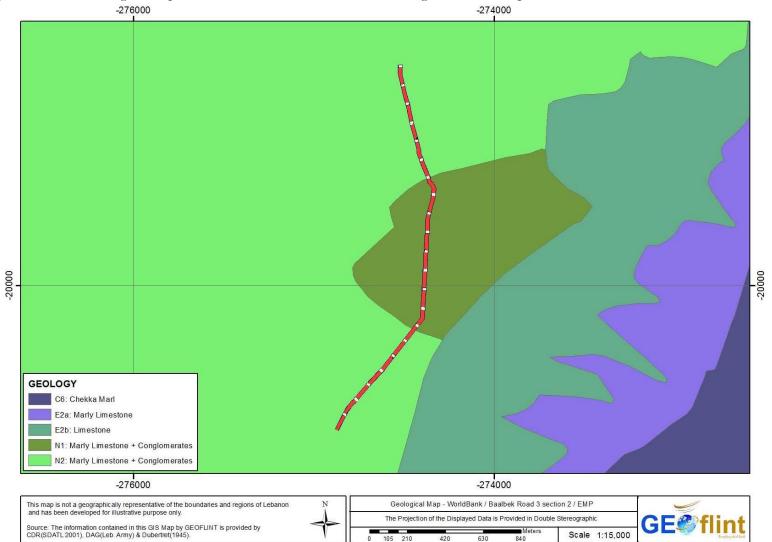


Figure G General Geological map of Baalbek R3 section 1 and its surrounding (surface outcrops)



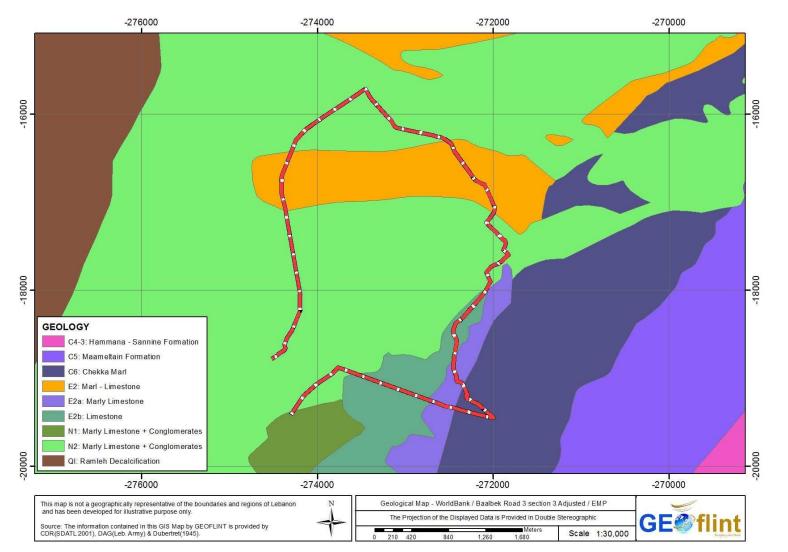
Republic of Lebanon - Council for Development and Reconstruction Team International- Engineering & Management Consultants

Figure H General Geological map of Baalbek R3 section 2 and its surrounding (surface outcrops)



Source: CDR, DAG, & Dubertret; processed by Geoflint

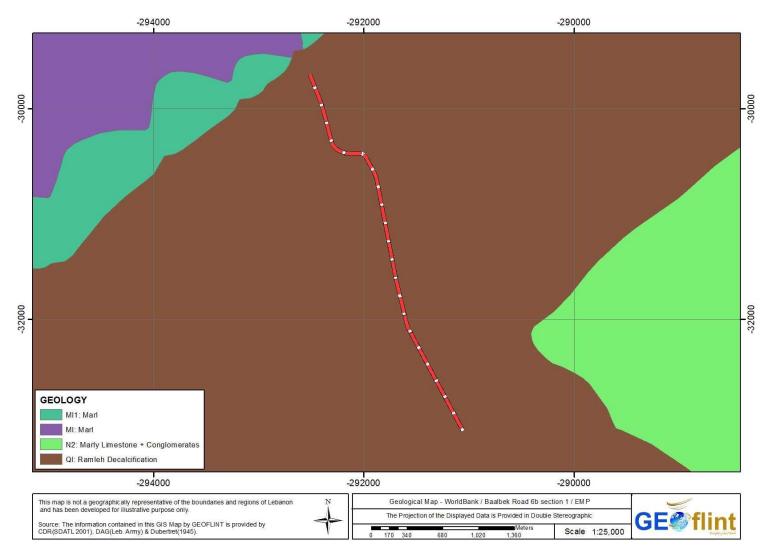
Figure I General Geological map of Baalbek R3 section 3 and its surrounding (surface outcrops)



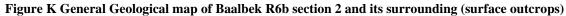
Source: CDR, DAG, & Dubertret; processed by Geoflint

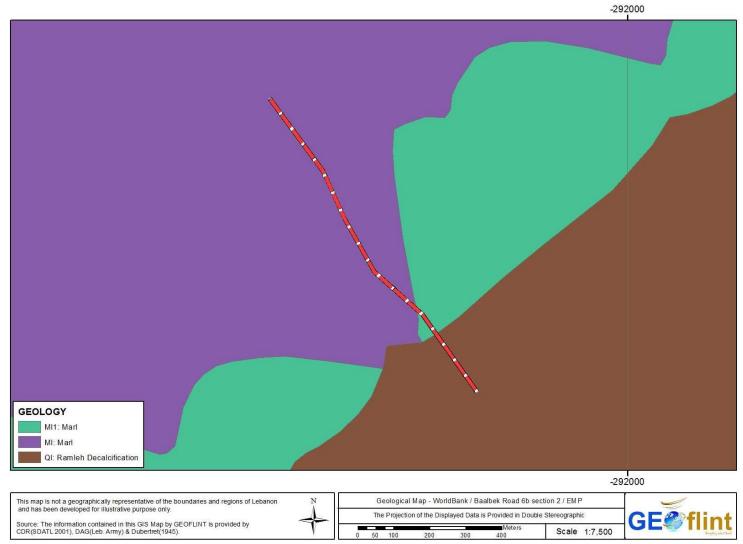
Republic of Lebanon - Council for Development and Reconstruction Team International- Engineering & Management Consultants

Figure J General Geological map of Baalbek R6b section 1 and its surrounding (surface outcrops)



Source: CDR, DAG, & Dubertret; processed by Geoflint





Source: CDR, DAG, & Dubertret; processed by Geoflint

Republic of Lebanon - Council for Development and Reconstruction Team International- Engineering & Management Consultants

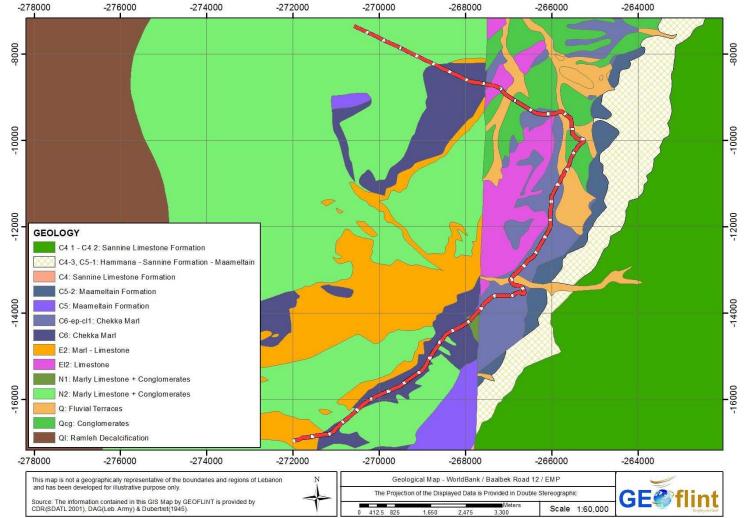
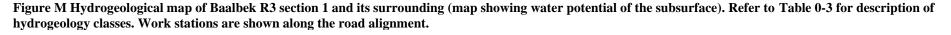
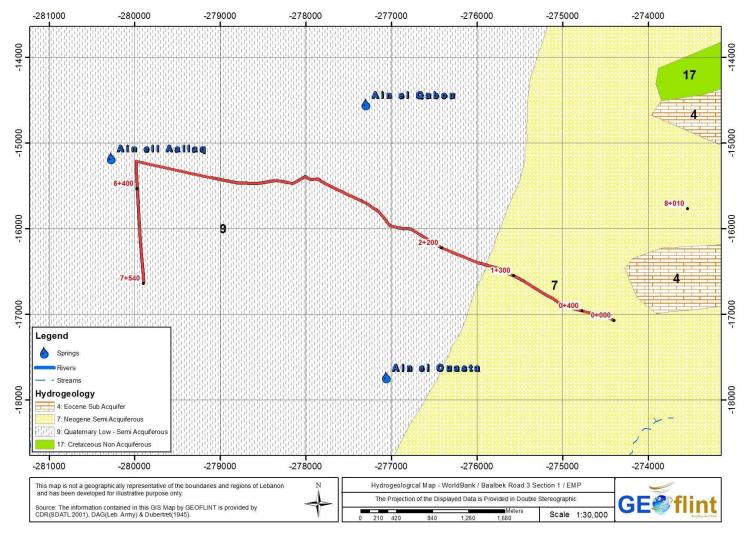


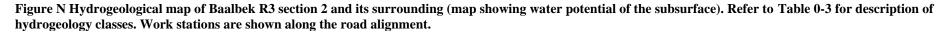
Figure L General Geological map of Baalbek R12 and its surrounding (surface outcrops)

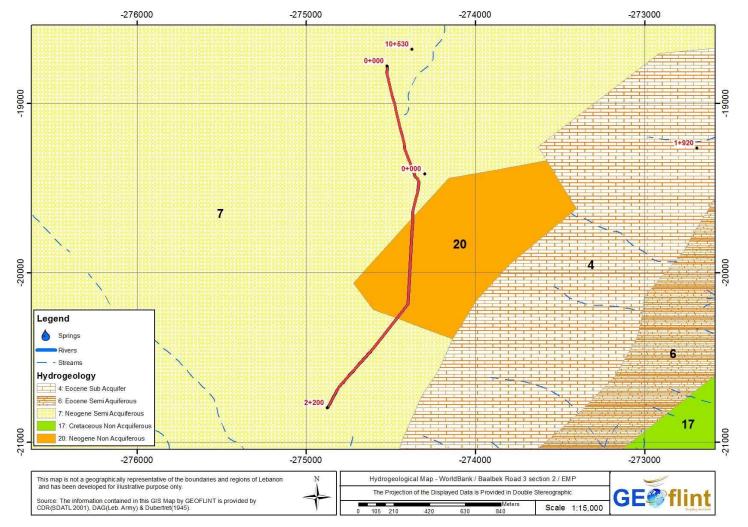
Source: CDR, DAG, & Dubertret; processed by Geoflint



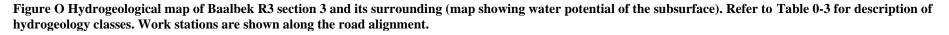


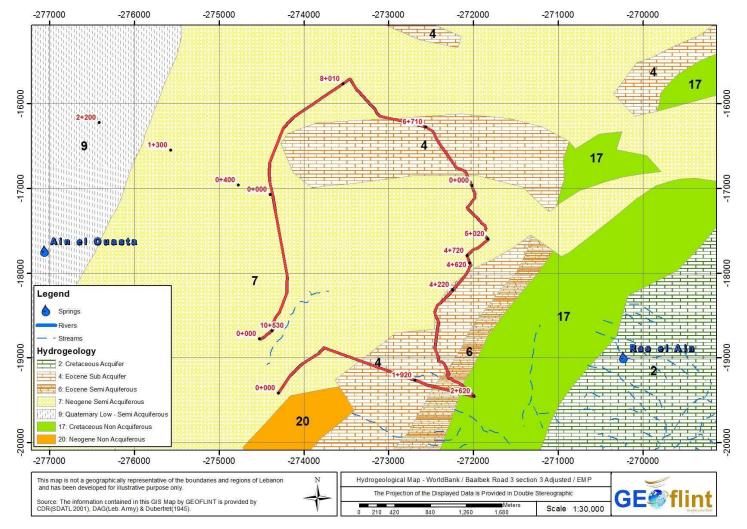
Source: CDR, DAG, & Dubertret; processed by Geoflint





Source: CDR, DAG, & Dubertret; processed by Geoflint





Source: CDR, DAG, & Dubertret; processed by Geoflint

Republic of Lebanon - Council for Development and Reconstruction Team International- Engineering & Management Consultants

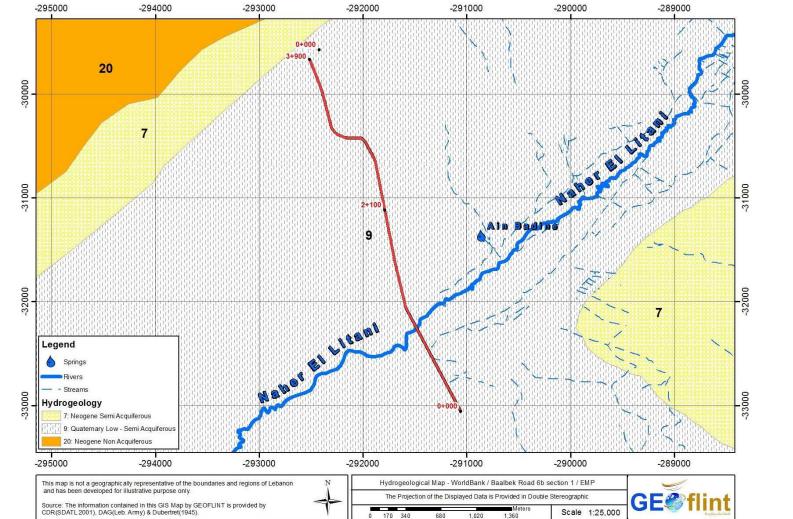


Figure P Hydrogeological map of Baalbek R6b section 1 and its surrounding (map showing water potential of the subsurface). Refer to Table 0-3 for description of hydrogeology classes. Work stations are shown along the road alignment.

Source: CDR, DAG, & Dubertret; processed by Geoflint

Republic of Lebanon - Council for Development and Reconstruction Team International- Engineering & Management Consultants

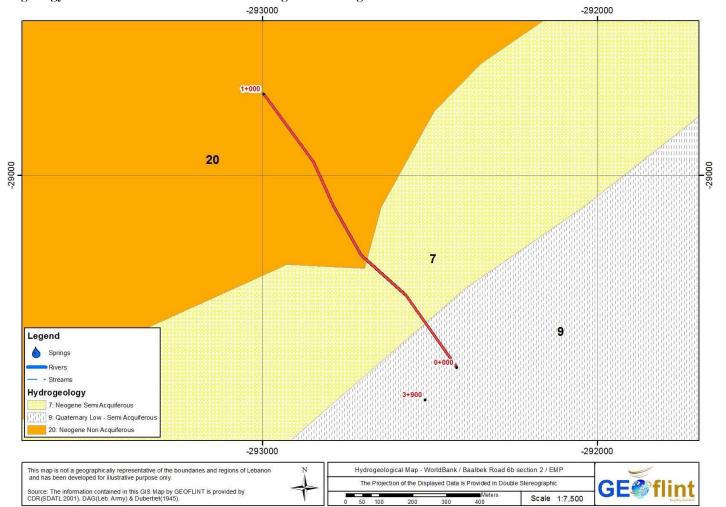
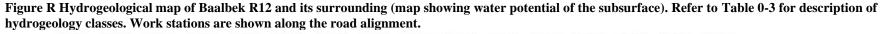
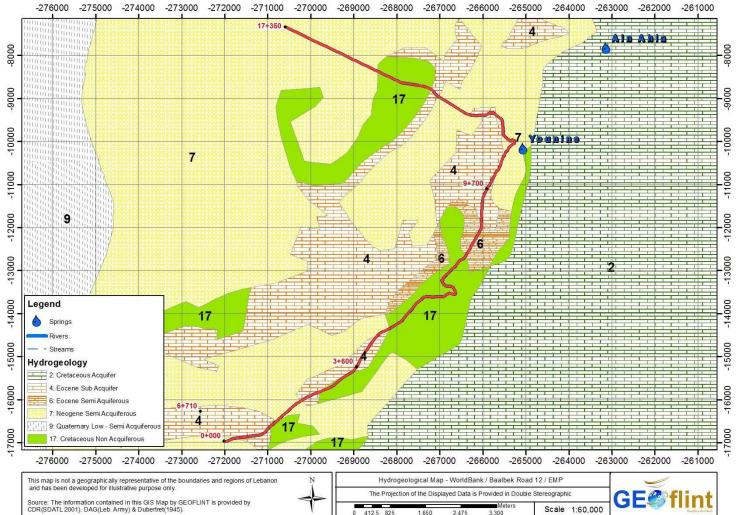


Figure Q Hydrogeological map of Baalbek R6b section 2 and its surrounding (map showing water potential of the subsurface). Refer to Table 0-3 for description of hydrogeology classes. Work stations are shown along the road alignment.

Source: CDR, DAG, & Dubertret; processed by Geoflint

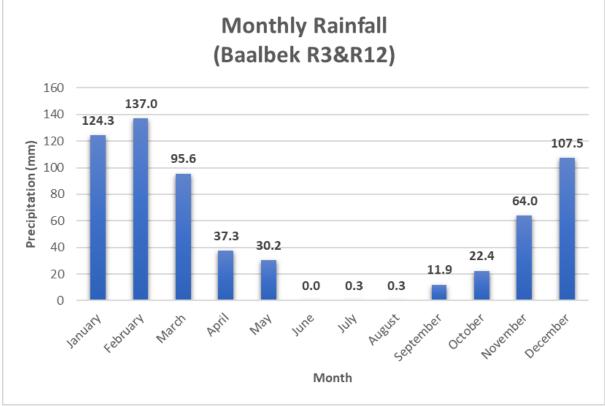
ESMP Report Baalbek Caza





Source: CDR, DAG, & Dubertret; processed by Geoflint





Source: CHIRPS satellite

Road and Employment Project (REP) Republic of Lebanon - Council for Development and Reconstruction Team International- Engineering & Management Consultants

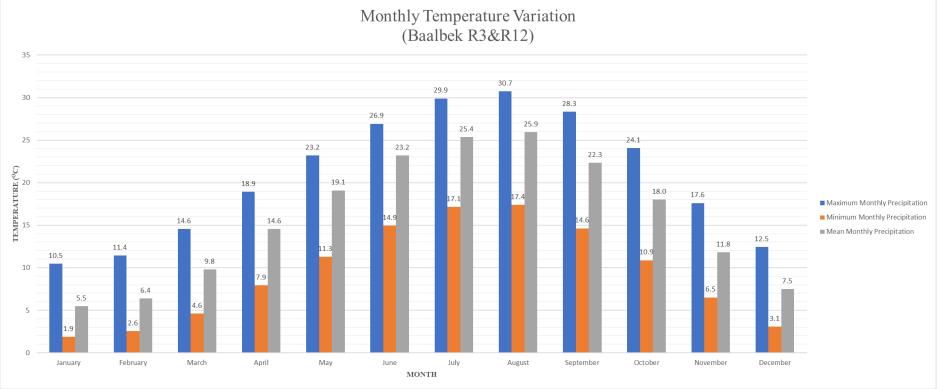


Figure T Land surface temperature variation for Baalbek R3 & R12 alignments (period extending between 2000-2018) MODIS satellite 1km spatial resolution

Source: MODIS satellite

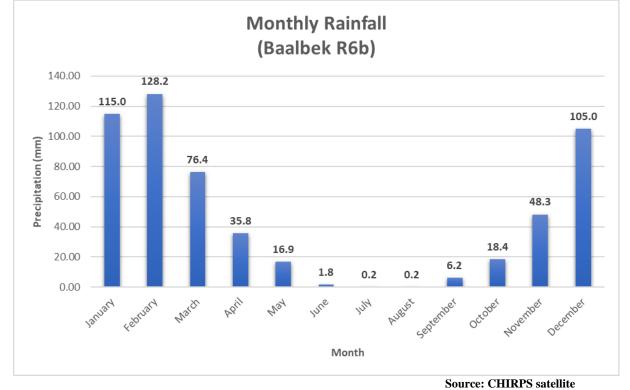


Figure U Precipitations values for Baalbek R6b (1996-2018) CHIRPS satellite 4.5km spatial resolution

Geoflint s.a.r.l, Lebanon

Road and Employment Project (REP) Republic of Lebanon - Council for Development and Reconstruction Team International- Engineering & Management Consultants

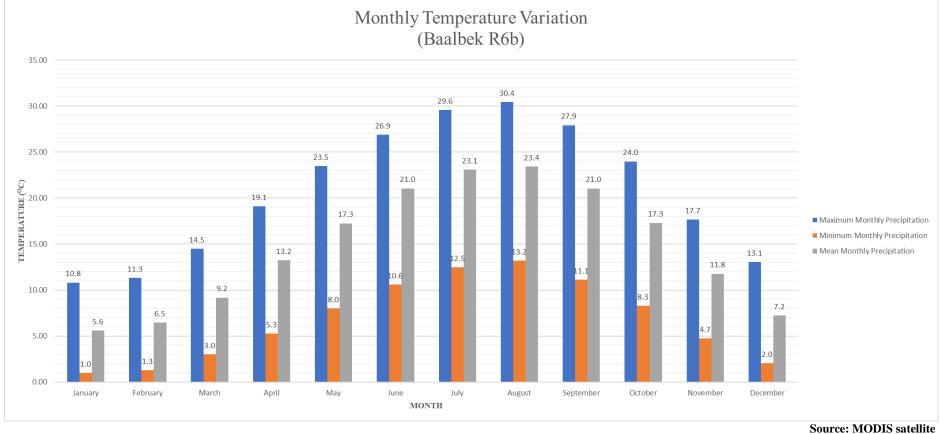



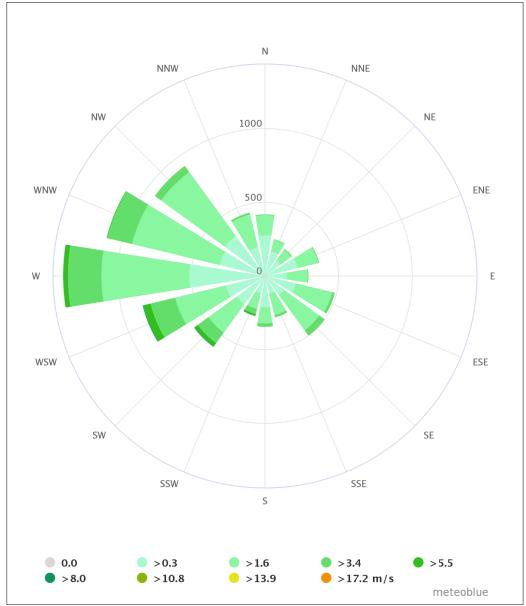
Figure V Temperature variation for Baalbek R6b (period extending between 2000-2018) MODIS satellite 1km spatial resolution

Geoflint s.a.r.l, Lebanon

Republic of Lebanon - Council for Development and Reconstruction Team International- Engineering & Management Consultants

Figure W Windrose diagram Baalbek area





Source: Meteoblue prognostic model

Time	Road		Min	Leq (avg)	Max	Allowable
	Section	Station	(dB)	(dB)	(dB)	Noise Level
11:04		0+000	48.2	67.7	87.2	
11:12		0+400	35.9	59.6	83.3	
11:18	C 1	1+300	35.6	51.2	66.8	
11:24	S1	2+200	52.8	72.4	91.9	
11:30		6+400	36.7	52.1	67.4	
11:35		7+540	44.5	61.9	79.2	
11:42		0+000	55.6	68.1	80.5	
11:48	S2	0+600	54.8	64.8	74.7	
11:53		2+200	50.4	65.0	79.6	
12:00		0+000	41.5	59.2	76.8	Refer to Table
12:06		1+920	37.2	53.4	69.6	0-0
12:12		2+620	43.1	62.4	81.7	
12:18		4+220	33.9	52.9	71.8	
12:24	52	4+620	46.8	64.0	81.2	
12:34	— S3	4+720	57.5	68.8	80.1	
12:36		5+020	41.8	56.1	70.3	
12:42		6+710	36.1	52.4	68.7	
12:43		8+010	35.9	57.7	79.5	
12:54		10+530	46.5	61.2	75.8	

Table A Baalbek R3 existing	g acoustic conditions	(location of stations	shown in Figure 0-2)
	5	(

Source: TEAM INTERNATIONAL acoustic survey, 2020

Table B Baalbek R6b existing acoustic conditions (location of stations shown in Figure 0-3)

Time	Road Section	Station	Min	Leq (avg)	Max	Allowable
			(dB)	(dB)	(dB)	Noise Level
9:32	S1	0+000	50.3	67.4	84.4	
9:38		2+100	52.8	67.1	81.3	
9:43		3+900	50.4	60.3	70.2	Refer to Table 0-6
9:50	S2	0+000	51.6	65.1	78.5	
9:54		1+000	45.4	63.1	80.8	

Source: TEAM INTERNATIONAL t acoustic survey, 2020

Table C Baalbek R12 existing acoustic conditions (location of stations shown in Figure 0-4)

	ime Road Section		Min	Leq (avg)	Max	Allowable
Time		Station	(dB)	(dB)	(dB)	Noise Level
10:22	Baalbek R12	0+000	34.9	51.8	68.7	
10:29		3+600	43.9	56.9	69.8	Refer to Table
10:34		9+700	40.7	51.2	61.6	0-6
10:49		17+350	38.2	49.7	61.1	

Source: TEAM INTERNATIONAL t acoustic survey, 2020

Table D Comparing decibel measurements to an ordinary conversation (Trace R&D Center University of

Republic of Lebanon - Council for Development and Reconstruction Team International- Engineering & Management Consultants

Wisconsin-Madison, 2004)

Sound Environment	Sound Pressure Level (dB)	Approximate loudness with regard to ordinary conversation
Threshold of hearing	0	Don't hear anything
Broadcast studio interior or resulting leaves	10	1/32 nd as loud as conversation
Quiet house interior or rural night-time	20	1/16th as loud
Quiet office interior or watch ticking	30	1/8th as loud
Quiet rural area and small theatre	40	1/4th as loud
Quiet suburban area of dishwasher in next room	50	1⁄2 as loud
Office interior or ordinary conversation	60	Ordinary conversation
Vacuum cleaner at 10 ft	70	Twice as loud
Passing car at 10ft or garbage disposal at 3ft	80	4 times as loud
Passing bus or truck at 10ft or food blender at 3ft	90	8 times as loud
Passing subway train at 10ft	100	16 times as loud
Nigh club with band playing	110	32 times as loud
Threshold of pain	120	64 times as loud as conversation

Source: Trace R&D Center University of Wisconsin-Madison, 2004

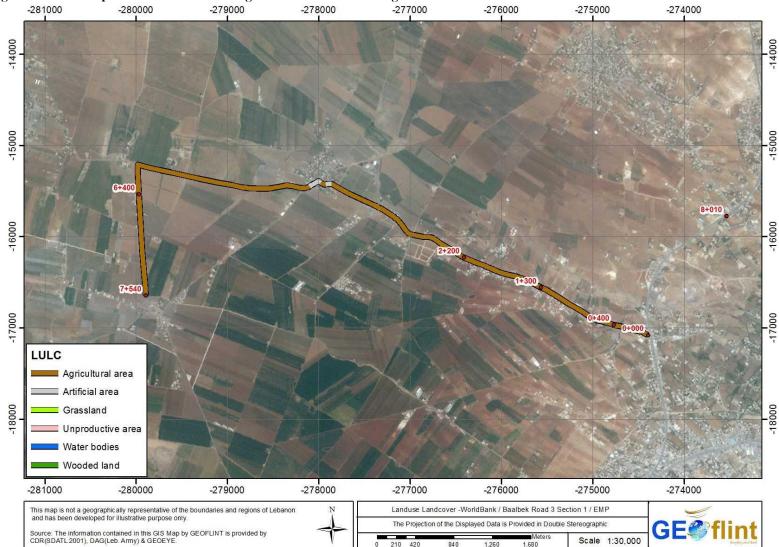


Figure X LULC map with work stations along Baalbek R3 section 1 alignment

Figure Y LULC map with work stations along Baalbek R3 section 2 alignment

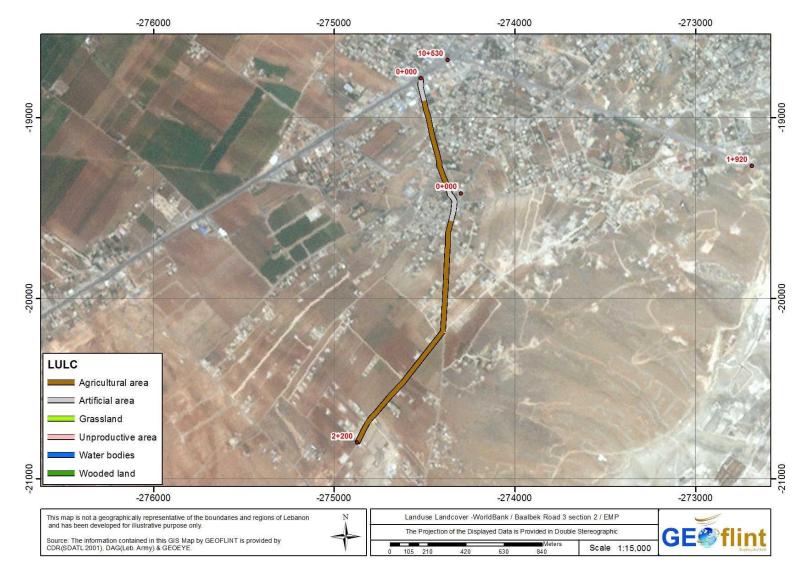


Figure Z LULC map with work stations along Baalbek R3 section 3 alignment

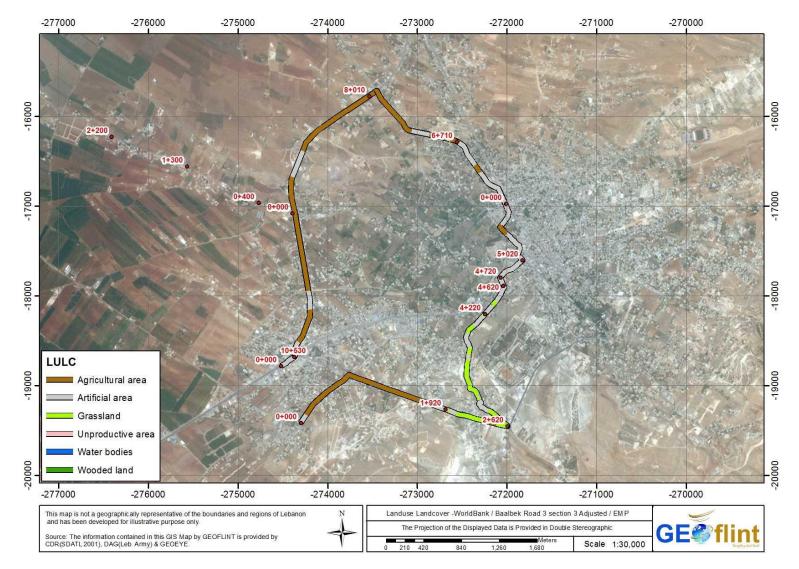


Figure AA LULC map with work stations along Baalbek R6b section 1 alignment

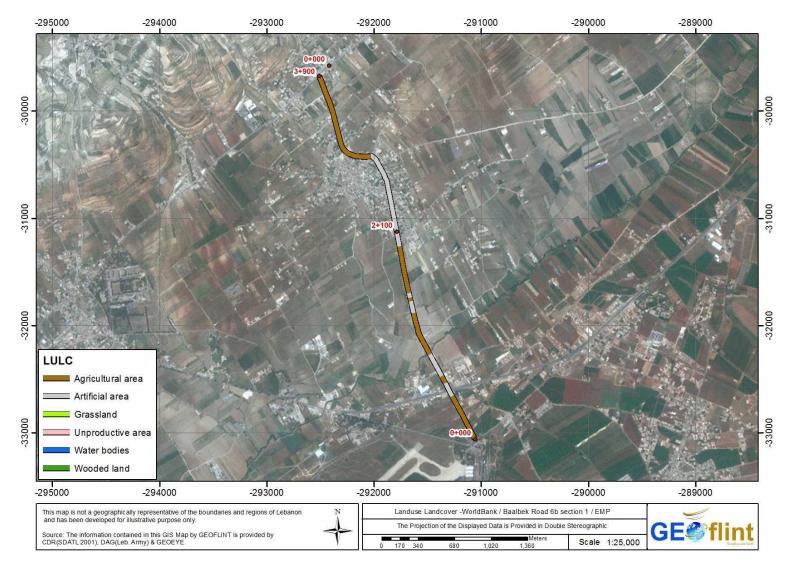
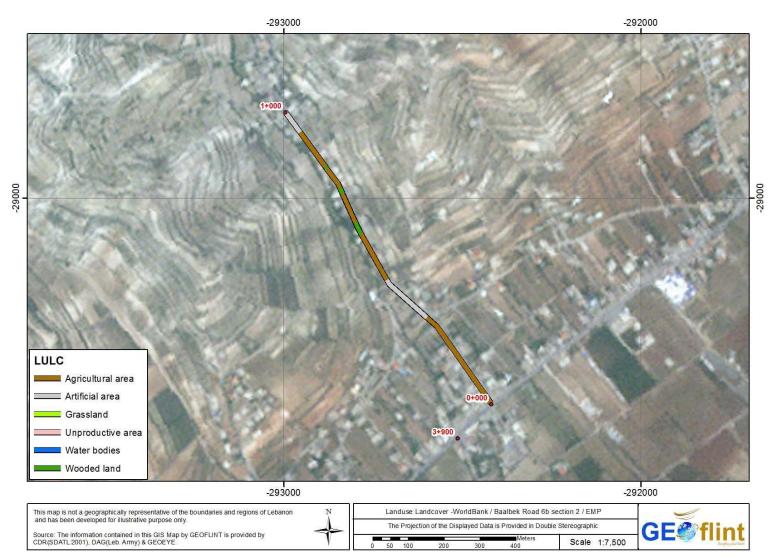


Figure BB LULC map with work stations along Baalbek R6b section 2 alignment



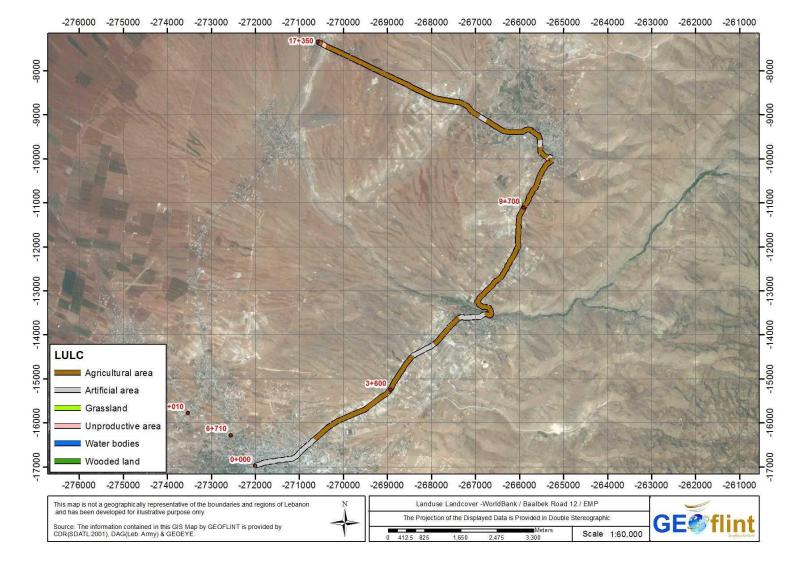


Table E Relevant sensitive receptors encountered	along and near Baalbek R3
Tuble E Relevant Sensitive receptors encountered	along and near Dualsen ne

Names	Distance (m)			
Baalbek R3 section 1 (Baalbek – Haouch Tall Safiye – Haouch Barada)				
مقام السيدة صفية	175			
Baalbek R3 section 2 (Douris)				
St. Elie Church	100			
El Khodor - Mosque	165			
لجامعة اللبنانية - كلية العلوم - الفرع الرابع Lebanese University – Science department	180			
Baalbek R3 section 3 (Douris – Ain Bourday – Baalbek)				
Islamic University of Baalbek الجامعة الاسلامية بعلبك	10			
Al Waleed Amawi Mosque	10			
Lebanese Red Cross	10			
Green school	15			
Tatari Hospital	18			
St. George Church	35			
Temple of Venus	45			
Archeveche catholique Melkite	65			
Baalbek Thermal Power Station	70			
Al-Bashaer School	138			
Bukhari Mosque Baalbek	150			
Temple of Jupiter	250			
Temple of Bacchus	290			

Source: Geoflint s.a.r.l. survey results, 2019

Table F Relevant sensitive receptors encountered along and near Baalbek R6b section 1

Name	Distance (m)
Baalbek R6b section 1 (Tamnine Al-Tahta – Tam	nnine Al-Faouqa)
Tamnine General Hospital	6
Tamnin Public School ثانوية تمنين التحتا الرسمية	8
Tamnin Public School متوسطة تمنين التحتا الرسمية	24

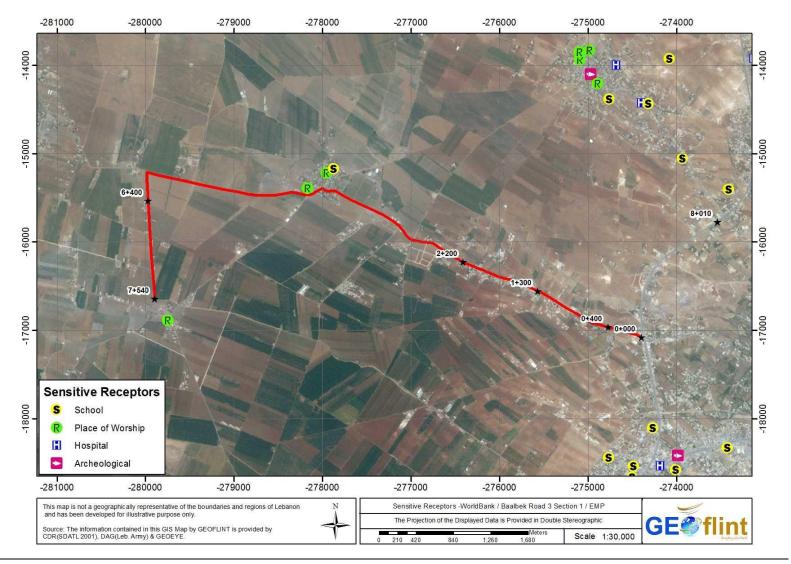
Source: Geoflint s.a.r.l. survey results, 2019

Table G Relevant sensitive receptors encountered along and near Baalbek R12

Name		Distance	
Baalbek R12 (Baalbek – Nahle – Younine)			
Younine National school		10	
Younine cemetery		15	
Albasel school		40	

Source: Geoflint s.a.r.l. survey results, 2019

Figure DD Closest sensitive receptors along Baalbek R3 section 1

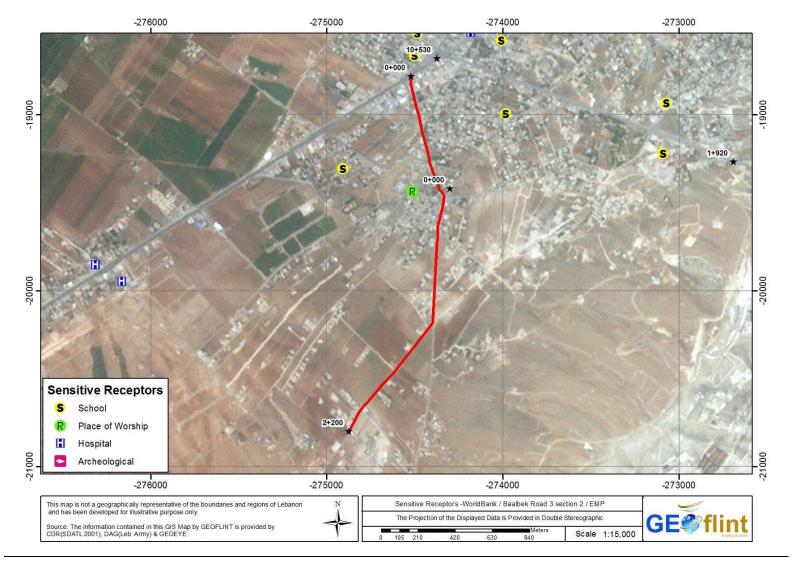


Republic of Lebanon - Council for Development and Reconstruction Team International- Engineering & Management Consultants ESMP Report Baalbek Caza

Source: Geoflint s.a.r.l. & TEAM INTERNATIONAL, 2020

Republic of Lebanon - Council for Development and Reconstruction Team International- Engineering & Management Consultants

Figure EE Closest sensitive receptors along Baalbek R3 section 2

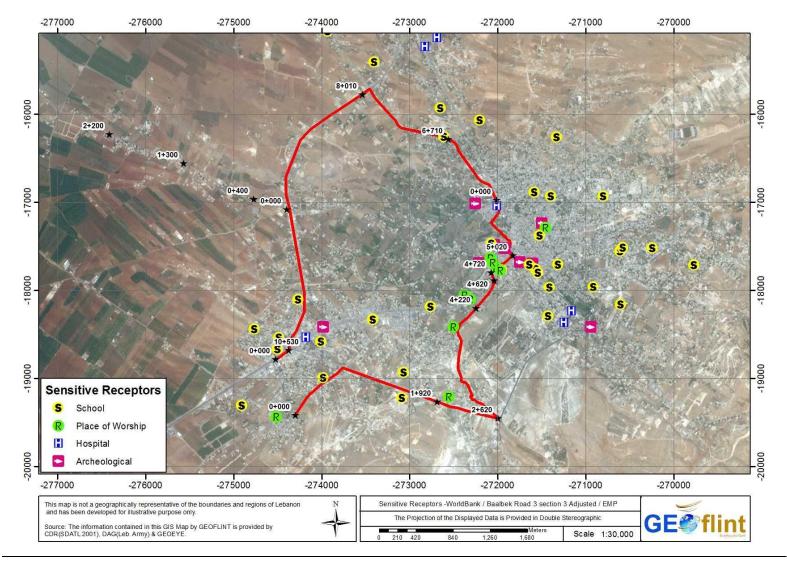


Republic of Lebanon - Council for Development and Reconstruction Team International- Engineering & Management Consultants ESMP Report Baalbek Caza

Source: Geoflint s.a.r.l. & TEAM INTERNATIONAL, 2020

Republic of Lebanon - Council for Development and Reconstruction Team International- Engineering & Management Consultants

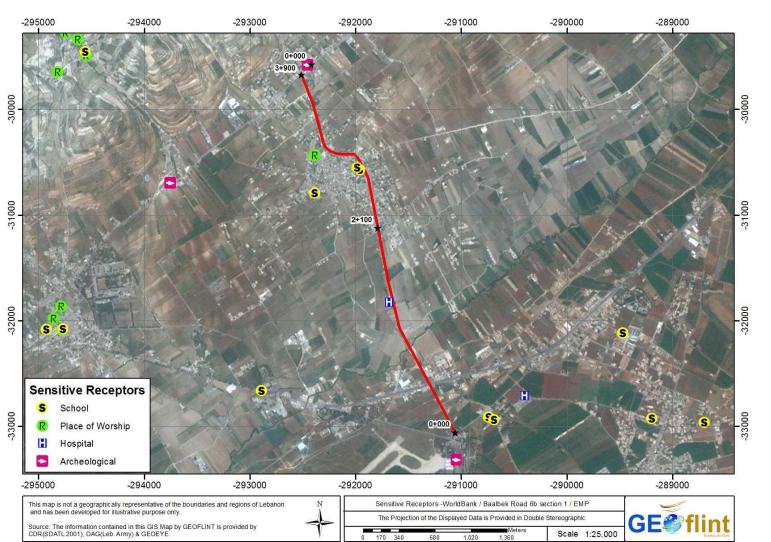
Figure FF Closest sensitive receptors along Baalbek R3 section 3



Republic of Lebanon - Council for Development and Reconstruction Team International- Engineering & Management Consultants ESMP Report Baalbek Caza

Source: Geoflint s.a.r.l. & TEAM INTERNATIONAL, 2020

Republic of Lebanon - Council for Development and Reconstruction Team International- Engineering & Management Consultants



Republic of Lebanon - Council for Development and Reconstruction Team International- Engineering & Management Consultants ESMP Report Baalbek Caza

Source: Geoflint s.a.r.l. & TEAM INTERNATIONAL, 2020

Republic of Lebanon - Council for Development and Reconstruction Team International- Engineering & Management Consultants

Figure HH Closest sensitive receptors along Baalbek R6b section 2

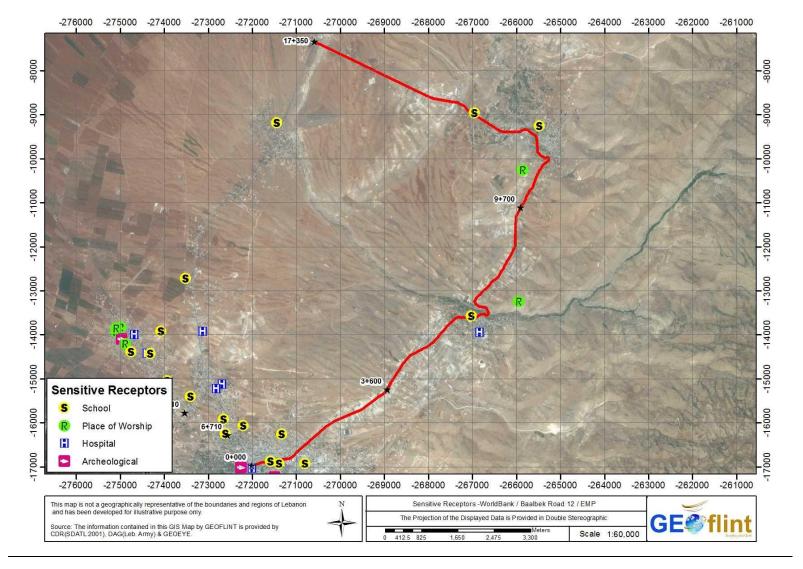


Republic of Lebanon - Council for Development and Reconstruction Team International- Engineering & Management Consultants ESMP Report Baalbek Caza

Source: Geoflint s.a.r.l. & TEAM INTERNATIONAL, 2020

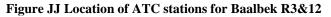
Republic of Lebanon - Council for Development and Reconstruction Team International- Engineering & Management Consultants

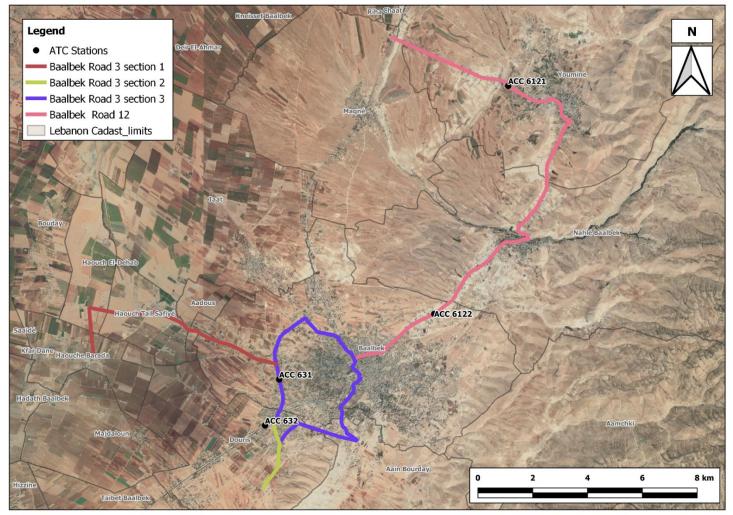
Figure II Closest sensitive receptors along Baalbek R12



Republic of Lebanon - Council for Development and Reconstruction Team International- Engineering & Management Consultants ESMP Report Baalbek Caza

Source: Geoflint s.a.r.l. & TEAM INTERNATIONAL, 2020

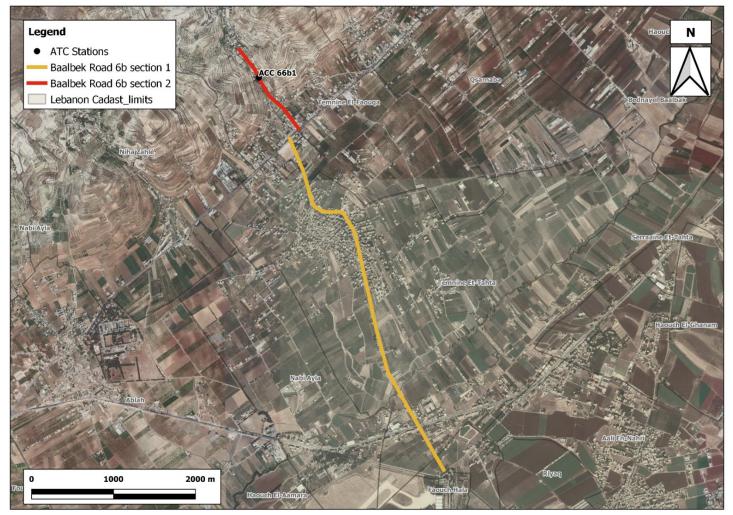




Source: Geoflint s.a.r.l. & TEAM INTERNATIONAL, 2020

Republic of Lebanon - Council for Development and Reconstruction Team International- Engineering & Management Consultants ESMP Report Baalbek Caza

Figure KK Location of ATC stations for Baalbek R6b



Source: Geoflint s.a.r.l. & TEAM INTERNATIONAL, 2020

Republic of Lebanon - Council for Development and Reconstruction Team International- Engineering & Management Consultants

Table H ADT values for all Baalbek Roads

Caza	Road	Station	ADT
Caza		Station	(veh/day)
Baalbek	R3	ACC 631	24,283
		ACC 632	2,699
	R6b	ACC 66b1	3,311
	R12	ACC 6121	8,471
		ACC 6122	4,993

Source: TEAM INTERNATIONAL, 2020

Annex 2: Assessment Methodology

The assessment followed the Lebanese MoE grading methodology stated in Decree 260/1, dated 2015. The impact grading methodology is explained in this section.

This approach was adopted in order to address the several sources of impacts from the project's rehabilitation and operational phases. The stages of the evaluation process are the following:

- 1. Identification of project-related activities (sources) and environmental aspects.
- 2. Identification of potential impacts to the environment (physical, biological, human, cultural).
- 3. Evaluation and assessment of the related unmitigated impact significance.

Impacts are first classified as shown the table below:

Matrix	Classification	Criteria
	P (Positive)	• The proposed activity offers benefits for the overall project
N	N (Negative)	• Impacts having minimal to major negative influence
(Nature)	D (Direct)	• Impact arising directly from the project activities
	I (Indirect)	• Impacts arising from activities not directly related to the project development
Μ	L (Low)	 High potential to mitigate negative impacts on the physical, biological or human environment to the level of insignificant effects. Disturbance of degraded areas with little conservation value. Minor changes in species occurrence or variety. Simple mitigation measures may be needed to minimize impacts
M (Magnitude)	M (Moderate)	 Medium range (beyond site boundary but restricted to local area). Medium-term (reversible over time, duration of operational phase). Potential to mitigate negative impacts on physical, biological or human environment. However, the implementation of mitigation measures may still not prevent some negative effects. Destruction/Disturbance of areas with

Table I Classification of impacts

Republic of Lebanon - Council for Development and Reconstruction Team International- Engineering & Management Consultants

Matrix	Classification	Criteria			
	H (High)	 potential conservation value. Complete changes in species occurrence or variety. Mitigation measures will help minimize impacts Disturbance to areas of high conservation value. Destruction of rare or endangered species. Mitigation is required. Largely irreversible impacts on the physical, biological or human environment. 			
		 Has a massive impact on the surrounding livelihood. Potentially irreparable damage to a site of social and/or cultural importance 			
E	L (Local)	 Limited to the project area Locally occurring impact within the locality of the proposed project 			
(Extent)	G (Global)	 Extend beyond the local area National impact affecting resources on a national scale 			
	S (Short-term)	• Activities and their related impacts are characterized by a short duration of effect			
T (Timing)	M (Medium- term)	• Activities and their related impacts are characterized by a medium duration of effect			
	L (Long-term)	• Activities and their related impacts are characterized by a long duration of effect			
D	C (Construction)	• Impacts arise during the construction phase of the proposed project			
(Duration)	O (Operation)	• Impacts arise during the operational phase of the project			
R (Deversibility)	R (Reversible)	• Impacts may be reversible, or able to be rehabilitated upon the decommissioning of the proposed project			
(Reversibility)	I (Irreversible)	• Impacts may not be reversible, or able to be rehabilitated upon the decommissioning of the proposed			

Republic of Lebanon - Council for Development and Reconstruction Team International- Engineering & Management Consultants

Matrix	Classification	Criteria
		project
L	L (Low)	• The classified impact is unlikely to occur under normal operating conditions
L (Likelihood of occurrence)	M (Medium)	• The classified impact may possibly occur
occurrence)	H (High)	• The classified impact is unlikely to occur under normal operating conditions
	L (Low)	• Results in no substantial adverse change to existing environmental conditions
S (Significance)	M (Medium)	 Substantial adverse change to existing environmental conditions Can be mitigated to less-than- significant levels by implementation of proposed potentially feasible mitigation measures or by the selection of an environmentally superior project alternative
	H (High)	 Substantial adverse change to existing environmental conditions Cannot be fully mitigated by implementation of all feasible mitigation measures

The environmental significance matrix adopted is based on the well-known "weighted scoring" or "weighing and scoring" method used as a tool in various decision analysis applications. In this method, the following steps takes place:

- 1. Attributes relevant to the project are chosen
- 2. Weights or numerical values are assigned to each attribute depending on its importance (values should be based on objective data or expert opinion to exclude subjectivity during the process).
- 3. Scores are allocated to each option to reflect its status with respect to each attribute

The final result is a single weighted score for each option, which is used to quantify its overall performance/significance. As such, the adopted matrix is designed to allow subjective conclusions to be numerically recorded or quantified, therefore providing at the same time an impact evaluation and quantitative record to revert to in the future:

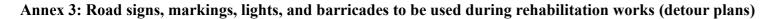
	Magni	tude x Exte	ent x Durat	tion					
eli od	1	2	3	4	5	6	7	8	9
Likhoc	2	4	6	8	10	12	14	16	18

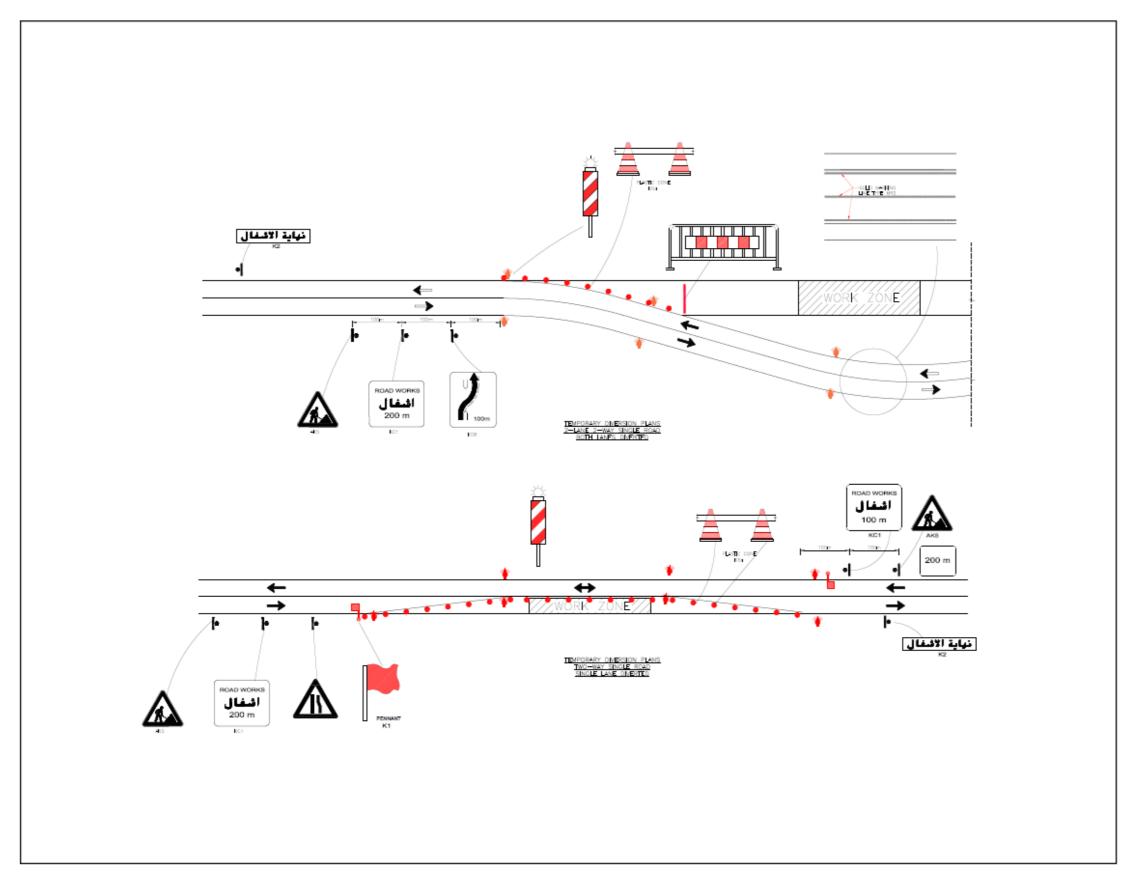
ESMP Report Baalbek Caza

Republic of Lebanon - Council for Development and Reconstruction Team International- Engineering & Management Consultants

3	6	9	12	15	18	21	24	27
4	8	12	16	20	24	28	32	36
5	10	15	20	25	30	35	40	45
6	12	18	24	30	36	42	48	54

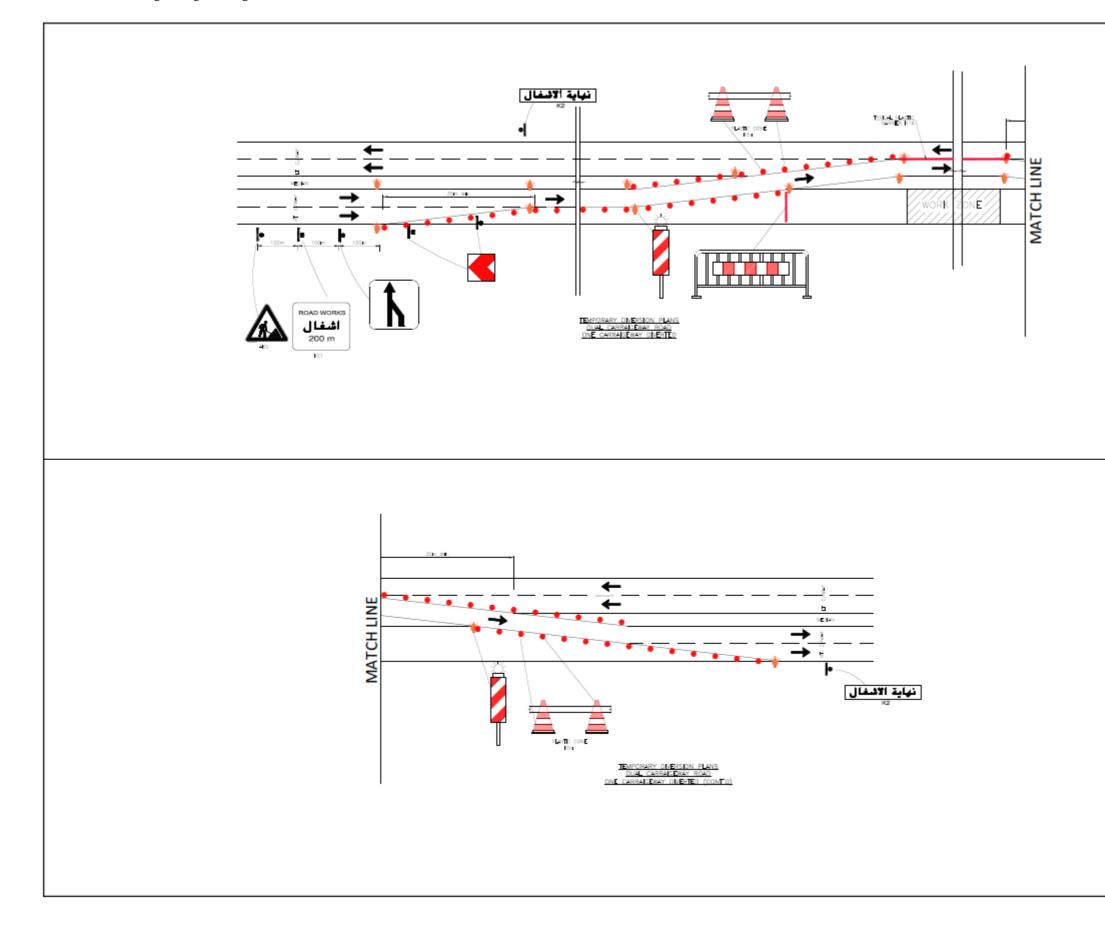
Yellow: Negligible / Green: Low significance / Blue: Medium significance / Red: High significance



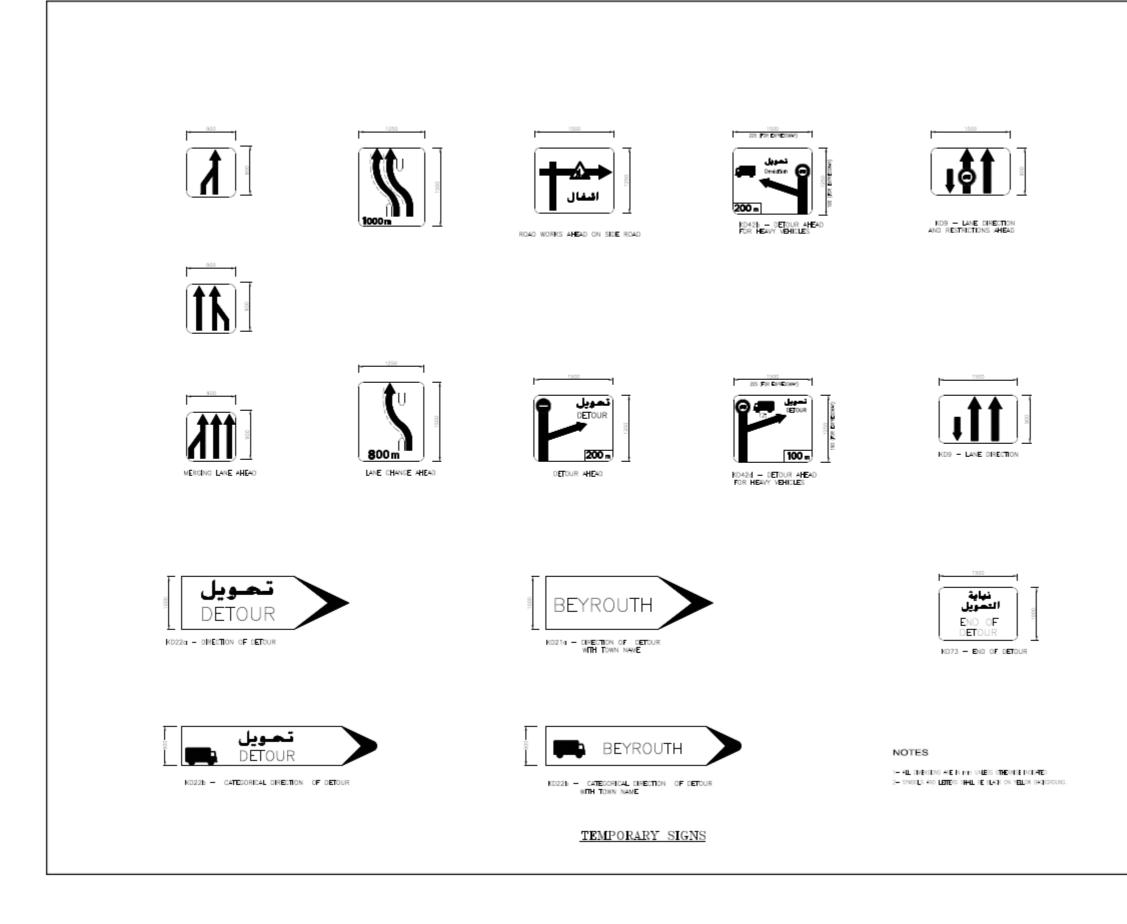




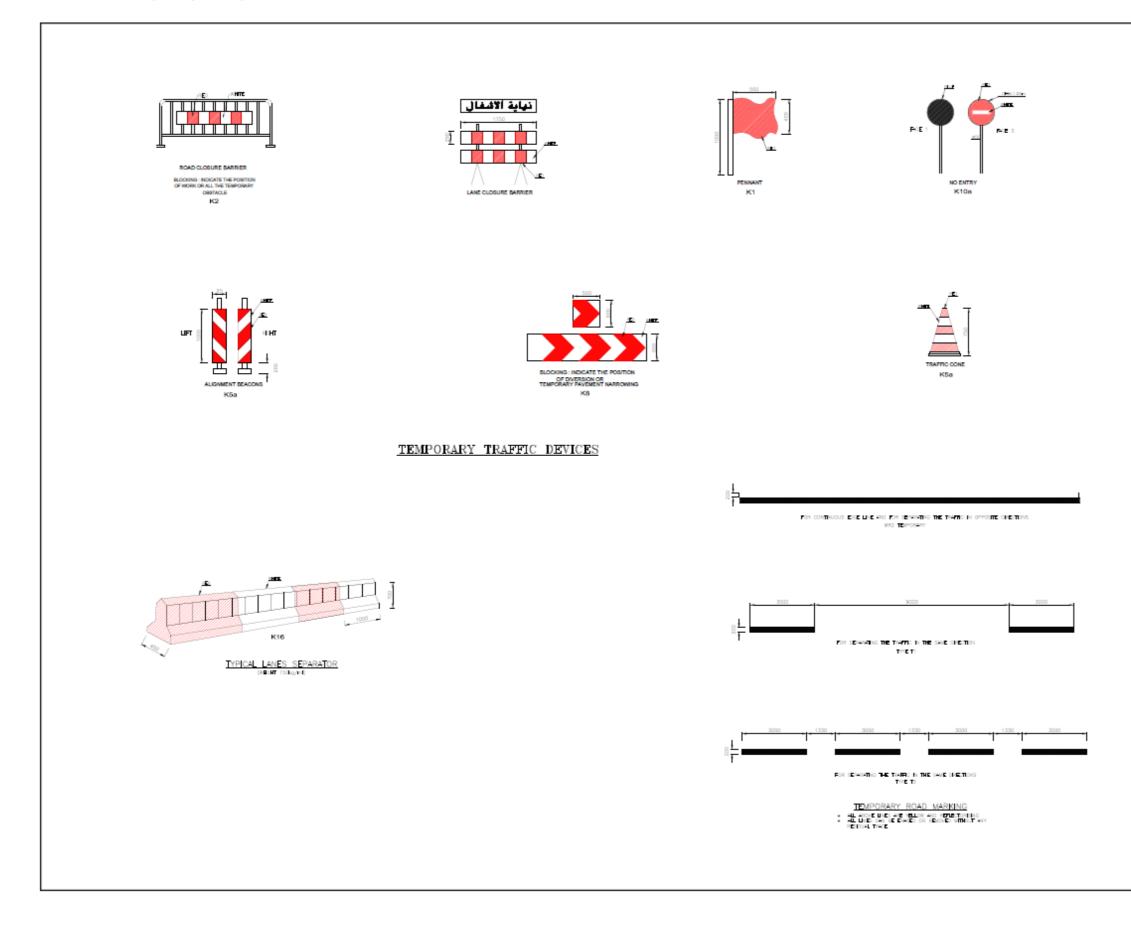
Road and Employment Project (REP) Republic of Lebanon - Council for Development and Reconstruction Team International- Engineering & Management Consultants













Annex 4: Code of Conduct

Table K Contractor Code of Conduct Form

Contractor Code of Conduct:

- 1. All employees, associates, and representatives commit to treating women, children (under the age of 18), and men with respect, regardless of race; color; language; religion; political or other opinion; national, ethnic or social origin; sexual orientation or gender identity; disability; birth or other status.
- 2. GBV constitutes acts of gross misconduct and is therefore grounds for sanction, which may include penalties and/or termination of employment. All forms of GBV are unacceptable, regardless of whether they take place on the worksite, the worksite surroundings, or off-site. In addition to the potential sanctions listed above, legal prosecution will be pursued, if appropriate, for any employees, associates, and representatives alleged to have committed GBV.
- 3. Demeaning, threatening, harassing, abusive, or sexually provocative language and behavior are prohibited among all company employees, associates, and representatives.
- 4. Sexual favors, making promises or favorable treatment dependent on sexual acts are prohibited.
- 5. Unless there is the full consent by all parties involved, sexual interactions between the company's employees (at any level) and members of the surrounding communities are prohibited. This includes relationships involving the withholding or promise of any kind of reward.
- 6. All employees, including volunteers and sub-Contractor s are expected to report suspected or actual GBV by a fellow worker, whether in the same company or not. Reports must be made in accordance with GBV allegation procedures.
- 7. All employees are required to attend an induction training course prior to commencing work on site to ensure they are familiar with the GBV Code of Conduct.
- 8. All employees must attend a mandatory training course once a month for the duration of the contract starting from the first induction training prior to commencement of work to reinforce the understanding of the institutional GBV Code of Conduct.
- 9. All employees will be required to sign an individual code of conduct confirming their agreement to support GBV activities.

I do hereby acknowledge that I have read the foregoing GBV Code of Conduct, and on behalf of the company agree to comply with the standards contained therein. I understand my role and responsibilities to prevent and respond to GBV. I understand that any action inconsistent with this Code of Conduct or failure to act mandated by this Code of Conduct may result in disciplinary action.

Company Name:

Signed by:

Title:

Date:

Table L Individual Code of Conduct Form

Individual Code of Conduct

- This individual Code of Conduct should be signed by all employees, from senior managers through the operational staff, and should also be required from any Contractors working with the company.
- I, acknowledge that preventing gender-based violence (GBV) is important, and that preventing it is my responsibility. At [Company], GBV activities constitute acts of gross misconduct and are therefore grounds for sanctions, penalties or potential termination of employment. All forms of GBV are unacceptable, be it on the worksite, the worksite surroundings, or in the community. Prosecution of those who commit GBV may be pursued if appropriate.
- I agree that while working on the [Project], I will:
- Consent to a police background check.
- Treat women, children (persons under the age of 18), and men with respect regardless of race; color; language; religion; political or other opinion; national, ethnic or social origin; sexual orientation or gender identity; disability; birth or other status.
- Not use language or behavior towards women, children or men that is inappropriate, harassing, abusive, sexually provocative, demeaning or culturally inappropriate.
- Not request or engage in sexual favors—for instance, making promises or favorable treatment dependent on sexual acts.
- Understand that unless there is the full consent by all parties involved, sexual interactions between the company's employees (at any level) and members of the surrounding communities are prohibited. This includes relationships involving the withholding or promise of monetary or non-monetary reward.
- Attend and actively partake in training courses related to HIV/AIDS and GBV as requested by my employer.
- Report through the GRM or to my manager any suspected or actual GBV by a fellow worker, whether in my company or not, or any breaches of this Code of Conduct.

Sanctions

[Company] has established a GRM for receiving, reviewing, and addressing allegations of GBV. If an employee has breached the Code of Conduct, the employer will take disciplinary action which could include:

- Informal warning
- Formal warning
- Additional training
- Loss of up to one week's salary
- Suspension of employment (without payment of salary), for a minimum period of one month up to a maximum of six months
- Termination of employment

In addition to the above, if warranted, [Company] will report the employee to the police as per local legal regulations.

I understand that it is my responsibility to use common sense and avoid actions or behaviors that could be construed as GBV or breach this Code of Conduct. I do hereby acknowledge that I have read the foregoing Code of Conduct, do agree to comply with the standards contained therein and understand my roles and responsibilities to prevent and respond to GBV. I understand that any action inconsistent with this Code of Conduct or failure to act mandated by this Code of Conduct may result in disciplinary action and may affect my ongoing employment.

Individual Name: Signed by: Title: Date:

Annex 5: Public Consultation Notes, Presentation, Invitation Letters, and Attendance Sheets

Notes:

The concerned municipalities were firstly concerned about the employment issue. According to them, this project must prioritize Lebanese workers. More specifically, they warned the Consultant about the Syrian-Lebanese conflicts on job opportunities in the area. In this context, the Consultant explained that this ESMP will recommend the Contractor to hire local people and ensure a fair distribution between Lebanese and Syrians.

Further, local authorities were not satisfied about the selection of roads within the scope of REP. According to them, there are roads that are in greater need for rehabilitation. They asked about the selection process as they were not consulted at the beginning of the project. Further, they requested as well the details alignment maps from the Consultant Engineer. In this context, the consultant explained that the Government prioritized roads in Baalbek Caza based on municipalities' official requests beside several technical criteria. The Consultant Engineer promised to visit them along with the detailed project maps.

Finally, women were concerned regarding their main role in this project and in monitoring any potential law violations by the Contractor during the rehabilitation phase. In particular, they asked about the procedure of sending their complaints in case the Contractor did not abide by the ESMP guidelines. In this context, the consultant and the representative of CDR explained that the head of municipalities have a main role that is to inform people about the project and at a later stage. Moreover, they have a major role in assisting CDR in monitoring the Contractor during project implementation. Any violation observed must be reported to CDR. Moreover, the representative of CDR explained to the concerned parties that:

- The project will include a GRM that will register and address grievances and complaints from individuals and households who are affected by the project. Any complaints must be reported to CDR.
- Project monitoring and verification will be undertaken by CDR, the implementing agency, to ensure the project is being implemented in line with the proposed objectives (a supervisory consultant will be monitoring the Contractor during the rehabilitation phase ensuring he is abiding by the ESMP). Moreover, it was explained that if the Contractor did not comply with the set social and environmental guidelines, they will face penalties.
- Progress reports will be prepared by CDR to the Bank for review. Moreover, the World Bank will ensure continuous implementation support.
- World Bank specialists who are based in Beirut will have regular interaction with CDR. This will allow the Bank to perform continuous monitoring of works.

Finally, the NGOs that were present in the meeting express their wish to cooperate on this project. DRC suggested to provide guidance in relation to job employment, whereas, Lost (a local NGO), notified that the Contractor must coordinate with them once the project started as they are working on rehabilitating certain roads in the area that according to them overlap with REP roads.

Photos:

Public Participation meeting for Baalbek roads



Public Participation meeting for Baalbek roads- Side meeting with women



Republic of Lebanon - Council for Development and Reconstruction Team International- Engineering & Management Consultants

Slides:



تحل للسبة كبيرة من لك الطرق في كانة سينة وهو الأمر الذي يودي إلى إعاقة التنمية المحلية والاقتصادية، خاصة في المناطق الريفية التي تعتبر فيها حالة شبكة الطرق أدنى مستوىً من حالة الطرقات على المستوى الوطني ككل

• يشمل المشروع أعمال تأهيل عدة طرق في بلدات من كافة الأقضية اللبنانية

• يهدف هذا المشروع إلى تحسين كفاءة قطاع الطرق من خلال تحديد أولويات أعمال الطرق وتحسين تقنيات إدارة شبكة الطرق والسلامة العامة

Republic of Lebanon - Council for Development and Reconstruction Team International- Engineering & Management Consultants

1. أهداف اللقاع

- تحقيق الشفافية عبر إعلام الرأي العام بالمشروع لإبداء ملاحظاتهم
 وذلك وفقاً لسياسة ضمانات البنك الدولي (سياسة تشغيلية رقم 4.01)
 - عرض لأهم الاثار البيئية والاجتماعية والتدابير التخفيفية المرتبطة بتنفيذ المشروع
- مناقشة خطة الإدارة البيئية والإجتماعية للمشروع التي تهدف لحماية الصحة البشرية، السلامة العامة والموارد البيئية

2. الجهات المعنية بالمشروع

الجهة	الصفة
البنك الدولي	مموّل المشروع
مجلس الانماء والاعمار	إدارة وتنفيذ
Team international للاستشارات الهندسية والإدارية	استشاري هندسي
جيوفلنت ش.م.م.	استشاري بيئي

3. وصف المشروع

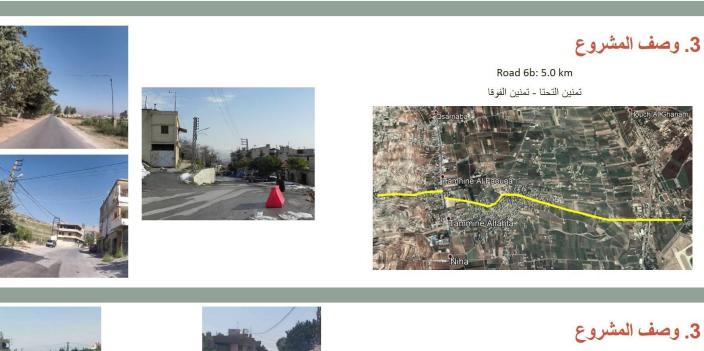
Road 3: 24.0 km دورس - عين بورداي - بعلبك - حوش تل صفية - حوش بردي







Republic of Lebanon - Council for Development and Reconstruction Team International- Engineering & Management Consultants ESMP Report Baalbek Caza



Road 12: 17.0 km

يونين - نحله - بعلبك



Republic of Lebanon - Council for Development and Reconstruction Team International- Engineering & Management Consultants

ماذا يتضمن المشروع خلال مرحلة التنفيذ؟

الأنشطة خلال مرحلة التنفيذ:

- استبدال أو تأهيل طبقات الإسفلت بحسب نتائج اختبار من أجل إعادة تأهيل $\Delta \Delta$
 - إعادة تأهيل شبكة تجميع مياه الأمطار عند الحاجة
 - وضع إشارات السير وتخطيط الطرقات
 - بناء جدر إن دعم وحاجز السلامة عند الحاجة

الآثار البيئية والاجتماعية الإيجابية للمشروع

مشاريع الطرق:

- تقلل أو تمنع الغبار، وتحسن التصريف، وتقلل العقبات المرورية
- تضمن سلامة الطرق و خاصة القريبة على المدارس و المحلات
 - تحد من الحو ادث المر ورية
 - تشجع الناس على الحفاظ على نظافة وأمانة أحيائهم
- ترفع قيمة الأراضى وتزيد الخيارات للأنشطة التجارية على طول الطريق

6. الآثار البيئية والاجتماعية السلبية المحتملة للمشروع خلال مرحلة التنفيذ

الآثار البيئية والاجتماعية السلبية المحتملة. للمشروع خلال مرحلة التنفيذ

التدابير التخفيفية	الآثار المحتملة على المجتمع	التدابير التخفيفية	الآثار المحتملة على البيئة
 التخطيط والتشغيل السليمين للتحويلات المرورية إعادة تأميل الطريق بشكل تدريجي وضع علامات سير وأنظمة إضاءة في الأماكن الحساسة لضمان سلامة النقل 	تغير في حركة السير	 استخدام آلات ذات انبعاثات منخفضة توجيه مصادر الإنبعاثات بعيداً عن المساكن المحيطة رش الطرق بإنتظام بالمياه المكاففة الغبار 	تلوث الهواء
 تطوير خطة للتأكد من إلتزام المقاولين بالمبادئ التوجيهية للصحة والسلامة المهنية 	خطر على الصحة والسلامة	 تغطية مركبات نقل المواد الأولية والمخلفات من وإلى موقع المشروع تحديد سر عة الشاحنات والمركبات 	
 تَوَفَّيْرَ المعدات المناسبة للحماية الشخصية توفير التدريب على الصحة والسلامة المهنية للعمال تتوفير إرشادات السلامة فيما يخص الأضواء والشرائط البرتقالية والبيضاء 	لحضر على الطنعة والشارعة المهنية والعامة (في حال حصول اي حادث)	 استخدام حواجز لمنع وصول الترسبات الرملية الى قنوات المياه تغطية مواد البناء لتجنب غسلها إلى المسطحات المانية تطبيق ممار سات ترشيد المياه من قبل عمّال البناء 	تلوث المياه
 تسريع العمل من خلال الوضع والالتزام بأهداف ومقاييس واضحة لتقييم الأداء ومتابعة سير العمل إعادة تأهيل الطريق بشكل تدريجي 	تأثر الحركة التجارية للمؤسسات والمحال القائمة على جانبي الطريق	 التأكد من صيانة المركبات والمعدات ومن عدم وجود أي تسرب للوقود توفير أطقم في الموقع لمعالجة أي انسكاب عرضي على الفور تعيين مسؤولين عن الممار سات الجيدة في الموقع بما في ذلك العلاج السريع لأي انسكاب عرضي 	تلوث التربة
 حصر الأعمال في ساعة محددة ومصرح عنها سابقاً صيانة دورية للمعدات وتجنب تعطلها الحد من إستخدام الأجهزة والمعدات التي تسبب الضوضاء خصوصاً بالقرب من المنشآت الحساسة (المدارس وأماكن الصلاة) 	الضوضاء	 تدريب الموظفين على إدارة النفايات تدريب الموظفين على إدارة النفايات إز الة المخلفات الصلبة من الموقع خلال 24 ساعة، والتخلص منها في مكبات قانونية محددة. 	إنشاء المخلفات الصلبة

AAA

0 علامات توجيهية

(

1

00

0 علامات المشع ▣ \odot ٨

Republic of Lebanon - Council for Development and Reconstruction Team International- Engineering & Management Consultants

الآثار البيئية والاجتماعية السلبية المحتملة للمشروع خلال مرحلة التشغيل

الأثار المحتملة على البيئة التدابير التخفيفية اضطراب الأنظمة الايكولوجية (زيادة مستويات) • استخدام مصادر الإضاءة الصديفة للطيور بدلاً من الأضواء التلوث الضوفي) • الصناعية للطرق العامة التلوث الضوفي) • الصناعية للطرق العامة (Increased إلى المحتمل المعادن الثقيلة) • إعادة تأهيل شبكة تجميع مياه الأمطار عند الحاجة (Increased يسمين المعادن الثقيلة) • إعادة تأهيل شبكة تجميع مياه الأمطار عند الحاجة (زيادة مستويات) • وضع إشارات المرور و تعيين الحد الاقصى لمر كبات

خطة الإدارة البيئية والإجتماعية

<u>هدف الخطة الادارة البينية</u>: مراقبة المشروع والتأكّد من مطابقته مع جميع المعايير البينية. بعد دراسة الاثار المحتملة للمشروع ،تقوم الدراسة باقتراح اساليب تخفيفية لهذه الاثار وسبل لمراقبتها.

خطة الادارة البيئية تتضمن:

- مراقبة نوعية المياه
- مراقبة نوعية التربة
- مراقبة نوعية الهواء
- مراقبة نوعية التنوع البيولوجي
 مراقبة الصحة والسلامة العامة
- مراقبة الصحة والسلامة العامة
- خطة طوارئ في حال حدوث اي حادث مفاجئ.

أسئلة ومناقشة عامة

يمكنكم إبداء رأيكم

عبر التواصل مع شركة جيوفلنت ش.م.م. هاتف: 3/4/ 662 654 فاكس: 108 652 654 655 059 059 650 بريد الكتروني: m.ballouk@geoflint.com

أو عبر التواصل مع وحدة مشروع الطرق والعمالة في مجلس الانماء والاعمار هاتف: 01 980096 Ext. 317 بريد الكتروني: <u>rstephan@cdr.gov.lb</u>

شكـــراً لحضوركم ومشاركتكم

Public Consultation Invitation Letters:



جيوفلنت ش.م.م. خليري: ١٩، ٢١٩-٥-١٩٦١ هاتف: ٢٢/٣/٤ ع٥٩-٥-١٩٦١ فاكس: مقسم ١٠٠ الطابق الأرضى – ماروكز سنتر - الحازمية صندوق يريد: ٤٥ – ١٦٥ بيروت – لينان شولد تسجيل مثر كة رقم: ٢٣٩٢٢٢٤

Geoflint s.a.r.l. Cell. : 00961-3-219 059 Phone: 00961-5-954 662/3/4 Fax: Ext. 108 GF floor – center Mar Roukoz- Hazmeih P.O.Box: 45 - 165 BEIRUT – LEBANON website: www.geoflint.com

الموضوع: دعوة لحضور إجتماع مشاركة عامة حول مشروع "الطرق والعمالة"

تحية طيبة وبعد،

بما أن مجلس الإنماء والإعمار يقوم بتمويل من البنك الدولي بتنفيذ مشروع "الطرق والعمالة" لتأهيل طرقات في جميع المحافظات اللبنانية، بإستثناء محافظة بيروت؛

ولما كانت تكلفت شركة دار الهندسة نزيه طالب وشركاه من قبل مجلس الإنماء والإعمار للقيام بالدراسات الهندسية والبيئية المتعلقة بالمشروع والتي بدورها كلفت شركة جيوفلنت ش.م.م. للإستشارات البيئية بإعداد خطة ادارة بيئية وإجتماعية للمشروع المذكور؛

وحيث أنه برزت الضرورة لعقد اجتماعات تشاورية مع الجهات المعنية والعامة بشؤون البينة والأمور الإجتماعية ذات الصلة بمشاريع الطرق والإستماع إلى آرائهم المتعلقة بالمشروع؛

وبما أن قضاء بعلبك يتضمن ٣ طرقات من مجموع الطرقات الملحوظة للتأهيل في هذا المشروع ؛

لذلك

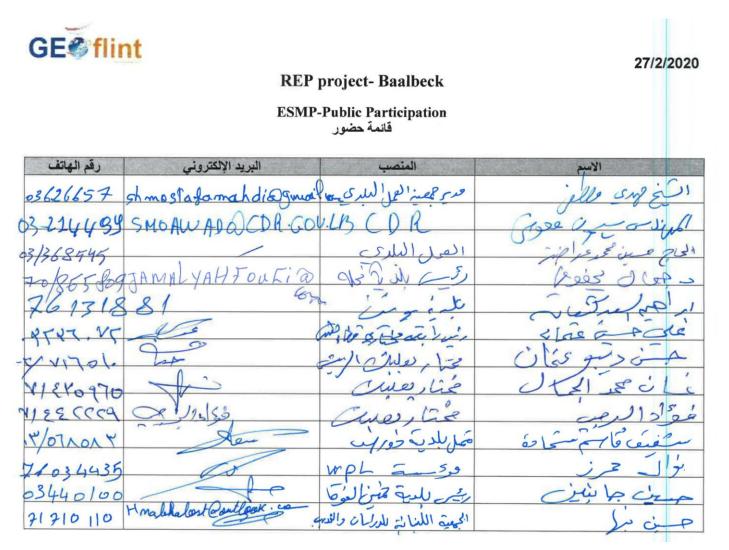
ندعوكم لحضور إجتماع مشاركة للعامة في تمام الساعة الثالثة بعد الظهر من يوم الخميس الواقع في ٢٧ شباط في مبنى بلدية بعلبك ؛ ونتمنى على المواطنين الكرام، إبداء الملاحظات الخطيّة، في حال وجودها، حول المشروع المذكور، وإرسالها إلى شركة جيوفلنت ش.م.م. بواسطة الفاكس على الرقم التالي: ٥/٩٥٤٦٦٢ أو إيداعها في مبنى بلدية بعلبك.

وتفضلوا بقبول فائق الاحترام

مدير شركة حيو فلنت ش م م خليل زين

Road and Employment Project (REP) Republic of Lebanon - Council for Development and Reconstruction Team International- Engineering & Management Consultants

Attendance Sheets:



Republic of Lebanon - Council for Development and Reconstruction Team International- Engineering & Management Consultants

GE flint 27/2/2020 501608 ibrahim 70 iam: 6d F. il Indall 71497798 man. Khalil@drr DR ila .ngo 1990 Rouanda Rouge 030 nda Abbosmoowicas Hotora 03-443218 71714925 via モノ 03340368 2 **GE** flint 27/2/2020 01-318911 Kayy alis acl @ gmail 1 2 lean 853 9 0

	A

Annex 6: Complaint Register Form

Name, phone and address of Complainant	Date of the complaint	Complaint issue and action taken	Corrective Action	Name of employer/ representative notified of complaint	Type of Complaint	Date of close out

Annex 7 Archeological Chance Find Procedures

These procedures were developed in accordance with the Lebanese regulations and the World Bank Guidelines - OP 4.11.

These procedures must be included as standard provisions in REP contract of Baalbek to ensure the protection of cultural heritage.

A clause for "Protection of Archaeological and Historical Sites' was added to all bidding documents for the works contract which explains the steps to follow whenever new archaeological remains, antiquity or any other object of cultural or archaeological importance are encountered during rehabilitation.

Protection of Archaeological and Historical Sites'

- A. Excavation in sites of known archaeological interest should be avoided. Where this is unavoidable, prior discussions must be held with the Directorate of Antiquities in order to assign an archaeologist to log discoveries as rehabilitation activities proceed. Where historical remains, antiquity or any other object of cultural or archaeological importance are unexpectedly discovered during rehabilitation works in area that is known for its archaeological interest and in an area that is not previously known for its archaeological interest, the following procedures should be applied:
 - a) Stop rehabilitation activities.
 - b) Delineate the discovered site area.
 - c) Secure the site to prevent any damage or loss of removable objects. In case of removable antiquities or sensitive remains, a night guard should be present until the responsible authority takes over.
 - d) Notify the responsible authorities, the General Directorate of Antiquities and local authorities (within less than 24 hours).
 - e) Responsible authorities would be in charge of protecting and preserving the site before deciding on the proper procedures to be carried out.
 - f) An evaluation of the finding will be performed by the General Directorate of Antiquities. The significance and importance of the findings will be assessed. cultural heritage experts will determine whether archaeological material discovered during the project life-cycle requires: (a) documentation only; (b) excavation and documentation: or (c) conservation in place; and will manage the archaeological material accordingly.
 - g) Decision on how to handle the finding will be reached based on the assessment and could include changes in the project layout in case of finding an irrevocable remain of cultural or archaeological importance
 - h) Implementation of the authority decision concerning the management of the finding.
 - i) Rehabilitation work could resume only when permission is given from the General Directorate of Antiquities after the decision concerning the safeguard of the heritage is fully implemented.
- B. In case of delay incurred in direct relation to Archeological findings not stipulated in the contract (and affecting the overall schedule of works), the contractor may apply for

an extension of time. However, the contractor will not be entitled for any kind of compensation other than what is directly related to the execution of the archeological findings works and protections.