

# Consultancy Services For Roads Routine Maintenance And Rehabilitation of Remaining Roads For Lot3 (Nabatieh, Marjayoun, West Bekaa, Rachaya, Hasbaya, Jezzine & Saida Cazas)

CDR Contract No. 20836

# **Roads Routine Maintenance**

Environmental & Social Management Plan (ESMP) For Roads Routine Maintenance in Rachaya Caza (Stage 1.2.b of Task 1)

August 2022

(آيس) المكتب الهندسي الاستشاري صب ٣٤٤٦-١١ بيروت - لبنان

ASSOCIATED CONSULTING ENGINEERS



B.P. 11 - 3446 BEIRUT- LEBANON

# TABLE OF CONTENTS

Table of C	ontents2
List of Tab	les4
List of Fig	ures5
List of Acr	onyms6
Executive	Summary – Non-Technical Summary7
1. Intro	duction21
1.1	Project Background
1.2	Project Rationale21
1.3	Report Objectives
1.4	Methodology22
	zy, Legal & Administrative Framework23
2.1	National Environmental and Social Legal Framework
2.2	Word Bank Policies
2.3	International Treaties and Conventions25
2.4	Environmental Health and Safety (EHS) Guidelines of the WB25
3. Desc	ription of the Proposed Project
3.1	Location
3.2	Project Activities
3.2.1	Incidental Repair Works
3.2.2	Pavement Repair Works27
3.2.3	Concrete Repair Works
3.2.4	Traffic Control Devices
3.3	Material and Equipment28
3.4	Site Construction Staffing and Facilities
4. Desc	ription of the Environment and Social Context
4.1	Physical Environment
4.1.1	. Topography
4.1.2	2 Geology
4.1.3	B Hydrogeology
4.1.4	Climate and Meteorology
4.1.4 4.1.5	
	6 Air Quality
4.1.5	Air Quality       .32         Land Use/Land Cover       .32         Biological Environment       .32
4.1.5 4.1.6	Air Quality
4.1.5 4.1.6 4.2	Air Quality

4.	3	Socio Economic Environment	33		
	4.3.1	Demographic Profile	33		
	4.3.2	Economic Activities and Infrastructure	33		
	4.3.3	Education Services	34		
	4.3.4	Health Services	34		
	4.3.5	Cultural Heritage	34		
	4.3.6	Road Sensitive Receptors	35		
5.	Envir	onmental and Social Impact Analysis and MitiGation	36		
5.	1	Assessment Methodology	36		
5.	2	Potential Positive Impacts during Maintenance	36		
5.	3	Impacts and Mitigation during Maintenance Activities	36		
6.	Envir	onmental and Social Monitoring Plan	51		
6.	1	Monitoring Plan	51		
6.	2	Institutional Setup and Capacity Building	55		
	6.2.1	Roles and Responsibilities	55		
	6.2.2	Staff Training	56		
	6.2.3	Documentation and Reporting	56		
7.	Cons	ultation, Disclosure and GRM	58		
7.		Public Consultation			
7.		Grievance Redress Mechanism (GRM)			
	- 7.2.1				
	7.2.2				
8.	Dihli	ography	62		
ο.	חומום	serabuð	02		
Anno	ex 1: T	opographic Map of Rachaya Caza	64		
Anne	ex 2: 0	Geology Map of Rachaya Caza	65		
Anne	ex 3: S	enstive Areas Map	66		
Anno	ex 4: 0	limate Data	67		
Annex 5: Air Quality Data70					
Anne	Annex 6: Land Use/Land Cover Map of Rachaya Caza71				
Anne	Annex 7: Informal Settlements in Rachaya Caza72				
Anne	Annex 8: Plans and Procedures during Maintenance Activities				
Anno	Annex 9: Public Consultation79				
Anne	ex 10:	Grievance Redress Mechanism Form and Log	88		

# LIST OF TABLES

Table 2-1: National Legal Framework related to Project	23
Table 2-2: World Bank Policies	24
Table 2-3: Relevant International Treaties and Conventions	25
Table 2-4: WBG EHS Guidelines and National Regulations	25
Table 3-1: Primary Roads in Rachaya Caza	26
Table 5-1: Environmental and Social Impacts during Maintenance Activities	37
Table 6-1: Environmental and Social Monitoring Plan during Maintenance Activities	52

# LIST OF FIGURES

Figure 3-1: Primary and Secondary Roads Eligible for Maintenance in Rachaya Caza	. 26
Figure 6-1: Roads and Employment Project Management Structure	. 55

# LIST OF ACRONYMS

AASHTO	American Association of State Highway and Transportation Officials
ACE	Associate Consulting Engineers
CBD	Convention on Biological Diversity
CDR	Council of Development and Reconstruction
СО	Carbon Monoxide
СоМ	Council of Ministers
EHS	Environmental, Health and Safety
ESMP	Environmental and Social Management Plans
GBV	Gender Based Violence
GRM	Grievance Redress Mechanism
IBA	Important Bird Area
ILO	International Labor Organization
LARI	Lebanese Agriculture Research Institute
МоЕ	Ministry of Environment
MoPWT	Ministry of Public Works and Transportation
NGOs	Nongovernmental Organizations
PIU	Project Implementation Unit
REP	Road and Employment Project
SEA	Sexual Exploitation and Abuse
UNFCCC	United Nations Framework Convention on Climate Change
VAC	Violence Against Children
WB	World Bank
WBG	World Bank Group
WHO	World Health Organization

# **EXECUTIVE SUMMARY – NON-TECHNICAL SUMMARY**

#### ES1. Introduction

The Council for Development and Reconstruction (CDR) acting as an executing agency on behalf of the Lebanese Council of Ministers (CoM) awarded a contract to Associated Consulting Engineers (ACE), hereinafter the Consultant, to prepare an Environmental and Social Management Plan (ESMP) for roads routine maintenance for primary roads (including International roads/ Highways) in Rachaya (Lot 3) under Roads and Employment Project (REP) – Road Routine Maintenance & Rehabilitation of Remaining Roads Project. This project is funded by the World Bank (WB).

The project will be implemented over a period of five years and was extended one additional year. The Project's main objectives are to enhance transport connectivity along selected paved road sections, create short-term job opportunities for the Lebanese and Syrian communities, and support farmers engaged in crop and livestock production.

This report represents the Environmental and Social Management Plan (ESMP) for Roads Routine Maintenance activities in Rachaya Caza (Lot 3) in line with WB safeguard Operational Policies, guidelines and national legislation. Noting that the Project was signed before October 2018, date of effectiveness of the Environmental and Social Framework (ESF). It is worth mentioning that some roads under the REP are already under rehabilitation and that the roads presented in this ESMP are new roads eligible for maintenance.

### ES2. Existing Policies, Legal and Administrative Framework

The governmental public institutions involved in the different stages of implementation of the roads project as well as its different components are CDR, Ministry of Public Works and Transportation (MOPWT), Ministry of Environment (MOE), Ministry of Labor (MOL), Ministry of Interior and Municipalities (MOIM), and the Ministry of Culture (MOC).

The various laws and regulations that road projects must abide by:

- Labor Law/1946: The Lebanese Labor Code
- Law No. 335/2001: Pursuant to the International Labor Organization ILO Convention No 128
- Law No. 400/2002: Pursuant to ILO Convention No 138
- Decree 8987/2012 Prohibition of employment of minors under the age of 18 in work that may harm their health, safety or morals
- Decree 9129/2022 Cost of living allowance for employees and workers
- Decision 29/1/2018 Businesses, professions, trades, and jobs that should be restricted to Lebanese only
- Decree 2761/1933 on the prohibition of wastewater discharge into water streams
- Decree 8735/1974 on the Conservation of Public Hygiene
- Law 558/1996 Protection of forests
- MoE Decision 52/1/1996 -Requirements to protect air, water, and soil pollution
- MoE Decision 16/1/2022 Emissions Limits Values for Air Emissions
- Law 444/2002 Framework Law for Environmental Protection
- Decree 8803/2002 and its amendments Organizes the activity of quarries and crushers, licensing procedures, as well as the operation, management
- Law 77/2018 Water Law and rehabilitation of quarries.
- Law 78/2018 Air Quality Law

- Law 80/2018 Integrated Solid Waste Management
- Decree 11802/2008 Occupational prevention, safety, and health in all enterprises subject to the Code of Labor
- Law 166/1933 Antiquity Law amended by law 37/2008
- Decree-Law 118/1977 Municipal Act
- Law 37/2008 Cultural Policy Law
- Law 243/2012 New Traffic Law
- Legislative Decree 340/1943 Penal Code
- Law 58/1991 Expropriation Law
- Law 53/2017 Amendment of Penal Code

The World Bank Policies and Procedures: Compliance with OP/BP 4.01 on Environmental Assessment and OP/BP 4.12 on Involuntary Resettlement. According to OP/BP 4.01, a public consultation with project-affected people and local nongovernmental organizations (NGOs) must be conducted for all projects under Category A and Category B.

The WB Group (WBG) Environmental, Health and Safety (EHS) Guidelines are mandatory and need to be adopted throughout the project duration.

In addition, some international conventions and treaties are relevant to the project and are as follows: The United Nations Framework Convention on Climate Change (UNFCC), Convention on Biological Diversity (CBD), Convention 120 concerning Hygiene in Commerce and Offices, Convention 136 concerning Protection against Hazards of Poisoning Arising from Benzene, and Convention 139 concerning Prevention and Control of Occupational Hazards caused by Carcinogenic Substances and Agents.

### ES3. Description of the Proposed Project

The routine maintenance works of this project will be undertaken to roads located in the Caza of Rachaya of the Bekaa Governorate. The total number of the proposed roads to be maintained under this project will be a representative 25% of the total Primary Roads in the Caza with an estimated total length of 90,000 m of primary roads in Lot 3.

The routine maintenance is targeting in the first place the primary roads Roads (including International roads/ Highways) within the Caza of Rachaya and the secondary roads where and when the funds permit. The total primary roads length as per i-RAP road classification in the Caza of Rachaya is 27 km.

One of the road selection criteria is that the selected road should have a good condition taking into consideration that roads or section of the road that needs rehabilitation or reconstruction should be excluded.

The required maintenance activities for the proposed project will cover incidental repair works, pavement repair works, concrete repair works and installation of traffic control devices.

### ES4. Baseline Environmental and Social Conditions

### Topography, Geology and Hydrogeology

The District of Rachaya is located in the Bekaa Governorate in the southeast of the Bekaa Valley. It is located about 100 km southeast of Beirut. The main geological formation within the study belong to the following (Geocities Website, 2022): Keserouan Limestone (J4), Bhannes Volcanics or Equivalent (J5), Bikfaya Limestone (J6)-Salima Limestone (J7), Quaternary (Basalts: Bj,Bp), Chouf Sandstone (C1):

Abey Formation (C2) of the Lower Aptian age, Hammana Formation (C3) of Albian age, Sannine Limestone, of Cenemonain age unit (C4), Dolomitic Limestone (C4a), Bluish marl and shale (C4b), Limestone and dolomitic limestone (C4c), White marl and marl-limestones (C6) of Senonian and Base of Eocene, Lower Eocene (e2a), Middle, Eocene (e2b), ncg and Pleistocene (Q) (qta).

Water resources in the Caza of Rachaya are limited. The Caza hosts Aaiha spring in the village of Aaiha which is the site of the "fountain of the Hasbani", a temporary wetland and is at away from a secondary road. Many rivers have been identified along and near the proposed primary road PRI 052 and some rivers also pass along a secondary road The Caza of Rachaya is at around 10.4 Km away from Qaraoun Reservoir and at around 11.3 Km away from Ammiq wetlands, both located in the West Bekaa Caza. The Qaraoun reservoir is far from the proposed secondary road and the Ammiq wetlands are also far from road PRI 052.

### **Climate and Meteorology**

The results of Rachaya weather data conditions are used to describe the climate of the Caza. The lowest average temperature is 2°C, while the highest average temperature is 27°C. In Rachaya, most rain events fall in the winter during the months of February and December. However, the driest months are July and August. The wind rose for Rachaya indicates that the wind direction with the highest frequency within the study area is South-West (SW) to North-East (NE) with a speed of greater than 5 km/h.

### Air Quality and Noise

In 2018, a study used the National Air Quality Monitoring Network (AQMN) data of 2014, as well as data from a long-term monitoring campaign, to assess an air quality modelling system. The study simulated air quality over Lebanon and Greater Beirut for key gas pollutants including Nitrogen Dioxide (NO<sub>2</sub>) and Particulate Matter (PM). At the time of the study, the AQMN that was installed and operated by the MoE consisted of five stations, four of which were used in the study, including two urban stations in Beirut. The long-term monitoring campaign was conducted simultaneously by the University of Saint Joseph at an urban site within Beirut City, and at a suburban location outside Beirut. The modelled annual concentration map showed that NO<sub>2</sub> annual concentration at Rachaya is around  $4 \mu g/m^3$  whereas the annual PM<sub>10</sub> is around  $31 \mu g/m^3$ .

### Land Use/Land Cover

The Caza of Rachaya is mainly covered with agriculture areas, forests and rangelands. Cultivated areas are mainly dominated by mixed rain fed irrigation and irrigated agriculture lands. Moreover, the Caza hosts 75% of rangelands. The Caza also includes animals that are raised for livestock production such as goats and sheep.

### **Biological Environment and Ecologically Sensitive Areas**

Flora: reforestation and afforestation campaigns of pine and cedar were also conducted in the Caza and aiming at forming the cedar bio-corridor between Rachaya and Hasbaya. The Caza comprises the Mount Hermon or Jabal Al Sheikh known for its important biodiversity and wild plants as it is a Key Biodiversity area and an Important Plant Area and is at located at a long distance from a secondary road. Between 2011 and 2014, 221 phanerogams were reported at altitudes of 1,100 to 2,800 m and among these plants 24 were endemic to Lebanon and

Syria and 115 taxa were recorded for the first time. Some of the various narrow endemic species are as folows: Bladder-Senna Milk Vetch, Hermon Milk Vetch, Mountain Ferulago, Hoary Bedstraw, Lebanon Saint John's-Wort, Rough Prangos, Pinard's Sage, Bramble-Leaved Sage, Bladder Skullcap.

Fauna: The fauna in the Rachaya Caza includes wild animals that are common and are also present mainly in the forests and the surrounding natural areas such as in Mount Hermon. Among the wild mammals several species are threatened of extinction such as the striped hyena, the wild cats and the wolf. Moreover, migrating birds, including rare eagles rest in these areas.

The District of Rachaya comprises the Mount Hermon area that was declared in 1994 as an Important Bird Area (IBA) and is also a Key Biodiversity Area due to its richness in Biodiversity and an Important Plant Area. Moreover, the municipality of Rachaya Al Wadi has planned to establish the Rachaya Nature Reserve and the Mount Hermon was declared as a Nature Reserve in virtue of Law 202/2020.

#### **Demographic Profile**

The Caza of Rachaya which is part of the Bekaa Governorate has 33,800 inhabitants (including Syrian and Palestinian refugees). Moreover, the unemployment rate in Rachaya Caza is estimated at 12.7%. The total number of registered Syrian refugees in Rachaya Caza is 6,884. Moreover, there are around 188 Palestinian refugees in the Caza living within communities and there are no Palestinian camps. The Caza of Rachaya also hosts Syrian informal tented settlements which one of them is at a far distance from road PRI 052 while others are located along that secondary road and at its proximity.

#### **Economic Activities and Infrastructure**

The economy in Rachaya caza is based on agriculture. The Caza is known for its high-quality olives and olive oil, exquisite grape molasses and excellent honey production. Rachaya is considered the leading Caza in the Beqaa Governorate in terms of beekeeping with over 3,680 beehives. The total yield of honey in the Caza is around 28,727 kg which is equal to 537,202 dollars. As for the industrial sector in Rachaya Caza, the Caza has the lowest share out of the three Cazas in the Beqaa Governorate.

The main source of drinking water in Rachaya is the non-piped water supply with 60.9% connectivity. As for the public electricity network, it was common in the caza with 100% connectivity.

#### Education

In Rachaya Caza there is 27 schools 20 of which are public and 7 are private schools. The illiteracy rate in Rachaya Caza is 11%. This rate was found to be higher for women compared to men at high age groups. Rachaya Technical institute is near to a secondary road, however, Modern University for Business and the Lebanese University Faculty of Business are located at a far distance from a secondary road. However, no educational centers are at proximity of road PRI 052.

#### **Health Services**

The Caza of Rachaya includes the Governmental Hospital of Rachaya and Bahmad and El Fakih Hospital in Daher El Ahmar that are near a secondary road respectively. However, none of the health centers are near road PRI 052.

#### **Cultural Heritage**

The Caza of Rachaya include several monuments and natural attractions: heritage houses, remains of grape pressers, remains of several Citadels, temples such as Ain Hirsha Roman Temple (away from a secondary road) and Akbeh Roman Temple (near a secondary road) and several caves and springs. Rachaya village hosts the Rachaya Citadel or Citadel of Independence located near a secondary road and is known for its famous old souk that is present along a proposed secondary road. However, none of the present cultural attractions are present near road PRI 052.

### Summary of Baseline

The main sensitive receptors within the Rachaya Caza include Aaiha spring located in the village of Aaiha located at a far distance from a secondary road. The ecologically sensitive areas comprise the Mount Hermon area that was declared as an Important Bird Area (IBA) by BirdLife International and is also a Key Biodiversity Area and an Important Plant Area and the protected area under the name of Mount Hermon Nature Reserve. The Mount Hermon is located at a far distance from a secondary road. The Caza of Rachaya also hosts Syrian informal tented settlements whereby some of these settlements are located along the secondary road and at its proximity. As for the education services, Rachaya Technical institute is near a secondary road. However, no educational centers are at proximity of road PRI 052. The health services in Rachaya include the Rachaya Governmental Hospital and Bahmad and Al Fakih Hospital that are near secondary roads. However, none of the health centers are near road PRI 052.

Moreover, there are four archaeological sites that are identified in the Caza along with additional old ruins and monuments. The old souk is present along a secondary road. The Citadel of Independence is at around fewmeters away from a secondary road. The Akbeh Roman Temple is near a secondary road while Ain Hirsha Roman Temple is at a far distance from a secondary road. However, none of the present cultural attractions are present near road PRI 052.

# ES5. Summary of Potential Environmental and Social Impacts during Maintenance activities

Receptor	Impact Description	Rating	Mitigation Measure			
	Environmental					
Air, nearby communities and workers	Air pollution from emissions of machinery, trucks or open burning activities Potential impact on: Informal settlements along a secondary road and others at proximity Rachaya Technical institute at around 244 meters away from a secondary road Rachaya Governmental Hospital at around 270 meters from a secondary road Bahmad and Al Fakih Hospital at around 780 Meters away from a secondary road The old souk along a secondary road The Citadel of Independence at around 140 meters away from a secondary road Akbeh Roman Temple is at around 250 meters away from a secondary road Ain Hirsha Roman Temple at around 1.04 Km away from a secondary road Near densely populated urban areas Refer to Annex 3	Ν	Prepare and abide by Pollution Prevention Plan that includes: Atmospheric Emissions and Dust Management Provisions (Annex 8) Water the ground when extremely windy Mix material in an enclosed space Cover material when transporting Prepare and abide by Emergency Preparedness and Response Plan (Annex 8) Specific Measures Near Sensitive Receptors (Refer to Annex 3) Speed limit for project vehicles and machinery within working areas shall not exceed 20 Km/h Ensure optimal traffic routes. Use wet suppression in the dry season, where unpaved roads, the working strip, raw material stockpiles			
Air, nearby	Dust pollution from maintenance and excavation activities	Ν	are located <200 m from settlements			
communities	Potential impact on:					

### Summary of Impacts during Maintenance activities

Receptor	Impact Description	Rating	Mitigation Measure
	Informal settlements at proximity of a secondary road		
	Informal settlement along a secondary road		
	Rachaya Technical institute at around 244 meters away from a secondary road		
	Rachaya Governmental Hospital at around 270 meters from a secondary road		
	Bahmad and Al Fakih Hospital at around 780 Meters away from a secondary road		
	The old souk along a secondary road The Citadel of Independence at around 140 meters away from a secondary road		
	Akbeh Roman Temple is at around 250 meters away from a secondary road		
	Ain Hirsha Roman Temple at around 1.04 Km away from a secondary road		
	Near densely populated urban areas		
	Refer to Annex 3		
	Noise pollution a result of transportation or delivery of raw materials, trucks movement, concrete mixing, drilling, construction and operation of heavy vehicle movement such as excavators	Ν	
	Potential impact on:		
	Informal settlements proximity of a secondary road		Maintenance of vehicles and machinery
	Informal settlement along a secondary road		Excavation and any other noisy activity only to be conducted during working hours
Nearby	Rachaya Technical institute at around 244 meters away from a secondary road		In the case where it is absolutely necessary to conduct some activities
communities and workers	Rachaya Governmental Hospital at around 270 meters from a secondary road		outside the normal working hours (i.e. at night), prior approval of the concerned municipality and CDR will
	Bahmad and Al Fakih Hospital at around 780 Meters away from a secondary road		be obtained Set traffic speed limits
	The old souk along a secondary road The Citadel of Independence at around 140 meters away from a secondary road		Specific Measures Near Sensitive Receptors (Refer to Annex 3) Verify drivers' behavior with respect to driving speed
	Akbeh Roman Temple is at around 250 meters away from a secondary road		Plan vehicle routes to avoid settlements where possible
	Ain Hirsha Roman Temple at around 1.04 Km away from a secondary road		
	Near densely populated urban areas		
	Refer to Annex 3		
Biodiversity and sensitive habitats	Disturbance of nearby areas and animal escape through noise and vibrations	Ζ	

Receptor	Impact Description	Rating	Mitigation Measure
Water resources, soil, nearby communities	Contamination of surface water and pollution of ground water from improper disposal of wastewater from workers and of wash water coming from cleaning of machines and equipment Potential impact on: Rivers have been identified along and near the proposed primary road PRI 052 Rivers passing along a secondary road Refer to Annex 3	Ν	Prepare and abide by Pollution Prevention Plan that includes: Effluent Management Provisions Rainwater run-off Management Provisions (Annex 8) Prepare and abide by Emergency Preparedness and Response Plan (Annex 8) Specific Measures Near Sensitive Receptors (Refer to Annex 3) On-site concrete pouring shall be done in a way to avoid leaching to nearby water bodies. Onsite mixing of concrete shall be performed at least 40 meters away from nearby water bodies Prohibit the disposal of excess concrete mix into the environment or near water bodies
Water resources, soil, nearby communities	Water pollution due to accidental spill of oils and chemicals from trucks and from transportation of chemicals and oils Potential impact on: Rivers have been identified along and near the proposed primary road PRI 052 Rivers passing along a secondary road Refer to Annex 3	Ν	Prepare and abide by a Spill Prevention and Management Plan under Pollution Prevention Plan (Annex 8) Minimize soil exposure time Minimize the use of chemicals Regular maintenance of vehicles Prepare and abide by Waste Management Plan and Hazardous Materials Management Plan (Annex
Water resources	Improper disposal of cut volume may cause contamination of water bodies in rainy weather Potential impact on: Rivers have been identified along and near the proposed primary road PRI 052 Rivers passing along a secondary road Refer to Annex 3	Ν	<ul> <li>8)</li> <li>Prepare and abide by Emergency</li> <li>Preparedness and Response Plan</li> <li>(Annex 8)</li> <li>Specific Measures Near Sensitive</li> <li>Receptors (Refer to Annex 3)</li> <li>Fuel, oil or hazardous materials</li> <li>required to be temporarily stored</li> <li>onsite shall be stored within</li> <li>secondary containment located</li> <li>further than 100m from a</li> <li>watercourse or water body</li> <li>Fuel and hazardous chemical storage</li> <li>areas shall not be allowed within 30m</li> <li>of a minor watercourse, or where</li> <li>there is the potential for spilled fuel</li> <li>to enter groundwater</li> <li>Keep the area free of litter and</li> <li>garbage and prevent random disposal</li> <li>of waste</li> </ul>

Receptor	Impact Description	Rating	Mitigation Measure
			Specific locations shall be designated for consuming food and snacks away from sensitive receptors.
Water resources, soil, subsoil and land	Contamination of soil and surface water bodies from the improper disposal of solid waste generated from workers and the used materials, construction waste from excavation and drilling activities Potential impact on: Rivers have been identified along and near the proposed primary road PRI 052 Rivers passing along a secondary road Refer to Annex 3	Ν	Prepare and abide by Waste Management Plan (Annex 8) Reuse or recycle the generated waste whenever possible Prepare and abide by Emergency Preparedness and Response Plan (Annex 8) Specific Measures Near Sensitive Receptors (Refer to Annex 3) Waste bins shall be located at a distance of over 100 m from any natural sensitive area or water bodies and over 500 m from any socioeconomic sensitive area
Energy resources	High consumption rates of electricity, fossil fuel, etc. contributing to overconsumption and depletion of fuel	Ν	Maintenance of the generators and trucks Light in the site offices shut down during the night Construction workers must be trained and provided with awareness sheets on efficient energy use Machinery and equipment must be turned off when not in use
Water resources	High consumption rates of water for construction related activities	N	Use water in the most efficient way and reduce wastage Regular site inspection to detect
Water resources, soil, nearby communities	Reduction in overall ground and surface water quality due to improper disposal of construction waste	Ν	Regular site inspection to detect water leakages Whenever possible, use dry-cleaning instead wet cleaning Training and awareness should be raised to workers concerning water usage best practices and water conservation Proper disposal of construction waste
Water resources, soil, subsoil and land	Depletion of natural resources due to the unsustainable extraction of borrowing material (sand, aggregates, )	N	Ensure that the borrow material are extracted from legal sites Avoid agricultural lands to extract borrowing material
Biodiversity and sensitive habitats	Potential damage of existing flora	N	Prepare and abide by <b>Pollution</b> <b>Prevention Plan (Annex 8)</b> In case of any tree removal, ensure that the contractor will get a permit from the MoA
	Social		
Local workers, socio-economic activities	Creation of job opportunities for local communities	Р	Workers are paid their wages in full and on time
·	•		

Receptor	Impact Description	Rating	Mitigation Measure
Nearby communities, socio-economic activities	Local garages will benefit from the equipment oil maintenance and residents will benefit from the rent fees of the offices and the equipment parking area.	Ρ	
Shop owners/renters	Small snack shops and coffee stations are expected to benefit from workers buying food and drinks	Ρ	
Foreign Workers	Temporary potential Labor Influx	Ν	Priority hiring to qualified local community GRM for local communities (public notice including GRM to be posted at relevant municipalities and on project sign boards)
Shop owners/renters	Economic Activities and its effect on the livelihood of the shop owners	N	Install overpass structures from the road to the shops Maintain a passing corridor within the alignment to grant access to nearby properties Ensure that access to small snack and coffee stations is not blocked by installing wooden boards where necessary Inform the shops' owners ahead of time about maintenance date and coordinate with relevant municipalities Regularly inform road users and local communities in relation to changed traffic conditions or access Proper installation of sign boards in culturally appropriate languages that are clear and understandable to the public Timely completion of the maintenance activities Ensure access to external GRM (public notice including GRM to be posted at relevant municipalities and on project sign boards) Prepare and abide by Traffic Management Plan (Annex 8)
Foreign workers influx	Discrimination from the local community against the potential influx of foreign workers	Ν	Prevent discrimination at the workplace Conduct awareness campaigns for the local community regarding foreign workers influx Inform the local community that worker will sign code of conduct before starting the work GRM for local communities and all relevant stakeholders

Receptor	Impact Description	Rating	Mitigation Measure
Locals and foreign, skilled and unskilled)	Possible unequal wage benefits between local and foreign workers	N	Ensure that all workers (locals and foreign, skilled and unskilled) shall be compensated and are contracted equally as per the scale of market price rates, have equal contractual benefits and working conditions, and have access to internal GRM
Local and foreign children	Possible recruitment of children who are under the legal age as workers on the site, especially in the case of the day laborers	2N	Daily registrations of workers and verification of their age to prevent child labor Abide by the National Labor Law Ensure the contractor is aware of the penalties that Labor Law imposes in the case of child labor Oblige the contractor to strictly abide by the Labor Law through the CDR tender documents that should include prohibition of child labor
Nearby communities, socio-economic activities	Disruption of local community to access services due to maintenance activities and temporal road closures	N	Prepare and abide by Traffic Management Plan (Annex 8) Traffic shall be secured via alternative routes to reach relevant destinations in case the works imply the temporary closure of this road Inform the local community about the location of detours, road blockages or diversions through public announcements and proper diversion signage Ensure access to external GRM (public notice including GRM to be posted at relevant municipalities and on project sign boards)
Existing infrastructure and nearby communities	Damage of existing infrastructure	N	Regular coordination with relevant municipalities Conducting trial pits Ensure access to external GRM (public notice including GRM to be posted at relevant municipalities and on project sign boards)
Nearby communities	Potential occurrence of gender-based violence and sexual exploitation and abuse incidents and all forms of GBV incidents Potential impact on: Informal settlements at proximity of a secondary road Informal settlement along a secondary road	N	Draft Codes of Conduct and the guidelines for a GBV and VAC Action Plan Conduct training sessions for workers on Sexual Exploitation and Abuse and/or Sexual Harassment All workers should understand, and sign codes of conduct written in their native language Respond to the reported incidents of sexual abuse exploitation as a matter of priority

Receptor	Impact Description	Rating	Mitigation Measure
			Regular training on gender-based aspects, internal and external GRM that includes an anonymous channel for protection of complainants' identity and confidentiality Availability of a GRM with multiple channels to initiate a GBV complaint, which ensures confidential reporting with safe and ethical documenting of GBV cases, including Sexual Exploitation and Abuse and Sexual Harassment GRM will be sensitive to complaints related to SEA/SH grievances and ensure implementation of the necessary referral pathways Ensure that there is a survivor centric approach for SEA/SH complaints and trained personnel handling these calls
Nearby communities	Slight increase in traffic due to the transport of construction materials or due to the material that may fall Potential Impact on: Near densely populated urban areas Informal settlements at proximity of a secondary road Informal settlement along a secondary road Rachaya Technical institute at around 244 meters away from a secondary road Rachaya Governmental Hospital at around 270 meters from a secondary road Bahmad and AI Fakih Hospital at around 780 Meters away from a secondary road The old souk along a secondary road The Citadel of Independence at around 140 meters away from a secondary road. Akbeh Roman Temple at around 250 meters away from a secondary road Ain Hirsha Roman Temple at around 1.04 Km away from a secondary road Refer to Annex 3	Ν	Prepare and abide by Traffic Management Plan (Annex 8) Ensure traffic is not blocked during transportation Inform residents and place signs near the working areas in culturally appropriate languages and written in clear and understandable manner Ensure communities have access to GRM Cover transported material Abide by traffic regulations Operate well maintained vehicles
Nearby communities	Traffic congestion in the town due to temporal road closure Potential impact on: Near densely populated urban areas Rachaya Technical institute at around 244 meters away from a secondary road	N	

Receptor	Impact Description	Rating	Mitigation Measure
	Rachaya Governmental Hospital at around 270 meters from a secondary road		
	Bahmad and Al Fakih Hospital at around 780 Meters away from a secondary road		
	The old souk along a secondary road The Citadel of Independence at around 140 meters away from a secondary road		
	Akbeh Roman Temple is at around 250 meters away from a secondary road		
	Ain Hirsha Roman Temple at around 1.04 Km away from a secondary road Refer to Annex 3		
	Material falling from vehicles during transport may cause traffic accidents or congestion	Ν	
	Potential impact on:		
	Near densely populated urban areas Rachaya Technical institute at around 244 meters away from a secondary road		
Nearby communities,	Rachaya Governmental Hospital at around 270 meters from a secondary road		
socio-economic activities	Bahmad and Al Fakih Hospital at around 780 Meters away from a secondary road		
	The old souk along a secondary road The Citadel of Independence at around 140 meters away from a secondary road		
	Akbeh Roman Temple is at around 250 meters away from a secondary road		
	Ain Hirsha Roman Temple at around 1.04 Km away from a secondary road		
	Refer to Annex 3 Health and Safe	tv	
Workers	Accident and injuries to workers and	2N	Develop a site-specific <b>Public Health</b>
	public because of maintenance activities		and Safety Plan and Occupational Health and Safety (Annex 8)
	Dust generation and noise may cause health related problems for workers and disturbance to residents	Ν	
	Potential impact on:		
Nearby	Near densely populated urban areas Rachaya Technical institute at around		
communities	244 meters away from a secondary road		
	Rachaya Governmental Hospital at around 270 meters from a secondary road		
	Bahmad and Al Fakih Hospital at around 780 Meters away from a secondary road		

Receptor	Impact Description	Rating	Mitigation Measure
	Visitors of the old souk along a secondary road and visitors of the Citadel of Independence at around 140 meters away from a secondary road Refer to Annex 3		

#### ES6. Environmental and Social Management and Monitoring Plans

Continuous monitoring during the implementation of the maintenance activities will be required to ensure the effectiveness of the proposed mitigation measures. Monitoring shall include:

- Observe dust dispersion and measure total suspended particles, PM10, PM 2.5, SOx, NOx and CO when a significant amount of air pollutants are generated
- Check for leakages in the connections between the porta cabin toilets and the existing network or polyethylene tank
- Check the discharge endpoint of the pumped wastewater from the polyethylene tank
- Ensure an active solid waste management plan
- Ensure active spill prevention and management plan
- Inspect the quantities and types of the used fuel and oils
- Inspect water quantities
- Monitor the different drilling and construction activities
- Ensure active spill and accident prevention plan
- Check the infrastructure locations and that excavation works do not interfere with it
- Ensure Site Observation
- Check traffic conditions during transportation of materials
- Ensure traffic is not blocked
- Ensure traffic is relocated properly
- Ensure all safety precautions are abided by
- Ensure the proportion of Lebanese vs Syrian workers
- Check Worker's age
- Check GRM log
- Ensure that all workers are committed to prevent and report sexual abuse and exploitation incidents
- Ensure signs are in place before works begin
- Ensure that all workers are wearing their PPEs
- Record injuries and accidents within the workers
- Ensure the installation of pedestrian and vehicular passages near residential areas
- Ensure road diversion and construction attention signs are in place before works begin
- Record injuries and accidents with passers-by
- Ensure the development of a site-specific Occupational and Public Health and Safety Plan, and that the best practices are applied

### ES7. Consultation, Disclosure and GRM

The purpose of conducting public consultation is to inform the stakeholders and the local NGOs about the proposed project and the routine maintenance activities that will be executed in Rachaya Caza and to take into account their concerns and feedback. Due to the Covid-19 situation in Lebanon at the moment and high level of community transmission, public consultation was held virtually on Friday, 4 February 2022 using Zoom Application. In addition to the unions and municipalities, local and international NGOs were invited to the public hearing but did not attend the session. A total of 8 participants attended the session out of which one was a woman. The proceedings which describe in detail the raised concerns and complaints by the participants and how all have been addressed are presented in this ESMP.

In addition, a formal grievance readiness mechanism (GRM) will be implemented during maintenance activities. The purpose of a GRM is to ensure that all feedback and complaints received from stakeholders, customers, employees, contractor staff and the public in general are documented, considered and addressed in an acceptable and timely manner. It is important to note that this mechanism will be shared with the participants and two mechanisms are used for filing a grievance, one for the surrounding communities and one for the workers. Moreover, GRM will be disseminated to the affected municipalities prior to roads routine maintenance works. The GRM will also be responsible for tracking and resolving worker grievances and maintain records about grievance to the complainant. In addition, the GM will be sensitive to complaints related to SEA/SH grievances and ensure implementation of the necessary referral pathways. The online GRM form that is designed for the REP at the CDR level can be used in the meantime.

# 1. INTRODUCTION

## 1.1 **Project Background**

The Council for Development and Reconstruction (CDR) acting as an executing agency on behalf of the Lebanese Council of Ministers (CoM) awarded a contract to Associated Consulting Engineers (ACE), hereinafter the Consultant, to prepare an Environmental and Social Management Plan (ESMP) for roads routine maintenance for primary roads (including International Roads/ Highways) in Rachaya (Lot 3) under Roads and Employment Project (REP) – Road Routine Maintenance & Rehabilitation of Remaining Roads Project. This project is funded by the World Bank (WB). *See more about the Project in Section 3.* 

The Roads and Employment Project covers classified roads<sup>1</sup> in 25 Cazas<sup>2</sup> throughout Lebanon with an expected total length of 835 km and grouped in six (6) lots. The project will be implemented over a period of five years and was extended one additional year. The Project's main objectives are to enhance the transport connectivity along selected paved road sections, to create short-term job opportunities for the Lebanese and Syrian communities and to support farmers engaged in crop and livestock production.

This report represents the Environmental and Social Management Plan (ESMP) for Roads Routine Maintenance activities in Rachaya Caza (Lot 3) in line with WB guidelines and national legislation. It is worth mentioning that some roads under the REP are already under rehabilitation and that the roads under this ESMP are new roads eligible for maintenance.

# 1.2 Project Rationale

Lebanon has a total of around 21,705 km of roads including international, primary and secondary roads (World Bank, 2017) along with a highway network linking the country with Syria (WFP, 2016). Despite this large road network coverage, a significant percentage of these roads is in poor condition. This situation hinders local and economic development mainly in rural and lagging regions, where the condition of the main network is worse than the national average. Moreover, this state has been aggravated by the influx of Syrian refugees which has significantly increased traffic and the utilization of the road network (CDR, 2018). As such, the proposed project aims to improve the efficiency of road sector expenditures through the prioritization of road works and the improvement of road asset management techniques (CDR, 2018).

The objectives of Component 1 of this assignment, which is Roads Rehabilitation and Maintenance are to (1) Carry out a program of activities to rehabilitate, upgrade and maintain selected roads, including road safety and spot improvements ("Sub-projects") and (2) Provide technical assistance for the design, procurement and supervision of said Sub-projects and for preparation of Safeguards Instruments for the Project. This ESMP will only cover the planned routine maintenance works for classified primary roads (including International Roads/ Highways) in Rachaya Caza.

<sup>&</sup>lt;sup>1</sup>Classified roads are based on the official Ministry of Public Works road classification which classifies the roads in Lebanon as primary, secondary or tertiary.

<sup>&</sup>lt;sup>2</sup>Lebanon is divided administratively into three levels: Governorates (محافظات), cazas or districts (أقضية), and municipalities (بلديات). There are eight governorates, 26 districts, and 1,029 municipalities in the country (as of the 2016 municipal elections).

## **1.3 Report Objectives**

This ESMP has the following objectives:

- Describe all activities of the project;
- Identify relevant environmental and social national, international and WB policies and regulations;
- Conduct public consultation to identify public concerns regarding the project and to feed into project design to the extent possible;
- Describe baseline environmental and socio-economic conditions within the study area;
- Identify the significant positive and negative environmental and social impacts associated with the implementation of the proposed project;
- Propose mitigation / enhancement measures for the identified impact whenever possible;
- Facilitate informed decision making, including setting the environmental terms and conditions for implementing the proposed project;
- Develop a plan to monitor the identified impacts and their associated mitigation measures;
- Develop an institutional setup along with capacity building requirements.
- Develop a Grievance Redress Mechanism (GRM) for the Project.

### 1.4 Methodology

This ESMP of the Road Routine Maintenance & Rehabilitation of Remaining Roads Project in Rachaya Caza (Lot 3) was prepared to cover Roads Routine Maintenance of Component 1 "Roads Rehabilitation and Maintenance" during maintenance and to assess the likely environmental and social consequences of these activities and identify mitigation/enhancement measures. As such, the task was initiated by conducting literature review in order to define the current environmental and social conditions, along with relevant local and WB legislations, guidelines, and standards. In addition, the environmental team communicated closely with the technical team in order to obtain the necessary information the proposed maintenance activities, thus describing the proposed project in a thorough manner. In terms of the assessment, negative and positive impacts were identified and mitigation measures were proposed to address the negative ones. As such, an ESMP was developed and included a monitoring plan, which is needed to ensure compliance of the project with environmental and social conditions and regulations.

Based on the current institutional setup of the Roads and Employment Project, the institutional setup and the requirements for capacity development was described to ensure that project implementers have sufficient technical and human resources available to effectively undertake the environmental and social management and monitoring tasks. As for the participation of the public and concerned entities, this was done through conducting public consultation to which stakeholders and local community were invited to participate. Consultation was held on February 4, 2022 virtually and results are included in this report.

# 2. POLICY, LEGAL & ADMINISTRATIVE FRAMEWORK

## 2.1 National Environmental and Social Legal Framework

The maintenance works of roads involve a variety of activities that need to abide by national legislations. Table 2-1 describes a legal framework governing the routine maintenance activities for Rachaya Caza that is part of Lot 3.

### Table 2-1: National Legal Framework related to Project

Law / Decree / Decision	Relevant Provisions
	Labor
Labor Law/1946 - The Lebanese Labor	The Labor Law covers the industrial accident prevention and
Code	compensation. It regulates the minimum wage, the minimum age of
	employment based on their ages and the workplaces, resting periods and
	vacations for adolescent workers. It also sets the working hours, and the
Low No. 225/2001 Dursuppt to	penal code regulation of strikes and lock out in essential employments
Law No. 335/2001 - Pursuant to International Labor Organization (ILO)	This ratified convention addresses the minimum age of employment
Convention No 128	
Law No. 400/2002 - Pursuant to the ILO	Elimination of the worst form of child labor
Convention No 138	
Decree 8987/2012 - Prohibition of	This Decree restricts the employment of minors under the age of 18 in
employment of minors under the age of 18	activities and works that can be harmful to their health, morals and that
in work that may harm their health, safety	can limit their education
or morals	
Decree 9129/2022 - Cost of living	This Decree sets the minimum wage of the cost of living allowance for
allowance for employees and workers	employees and workers subject to the Labor Law
Decision 29/1/2018 - Businesses,	Restricts significant number of jobs to Lebanese only and allows Syrians
professions, trades, and jobs that should	to occupy jobs that are not restricted to Lebanese especially in the
be restricted to Lebanese only	construction sector Environment
Decree 2761/1933 - The prohibition of	States the characteristics of channels and reservoirs where wastewater is
wastewater discharge into water streams	discharged. In addition to the prohibition of its discharged into natural
	environment
Decree 8735/1974 - Conservation of Public	Solid waste management including collection and disposal is under the
Hygiene	control of the municipality. It restricts dumping of wastes in public or
	private lands adjacent to roads and residential districts
Law 558/1996 - Protection of forests	Classifies protected forests and defines the prohibited activities and
Map Decision 52/1/1006 Dequirements to	works into the mentioned forests. It also contains offences and penalties.
MoE Decision 52/1/1996 -Requirements to protect air, water, and soil pollution	Allowable noise level according to type of areas and the permissible duration of exposure
MoE Decision 16/1/2022 - Emissions Limits	Sets limits for air emissions and specify the parameters that need be
Values for Air Emissions	measured according to the sector and the facilities
Law 444/2002 - Framework Law for	Protect the national environment against all forms of degradation, air
Environmental Protection	and water and soil pollution, and the promotion of sustainable use of
	natural resources and conservation of biodiversity
Decree 8803/2002 and its amendments -	Ensures the provision of construction material and the disposal of
Organizes the activity of quarries and	construction waste comply with the decree
crushers, licensing procedures, as well as	
the operation, management and	
rehabilitation of quarries.	Testiles and estimates from the second of the Unit of the second s
Law 77/2018 - Water Law	Tackles protection of water resources from pollution and management and monitoring of public wastewater treatment facilities
Law 78/2018 - Air Quality Law	The investment in any facility or establishment that emanate foul or toxic
	odors should abide by the different environmental conditions issued by a
	decision from MoE
Law 80/2018 - Integrated Solid Waste	Covers the management of non-hazardous and hazardous waste, and
Management	responsibilities and penalties related to violations of waste management
	laws

Law / Decree / Decision	Relevant Provisions			
	Health and Safety			
Decree 11802/2008 - Occupational	Provides the general regulations for the prevention of occupational			
prevention, safety, and health in all				
enterprises subject to the Code of Labor	industrial establishments subject to the Labor Law. These cover			
	prevention and safety, occupational health, the safe use of chemicals at			
	work, as well as occupational noise standards			
	Cultural and Municipal			
Law 166/1933 - Antiquity Law amended by	This law defines heritage and antiquity, identifies its ownership, states			
law 37/2008	legislation for excavation and judicial procedures due to violation			
Decree-Law 118/1977 - Municipal Act	Defining the responsibilities of municipalities			
Law 37/2008 - Cultural Policy Law Any archaeological artefact located in Lebanon and deen				
	historical, artistic, architectural or anthropological significance by the			
	Ministry of Culture must be protected			
Traffic				
Law 243/2012 - New Traffic Law	Provide general driving rules and defines the penalties upon violation of			
	the law			
	General			
Legislative Decree 340/1943 - Penal Code	The law defines the type of crimes such as rape; lewd acts by threat,			
	violence, or against minors; and other similar crimes. It also states			
	punishments and legality of penalties			
Law 58/1991 - Expropriation Law	States general and specific provisions for land acquisition. Also is includes			
	improvement tax resulting from the implementation of public works.			
	Despite that no expropriation activities will be done; this law is added			
	because OP 4.12 was triggered by the project			
Law 53/2017 - Amendment of Penal Code	Under sexual violence Article 522 of the Penal Code exonerated a			
	perpetrator of kidnapping and adultery who married his victim. This was			
	repealed in this law			

In terms of the national legal requirements for maintenance, Lebanon uses the American Association of State Highway and Transportation Officials (AASHTO) 4<sup>th</sup> edition "Maintenance Manual for Roadways and Bridges" of 2007.

Numerous governmental public institutions will be involved in the different stages of the ESMP of the REP. These include:

- Council for Development & Reconstruction
- Ministry of Public Works and Transportation
- Ministry of Environment
- Ministry of Agriculture
- Ministry of Labor
- Ministry of Interior and Municipalities / Municipalities
- Ministry of Culture

## 2.2 Word Bank Policies

The WB policies that are applicable to this project are represented in Table 2-2. Furthermore, additional information will be provided for each World Bank policy.

WB Policies	Description
Safeguards Policies	Compliance with OP/BP 4.01 on Environmental Assessment and OP/BP 4.12 on Involuntary Resettlement
Access to Information	The WB allows access to any information in its possession that is not on a list of exceptions

### Table 2-2: World Bank Policies

WB Policies	Description
Consultation and Disclosure Policy	According to OP/BP 4.01, a public consultation with project-affected people and local nongovernmental organizations (NGOs) must be conducted for all projects under Category A and Category B
Guidelines and Manuals	The WB Group (WBG) Environmental, Health and Safety (EHS) Guidelines are mandatory and need to be adopted throughout the project duration. In addition, the WB has developed guidelines and manuals that need to be adopted during the ESMP implementation phase of the project

# 2.3 International Treaties and Conventions

Table 2-3 presents the international conventions that Lebanon is a signatory to whose provisions may be relevant to the project.

Convention	Ratification
United Nations Framework Convention on Climate Change (UNFCCC) - 1992	Ratified through Law No. 359 (1994)
Convention on Biological Diversity (CBD) – 1992	Ratified through Law No. 360 (1/8/1994)
Convention 120 concerning Hygiene in Commerce and	Ratified by Lebanon in 1977
Offices	
Convention 136 concerning Protection against Hazards of	Ratified by Lebanon in 2000
Poisoning Arising from Benzene	
Convention 139 concerning Prevention and Control of	Ratified by Lebanon in 2000
Occupational Hazards caused by Carcinogenic Substances	
and Agents	

# 2.4 Environmental Health and Safety (EHS) Guidelines of the WB

Table 2-4 showed the EHS guidelines of the WB as well as the national regulations that must be abided by for wastewater and ambient water quality, air emissions and ambient air quality and noise management.

### Table 2-4: WBG EHS Guidelines and National Regulations

General EHS Guidelines	National Regulations	
World Health Organization (WHO) Guidelines for Ambient Air Quality of 2005	National Ambient Air Quality Standards of MoE Decision 52/1/1996	
WHO Noise Level Guidelines	Noise Standards as per MoE Decision 52/1/1996	

# 3. DESCRIPTION OF THE PROPOSED PROJECT

# 3.1 Location

The routine maintenance works of this project will be undertaken to roads located in the Caza of Rachaya of the Bekaa Governorate. The total number of the proposed roads to be maintained under this project will be a representative 25% of the total Primary Roads, including International roads ranging from one lane in each direction with low traffic volume to multiple lanes in each direction with high traffic density known as Highways, in the Caza with an estimated total length of 90,000 m of primary roads in Lot 3.

The routine maintenance is targeting in the first place the primary roads (including International Roads/ Highways) within the Caza of Rachaya, and the secondary roads where and when the funds permit. The total primary roads length as per i-RAP road classification in the Caza of Rachaya is 27 Km (Table 3-1).

### Table 3-1: Primary Roads in Rachaya Caza

Caza Rachaya		
Road Code i-RAP Classification		Length [Km]
INT 005	International	25.1
PRI 052	Primary Road	1.4

The map below (Figure 3-1) shows the primary (including International Roads/Highways) and secondary roads eligible for maintenance in the Caza of Rachaya.

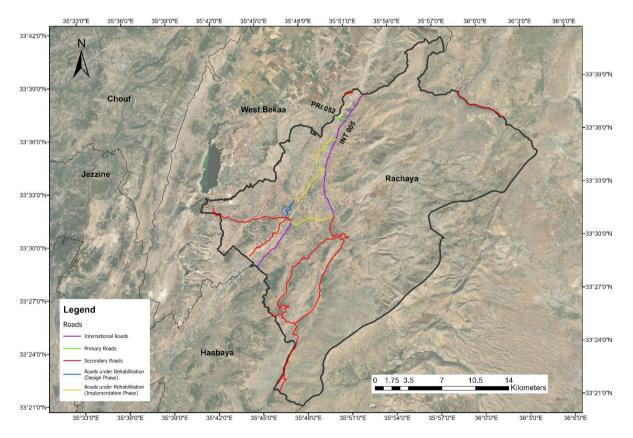


Figure 3-1: Primary and Secondary Roads Eligible for Maintenance in Rachaya Caza

The following criteria are proposed for the selection of representative roads:

- 1) Road Category: The selected road(s) should be classified as primary roads (including International Roads/Highways).
- 2) Road Design Characteristics: The existing road design characteristics, horizontal and vertical alignments, cross-section(s), shall comply with the characteristics of primary road as specified in the international design standard.
- 3) Road Usage: The selected road(s) should be of high traffic volume compared to other roads and ensure the connection with the main secondary roads and popular areas.
- 4) Road Overall Condition: The selected road should have a good condition taking into consideration that roads or section of the road that needs rehabilitation or reconstruction should be excluded.
- 5) Total Length: the total length of the selected representative roads shall be not less than 25% of the total length of the primary roads.

# 3.2 **Project Activities**

In order to identify the required maintenance and repair works for this project, a site inspection will be conducted by an experienced highway engineer who will visually inspect various roads characteristics and features including surface condition, shoulders, roadside drainage and protection works, road signage and road safety elements. Moreover, a reconnaissance of the selected 25% of the total primary roads must be executed.

The required maintenance activities for the proposed project will cover Incidental Repair Works, Pavement Repair Works, Concrete Repair Works and installation of Traffic control devices, all their components are described in the following sections.

### 3.2.1 Incidental Repair Works

Incidental repair works will include the following:

- Clearing and grubbing comprising the removal of all vegetation, surface debris and scattered stones and rocks within the limits of working area.
- Repairing of damaged manhole covers completed as specified and to the Engineer's satisfaction.
- Cleaning of waterways, hydraulic structures, drainage pipes, and box culverts.
- Removing damaged Galvanized Steel Guardrail and replace by new one as specified and shown on drawings.
- Repairing of Masonry wall.

### 3.2.2 Pavement Repair Works

The repair works that will be undertaken for the pavement will be as follows:

- Shallow Patching works: surface patch including milling and re-instating wearing asphalt course (5cm) and a full asphalt removal and repair with maintaining base course layer and applying one layer asphalt binder course (5 cm) and one layer asphalt wearing course of (5cm) as specified and shown on drawings.
- Deep Patching works including excavation, base course (30cm), asphalt binder course (one layer 5cm) and asphalt wearing courses (one layer 5cm).
- Crack sealing.
- Milling & overlay for sunken but stable trench width less than 1m.
- Removal and reinstatement of damaged trench. Width less than 1m.

### 3.2.3 Concrete Repair Works

The maintenance and repair works to be implemented for the concrete are represented as follows:

- Cast in situ Reinforced concrete, Class 250/20 (B25) for repair box culverts, headwalls and wingwalls, concrete channels, safety barriers and retaining walls (all types and shapes).
- Plain concrete patching for deteriorated concrete in culverts, channels, walls and safety barriers.
- Cast in situ Reinforced concrete, Class 250/20 (B25) for cover channel.

### 3.2.4 Traffic Control Devices

The installation of traffic control devices will cover the following activities:

- Thermoplastic reflectorized road paint lines width 20 cm (Thickness 3 mm) including surface preparation and removal of existing paint lines (where needed).
- Thermoplastic reflectorized special road marking including speed limit marking (Thickness 3 mm).
- Cats eye Pavement Studs as specified and to the Engineer satisfaction (3-cluster type).
- Bituminous speed humps completed all as specified and shown on drawings and to the Engineer's satisfaction.
- Rumble strips (TPR materials) completed all as specified and shown on drawings and to the Engineer's satisfaction.
- Delineators and Makers Posts Type J4.
- Small Signs (not exceeding 1 m<sup>2</sup> area).
- Temporary Signing and Channelizing Devices for Protection of Traffic:
  - Barricade with flashers type k5c.
  - Rectangular sign type KCI.
  - Sign, size greater than or equal to one square meter including posts, supports, foundations and all related works, type K2.
- Temporary Channelizing Devices:
  - Plastic Barrier, 145 cm long and 40 cm wide, type K16.
  - Removable single face concrete safety barrier, 200 cm long and 38 cm wide.
  - Removable double face concrete safety barrier, 200 cm long and 60 cm wide.

### 3.3 Material and Equipment

Typical equipment used for routine maintenance activities will be used for the maintenance of roads in Rachaya Caza, including but not limited to:

- Steel-wheeled Rollers
- Asphalt Distributor or paver
- Concrete mixing trucks
- Dumper Trucks oTrucks
- Excavators
- Loaders
- Asphalt Milling Machines
- Thermoplastic Road Marking Machines
- Liquid Asphalt Spraying Tanks

- Guardrail Post Driving Machines
- Asphalt Cutters

As for the main material needed for the routine maintenance activities, this include but not limited to:

- Aggregates (fine and coarse)
- Asphalt mix
- Liquid Asphalt
- Concrete mix
- Water
- Fuel
- Thermoplastic Paint Material
- Steel Guardrails
- Stones (for stone pitching)
- Reinforcing Steels
- Manhole Covers
- Rubber Bitumen
- Cat Eyes
- Delineators
- Traffic Signals

## 3.4 Site Construction Staffing and Facilities

The total number of workers for the roads routine maintenance activities project shall be based on the total volume of each activity as per the bill of quantities of the tender documents, as well as the independent assessment of the awarded contractor subject to the project duration and the planner's effort to produce a relevant program of work to cover all project activities. Accordingly, all maintenance activities will need the involvement of a certain number of workers ranging from unskilled labors to equipment drivers to foremen/engineers. Thus, the number of workers will be determined for each project activity. An estimated number of 6 workers (on average) will be designated for each maintenance activity (4 for application and 2 for safety). Furthermore, the project site will not include any facilities to be installed on-site. The usage of material and equipment for this project will be limited only for the duration of maintenance works.

# 4. DESCRIPTION OF THE ENVIRONMENT AND SOCIAL CONTEXT

To properly assess the potential impacts of the road routine maintenance activities, an environmental and socioeconomic baseline needs to be developed. The baseline will also play a prominent role in developing and implementing mitigation and monitoring plans. This section presents a description of the baseline information. The description of the baseline conditions was based on literature review within Rachaya Caza and is divided into three sections covering the physical, biological and socioeconomic environment.

# 4.1 Physical Environment

### 4.1.1 Topography

The District of Rachaya is located in the Bekaa Governorate in the southeast of the Bekaa Valley. It is located about 100 km southeast of Beirut. The lands of the district are mostly mountainous with some flat plains extending the Bekaa plain between the villages of Bire, Mhaydthe, Rafid and Khirbet Rouha. The second highest peak in Lebanon, Mount Hermon/Jabal El Cheikh, is located in that district at 2,800 m a.s.l (UNDP/GEF/MoE, 2016). The topographic map representing this Caza is provided in Annex 1.

### 4.1.2 Geology

The geological formation within the Caza of Rachaya are presented in Annex 2. Based on the geological map, the main geological formation within the study belong to the following:

- Keserouan Limestone (J4): Crystalline, grey with brownish tint in colour, highly fissured dolomitic LIMESTONE with white veins of quartz. Variable grain size from fine to coarse depending on the degree of diagenesis. Chemically deposited. Saccaroidal texture. High content of algae showing drop-like patches on fracture surfaces. Some silicified corals.
- Bhannes Volcanics or Equivalent (J5): Volcanics: Black BASALT or pillow lava, not vesicular. Equivalent: Bluish clastic LIMESTONE, weathers to creamish, usually intercalated with soft bluish shale (0.5 to > 1 m thick).
- Bikfaya Limestone (J6)-Salima Limestone (J7): these formations belongs to the Jurassic geological period. It is a very variable sequence of brown-yellow ferruginous oolitic limestones, often burrowed and cross bedded, that alternate with brown marls. The unit is mainly fairly thin bedded (although some massive units occur, especially at the top) and a relatively recessive topography occurs. Thickness varies from zero-few meters to 150 m.
- Quaternary (Basalts: Bj,Bp): Volcanics: Black BASALT or pillow lava, not vesicular
- Chouf Sandstone (C1): this formation belongs to the Cretaceous period. It is an often ferruginous brown to white sandstone with associated clays, shales and lignites. Some of the darker layers contain woody or coaly fragments, often with pyrite, marcasite and amber. Locally, the Chouf Sandstone contains basaltic volcanics and reddish clayey beds which appear to be weathered volcanic tuffs. The Chouf Sandstone is very variable in thickness, ranging from a few metres to 300 m thick and in places showing rapid lateral changes.
- Abey Formation (C2) of the Lower Aptian age: this formation belongs to the Cretaceous period. It consists of a mixture of clay, sand and calcareous material in varying proportions forming clay, sandy clay, marl, marly limestone etc. The calcareous material may be slightly to moderately indurated. Where marl prevails its fresh colour is bluish, weathering to creamish brown. The entire Abey Formation is around 125 m thick at the type section.

- Hammana Formation (C3) of Albian age: Green MARL (containing glauconite) intercalated with thick layers of marly LIMESTONE forming cliffs 3 4 m in height. Thin sand layers in the lower part of the formation may be present. Its thickness is 150 m.
- Sannine Limestone, of Cenemonain age unit (C4); this unit is divided into three subunits namely:
- Dolomitic Limestone (C4a): this formation is characterized by geodes of different sizes filled or voided and a thickness of about 300 meters. Within this unit Ammonites and fish fossils were found.
- Bluish marl and shale (C4b): this formation contains crystals of quartz, chert nodules and bands form. The thickness of this unit is in the range of 80-100 meter
- Limestone and dolomitic limestone (C4c): The Limestone of this unit is highly karstifie. The color of this formation is white to brown, and its thickness is about 300 meter.
- White marl and marl-limestones (C6) of Senonian and Base of Eocene: Cretaceous and lower Tertiary sediments indistinguishable lithologically; stiff bluish plastic Marl with glauconite, interbedded with chalky marly Limestone and nodules of black chert. This formation has a thickness that ranges from 400 m to 150 m and is rich in foraminifera fossils.
- Lower Eocene (e2a): Bluish MARL, weathers to grey marl
- Middle Eocene (e2b): Massive LIMESTONE with concretions of chert, or chert nodules and bands.
- ncg: coarse torrential pudding
- Pleistocene (Q) (qta): Belongs to the quaternary geological unit. It is composed of loose Eolian and cemented sands. Residual soil including Terra Rosa are also found in this formation. In addition, this geological unit is composed of loose alluvium, unconsolidated soil and sediments.

### 4.1.3 Hydrogeology

Compared to West Bekaa and Zahle Cazas in the Bekaa Governorate, water resources in the Caza of Rachaya are limited. Many rivers have been identified along and near the proposed primary road PRI 052. Different rivers also pass along a secondary road. The Caza hosts Aaiha spring in the village of Aaiha which is the site of the "fountain of the Hasbani", a temporary wetland and is at around 1.96 Km from a secondary road. The Caza of Rachaya is at around 10.4 Km away from Qaraoun Reservoir and at around 11.3 Km away from Ammiq wetlands, both located in the West Bekaa Caza. The Qaraoun reservoir is at around 2.45 Km from a secondary road and the Ammiq wetlands are at around 13.44 Km away from road PRI 052. A map showing the major rivers and streams along with the springs in Rachaya Caza is presented in Annex 3.

### 4.1.4 Climate and Meteorology

Figure 1 of Annex 4 presents the averages temperatures and precipitation registered at Rachaya Al Wadi during each month of the last 30 years. It shows that the lowest average temperature, which was 2°C was registered in January and February, while August had registered the highest average temperatures of 27°C. In Rachaya Al Wadi, most rain events fall in the winter during the month of February and December (101 mm of precipitations). However, the driest month is July and August, with 1 mm of rain (Meteoblue website, 2022).

Figure 2 of Annex 4 shows the wind rose for Rachaya Al Wadi representing how annual wind speed and direction are distributed. The wind rose indicates that the wind direction with the highest frequency within the village is from South-West (SW) to North-East (NE) with a speed of greater than 5 km/h occurring most of the times (799 h/year) (Meteoblue website, 2022).

Additional data on climate in the caza was obtained from the Lebanese Agriculture Research Institute (LARI) from its station in the village of Machghara that is located at the altitude 1,022 meters a.sl. This data represents the average temperatures and average precipitation of the year 2017 (Annex 4, Figure 3).

As for the wind data, wind speed and direction data were also obtained from LARI from its nearest station in El Khyem's that is located at the altitude 1,022 meters a.sl. Annex 4 – Table 1 represents the average monthly and annual wind speed and direction for the year of 2018.

### 4.1.5 Air Quality

In 2018, a study (Abdallah et al., 2018) used the National Air Quality Monitoring Network (AQMN) data of 2014, as well as data from a long-term monitoring campaign, to assess an air quality modelling system. The study simulated air quality over Lebanon and Greater Beirut for key gas pollutants including Nitrogen Dioxide (NO<sub>2</sub>) and Particulate Matter (PM). At the time of the study, the AQMN that was installed and operated by the MoE consisted of five stations, four of which were used in the study, including two urban stations in Beirut (one at the Beirut Pine Forest and the other at the Lebanese University campus in Hadath). The long-term monitoring campaign was conducted simultaneously by the University of Saint Joseph at an urban site within Beirut City at the Beirut Pine Forest, and at a suburban location outside Beirut namely the university campus in Mansourieh. The results for Lebanon simulation for NO<sub>2</sub> and PM<sub>10</sub> are shown in Annex 5. The modelled annual concentration map showed that NO<sub>2</sub> annual concentration at Rachaya Caza is around 4  $\mu$ g/m<sup>3</sup> (below the WHO recommended value of 20  $\mu$ g/m<sup>3</sup> limit) (Abdallah et al., 2018).

### 4.1.6 Land Use/Land Cover

The Caza of Rachaya is mainly covered with agriculture areas, forests and rangelands. Cultivated areas are mainly dominated by mixed rain fed irrigation and irrigated agriculture lands. Moreover, the Caza hosts 75% of rangelands (UNDP/GEF/MoE, 2016). The Caza also includes animals that are raised for livestock production such as goats and sheep (Spatial Economic Development Plan, 2017). Annex 6 represents the Land Use/Land Cover (LU/LC) map of Rachaya Caza where nonproductive natural terrain with little or no vegetation, woods and agriculture areas dominate.

# 4.2 Biological Environment

### 4.2.1 Flora

The natural green cover of the Caza of Rachaya is composed of degraded forests and other wooded lands existing in isolated pockets. Moreover, reforestation and afforestation campaigns of pine and cedar were also conducted in the Caza and aiming at forming the cedar bio-corridor between Rachaya and Hasbaya (Spatial Economic Development Plan, 2017). In addition, the Caza comprises the Mount Hermon or Jabal Al Sheikh known for its important biodiversity and wild plants as it is a Key Biodiversity area and an Important Plant Area and is at around 4 Km away from a secondary road. Between 2011 and 2014, 221 phanerogams were reported at altitudes of 1,100 to 2,800 m and among these plants 24 were endemic to Lebanon and Syria and 115 taxa were recorded for the first time (UNDP/UNHCR/UNICEF/MoE, 2021). Some of the various narrow endemic species are as folows: *Astragalus coluteoides* Willd. (Bladder-Senna Milk Vetch), *Astragalus hermoneus* Boiss and Astragalus angustifolius Lam. subsp. angustifolius (Hermon Milk Vetch), *Ferulago frigida* Boiss. *(*Mountain Ferulago), *Galium incanum* subsp. *antilibanoticum* Ehrend.( Hoary Bedstraw), *Hypericum libanoticum* N. Robson (Lebanon Saint John's-Wort), *Prangos asperula* Boiss. (Rough Prangos), *Salvia* 

pinardii Boiss. (Pinard's Sage), Salvia rubifolia Boiss. (Bramble-Leaved Sage), Scutellaria utriculata Labill. (Bladder Skullcap) (Baydoun S. and Arnold N., 2017).

### 4.2.2 Fauna

The fauna in the Rachaya Caza includes wild animals that are common and are also present mainly in the forests and the surrounding natural areas such as in Mount Hermon. Among the wild mammals several species are threatened of extinction such as the striped hyena (*Hyaena hyaena syriaca*), the wild cats (*Felis sylvestris tristrami*) and the wolf (*Canis Lupus pallipes*). Moreover, migrating birds, including rare eagles rest in these areas (Lebanon Traveler, 2021).

### 4.2.3 Ecologically Sensitive Areas

The District of Rachaya comprises the Mount Hermon area that was declared in 1994 as an Important Bird Area (IBA) by BirdLife International and is also a Key Biodiversity Area due to its richness in Biodiversity and an Important Plant Area (UNDP/UNHCR/UNICEF/MoE, 2021). Moreover, the municipality of Rachaya Al Wadi that is considered the capital of the Caza has planned to establish the Rachaya Nature Reserve in collaboration with the MoE and Al Shouf Biosphere Reserve and the Mount Hermon was declared as a Nature Reserve in virtue of Law 202/2020 and as mentioned before, it is at around 4 Km away from a secondary road (Annex 3).

# 4.3 Socio Economic Environment

### 4.3.1 Demographic Profile

The Caza of Rachaya which is part of the Bekaa Governorate has 33,800 inhabitants (including Syrian and Palestinian refugees living within communities) (CAS, 2020) and this is considered the lowest population share (8%) within this governorate with respect to other Cazas (IDAL, 2017). The average household size in the Caza is 3.4 compared to the overall average household size of 3.8 individuals (CAS, 2019). Moreover, the unemployment rate in Rachaya Caza is estimated at 12.7% compared to the national average 11.4% (CAS, 2019) and the number of poor Lebanese in Rachaya Caza is 9,832. (OCHA, 2016). The elderly (seniors above the age of 65) comprise 12.9% of the total population in the caza compared with the country's national average of 11% (CAS, 2019).

According to the Syria Refugee response in Lebanon (UNHCR, 2021), the total number of registered Syrian refugees in Rachaya Caza as of 31/10/2021 is 6,884. Moreover, there are around 188 Palestinian refugees in the Caza living within communities and there are no Palestinian camps (OCHA, 2016). The Caza of Rachaya also hosts Syrian informal tented settlements which one of them is at around 2.54 Km away from road PRI 052 while some others are at proximity of a secondary road and others located along that secondary road (Habib R., 2019) (Annex 7).

### 4.3.2 Economic Activities and Infrastructure

The economy in Rachaya caza is based on agriculture. The Caza is known for its high-quality olives and olive oil, exquisite grape molasses and excellent honey production. In addition, villages in the caza are specialized in honey production, especially in the capital of Rachaya caza, Rachaya el Wadi. Rachaya is considered the leading Caza in the Beqaa Governorate in terms of beekeeping with over 3,680 beehives. The total yield of honey in the Caza is around 28,727 kg which is equal to 537,202 dollars. Besides honey, beekeeping also produces several products such as wax, honey soaps and honey based medicines (UNDP/GEF/MoE, 2016).

As for the industrial sector in Rachaya Caza, the Caza has the lowest share out of the three Cazas in the Beqaa Governorate. There are about 47 registered businesses and companies that have more

than five employees in the Caza. These industries include olive oil presses, grape molasses and stone cutting factories (UNDP/GEF/MoE, 2016).

Among the 25,800 individuals aged more than 15 years old and living in primary dwellings around 10,800 belong to the labour force (9,400 employed and 1,400 unemployed) and 15,100 were outside the labour force.

The main source of drinking water in Rachaya is the non-piped water supply with 60.9% connectivity lower than the connectivity at the national level which is 76.9%. Drinking water was in the form of piped supplies connected directly to 38.6% of households while 0.4% of residencies have no drinking water supply. As for the public electricity network, it was common in the caza with 100% connectivity. Furthermore, 82.1% of dwellings rely on a private electricity source or owning a private generator (CAS, 2020).

### 4.3.3 Education Services

In Rachaya Caza there are 27 schools, 20 of which are public and 7 are private schools. These schools host approximately a total of 6,000 students. Dahr El Ahmar and Rachaya have the highest share of schools in the Caza. Dahr El Ahmar has a total of five schools, one public and four private while Rachaya has four schools, three public and one private (UNDP/GEF/MoE, 2016). Some of these schools are Wadi Al Azhar High School and Jeb Farah Public School, Bire Public School, School of Al Ghad Al Moshrek, Al Rafid Elementary Public School and Rawafid Public School. The branch 6 of the Faculty of Economics and Business Administration at the Lebanese University, the Modern University for Business & Science and Rachaya Technical Institute are located in this Caza (Annex 3). Rachaya Technical institute is at around 244 meters away from a secondary road, Modern University for Business and Science (MUBS) is at around 1.93 Km away from a secondary road and the Lebanese University Faculty of Business is at around 2 km from a secondary road. However, no educational centers are at proximity of road PRI 052.

Rachaya caza had one of the highest illiteracy rates among residents aged 10 years and above. The illiteracy rate in Rachaya Caza is 11% higher than the national level which is 7.4%. Illiteracy is concentrated at high age groups (65+ years) with 42.2% mainly among women (59.3%) while the rate for the men is 25.2% (CAS, 2020).

### 4.3.4 Health Services

The Caza of Rachaya includes the Governmental Hospital of Rachaya and Bahmad and El Fakih Hospital in Daher El Ahmar (Annex 3). In addition, the residents of Rachaya Caza have access to nearby private hospitals in the Bekaa. The residents of Rachaya Caza who benefit from at least one type of health insurance make 51.2%. Health coverage for woman is 50.8% while it is almost at the same rate at 51.6% for men in this region. These numbers show that health coverage in Rachaya Caza is lower than the national level for woman and men with respectively 56.2% and 54.9%. The army and the Internal Security Forces are found to be the main source of health coverage in this region (CAS, 2020). Rachaya Governmental Hospital is at around 270 meters from a secondary road and Bahmad and Al Fakih Hospital is at around 780 meters away from a secondary road. However, none of the health centers are near road PRI 052.

### 4.3.5 Cultural Heritage

The Caza of Rachaya include several monuments and natural attractions. These monuments include several heritage houses, remains of grape pressers and remains of several Citadels and temples such as Ain Hirsha Roman Temple and Akbeh Roman Temple. As for the natural attractions, these

comprise of several caves and springs (MoT, 2011) (Annex 3). Moreover, Rachaya village hosts the Rachaya Citadel or Citadel of Independence, a touristic site that was built as a palace by the Shihab family in the 18th century and was used by the French Mandate. In addition, the village is known for its famous old souk (Pbvliban website, 2021). The old souk is present along a secondary road. The Citadel of Independence is at around 140 meters away from a secondary road. The Akbeh Roman Temple is at around 250 meters away from a secondary road while Ain Hirsha Roman Temple is at around 1.04 Km away from a secondary road. However, none of the present cultural attractions are present near road PRI 052.

### 4.3.6 Road Sensitive Receptors

The main sensitive receptors within the Rachaya Caza include Aaiha spring located in the village of Aaiha located at around 1.96 Km from a secondary road. The ecologically sensitive areas comprise the Mount Hermon area that was declared as an Important Bird Area (IBA) by BirdLife International and is also a Key Biodiversity Area and an Important Plant Area and the protected area under the name of Mount Hermon Nature Reserve. The mount Hermon is at around 4 Km away from a secondary road. The Caza of Rachaya also hosts Syrian informal tented settlements which one of them is at around 2.54 Km away from road PRI 052 while some others are at proximity of a secondary road and others located on that secondary road. As for the education services, Rachaya Technical institute is at around 244 meters away from a secondary road. Modern University for Business and Science (MUBS) is at around 1.93 Km away from a secondary road and the Lebanese University Faculty of Business is at around 2 km from a secondary road. However, no educational centers are at proximity of road PRI 052. The health services in Rachaya include the Rachaya Governmental Hospital that is at around 270 meters from a secondary road and Bahmad and Al Fakih Hospital that is at around 780 Meters away from a secondary road. However, none of the health centers are near road PRI 052.

Moreover, there are four archaeological sites that are identified in the Caza along with additional old ruins and monuments. The old souk is present along a secondary road. The Citadel of Independence is at around 140 meters away from a secondary road. The Akbeh Roman Temple is at around 250 meters away from a secondary road while Ain Hirsha Roman Temple is at around 1.04 Km away from a secondary road. However, none of the present cultural attractions are present near road PRI 052. A map of all these receptors can be found in Annex 3.

# 5. ENVIRONMENTAL AND SOCIAL IMPACT ANALYSIS AND MITIGATION

This section analyzes the potential anticipated positive and negative environmental and social impacts associated with the maintenance activities to be executed in Rachaya Caza and proposes measures for their mitigation.

# 5.1 Assessment Methodology

The evaluation of potential environmental and social impacts were based on relevant scientific evidence, literature review and the professional judgment of the Consultant. The impact assessment approach that was applied is as follows:

- Identification of project-related activities (during both phases) and environmental aspects;
- Determination of potential impacts on the natural and man-made environment that might arise from these activities;
- Assessment and evaluation of potential impacts based on the criteria set out in the Environmental and Social Management Framework of the project. As such, impacts will be weighted on the scale of P, 2P, O, N, 2N to signify Positive, strongly Positive, Neutral, Negative, and Strongly Negative impacts respectively.

Due to the fact that the location of the maintenance activities will not be defined until execution of the works commence, the impact rating will be based on the presence of the defined sensitive receptors for that impact.

# 5.2 Potential Positive Impacts during Maintenance

The maintenance of roads in Rachaya Caza is considered as an economic opportunity for the selected contractor and their subcontractors. Local businesses may benefit from maintenance activities through selling raw materials, equipment, machinery and goods and the project will create jobs and could hire labors from the local community (Lebanese and Syrian). For example, small shops may potentially benefit from the maintenance activities as workers will buy food and drinks from these small shops. In addition, local garages will benefit from increased business in vehicle and equipment maintenance and residents will benefit from the rent fees of the offices and residences as well as vehicle and equipment parking area. The potential influx of workers will also increase economic activity in the area as they will likely purchase their daily requirements from the surrounding shops. This will have a ripple effect within the communities where the roads will be maintained. This impact is, however, temporary and jobs will be discontinued as soon as maintenance works are complete.

As such this impact on economic activity in the region is considered as a positive impact (P).

# 5.3 Impacts and Mitigation during Maintenance Activities

Table 5-1 presents the general positive and negative impacts that might arise from all maintenance activities during the execution of works.

Receptor	Activity Generating Impacts	Impact Description	Rating	Mitigation Measure		
	Environmental					
Air, nearby communities and workers	Removal of all vegetation, surface debris and scattered stones and rocks within the limits of working area Cleaning of waterways, hydraulic structures, drainage pipes, and box culverts Removal of damaged galvanized steel guardrail and replacing it by new ones Shallow patching works including milling and re-instating wearing asphalt course, full asphalt removal and repair with maintaining base course layer and applying one layer of asphalt binder course and one layer of asphalt wearing course Deep patching works including excavation maintaining base course and asphalt binder course and asphalt wearing courses Milling and overlay for sunken but stable trench	Air pollution from emissions of machinery, trucks or open burning activities Potential impact on: Informal settlements at proximity of a secondary road Informal settlement along a secondary road Rachaya Technical institute at around 244 meters away from a secondary road Rachaya Governmental Hospital at around 270 meters from a secondary road Bahmad and Al Fakih Hospital at around 780 Meters away from a secondary road The old souk along a secondary road	N	Prepare and abide by <b>Pollution Prevention Plan</b> that includes: <b>Atmospheric Emissions and Dust Management</b> <b>Provisions (Annex 8)</b> Water the ground when extremely windy Mix material in an enclosed space Cover material when transporting Prepare and abide by Emergency Preparedness and Response Plan (Annex 8) <b>Specific Measures Near Sensitive Receptors (Refer to Annex 3)</b> Speed limit for project vehicles and machinery		
	Removal and reinstatement of damaged trench.	140 meters away from a secondary road Akbeh Roman Temple is at around 250 meters away from a secondary road Ain Hirsha Roman Temple at around 1.04 Km away from a secondary road Near densely populated urban areas		within working areas shall not exceed 20 Km/h Ensure optimal traffic routes. Use wet suppression in the dry season, where unpaved roads, the working strip, raw material stockpiles are located <200 m from settlements		
Air, nearby communities		Refer to Annex 3 Dust pollution from maintenance and excavation activities Potential impact on:	N			

#### Table 5-1: Environmental and Social Impacts during Maintenance Activities

Receptor	Activity Generating Impacts	Impact Description	Rating	Mitigation Measure
		Informal settlements at proximity of a secondary road		
		Informal settlement along a secondary road		
		Rachaya Technical institute at around 244 meters away from a secondary road		
		Rachaya Governmental Hospital at around 270 meters from a secondary road		
		Bahmad and Al Fakih Hospital at around 780 meters away from a secondary road		
		The old souk along a secondary road The Citadel of Independence at around 140 meters away from a secondary road		
		Akbeh Roman Temple is at around 250 meters away from a secondary road		
		Ain Hirsha Roman Temple at around 1.04 m away from a secondary road		
		Near densely populated urban areas Refer to Annex 3		
Nearby communities and		Noise pollution a result of transportation or delivery of raw materials, trucks movement, concrete mixing, drilling, construction and operation of heavy vehicle movement such as excavators	N	Maintenance of vehicles and machinery Excavation and any other noisy activity only to be conducted during working hours In the case where it is absolutely necessary to conduct some activities outside the normal working hours (i.e. at night), prior approval of the concerned municipality and CDR will be obtained
workers		Potential impact on: Informal settlements at proximity of a		Set traffic speed limits Specific Measures Near Sensitive Receptors (Refer
		secondary road Informal settlement along a secondary road		to Annex 3) Verify drivers' behavior with respect to driving speed

Receptor	Activity Generating Impacts	Impact Description	Rating	Mitigation Measure
		Rachaya Technical institute at around 244 meters away from a secondary road		Plan vehicle routes to avoid settlements where possible
		Rachaya Governmental Hospital at around 270 meters from a secondary road		
		Bahmad and Al Fakih Hospital at around 780 Meters away from a secondary road		
		The old souk along a secondary road The Citadel of Independence at around 140 meters away from a secondary road		
		Akbeh Roman Temple is at around 250 meters away from a secondary road		
		Ain Hirsha Roman Temple at around 1.04 Km away from a secondary road		
		Near densely populated urban areas Refer to Annex 3		
Biodiversity and sensitive habitats		Disturbance of nearby areas and animal escape through noise and vibrations	N	
Water resources, soil, nearby communities	Removal of all vegetation, surface debris and scattered stones and rocks within the limits of working area Cleaning of waterways, hydraulic structures, drainage pipes, and box culverts Removal of damaged galvanized steel guardrail and replacing it by new ones Shallow patching works including milling and re-instating wearing asphalt course, full asphalt removal and repair with maintaining base course layer and applying one layer of	Contamination of surface water and pollution of ground water from improper disposal of wastewater from workers and of wash water coming from cleaning of machines and equipment Potential impact on: Rivers have been identified along and near the proposed primary road PRI 052 Rivers passing along a secondary road Refer to Annex 3	N	Prepare and abide by Pollution Prevention Plan that includes: Effluent Management Provisions Rainwater run-off Management Provisions (Annex 8) Prepare and abide by Emergency Preparedness and Response Plan (Annex 8) Specific Measures Near Sensitive Receptors (Refer to Annex 3) On-site concrete pouring shall be done in a way to avoid leaching to nearby water bodies.
	asphalt binder course and one layer of asphalt wearing course			Onsite mixing of concrete shall be performed at least 40 meters away from nearby water bodies

Receptor	Activity Generating Impacts	Impact Description	Rating	Mitigation Measure
	Deep patching works including excavation maintaining base course and asphalt binder course and asphalt wearing courses			Prohibit the disposal of excess concrete mix into the environment or near water bodies
	Milling and overlay for sunken but stable trench			
	Removal and reinstatement of damaged trench.			
	Cast in situ reinforced concrete for repair box culverts, headwalls and wingwalls, concrete channels, safety barriers, retaining walls and cover channels			
	Plain concrete patching for deteriorated concrete in culverts, channels, walls and safety barriers			
	Removal of all vegetation, surface debris and scattered stones and rocks within the limits of working area	Water pollution due to accidental spill of oils and chemicals from trucks and from transportation of chemicals and	N	Prepare and abide by a <b>Spill Prevention and</b> Management Plan under Pollution Prevention Plan (Annex 8)
Water resources, soil, nearby	Cleaning of waterways, hydraulic structures, drainage pipes, and box culverts	oils Potential impact on:		Minimize soil exposure time Minimize the use of chemicals
communities	Removal of damaged galvanized steel guardrail and replacing it by new ones	Rivers have been identified along and near the proposed primary road PRI 052		Regular maintenance of vehicles Prepare and abide by <b>Waste Management Plan</b>
	Shallow patching works including milling and re-instating wearing asphalt course, full	Rivers passing along a secondary road Refer to Annex 3		and Hazardous Materials Management Plan (Annex 8) Prepare and abide by Emergency Preparedness
	asphalt removal and repair with maintaining base course layer and applying one layer of asphalt binder course and one layer of asphalt wearing course	Improper disposal of cut volume may cause contamination of water bodies in rainy weather	N	and Response Plan (Annex 8) Specific Measures Near Sensitive Receptors (Refer
Water resources	Deep patching works including excavation maintaining base course and asphalt binder course and asphalt wearing courses	Potential impact on: Rivers have been identified along and near the proposed primary road PRI 052		to Annex 3) Fuel, oil or hazardous materials required to be temporarily stored onsite shall be stored within
	Milling and overlay for sunken but stable trench	Rivers passing along a secondary road Refer to Annex 3		secondary containment located further than 100m from a watercourse or water body

Receptor	Activity Generating Impacts	Impact Description	Rating	Mitigation Measure
	Removal and reinstatement of damaged trench.			Fuel and hazardous chemical storage areas shall not be allowed within 30m of a minor watercourse, within 100m of a major watercourse, or where there is the potential for spilled fuel to enter groundwater Keep the area free of litter and garbage and prevent random disposal of waste Specific locations shall be designated for consuming food and snacks away from sensitive receptors.
Water resources, soil, subsoil and land	Removal of all vegetation, surface debris and scattered stones and rocks within the limits of working area Cleaning of waterways, hydraulic structures, drainage pipes, and box culverts Removal of damaged galvanized steel guardrail and replacing it by new ones Shallow patching works including milling and re-instating wearing asphalt course, full asphalt removal and repair with maintaining base course layer and applying one layer of asphalt binder course and one layer of asphalt	Contamination of soil and surface water bodies from the improper disposal of solid waste generated from workers and the used materials, construction waste from excavation and drilling activities Potential impact on: Rivers have been identified along and near the proposed primary road PRI 052 Rivers passing along a secondary road Refer to Annex 3	Ν	Prepare and abide by Waste Management Plan (Annex 8) Reuse or recycle the generated waste whenever possible Prepare and abide by Emergency Preparedness and Response Plan (Annex 8) Specific Measures Near Sensitive Receptors (Refer to Annex 3) Waste bins shall be located at a distance of over 100 m from any natural sensitive area or water bodies and over 500 m from any socioeconomic sensitive area
Energy resources	wearing course Deep patching works including excavation maintaining base course and asphalt binder course and asphalt wearing courses Milling and overlay for sunken but stable trench Removal and reinstatement of damaged	High consumption rates of electricity, fossil fuel, etc. contributing to overconsumption and depletion of fuel	N	Maintenance of the generators and trucks Light in the site offices shut down during the night Construction workers must be trained and provided with awareness sheets on efficient energy use Machinery and equipment must be turned off when not in use
Water resources	trench.	High consumption rates of water for construction related activities	Ν	Use water in the most efficient way and reduce wastage

Receptor	Activity Generating Impacts	Impact Description	Rating	Mitigation Measure
Water resources, soil, nearby communities	Cast in situ reinforced concrete for repair box culverts, headwalls and wingwalls, concrete channels, safety barriers, retaining walls and cover channels Plain concrete patching for deteriorated concrete in culverts, channels, walls and safety barriers	Reduction in overall ground and surface water quality due to improper disposal of construction waste	N	Regular site inspection to detect water leakages Whenever possible, use dry-cleaning instead wet cleaning Training and awareness should be raised to workers concerning water usage best practices and water conservation Proper disposal of construction waste
Water resources, soil, subsoil and land		Depletion of natural resources due to the unsustainable extraction of borrowing material (sand, aggregates, )	N	Ensure that the borrow material are extracted from legal sites Avoid agricultural lands to extract borrowing material
Biodiversity and sensitive habitats	Removal of all vegetation, surface debris and scattered stones and rocks within the limits of working area Cleaning of waterways, hydraulic structures, drainage pipes, and box culverts Removal of damaged galvanized steel guardrail and replacing it by new ones Shallow patching works including milling and re-instating wearing asphalt course, full asphalt removal and repair with maintaining base course layer and applying one layer of asphalt binder course and one layer of asphalt wearing course Deep patching works including excavation maintaining base course and asphalt binder course and asphalt wearing courses Milling and overlay for sunken but stable trench Removal and reinstatement of damaged trench.	Potential damage of existing flora	Ν	Prepare and abide by <b>Pollution Prevention Plan</b> (Annex 8) In case of any tree removal, ensure that the contractor will get a permit from the MoA

Receptor	Activity Generating Impacts	Impact Description	Rating	Mitigation Measure			
	Social						
Local workers, socio-economic activities	Removal of all vegetation, surface debris and scattered stones and rocks within the limits of working area	Creation of job opportunities for local communities	Р	Workers are paid their wages in full and on time			
Nearby communities, socio-economic activities	Cleaning of waterways, hydraulic structures, drainage pipes, and box culverts Removal of damaged galvanized steel guardrail and replacing it by new ones Shallow patching works including milling and	Local garages will benefit from the equipment oil maintenance and residents will benefit from the rent fees of the offices and the equipment parking area.	Р				
Shop owners/renters	re-instating wearing asphalt course, full asphalt removal and repair with maintaining base course layer and applying one layer of asphalt binder course and one layer of asphalt	Small snack shops and coffee stations are expected to benefit from workers buying food and drinks	Р				
wearing course Deep patching works including excavation maintaining base course and asphalt binder course and asphalt wearing courses	wearing course Deep patching works including excavation maintaining base course and asphalt binder	Temporary potential Labor Influx	N	Priority hiring to qualified local community GRM for local communities (public notice including GRM to be posted at relevant municipalities and on project sign boards)			
Foreign Workers	trench Removal and reinstatement of damaged						
	Plain concrete patching for deteriorated concrete in culverts, channels, walls and safety barriers						
Shop owners/renters	Removal of all vegetation, surface debris and scattered stones and rocks within the limits of working area	Economic Activities and its effect on the livelihood of the shop owners	N	Install overpass structures from the road to the shops Maintain a passing corridor within the alignment to grant access to nearby properties			

Receptor	Activity Generating Impacts	Impact Description	Rating	Mitigation Measure
	Cleaning of waterways, hydraulic structures, drainage pipes, and box culverts			Ensure that access to small snack and coffee stations is not blocked by installing wooden boards
	Removal of damaged galvanized steel guardrail and replacing it by new ones			where necessary Inform the shops' owners ahead of time about
	Shallow patching works including milling and re-instating wearing asphalt course, full asphalt removal and repair with maintaining base course layer and applying one layer of asphalt binder course and one layer of asphalt wearing course Deep patching works including excavation maintaining base course and asphalt binder course and asphalt wearing courses			maintenance date and coordinate with relevant municipalities Regularly inform road users and local communities in relation to changed traffic conditions or access Proper installation of sign boards in culturally appropriate languages that are clear and understandable to the public Timely completion of the maintenance activities Ensure access to external GRM (public notice
	Milling and overlay for sunken but stable			including GRM to be posted at relevant municipalities and on project sign boards)
	trench Removal and reinstatement of damaged trench.			Prepare and abide by Traffic Management Plan (Annex 8)
Foreign workers influx	Removal of all vegetation, surface debris and scattered stones and rocks within the limits of working area Cleaning of waterways, hydraulic structures, drainage pipes, and box culverts Removal of damaged galvanized steel	Discrimination from the local community against the potential influx of foreign workers	N	Prevent discrimination at the workplace Conduct awareness campaigns for the local community regarding foreign workers influx Inform the local community that worker will sign code of conduct before starting the work GRM for local communities and all relevant stakeholders
Locals and foreign, skilled and unskilled)	guardrail and replacing it by new ones Shallow patching works including milling and re-instating wearing asphalt course, full asphalt removal and repair with maintaining base course layer and applying one layer of	Possible unequal wage benefits between local and foreign workers	N	Ensure that all workers (locals and foreign, skilled and unskilled) shall be compensated and are contracted equally as per the scale of market price rates, have equal contractual benefits and working conditions, and have access to internal GRM
Local and foreign children	asphalt binder course and one layer of asphalt wearing course	Possible recruitment of children who are under the legal age as workers on	2N	Daily registrations of workers and verification of their age to prevent child labor Abide by the National Labor Law

Receptor	Activity Generating Impacts	Impact Description	Rating	Mitigation Measure
	Deep patching works including excavation maintaining base course and asphalt binder course and asphalt wearing courses	the site, especially in the case of the day laborers		Ensure the contractor is aware of the penalties that Labor Law imposes in the case of child labor Oblige the contractor to strictly abide by the Labor
	Milling and overlay for sunken but stable trench			Law through the CDR tender documents that should include prohibition of child labor
	Removal and reinstatement of damaged trench.			
	Cast in situ reinforced concrete for repair box culverts, headwalls and wingwalls, concrete channels, safety barriers, retaining walls and cover channels			
	Plain concrete patching for deteriorated concrete in culverts, channels, walls and safety barriers			
	scattered stones and rocks within the limits of service	Disruption of local community to access services due to maintenance activities and temporal road closures	N	Prepare and abide by <b>Traffic Management Plan</b> (Annex 8) Traffic shall be secured via alternative routes to
	Cleaning of waterways, hydraulic structures, drainage pipes, and box culverts			reach relevant destinations in case the works imply the temporary closure of this road Inform the local community about the location of
	Removal of damaged galvanized steel guardrail and replacing it by new ones			detours, road blockages or diversions through public announcements and proper diversion
Nearby communities, socio-economic activities	Shallow patching works including milling and re-instating wearing asphalt course, full asphalt removal and repair with maintaining base course layer and applying one layer of asphalt binder course and one layer of asphalt wearing course			signage Ensure access to external GRM (public notice including GRM to be posted at relevant municipalities and on project sign boards)
	Deep patching works including excavation maintaining base course and asphalt binder course and asphalt wearing courses			
	Milling and overlay for sunken but stable trench			

Receptor	Activity Generating Impacts	Impact Description	Rating	Mitigation Measure
	Removal and reinstatement of damaged trench.			
	Removal of all vegetation, surface debris and scattered stones and rocks within the limits of working area Cleaning of waterways, hydraulic structures, drainage pipes, and box culverts Removal of damaged galvanized steel guardrail and replacing it by new ones Shallow patching works including milling and	Damage of existing infrastructure	Ν	Regular coordination with relevant municipalities Conducting trial pits Ensure access to external GRM (public notice including GRM to be posted at relevant municipalities and on project sign boards)
Existing infrastructure and nearby communities	re-instating wearing asphalt course, full asphalt removal and repair with maintaining base course layer and applying one layer of asphalt binder course and one layer of asphalt wearing course Deep patching works including excavation maintaining base course and asphalt binder course and asphalt wearing courses			
	Milling and overlay for sunken but stable trench Removal and reinstatement of damaged trench.			
Nearby communities	Cleaning of waterways, hydraulic structures, drainage pipes, and box culverts Removal of damaged galvanized steel guardrail and replacing it by new ones Shallow patching works including milling and re-instating wearing asphalt course, full asphalt removal and repair with maintaining base course layer and applying one layer of	Potential occurrence of gender-based violence and sexual exploitation and abuse incidents and all forms of GBV incidents Potential impact on: Informal settlements at proximity of a secondary road Informal settlement along a secondary road	Ν	Draft Codes of Conduct and the guidelines for a GBV and VAC Action Plan Conduct training sessions for workers on Sexual Exploitation and Abuse and/or Sexual Harassment All workers should understand, and sign codes of conduct written in their native language Respond to the reported incidents of sexual abuse exploitation as a matter of priority Regular training on gender-based aspects, internal and external GRM that includes an anonymous

Receptor	Activity Generating Impacts	Impact Description	Rating	Mitigation Measure
	asphalt binder course and one layer of asphalt wearing course			channel for protection of complainants' identity and confidentiality
	Deep patching works including excavation maintaining base course and asphalt binder course and asphalt wearing courses			Availability of a GRM with multiple channels to initiate a GBV complaint, which ensures confidential reporting with safe and ethical
	Milling and overlay for sunken but stable trench			documenting of GBV cases, including Sexual Exploitation and Abuse and Sexual Harassment
	Removal and reinstatement of damaged trench.			GRM will be sensitive to complaints related to SEA/SH grievances and ensure implementation of the necessary referral pathways
	Cast in situ reinforced concrete for repair box culverts, headwalls and wingwalls, concrete channels, safety barriers, retaining walls and cover channels			Ensure that there is a survivor centric approach for SEA/SH complaints and trained personnel handling these calls
Nearby	Plain concrete patching for deteriorated concrete in culverts, channels, walls and safety barriers	Slight increase in traffic due to the transport of construction materials or due to the material that may fall Potential Impact on: Near densely populated urban areas Informal settlements at proximity of a secondary road Informal settlement along a secondary road	Ν	Prepare and abide by <b>Traffic Management Plan</b> (Annex 8) Ensure traffic is not blocked during transportation Inform residents and place signs near the working areas in culturally appropriate languages and written in clear and understandable manner Ensure communities have access to GRM Cover transported material Abide by traffic regulations Operate well maintained vehicles
communities		Rachaya Technical institute at around 244 meters away from a secondary road		
		Rachaya Governmental Hospital at around 270 meters from a secondary road		
		Bahmad and Al Fakih Hospital at around 780 Meters away from a secondary road		
		The old souk along a secondary road The Citadel of Independence at around		

Receptor	Activity Generating Impacts	Impact Description	Rating	Mitigation Measure
		140 meters away from a secondary road.		
		Akbeh Roman Temple at around 250 meters away from a secondary road		
		Ain Hirsha Roman Temple at around 1.04 Km away from a secondary road		
		Refer to Annex 3		
		Traffic congestion in the town due to temporal road closure	N	
		Potential impact on:		
		Near densely populated urban areas		
		Rachaya Technical institute at around 244 meters away from a secondary road		
Needer		Rachaya Governmental Hospital at around 270 meters from a secondary road		
Nearby communities		Bahmad and Al Fakih Hospital at around 780 Meters away from a secondary road		
		The old souk along a secondary road The Citadel of Independence at around 140 meters away from a secondary road		
		Akbeh Roman Temple is at around 250 meters away from a secondary road		
		Ain Hirsha Roman Temple at around 1.04 Km away from a secondary road		
		Refer to Annex 3		
Nearby communities, socio-economic		Material falling from vehicles during transport may cause traffic accidents or congestion	N	
activities		Potential impact on:		

Receptor	Activity Generating Impacts	Impact Description	Rating	Mitigation Measure
		Near densely populated urban areas Rachaya Technical institute at around 244 meters away from a secondary road Rachaya Governmental Hospital at around 270 meters from a secondary road Bahmad and Al Fakih Hospital at around 780 Meters away from a secondary road The old souk along a secondary road The Citadel of Independence at around 140 meters away from a secondary road Akbeh Roman Temple is at around 250 meters away from a secondary road Ain Hirsha Roman Temple at around 1.04 Km away from a secondary road		
		Refer to Annex 3		
Workers	Thermoplastic reflectorized road paint lines including surface preparation and removal of existing paint lines Thermoplastic reflectorized special road marking including speed limit marking, Bituminous speed humps Rumble strips	Health and Safety Accident and injuries to workers and public because of maintenance activities	2N	Develop a site-specific <b>Public Health and Safety</b> <b>Plan and Occupational Health and Safety (Annex</b> <b>8)</b>
Nearby communities	Cleaning of waterways, hydraulic structures, drainage pipes, and box culverts Removal of damaged galvanized steel guardrail and replacing it by new ones Shallow patching works including milling and re-instating wearing asphalt course, full asphalt removal and repair with maintaining	Dust generation and noise may cause health related problems for workers and disturbance to residents Potential impact on: Near densely populated urban areas	N	

Receptor	Activity Generating Impacts	Impact Description	Rating	Mitigation Measure
	<ul> <li>base course layer and applying one layer of asphalt binder course and one layer of asphalt wearing course</li> <li>Deep patching works including excavation maintaining base course and asphalt binder course and asphalt wearing courses</li> <li>Milling and overlay for sunken but stable trench</li> <li>Removal and reinstatement of damaged trench.</li> <li>Cast in situ reinforced concrete for repair box culverts, headwalls and wingwalls, concrete channels, safety barriers, retaining walls and cover channels</li> <li>Plain concrete patching for deteriorated concrete in culverts, channels, walls and safety barriers</li> </ul>	Rachaya Technical institute at around 244 meters away from a secondary road Rachaya Governmental Hospital at around 270 meters from a secondary road Bahmad and Al Fakih Hospital at around 780 Meters away from a secondary road Visitors of the old souk along a secondary road and visitors of the Citadel of Independence at around 140 meters away from a secondary road Refer to Annex 3		

# 6. ENVIRONMENTAL AND SOCIAL MONITORING PLAN

## 6.1 Monitoring Plan

Continuous monitoring during the implementation of the maintenance activities will be required to ensure the effectiveness of the proposed mitigation measures. The plan includes a list of indicators to monitor, responsibility of monitoring, schedule and location of monitoring activities, monitoring methods and the estimated cost.

Through sound environmental and social management and implementation of a monitoring plan, the maintenance activities in Rachaya Caza will avoid incurring the major adverse impacts. The aims of the monitoring plan are:

- Verify the environmental and social impacts predicted in the ESMP study;
- Determine project compliance with national and international requirements and standards;
- Monitor the performance of the project and the effectiveness of mitigation measures;
- Take remedial action if unexpected problems and unanticipated impacts arise.

Environmental monitoring activities/indicators during the execution of the maintenance activities are included in Table 6-1.

Impact	Monitoring Indicators	Frequency / Duration	Location	Methods	Estimated Cost	
		Environmental	1			
Air pollution (Dust /GHG Emissions)	Total Suspended Particles (TSP), PM10, PM2.5 (wherever feasible), SOx, NOx and CO	Weekly and during activities that generates significant amount of air pollutants	Throughout the project area near sensitive receptors	Visual observation of dust dispersion (scale and direction) and 1-hr and 24-hr measurements when significant amount of air pollutants are generated	\$1,500/event	
Noise Pollution and Light	Leq, Lmin and Lmax	Weekly and during activities generating significant noise levels	Throughout the project area near sensitive receptors	Single sample per location (average 1hr reading- 15minintervals) during morning (7-8am), evening (1- 2pm) and night (4-5pm)	\$300 (cost of noise monitoring machine)	
Contamination of surface water bodies and soil from the generated domestic wastewater from workers and liquid waste from maintenance activities	Check for leakages in the connections between the porta cabin toilets and the existing network or polyethylene tank Check the discharge endpoint of the pumped wastewater from the polyethylene tank Effluent from construction activities (Concrete mixing, dust minimizing, washing of equipment)	Weekly	Throughout the project area and at the porta cabin toilet sites	Visual inspection	-	
Contamination of surface water bodies and soil from the generated solid waste	Ensure active solid waste management plan Construction and demolition waste Waste of the workers on site	Weekly	Collection points present on sites and near Important Bird and plant areas	Visual inspection	-	
Reduction in overall surface water and soil quality Accidental Releases	Ensure active spill prevention and management plan Chemicals, oils and fuel spill incidents	Weekly	Active maintenance locations	Visual inspection	-	

#### Table 6-1: Environmental and Social Monitoring Plan during Maintenance Activities

Impact	Monitoring Indicators	Frequency / Duration	Location	Methods	Estimated Cost
Depletion of non- renewable energy resources	Inspection of the quantities and types of the used fuel and oils	Weekly	Fuel and oils purchase bills	Visual inspection	-
Depletion of water resources	Inspection of water quantities Monitoring the different drilling and construction activities Ensure active spill and accident prevention plan	Weekly	Water purchase bills	Visual inspection	-
Destruction of existing Land Resources	Check the infrastructure locations and that excavation works do not interfere with it	Weekly	In location where excavation and drilling is planned (mainly where new pavement is assigned)	Visual inspection	-
Tree and floral species disturbance near the site during maintenance activities	Site observation	Weekly	Around maintenance activities and near the Important Bird and plant areas		-
	•	Social			
Traffic congestion	Check traffic conditions during transportation of materials Ensure traffic is not blocked Ensure traffic is relocated properly Ensure all safety precautions are abided by	Daily	Throughout the project area	Visual inspection	-
Labor conditions	Proportion of Lebanese vs Syrian workers Worker's age GRM log Attendance sheets to GBV trainings	Weekly	Throughout the project area	Visual inspection	-

Impact	Monitoring Indicators	Frequency / Duration	Location	Methods	Estimated Cost
	Number of workers trained to SEA Number of workers who signed Code of Conduct				
Labor Influx	abor Influx Number of report Sexual abuse and exploitation incidents Number of inappropriate communication and language among the workers		Throughout the project area	Visual inspection	
		Health and Safety			
Accident and injuries to workers	Ensure signs are in place before works begin Visual inspections to ensure that all workers are wearing their PPEs Recorded injuries and accidents within the workers	Daily	At maintenance activity locations	Visual inspection Accidents records	-
Accident and injuries to the public	Ensure the installation of pedestrian and vehicular passages near residential areas Ensure road diversion and construction attention signs are in place before works begin Record injuries and accidents within passers-by Ensure the development of a site-specific Occupational and Public Health and Safety Plan and that the best practices are applied	Daily	At maintenance activity locations	Visual inspection Accidents records	-

## 6.2 Institutional Setup and Capacity Building

#### 6.2.1 Roles and Responsibilities

The project works will be executed on the main road network which is under the jurisdiction of the Ministry of Public Works and Transportation (MOPWT). In Lebanon, donor-funded road works projects are implemented by CDR upon the request of the Council of Ministers (CoM). Therefore, in the context of REP project, CDR (Road and Transport Department) will execute the project on behalf of the Government/MoPWT.

In order to achieve proper environmental and social management and monitoring, a clear, functional institutional structure will be defined along with the roles and responsibilities of each institution/personnel (refer to Figure 6-1). In fact, during the execution of works, the contractor would be the primary actor; ensuring compliance of works with the different items specified in the environmental and social management plan. Accordingly, the contractor will be supervised by several entities appointed by CDR. CDR will be responsible for constant monitoring of the maintenance works through weekly and/or monthly reports (sent by the contractor) and site visits, ensuring and enforcing mitigation measures.

- More specifically, roles and responsibilities will be defined for the following:
- CDR: Project Implementation Unit (PIU) dedicated to the project which includes social and environmental specialists
- Contractor: project director, project manager, site engineer, environmental expert, social expert, Occupational Health and Safety (OH&S) expert, Road Safety Expert, and Health, Safety and Environmental (HSE) officer
- Supervising Consultant: environmental and social expert
- Municipalities: relevant municipalities in Rachaya Caza

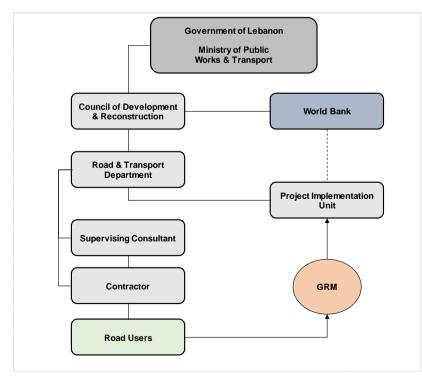


Figure 6-1: Roads and Employment Project Management Structure

## 6.2.2 Staff Training

In the context of the proposed project, the supervising consultant will prepare environmental and social training course (environmental and social management, health and safety issues) prior to the handover of the road project for the contractors and field supervision staff.

The main objective of the training is to:

- Meet regulatory requirements in capacity development in support of road maintenance;
- Develop technical and administrative procedures for monitoring air quality, traffic scheme recording accidents number;
- Implement data collection for monitoring activities;
- Establish a continuous improvement process for safety;
- Ensure that staff knows and understands the potential risks associated with road safety;
- Enhance knowledge and skills of municipality employees, enabling them to perform their responsibilities in the areas of health and safety.

Training programs must be incorporated with a feedback loop to ensure their relevance and acceptance by staff and will be reviewed periodically and updated when necessary. The implementation of the training programs will raise awareness to the involved workers and municipalities of the Caza in the following topics:

- National environmental and social laws, regulations, and standards;
- WB safeguard policies;
- Identified Management and Monitoring Plans
- GRM and referral pathways and prevention against SEA/SH;
- Codes of Conduct.

#### 6.2.3 Documentation and Reporting

During the maintenance phase, regular monitoring results must be documented in order to track and analyze the frequency of potential impacts and accidents that might occur. The project supervision engineer is responsible for the reporting and establishing a comprehensive database for all monitoring activities. The report must include key indicators such as:

- Type of the activity monitored;
- Date of monitoring and weather conditions;
- Photographic documentation;
- Name of the person that is conducting the monitoring;
- Method of monitoring (sampling, visual inspection, etc.);
- Number and type of samples;
- Results of the monitoring (concentrations, accidents, frequency, etc.);
- Number of internal and external grievances as per the log;
- Code of conduct trainings and number of signed forms, attendance sheets to GBV trainings, worker's age, GRM log, etc...
- Dates of trainings;
- Mitigation measures undertaken;
- Title and dates of training programs.

After documenting, the supervision engineer must submit the reports to the CDR and the WB on a monthly and quarterly basis. In addition, any incident should be recorded using an Incident Record and the details shall be entered into a register (health and safety reporting, accident reporting procedure, case of serious misconduct). There should be immediate reporting of severe incidents (such as fatal accidents).

# 7. CONSULTATION, DISCLOSURE AND GRM

## 7.1 Public Consultation

The purpose of conducting public consultation is to inform the stakeholders and the local NGOs about the proposed project and the routine maintenance activities that will be executed in Rachaya Caza and to take into account their concerns and feedback. Due to the Covid-19 situation in Lebanon at the moment and high level of community transmission, public consultation was held virtually on Friday, 4 February 2022 using Zoom Application. An announcement was prepared for this purpose and can be found in Annex 9.

It is worth mentioning here that all relevant municipalities will be informed upfront before the commencement of works about the Project since public consultation was conducted back in February 2022. In addition, a public notice will be posted at each relevant municipality including the GRM procedure. This will disseminate the Project and ensure that its activities are implemented in a transparent manner.

In addition to the unions and municipalities, local and international NGOs were invited to the public hearing. Invitations were sent by the consultant to the concerned municipalities, union of municipalities and NGOs. A sample of the invitation can be found in Annex 9. Annex 9 also include the names of the invited NGOs and their field of activity. Those NGOs may serve as advocates to reduce projects' social and environmental risks and promote good practice. However, the international and local NGOs listed in the Annex were invited but did not attend the consultation.

During the session, participants were asked to write their names along with their organization and/or position in the Chat on Zoom Application. Annex 9 presents the list of attendees of the session. A total of 8 participants attended the session of which one was a woman.

The public hearing opened with a word from ACE representative who introduced the overall project and its objectives and relevant organizations including CDR and the World Bank. The Consultant presented a description on the maintenance activities, purpose of the hearing, a summary of the ESMP process, and a list of potential environmental and social issues associated with implementation of maintenance activities. Participants were also informed that a GRM procedure has been developed for the project and were given contact information of the Project Consultant in order to inquire about it as well as the GRM channels. The floor was then opened for discussion and questions. The presentation made to the public hearing participants along with some screenshots from the Zoom meeting can be found in Annex 9.

The proceedings which describe in detail the raised concerns and complaints by the participants and how all have been addressed are presented in the following paragraph.

- Mr Faouzi Salem, the head of the Union of the Citadel of Independence who is also the head of Al Bireh municipality claimed that the proposed road is a highway and it must have 21 meters width. However, its width was reduced to only 8 meters making it a very dangerous road as every year deaths register between 10 to 15 persons due to frequent car accidents. In addition, starting from the village Baydar El Adas, the old water canals constructed with a slope and that are not properly covered are causing car accidents too. Some canals were destructed due to the war and Israeli bombard and are in Izzi village, Mdoukha crossroad, Kherbet Rouha and Rafid crossroad where water in the winter season is drained on the road and freezes. In addition, at the end of Al Rafid road, part of the protection wall of the present river has been destructed last year and is also causing car accidents. ACE representative

replied that the project will cover limited maintenance works and not activities such as roads widening. However, all the maintenance works that are related to the public safety will be executed.

- Mr. Mohammad Zahra who is the head of the administrative department of Al-Bireh Municipality requested to cover the different manholes that are now uncovered and emphasizes on the importance to cover the earthen canals which their metallic covers were stolen and that are jeopardizing the safety of public. As for the public lighting, he claims that its installation is needed on the crossroads. Moreover, the proposed road in an international road and during winter season when Daher El Baydar is closed due to snow and ice sheets, the traffic is diverted to Masnaa-Rachaya road to the South. Moreover, Mdoukha, Kamed El Loz and Kherbit Rouha are negatively affected by this diversion especially when heavy trucks pass along this road causing an increase in road holes, hence the presence of water on the roads. ACE engineer claimed that the covers of the canals and manholes are considered for this project, however, the Ministry of Public Works will be involved in street lighting that won't be included in this project.
- Mr. Mohammad Zahra also stated that the improper rehabilitation or the installation of water pipes that are conducted by the Bekaa water establishment is causing problems to the roads' asphalt.
- Mr. Mohammad Hajar, the head of Kherbit Rouha Municipality was asking why the road starting from the crossroad Kherbit Rouha and ending at Deir El Ashayer is not considered as a primary road. The engineer from ACE claimed that this road is considered as secondary according to the assessments of CDR and the Ministry of Public Works.
- Mr. Mohammad Hajar also stated that water is stagnating for a 4 month period at the crossroad of Khirbit Rouha and covering both road sides and that a channel is needed to be implemented. In addition, he stated that the municipality tried to add speed reduction signs and speed bumps to warn people at the crossroad of Dbayaa but none of these have worked. Furthermore, he asked if any other solution could be implemented by this project. ACE replied that all critical issues related to public safety on the primary roads will be designated as priorities and told Mr Mohammad that he can send a letter to CDR (Elie Helou) to report the additional road issues that are not covered by this project.
- Mr Fayez Al Kadri mentioned that the maintenance of the road at Janani turn must be a priority as water stagnates and the ice sheets form in winter causing deadly accidents. Moreover, he claimed that roads speed bumps are random on this road and must be maintained through new methods.
- All participants agreed to the fact that all the maintenance activities of this road are very important for the whole District especially that a lot of other projects were stopped due to the economic crisis.

## 7.2 Grievance Redress Mechanism (GRM)

The purpose of a grievance mechanism is to ensure that all feedback and complaints received from stakeholders, customers, employees, contractor staff and the public in general are documented, considered and addressed in an acceptable and timely manner. It is important to note that this mechanism will be shared with the participants and two mechanisms are used for filing a grievance, one for the surrounding communities and one for the workers. Moreover, GRM will be disseminated to the affected municipalities prior to roads routine maintenance works. The GRM will also be responsible for tracking and resolving worker grievances and maintain records about grievances/complaints received, recommendations and resolutions made and notice of resolution of grievance to the complainant. In addition, the GM will be sensitive to complaints related to SEA/SH

grievances and ensure implementation of the necessary referral pathways. Anonymous grievances will be addressed in both levels and the maximum anticipated time needed to close a GRM case. The online GRM form that is designed for the REP at the CDR level can be used in the meantime.

## 7.2.1 GRM for Communities

The GRM will be accessible to all relevant stakeholders who can use this mechanism to send their suggestions, concerns and complaints related to the project. The complaints, suggestions and concerns can be sent by email, mail, phone (through a hotline), in person and other means such as a grievance compliant logging sheet where grievances are registered in writing and maintained as a database. The phone number, e-mail address, and address for receiving complaints will be disclosed among the population and will be posted at the maintenance sites in Rachaya Caza, before commencement of project implementation. Moreover, the information on how to access the GRM should be available through billboards, CDR website, etc..

The GRM levels of the project are the following (see Figure 6-1):

- Level 1: If any person has any complaint or concern regarding the project implementation, he/she can lodge an oral or written grievance to the site engineer. In case an oral complaint is made, it should be written by the Contractor Social expert. The issue must be resolved within a maximum duration of one week.
- Level 2: If the person is not satisfied with the action of the Contractor, he/ she can send the complaint to the PIU social specialist through Phone: 01980096 ext: 317, Email: GRM.REP@cdr.gov.lb or official letter registered at the CDR. The issue shall be resolved within a maximum of two weeks
- Level 3: If the person is not satisfied with the decision of the social specialist of PIU, he or she can bring the complaint to the attention of the PIU Director's Office. Once the PIU Director receives the complaint, it needs to be resolved within a maximum of two weeks.

All complaints will be individually followed up on and documented accordingly in a GRM log. The designated person at each level should report to the PIU on the number and subject of new complaints received, and the status of the already existing complaints, if any (i.e. the Contractor social expert will report to the Supervising Consultant expert who will report monthly to the PIU (CDR) who will, in turn, submit the consultants' monthly reports to the WB). The Complaints Register form and GRM log are included in Annex 10.

The GRM does not exclude the formal legal process of the national law. If a grievance remains unresolved following application of the project GRM process, the affected person can initiate legal proceedings in accordance with national law and may have recourse to the Appeals Court as warranted.

Finally, an online form has been designed using the IMPACT platform to allow citizens to share their feedback. For each worksite in Rachaya, a link to the form will be shared with the local communities via location-based SMS, email and social media. At each worksite, a QR code will also be added on the project sign board (which already includes the project GRM) to automatically direct participants to the online form.

### 7.2.2 GRM for Workers

A GRM for internal employees, namely the laborers onsite are also necessary. It aims to allow labors to report any wrongdoings in their favor or important concerns they might have. This internal GRM is similar in nature to the one previously discussed (in terms of accessibility, reporting means, etc...).

The only main difference is the contact people for each level. In this context, the first level involves reporting to the health and safety officer and has a duration of one week. The second level involves reporting to the PMU Director and should be resolved within one weeks. It also follows the Complaints Register form (refer to Annex 10).

# 8. BIBLIOGRAPHY

Abdallah, C., Afif, C., El Masri, N., Öztürk, F., Keleş, M., & Sartelet, K. (2018). A first annual assessment of air quality modeling over Lebanon using Weather Research and Forecast/Polyphemus. Atmospheric Pollution Research, 9(4), 643-654.

BirdLife International. (2022). Important Bird Areas factsheet: Mount Hermon. Available at <u>http://datazone.birdlife.org/site/factsheet/mount-hermon-iba-syria</u>. Accessed on 11/02/2022.

CAS. (2020). Labour Force and Household Living Conditions Survey 2018-2019 in Rachaya. Central Administration of Statistics. Lebanon. Available at <a href="http://www.cas.gov.lb/images/Publications/Labour\_Force\_District\_Statistics/RACHAYA%20FINAL.P">http://www.cas.gov.lb/images/Publications/Labour\_Force\_District\_Statistics/RACHAYA%20FINAL.P</a> <a href="http://www.cas.gov.lb/images/Publications/Labour\_Force\_District\_Statistics/RACHAYA%20FINAL.P">http://www.cas.gov.lb/images/Publications/Labour\_Force\_District\_Statistics/RACHAYA%20FINAL.P</a> <a href="http://www.cas.gov.lb/images/Publications/Labour\_Force\_District\_Statistics/RACHAYA%20FINAL.P">http://www.cas.gov.lb/images/Publications/Labour\_Force\_District\_Statistics/RACHAYA%20FINAL.P</a> <a href="http://www.cas.gov.lb/images/Publications/Labour\_Force\_District\_Statistics/RACHAYA%20FINAL.P">http://www.cas.gov.lb/images/Publications/Labour\_Force\_District\_Statistics/RACHAYA%20FINAL.P</a>

CAS. (2019). Labour Force and Household Living Conditions Survey (LFHLCS), 2018-2020, Lebanon. Central Administration of Statistics. Lebanon

Council of Development and Reconstruction (CDR). (2018). Roads and Employment Project (REP). ENVIRONMENTAL AND SOCIAL MANAGEMENT FRAMEWORK (ESMF).

Council of Development and Reconstruction (CDR). (2018). Progress Report.

IDAL. (2017). Invest Opportunities in West Bekaa District. Baseline Analysis. Available athttps://investinlebanon.gov.lb/Content/uploads/SideBlock/170616110924892~INVESTMENT%20 OPPORTUNITIES%20IN%20WEST%20BEKAA.pdf Accessed on 11/02/2022

Lebanon Traveler Website. (2021). Lebanon's Newest Nature Reserves. [Online]. Available at https://www.lebanontraveler.com/en/magazine/lebanons-newest-nature-reserves/ Accessed on 11/02/2022

Meteoblue Website. Simulated historical climate & weather data for Râchaïya el Ouadi, 2022. [Online].Available:

https://www.meteoblue.com/en/weather/historyclimate/climatemodelled/r%c3%a2cha%c3%afyael-ouadi\_lebanon\_6253857

MoT. (2011). Promenade Qada Rachaya. Available at <u>http://mot.gov.lb/Content/uploads/Publication/120806040946950~RACHAYA%20ENGLISH.pdf</u> Accessed on 10/02/2022

OCHA. (2016). Lebanon, Bekaa and Baalbek/Hermel Governorates Profile. The United Nations Office for the Coordination of Humanitarian Affairs.

Pbvliban website. (2021). Rachaya El Wadi. Available at <u>http://www.pbvliban.org/village/rachaya-al-wadi/</u> Accessed on 10/02/2022

Rima R. Habib (2019). Survey on Child Labour in Agriculture in the Bekaa Valley of Lebanon: The Case of Syrian Refugees. Beirut, Lebanon: American University of Beirut Press. Available at <a href="https://www.unicef.org/lebanon/media/1621/file/ChildLabourSurvey\_2019.pdf">https://www.unicef.org/lebanon/media/1621/file/ChildLabourSurvey\_2019.pdf</a>

Safaa Baydoun and Nelly Apostolides Arnold. (2017). A Glance at The Wild Flora of Mount Hermon Lebanon - Beirut Arab University - Research Center for Environment and Development. Available at

https://digitalcommons.bau.edu.lb/cgi/viewcontent.cgi?article=1001&context=university\_books Accessed: 11/02/2022

Spatial Economic Development Plan. (2017). Rachaya Region. Available at <u>https://www.logorep.nl/wp-content/uploads/2018/06/Spatial-Economic-Development-Plan-</u><u>Rachaya-Region.pdf</u> Accessed on 11/02/2022

Topographic-map Website. Rachaya District.," 2022. [Online]. Available: https://en-us.topographic-map.com/maps/qmmf/Rashaya/. [Accessed 11 02 2022]

UNDP/GEF/MoE. (2016). Sustainable Land Use Management in the Qaraoun Catchment, Lebanon.

UNDP/UNHCR/UNICEF/MoE. (2021). Lebanon State of the Environment and Future Outlook: Turning the Crises into Opportunities. SOER 2020.

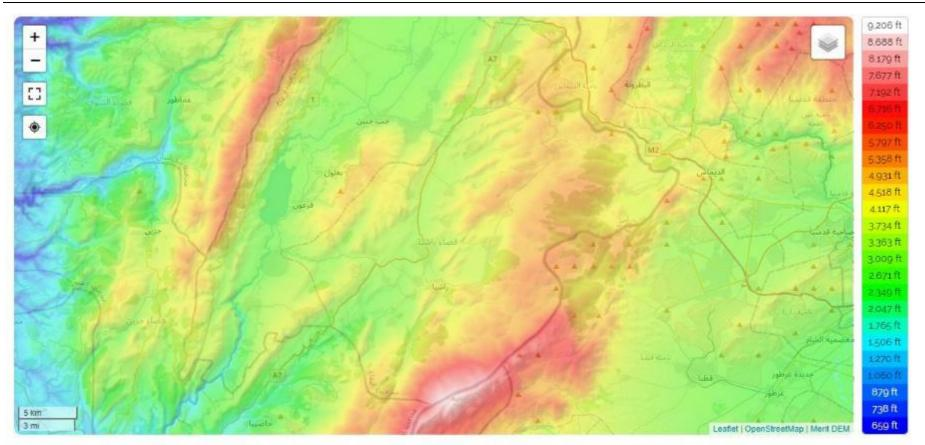
UNHCR. (2021). Registration - Lebanon - Map of Registered Syrian Refugees by District in Lebanon - 31/10/2021 Available at https://data2.unhcr.org/en/documents/details/88414 Accessed on 11/02/2022.

World Bank (WB). (2017). Roads and Employment Project Retrieved from: http://data.worldbank.org/country/lebanon.

World Bank Group-International Finance Corporation. (2007). Environmental, Health, and Safety (EHS) Guidelines. GENERAL EHS GUIDELINES: ENVIRONMENTAL WASTEWATER AND AMBIENT WATER QUALITY.

WHO. (2005). Air Quality Guidelines Global Update. PM 24-hour value is the 99th percentile. World Health Organization.

World Food Programme (WFP). (2016). Lebanon Road Network.



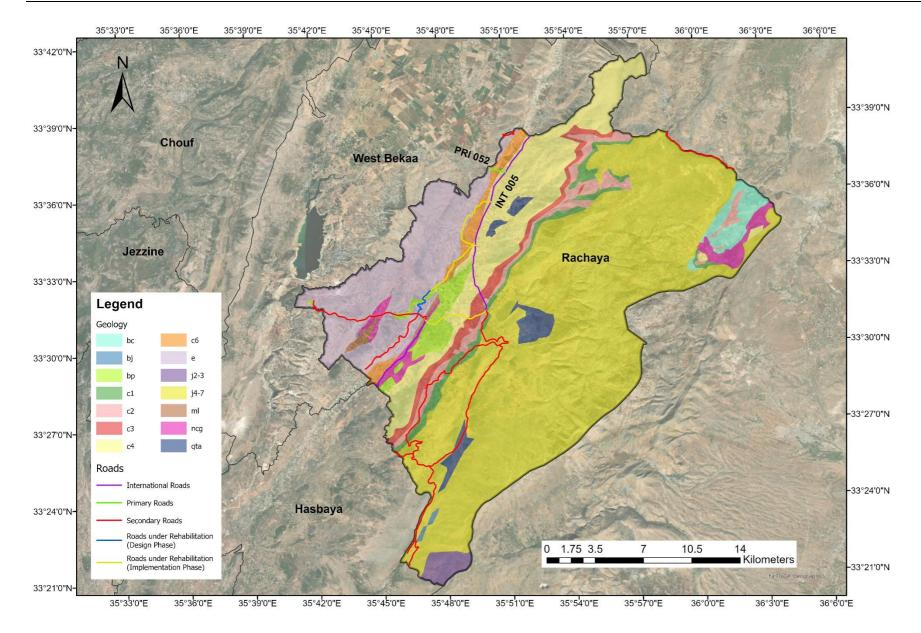
# ANNEX 1: TOPOGRAPHIC MAP OF RACHAYA CAZA

Rashaya, Rashayya District, Beqaa Governorate, Lebanon (33.50142 35.84488)

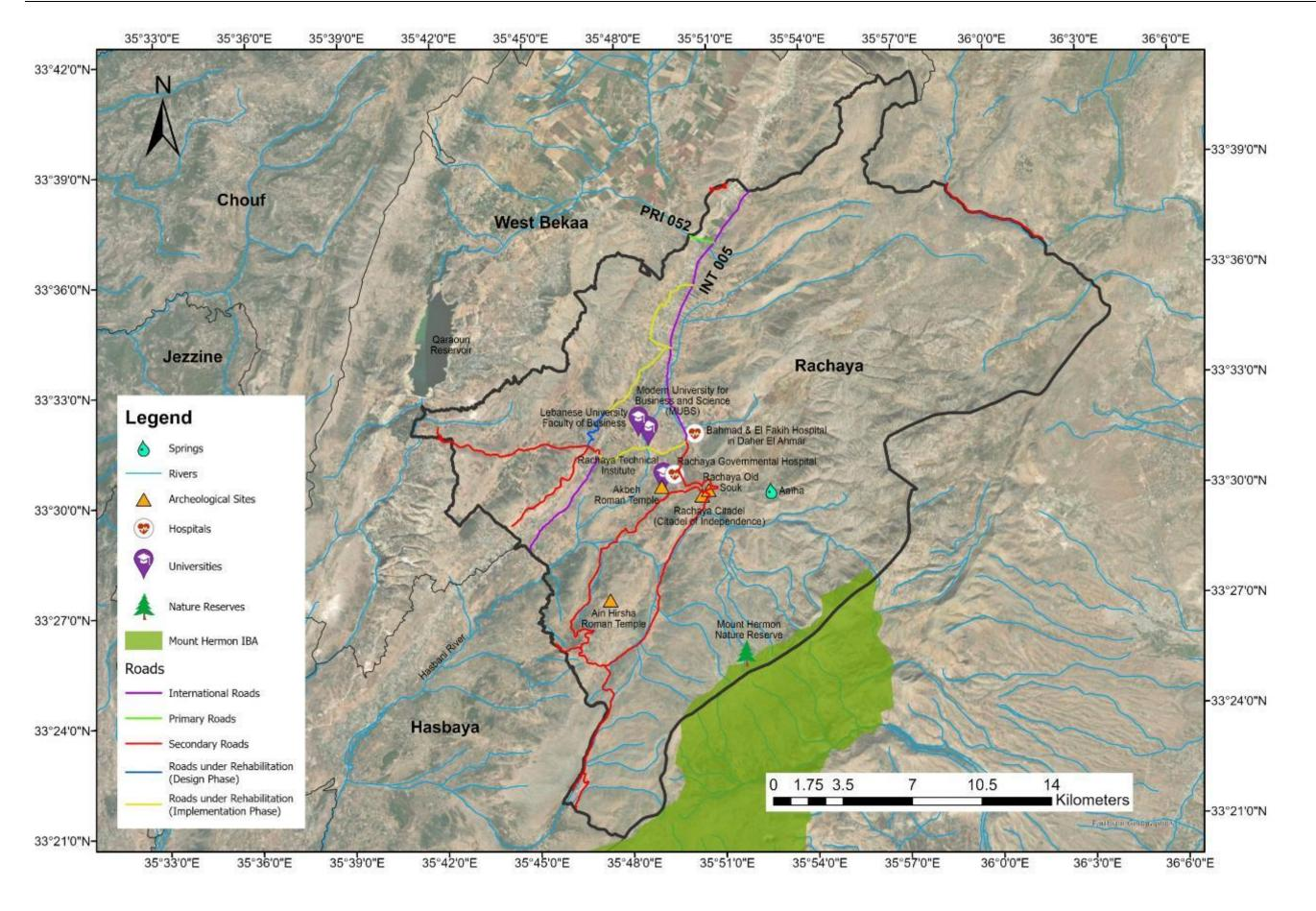
Source: Topographic-Map Website, 2022

ESMP Rachaya Caza

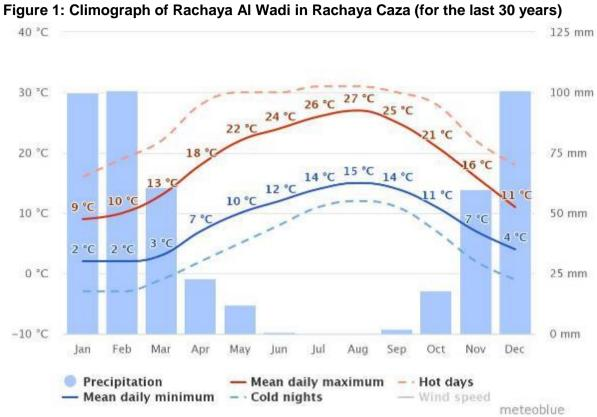
## ANNEX 2: GEOLOGY MAP OF RACHAYA CAZA



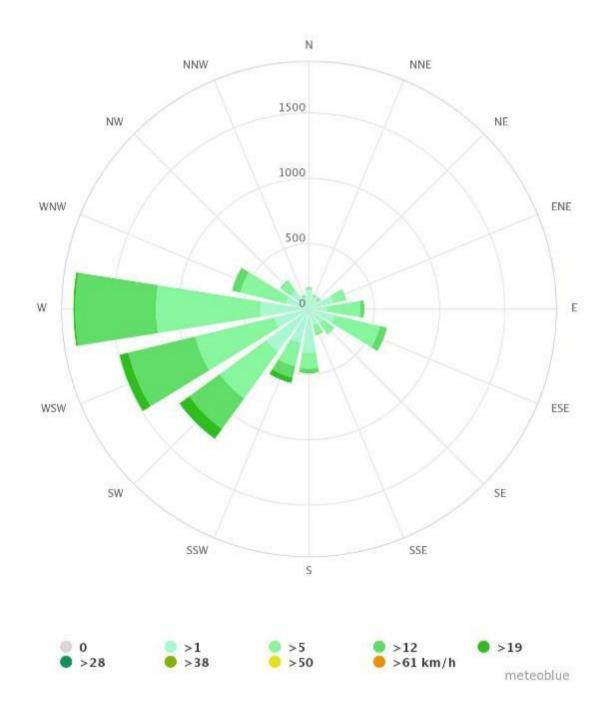
## **ANNEX 3: SENSTIVE AREAS MAP**



# **ANNEX 4: CLIMATE DATA**



Source: https://www.meteoblue.com/en/weather/historyclimate/climatemodelled/r%c3%a2cha%c3%afya-elouadi\_lebanon\_6253857



## Figure 2: Wind Rose for Rachaya Al Wadi in Rachaya Caza (for the last 30 years)

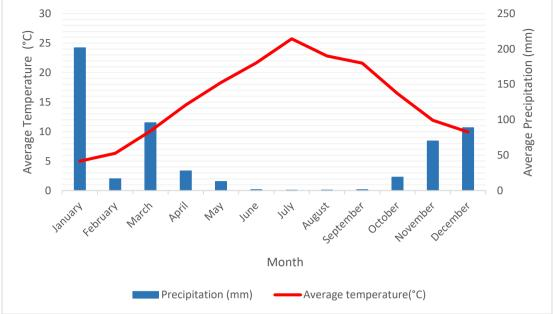


Figure 3: Climograph of Machghara of LARI Station at 1,022 m for the Year 2017

Source: LARI, 2017

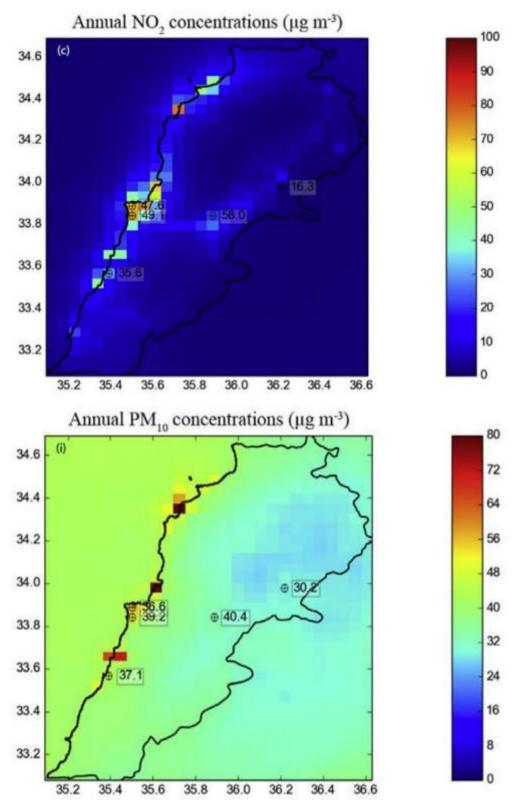
Table 1: Monthly and Yearly Averages of Wind Speed (m/s) and Direction (degrees) registered by El Khyem's LARI Station in 2018.

Month	Jan	Feb	Mar	Ар	May	June	July	Aug	Sep	Oct	Nov	Dec	Average per year 2018
Monthly Average Wind Speed (m/s)	2.62	2.59	2.15	2.54	2.58	3.02	3.03	2.7	2.6	2.35	1.93	1.84	2.49
Monthly Average Wind Direction (Degrees)	174.91	180.06	199.21	220.78	246.25	262.95	265.9	270.2	268.78	239.2	199.57	150.53	223.195

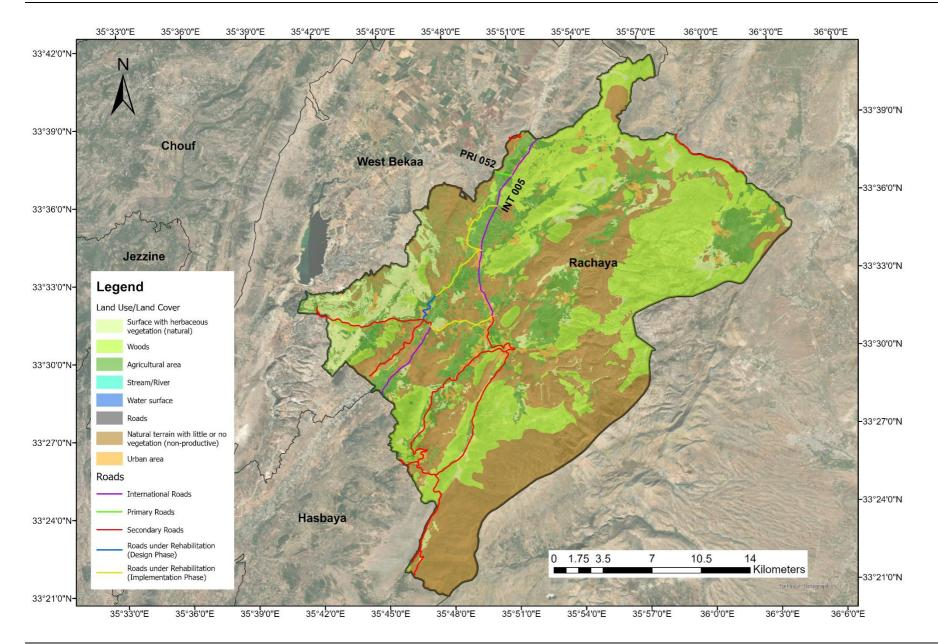
Source: Data provided by LARI on January 21, 2020

# **ANNEX 5: AIR QUALITY DATA**

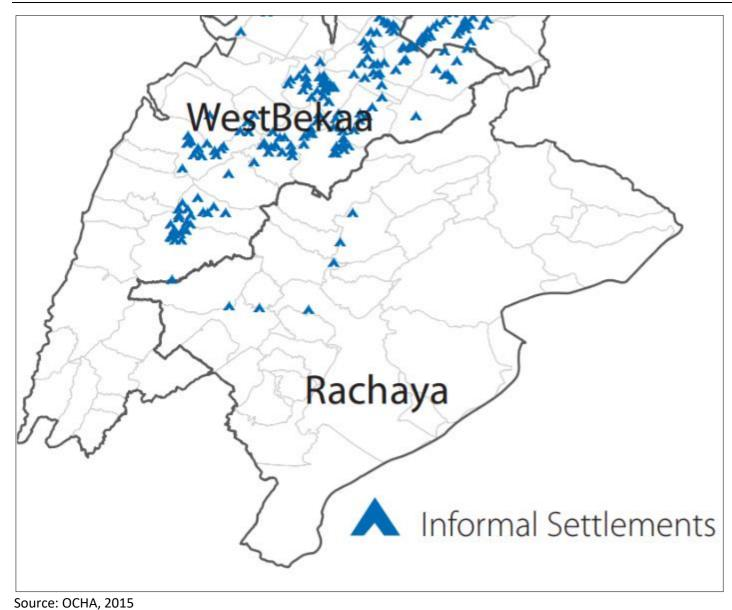
## The mean modelled annual concentrations maps for $NO_2$ and $PM_{10}$



## ANNEX 6: LAND USE/LAND COVER MAP OF RACHAYA CAZA



# ANNEX 7: INFORMAL SETTLEMENTS IN RACHAYA CAZA



Associated Consulting Engineers

# ANNEX 8: PLANS AND PROCEDURES DURING MAINTENANCE ACTIVITIES

## Pollution Prevention Plan

The Contractor shall prepare and abide by a Pollution Prevention Plan to ensure that pollution to air, water or land is prevented or, where this is not possible, reduced and mitigated as far as practicable during the construction phase. The Pollution Prevention Plan will be developed for managing:

- liquid effluents
- air emissions
- noise and vibration
- fuel, oil, and chemical storage and handling
- hazardous, non-hazardous, and household waste handling, storage and final disposal
- vehicle and equipment selection and maintenance

Effluent Management Provisions

- No effluent shall be discharged under any condition neither into water courses or bodies including surface water bodies nor to ground surface or infiltrated into subsoils
- Install mobile porta-cabins and connect the generated wastewater from workers to the existing sewage network or to polyethylene tank
- Empty the tank in the sewer network or into nearby operational wastewater treatment plants either by municipality-owned or contracted wastewater tankers

Rainwater run-off Management Provisions

- Install temporary structures to prevent runoff from reaching nearby water bodies
- Remove base coarse and sand from active maintenance sites to prevent the transfer of suspended solids in rainwater
- All platforms where generators or hydrocarbon storage tanks are installed have an impervious layer
- Restrict excavation activities during periods of intense rainfall

Atmospheric Emissions and Dust Management Provisions

- Exercise care to minimize emissions of dust from its activities, including traffic, at work sites, in residential areas and on access roads.
- Stop dust generating activities during windy weather especially in residential areas
- Where it is deemed that dust is impacting or may have an impact on human, plant or animal receptors or where dust may cause sedimentation of watercourses/water bodies or unacceptable levels of soil loss, water shall be applied to the area creating the dust
- Control vehicle speeds to reduce traffic-induced dust dispersion and resuspension by setting and enforcing speed limits
- Post speed limit signs in sensitive areas
- Ensuring trucks hauling sand, dirt or other loose materials are covered (sheeting trucks)
- Cover dusty stockpiles
- Suspending topsoil stripping and replacement during strong winds
- Using a dust collection system for bulk materials unloading
- Ensure proper handling and storage of materials thus minimising the areas of stockpiled materials

- When storage, transport and handling of bulk materials is made in the open air and exposed to the wind, necessary dust abatement measures shall be implemented
- Regular maintenance of construction machinery, equipment and vehicles

Spill Prevention and Management

- Spill clean-up procedure to reduce the risks of accidental leakages
- Carry out all re-fuelling in designated areas with impervious surfaces and guarantee no fuel spills
- A spill collection tank must be installed under generators and specific equipment
- All chemicals shall be stored in dedicated areas on a paved or sealed floor and in tightly closed containers and be protected from adverse weather conditions
- Used oil or chemical must be stored in an appropriate area until it is collected and disposed in licensed sites
- Use of secondary containment basins for long term storage of lubricants and fuels
- Ensure that the plan is present at the construction site and that oil spill response kits are available
- Ensure proper housekeeping conditions are maintained at the oil/chemical storage areas
- Train all workers to implement this plan in case of accidental spillage

#### Waste Management Plan

This plan shall be developed and implemented by the Contractor to manage the generated waste effectively. The plan shall include the following components:

- Establish and maintain a waste register which is at the disposal of the Engineer. This register will record all waste management operations: production, collection, transport and disposal. Waste shall be categorized according to the following definitions:
  - Non-hazardous solid waste generated at maintenance sites and offices includes excess fill materials from grading and excavation activities, scrap wood and metals, and small concrete spills. Other non-hazardous solid wastes include office and kitchen wastes.
  - Hazardous solid waste includes contaminated soils, oily rags, used oil filters, used oil, as well as spill cleanup materials from oil and fuel spills
- Waste shall be collected from each maintenance sites and from offices at the same rate that it is produced
- All the waste materials generated at work sites and offices shall be segregated into domestic (organic/ paper and cardboard/ metals, glass and plastics) and hazardous waste and disposed into the color-coded containers (one for the disposal of organic waste, one for paper and cardboard and one for aluminium, glass and plastics)
- The domestic waste containers shall be emptied 2 to 3 times per week by the municipality to maintain maintenance sites sanitation
- Segregated recyclables shall be sent to recycling facilities in the area where possible
- Reuse of excavation materials generated during cutting and filling activities whenever possible and disposal of remaining material in controlled disposal site to be identified by the contractor in coordination with the relevant municipality
- Approval letters shall be obtained from the concerned municipalities for domestic and construction waste disposal
- Reuse or recycle the generated waste whenever possible
- Train workers on waste reduction procedures
- Provide workers with nearby sanitation facilities and inform them about their location

• The work zone shall be cleaned on a daily basis. Construction leftovers that are external to the working zone shall be removed regularly. Site housekeeping must be maintained

#### Hazardous Materials Management Plan

A Hazardous Materials Management Plan will be developed for hazardous materials that pose a potential risk to human health or the environment and include cleaning chemicals, solvents and fuels. The plan shall include the following:

- Fuel and hazardous chemicals/materials shall be stored in designated areas, except for quantities generated or required for the daily construction activities.
- All fuel and hazardous chemical storage facilities shall be located on flat or gently sloping ground and shall be contained within a bund designed to contain at least 110% of the total capacity of the storage containers plus 10% of the aggregate tank volume within the containment area or as otherwise specified by regulatory requirements. The bund walls and floor shall be constructed of concrete or other suitably impermeable material. The filling connection must be within the bund. No drain valves or other connections through the bund walls shall be permitted. Tanks shall be fitted with a gauge to allow the fill level to be monitored during refilling and preferably with a high-level alarm.
- Hydrocarbons, lubricants, paints, solvents and batteries are transported in drums to suitable waste management facilities, if available

#### Emergency Preparedness and Response Plan

An Emergency Preparedness and Response Plan (EPRP) will be developed so that the Contractor is prepared to respond to accidental and emergency situations in a manner that prevents and mitigates harm to people and the environment. The EPRP needs to be discussed and disclosed to service providers and local affected communities prior to construction. The EPRP shall cover the following emergency situations as a minimum/;

- Medical emergency
- Fire or explosion;
- Hazardous Material Spill or Release;

The EPRP will identify

- Accidents and emergency situations and the communities and individuals that may potentially be impacted
- Response procedures, provision of equipment and resources, designation of responsibilities, communication systems and channels and periodic response training

The Project will need to ensure that the Contractor shall

- Maintain fit-for-purpose Emergency Response Capability, which shall be clearly documented
- Make contingency arrangements for calling a Doctor and transporting injured persons to hospital. The telephone numbers of the emergency services and the name, address and telephone number of the Doctor and the nearest hospital shall be prominently displayed in the Contractor's office.
- Ensure that all personnel are informed and aware of how to react in an emergency situation, and responsibilities are defined. Information and awareness training shall be documented, and available on all Project Areas
- Organize and document emergency simulation exercises within 3 months of the physical start of the works, and subsequently once every 12 months

Traffic Management Plan

A Traffic Management Plan (TMP) will need to be developed by the main contractor. The TMP shall be a starting point for further discussion between the main contractor, local authorities and road agencies. The plan will include preventative measures to manage the risks from potential increases in traffic from construction activities including transportation of material and workers to and from the maintenance activity sites. In addition, it will include measures to protect workers and manage the risks from civilian traffic within close proximity to maintenance activities especially within residential areas. The TMP will be refined and updated as access routes are confirmed and the timing and type of abnormal loads become known.

The TMP shall include the following:

- Proposed program of works;
- Details of key stakeholders;
- Details regarding the proposed method of construction;
- Proposed Temporary Traffic Control/ Management Plans (TTCP/ TMP);
- Various traffic diversion plan layouts for various type of activities;
- Diversion signs;
- Regulatory signs;
- Informative signs;
- Analysis of impacted roads;
- Risk Assessment;
- Proposed working hours; and
- Protection of Work Zones and road users including pedestrians

The TMP shall be approved by the Consultant prior the execution of work.

A special TMP shall be prepared regarding works on Highways.

Noting that Works on Highways shall be minimized during Peak- Hours and maximized during off-peak hours, 7 days a week.

#### Public Health and Safety Plan

An effective Public Health and Safety Plan for construction shall include at least the following components:

- Secure the site and restrict access to it
- Prohibit unattended/unauthorized public access
- No children are allowed to be present on the work site, reminding workers and community members of this in all related communications
- Install barriers with warning lights at night around excavations, material dumps or other obstructions at the maintenance sites
- Install warning signs for drilling and maintenance at the external part of the site and at a distance of 100 meters
- Inform residents and place proper safety and diversion signs at sensitive areas within the project area (i.e. near schools, shops hospitals and agriculture areas)
- Install pedestrian and vehicular passages near residential areas
- Accidental oil spillage shall be well controlled
- Make sure at least three sets of first aid kits are present on the construction site.
- Access to hospitals should not be impeded at any time
- Properly manage trucks and heavy machinery entering and exiting the construction site.

- Training of heavy machinery drivers about road safety
- Equip Project drivers with telephones for contacting the emergency services to enact the EPRP if necessary in case of emergency.
- Keep stakeholders informed of maintenance schedule and abide by assigned timing
- Manage the grievance mechanism through which community members can make complaints about project activities
- The community health and safety plan shall cross reference with other relevant management plans such as the TMP and EPRP. Local health care and emergency services shall be consulted in the development of the plan.

## Occupational Health and Safety (OHS) Plan

In addition, the Contractor shall ensure the workers' health and safety against possible accidents and injuries from the various maintenance activities. The plan shall include the following:

- Hazard Identification and assessment including (Physical injuries from: Traffic accidents, Falling from moving vehicles, Loss of stability and overturning of equipment, Falling from height, Hit by construction materials, Slips, trips and falls, Electrical incidents, Burns from hot works, Health problems due to: Fumes and dust, Noise and vibration, Excessive manual handling, Disease outbreaks, Asphyxiation in confined spaces and Fire)
- OHS protection measures for the identified hazards
- OHS protection measures for Unexploded Explosive Ordnance
- Prevention and precaution measures for COVID-19
- Identify the mandatory personal protective equipment (PPE) to be used including hard hats, safety boots, reflective vest as well as specific PPEs
- Identify and manage dangerous substances planned to be used on the project area
- Work Permit System for Confined Space Entry, Hot Works, Excavation, Lifting, Working at Height, Handling of Hazardous Materials, and Electrical works
- Safe Work Method Statements
- Hazard communication
- Emergency and Evacuation procedures
- Accident and incident reporting and investigation

The Contractor shall implement mitigation measures as per the Occupational Health and Safety Plan. Measures include but not limited to:

- Personnel and visitors to maintenance activity areas shall be equipped with a safety helmet, safety shoes and a reflective jacket as a minimum.
- Adequate quantities of PPE shall be available on the project areas and stored properly
- Personnel shall be trained on how to use and care for PPE
- Conduct training and awareness meetings including correct use of PPE, health and safety procedures, and handling hazardous material containers and related wastes
- Ensure refreshing training session on occupational health and safety measures is conducted on a monthly basis
- Ensure that supervision, directly in charge of construction activities, fully brief and discuss with Personnel HS Tool Box Talks at the start of each work day and prior to commencing new activities. These talks shall be conducted in a language understood by the workforce. A checklist shall be utilised for this purpose. At a minimum it shall include the following: Nature of the job, associated hazards, safe working methods to be adopted and requirements of the Permit to Work

- Ensure a minimum of first-aid provisions on any work site, including: suitably stocked first-aid kits; a person, respectively an adequate number of staff appointed and trained to take charge of first-aid arrangements and ensure that staff and workers are informed about first-aid arrangements
- Equip the project area with a communication system exclusively for the purposes of communication with the first aid services. Information on how to communicate with the first aid services shall be clearly indicated near the communications equipment
- Collaborate with local health authorities and make arrangement with an appropriate number of local doctors, and/or nurses, hospitals and ambulance services to ensure that medical staff, first aid facilities, and ambulance service are available within the project area
- Measures as per national guidelines published by WHO and Ministry of Public Health regarding COVID-19 prevention and quarantine procedures
- Workplace inspections

## Chance Finds Procedure

The chance find procedure is a project-specific procedure that identify actions necessary if previously unknown heritage resources, particularly archaeological resources, are unexpectedly encountered during project construction phase. As described in ESS8: Cultural Heritage, a Chance Find Procedure will set out how chance finds associated with the project will be managed and will include the following requirements:

- Notify relevant authorities (Directorate of General of Antiquities) of found objects or sites
- Fence the area of finds or sites to avoid further disturbance
- Conduct an assessment of found objects or sites by cultural heritage experts in order to identify and implement actions consistent with the requirements of ESS8 and national legislation
- Train project personnel and project workers on chance find procedures

# **ANNEX 9: PUBLIC CONSULTATION**

### Announcement



#### Invitation Sample



## Local NGOS

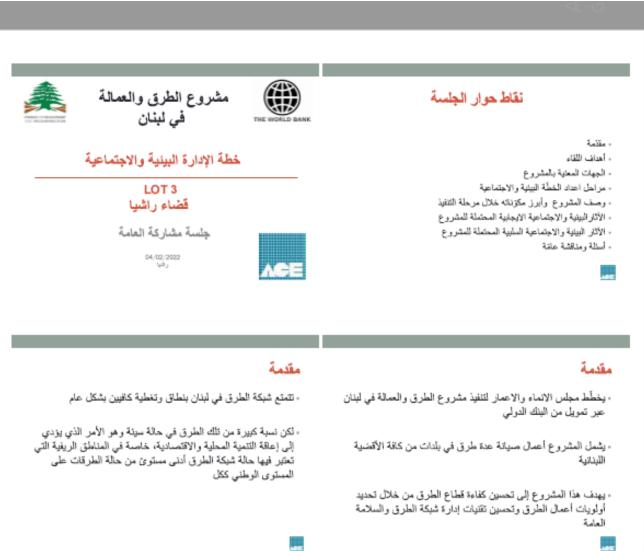
Name of the NGOs	Activity			
Al Likaa' Al Bi'ih	Provide assistance in the environmental issues in Rachaya District (awareness, training and consulting) and monitoring, planning and studying the environmental problems			
Afak Association	Improving the standard of living and insure the provision of various development services for its residents			
Ro'ya Association	Association that provides development, rehabilitation and health care services			
Binaa' Al Ensan wal Bi'aa Association	Development of environmental awareness in cooperation with specialized centers, carrying out reforestation and solid waste treatment and emphasizing the role of women in environmental awareness			
Inmaa' Al Bi'aa Association	Spreading environmental awareness and working with the competent authorities through establishing natural reserves, planting trees, preserving existing forests and treating waste in cooperation with the Ministry of Environment and Municipalities			
	International			
ANERA Lebanon	<ul> <li>Children &amp; Youth</li> <li>Development</li> <li>Education</li> <li>Relief Services</li> <li>Water sanitation and hygiene</li> </ul>			

## International NGOs

NGO Name	Contacts	Intervention Sector(s)
ANERA Lebanon	Mrs. Dima Zayat Deputy Country Director T: 01382590 (ext: 105) M: 70051813 E: dzayat@aneralebanon.org	<ul> <li>Children &amp; Youth</li> <li>Development</li> <li>Education</li> <li>Relief Services</li> <li>Water constation and</li> </ul>
		<ul> <li>Water sanitation and hygiene</li> </ul>

List of Attendees	
Name	Position/Institution/Municipality
Faouzi Salem	Head of the Union of the Citadel of Independence -
	Head of Al Bireh Municipality
Mohammad Ahmad Zahra	Head of the administrative department of Al-Bireh
	Municipality
Mohammad Hajar	Head of Kherbit Rouha Municipality
Mohammad El Basha	Police in Bireh Municipality
Fayez Ali Alkadri	Member of Al-Bireh Municipality
Mahmoud Akasha	Resident
Inaam Abou Hussein	Secretariat of the Union of the Citadel of
	Independence
Jean Skaf	Resident - Aita El Foukhar
Hisham Khalili	ACE
Célestie Nassar	ACE
Saniya Nakib	ACE
Joanna Zaghrini	ACE

#### **Public Hearing Presentation and Photos**



# الجهات المعنية بالمشروع

الصفة	الجهة
ممؤل المشروع	البتك الدولي
إدارة وتتفيذ	مجلس الانماء والاعمار
استشاري هندسي و بيٺي	المكتب الهندسي الإستشاري ACE

## أهداف اللقاء

- اعلام الرأي العام بالمشروع لإبداء ملاحظاتهم وفقاً لسياسة ضماتات البنك الدولي (سياسة تشغيلية رقم 4.01)
- عرض لأهم الاثار البينية والاجتماعية والتدابير التخفيفية المرتبطة بتنفيذ المشروع
- مشاركة الحضور بمذاقشة القضايا المطروحة وطرحهم لقضايا جديدة لم تذكر
- مناقشة خطة الإدارة البينية والاجتماعية للمشروع التي تهدف لحماية المحدة البشرية، السلامة العامة والموارد البينية



4.2 موقع المشروع في قضاء راشيا والطرق المقترح سيلتنها



- تمت زيارة الطرق القابلة للصبيلة لتحديد: • اوضاع طبقات الرصف الاسقائية (مستويات الاضرار ومدى انتشارها)
- اوضاع المنشأت(منشأت تصبريف مياه الإمطار، حراجز السلامة والعبارات)
  - ارضاع الخاصر عير الرصابة كاللوحات الارشادية والغطوط المرورية والعلامات





Bad earth ditch causing failure to the asphalt





Drainage problem and damaged guardrals



من حدن نفلون خوانات السور - تتطوف منذلت تصريف مياه الإسطار المنشأت الخرساتية. = تجديد وإصلا

تشجيع الشركات المحلية من خلال بيع المواد الخام والألات والسلع

ازدهار التنمية الاقتصادية والاجتماعية في المناطق الريقية

- التقليل من تلوث الهواء والغبار

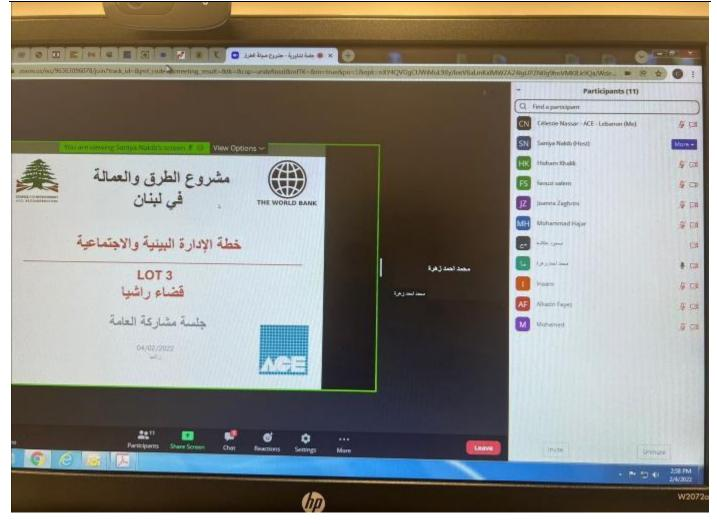
والانجرافات

 تنظيف منشآت تصريف مياه الامطار والقيام بالإصلاحات البسيطة اللازمة للمنشأت الخرسانية. - تجديد وإصلاح وتنفيذ وصيانة علامات الطرق وتوقيعها.

الأعمال المساعدة الأخرى المرتبطة بما في ذلك إدارة حركة المرور خلال العقد.



ESMP Rachaya Caza



# ANNEX 10: GRIEVANCE REDRESS MECHANISM FORM AND LOG

Contact Information	By Post: Please provide mailing address:
	By Post: Please provide mailing address:
Please mark how you wish to	
be contacted (mail, telephone,	
e-mail).	
	By Telephone:
	By E-mail
Preferred Language for	Arabic
communication	English
Description of Incident or Grievan	
	What is the result of the problem?
Date of Incident/Grievance	
Date of Incident/Grievance	One time incident/grievance (date)
Date of Incident/Grievance	
Date of Incident/Grievance	Happened more than once (how many times?)
Date of Incident/Grievance	
	<ul> <li>Happened more than once (how many times?)</li> <li>On-going (currently experiencing problem)</li> </ul>
Date of Incident/Grievance What would you like to see happe	<ul> <li>Happened more than once (how many times?)</li> <li>On-going (currently experiencing problem)</li> </ul>
	<ul> <li>Happened more than once (how many times?)</li> <li>On-going (currently experiencing problem)</li> </ul>
	<ul> <li>Happened more than once (how many times?)</li> <li>On-going (currently experiencing problem)</li> </ul>
	<ul> <li>Happened more than once (how many times?)</li> <li>On-going (currently experiencing problem)</li> </ul>
	<ul> <li>Happened more than once (how many times?)</li> <li>On-going (currently experiencing problem)</li> </ul>
	<ul> <li>Happened more than once (how many times?)</li> <li>On-going (currently experiencing problem)</li> </ul>

Date:

## **GRM Log Book**

Name/group	Complaint	Description	Proposed	Date of		Status	
of commenter/c omplainant	Received date	of Issues	Corrective Actions	Response	Solved	Ongoing	Pending

## ESMP Risk Classification Criteria Checklist

# **Eligibility Criteria for Sub-Projects**

Criteria	YES / NO	Description
Subproject is classified as Category A according to World Bank classification.	NO	
Subproject activities have significant adverse environmental or social impacts that are sensitive, diverse, or unprecedented.	NO	
Activities affect an area broader than the sites or facilities subject to physical works	NO	
Subproject will result in conversion/alteration of natural habitats	NO	
Generation of significant quantities of hazardous waste	NO	
Will the sub-project trigger a new World Bank Policy other than OP4.01 and OP4.12?	NO	
Will the sub-project increase the footprint or includes new construction of roads?	NO	
Subproject Project is Eligible to be financed under REP		

# **Checklist of Possible Environmental and Social Impacts of Projects**

# Subcomponent Related Issues

S No	ISSUES	YES	NO	Comments
А.	Zoning and Land Use Planning			
1.	Will the subproject affect land use zoning and planning or conflict with prevalent land use patterns?		$\checkmark$	
2.	Will the subproject involve significant land disturbance or site clearance?		$\checkmark$	
3.	Will the subproject land be subject to potential encroachment by urban or industrial use or located in an area intended for urban or industrial development?		$\checkmark$	
В.	Utilities and Facilities			
4.	Will the subproject require the setting up of ancillary production facilities?		$\checkmark$	
5.	Will the subproject require significant levels of accommodation or service amenities to support the workforce during construction (e.g., contractor will need more than 20 workers)?		$\checkmark$	
C Wate	er and Soil Contamination			
6.	Will the subproject require large amounts of raw materials or construction materials?	$\checkmark$		For all the maintenance activities combined, a large amount of asphalt, base course, concrete, stones.

S No	ISSUES	YES	NO	Comments
7.	Will the subproject generate large amounts of residual wastes, construction material waste or cause soil erosion?			For all the maintenance activities combined, a large amount of asphalt, base course, concrete, stones.
8.	Will the subproject result in potential soil or water contamination (e.g., from oil, grease and fuel from equipment yards)?	$\checkmark$		This risk will be eliminated if correct measures were followed.
9.	Will the subproject lead to contamination of ground and surface waters by herbicides for vegetation control and chemicals (e.g., calcium chloride) for dust control?		$\checkmark$	
10.	Will the subproject lead to an increase in suspended sediments in streams affected by road cut erosion, decline in water quality and increased sedimentation downstream?		$\checkmark$	
11.	Will the subproject involve the use of chemicals or solvents?			
12.	Will the subproject lead to the destruction of vegetation and soil in the right-of-way, borrow pits, waste dumps, and equipment yards?		$\checkmark$	
13.	Will the subproject lead to the creation of stagnant water bodies in borrow pits, quarries, etc., encouraging for mosquito breeding and other disease vectors?		$\checkmark$	
D. Noi	se and Air Pollution Hazardous Substances			
14.	Will the subproject increase the levels of harmful air emissions?	V		For a limited period during the execution of maintenance activities
15.	Will the subproject increase ambient noise levels?	$\checkmark$		For a limited period during the execution of maintenance activities
16.	Will the subproject involve the storage, handling or transport of hazardous substances?	$\checkmark$		
E.	Fauna and Flora			
18.	Will the subproject involve the disturbance or modification of existing drainage channels (rivers, canals) or surface water bodies (wetlands, marshes)?		$\checkmark$	
19.	Will the subproject lead to the destruction or damage of terrestrial or aquatic ecosystems or endangered species directly or by induced development?		$\checkmark$	
20.	Will the subproject lead to the disruption/destruction of wildlife through interruption of migratory routes, disturbance of wildlife habitats, and noise-related problems?		$\checkmark$	
F. Des	truction/Disruption of Land and Vegetation		-	
21.	Will the subproject lead to unplanned use of the infrastructure being developed?		$\checkmark$	

pads and Employment Project			ESMP	Rachaya Caza
S No	ISSUES	YES	NO	Comments
22.	Will the subproject lead to long-term or semi-permanent destruction of soils in cleared areas not suited for agriculture?		$\checkmark$	
23.	Will the subproject lead to the interruption of subsoil and overland drainage patterns (in areas of cuts and fills)?		$\checkmark$	
24.	Will the subproject lead to landslides, slumps, slips and other mass movements in road cuts?		$\checkmark$	
25.	Will the subproject lead to erosion of lands below the roadbed receiving concentrated outflow carried by covered or open drains?		$\checkmark$	
26.	Will the subproject lead to long-term or semi-permanent destruction of soils in cleared areas not suited for agriculture?		$\checkmark$	
27.	Will the subproject lead to health hazards and interference of plant growth adjacent to roads by dust raised and blown by vehicles?		$\checkmark$	
G.	Cultural Property			
28.	Will the subproject have an impact on archaeological or historical sites, including historic urban areas?		$\checkmark$	
29.	Will the subproject have an impact on religious monuments, structures and/or cemeteries?		$\checkmark$	
30.	Have Chance Finds procedures been prepared for use in the subproject?		$\checkmark$	
H. Exp	propriation and Social Disturbance			
31.	Will the subproject involve land expropriation or demolition of existing structures?		$\checkmark$	
32.	Will the subproject lead to induced settlements by workers and others causing social and economic disruption?		$\checkmark$	
33.	Will the subproject lead to environmental and social disturbance by construction camps?		$\checkmark$	
34	Will the sub-project lead to physical displacement (title-holders, squatters, and vulnerable groups)?		$\checkmark$	
35	Will there be economic displacement?			
36	Will there be loss of assets/infrastructure?			
37	Will the sub-project impact livelihood of non-titled persons and vulnerable groups?		$\checkmark$	

# Site Characteristics

S. No	ISSUES	YES	NO	Comments
1.	Is the subproject located in an area with designated natural reserves?			This cannot be determined at this stage
2.	Is the subproject located in an area with unique natural features?			This cannot be determined at this stage
3.	Is the subproject located in an area with endangered or conservation-worthy ecosystems, fauna or flora?			This cannot be determined at this stage
4.	Is the subproject located in an area falling within 500 meters of national forests, protected areas, wilderness areas, wetlands, biodiversity, critical habitats, or sites of historical or cultural importance?			This cannot be determined at this stage
5.	Is the subproject located in an area which would create a barrier for the movement of conservation-worthy wildlife or livestock?			This cannot be determined at this stage

S. No	ISSUES	YES	NO	Comments
6.	Is the subproject located close to groundwater sources, surface water bodies, water courses or wetlands?			This cannot be determined at this stage
7.	Is the subproject located in an area with designated cultural properties such as archaeological, historical and/or religious sites?			This cannot be determined at this stage
8.	Is the subproject in an area with religious monuments, structures and/or cemeteries?			This cannot be determined at this stage
9.	Is the subproject in a polluted or contaminated area?			This cannot be determined at this stage
10.	Is the subproject located in an area of high visual and landscape quality?			This cannot be determined at this stage
11.	Is the subproject located in an area susceptible to landslides or erosion?			This cannot be determined at this stage
12.	Is the subproject located in an area of seismic faults?			This cannot be determined at this stage
13.	Is the subproject located in a densely populated area?			This cannot be determined at this stage
14.	Is the subproject located on prime agricultural land?			This cannot be determined at this stage
15.	Is the subproject located in an area of tourist importance?			This cannot be determined at this stage
16.	Is the subproject located near a waste dump?			This cannot be determined at this stage
17.	Does the subproject have access to potable water?			This cannot be determined at this stage
18.	Is the subproject located far (1-2 kms) from accessible roads?			This cannot be determined at this stage
19.	Is the subproject located in an area with a wastewater network?			This cannot be determined at this stage
20.	Is the subproject located in the urban plan of the city?			This cannot be determined at this stage
21.	Is the subproject located outside the land use plan?			This cannot be determined at this stage

## CONCLUSION

	High	Substantial	Moderate	Low
RISK CLASSIFICATION OF THE SUBPROJCT				