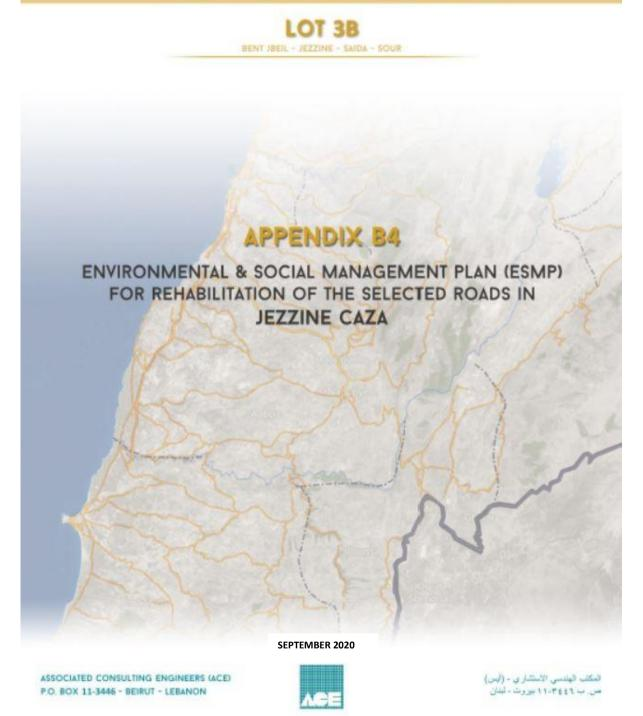
# ROADS & EMPLOYMENT PROJECT



DETAILED ENGINEERING DESIGN FOR THE REHABILITATION OF SELECTED ROAD LINKS IN LEBANON



**Final Report** 

# TABLE OF CONTENTS

Table of Contents2				
List of Tables6				
List of Fig	ures	8		
List of Acr	ronyms	10		
Executive	Summary – Non-Technical Summary	12		
ز غير تقني	ملخص تنفيذي - موج	23		
1. Intro	oduction			
1.1	Project Background			
1.2	Project Rationale			
1.3	Report Objectives			
1.4	Methodology	33		
2. Exist	ting, Legal, Administrative and Policies Framework	34		
2.1	National Environmental and Social Legal Framework	34		
2.2	Institutional	36		
2.3	Environmental Standards	37		
2.3.1	1 Wastewater Discharge Targets	37		
2.3.2	2 Air Emissions Targets	39		
2.3.3	3 Noise Emissions Targets	39		
2.4	Word Bank Policies	40		
2.4.1	1 Safeguards Policies	40		
2.4.2	2 Access to Information	40		
2.4.3	3 Consultation and Disclosure Policy	40		
2.4.4	4 Guidelines and Manuals	40		
2.5	International Treaties and Conventions	41		
2.6	Environmental Health and Safety (EHS) Guidelines of the WB	41		
2.6.1	1 Wastewater and Ambient Water Quality	41		
2.6.2	2 Air Emissions and Ambient Air Quality	42		
2.6.3	3 Noise Management	42		
3. Desc	cription of the Proposed Project	44		
3.1	Location	44		
3.2	Project Activities	51		
3.2.1	1 Road Selection	51		
3.2.2	2 Rehabilitation Works	52		
3.3	Materials and Equipment	54		
3.4	Site Construction Staffing	55		
3.5	Site Facilities	59		

4.		e Environmental & Social Conditions	
	4.1 Pł	iysical Environment	60
	4.1.1	Topography	60
	4.1.2	Geology	60
	4.1.3	Hydrogeology	63
	4.1.4	Climate and Meteorology	65
	4.1.5	Air Quality and Noise	66
	4.1.6	Land Use/Land Cover	68
	4.2 Bi	ological Environment	69
	4.2.1	Flora	69
	4.2.2	Fauna	70
	4.2.3	Ecologically Sensitive Areas	70
	4.3 Sc	cio Economic Environment	72
	4.3.1	Demographic Profile	72
	4.3.2	Economic Activities and Infrastructure	72
	4.3.3	Education Services	75
	4.3.4	Health Services	75
	4.3.5	Cultural Heritage	75
	4.3.6	Road sensitive receptors	77
	4.4 Su	mmary of Baseline	79
5.	Dotonti	al Environmental and Social Impacts	80
٦.		sessment Methodology	
		itential Positive Impacts during Rehabilitation	
		otential Environmental Negative Impacts during Rehabilitation	
	5.3.1	Water and Soil Quality	
	5.3.1	Air Quality, Noise and Light	
	5.3.3	Use of Natural Resources	
	5.3.4	Land Cover	
	5.3.5	Biological Environment (Flora and Fauna)	
	5.3.6	Visual Intrusion	
	5.3.7	Existing Infrastructure	
			00
	<b>5.4</b> PC	-	85
		tential Socioeconomic Impacts during Rehabilitation	
	5.4.1	otential Socioeconomic Impacts during Rehabilitation Potential Labour Influx	85
	5.4.1 5.4.2	otential Socioeconomic Impacts during Rehabilitation Potential Labour Influx Traffic	85 85
	5.4.1 5.4.2 5.4.3	otential Socioeconomic Impacts during Rehabilitation Potential Labour Influx Traffic Social Tension	85 85 85
	5.4.1 5.4.2 5.4.3 5.4.4	otential Socioeconomic Impacts during Rehabilitation Potential Labour Influx Traffic Social Tension Child Labour	85 85 85 86
	5.4.1 5.4.2 5.4.3 5.4.4 5.4.5	otential Socioeconomic Impacts during Rehabilitation Potential Labour Influx Traffic Social Tension Child Labour Cultural Heritage	85 85 85 86 86
	5.4.1 5.4.2 5.4.3 5.4.4 5.4.5 5.4.6	otential Socioeconomic Impacts during Rehabilitation Potential Labour Influx Traffic Social Tension Child Labour Cultural Heritage Traffic & Accessibility	85 85 85 86 86 86
	5.4.1 5.4.2 5.4.3 5.4.4 5.4.5 5.4.6 5.4.7	otential Socioeconomic Impacts during Rehabilitation Potential Labour Influx Traffic Social Tension Child Labour Cultural Heritage Traffic & Accessibility Economic Activities	85 85 86 86 86 86
	5.4.1 5.4.2 5.4.3 5.4.4 5.4.5 5.4.6 5.4.7 5.5 Pc	Potential Socioeconomic Impacts during Rehabilitation Potential Labour Influx Traffic Social Tension Child Labour Cultural Heritage Traffic & Accessibility Economic Activities otential Health and Safety Impacts during Rehabilitation	85 85 86 86 86 86 86 87
	5.4.1 5.4.2 5.4.3 5.4.4 5.4.5 5.4.6 5.4.7	otential Socioeconomic Impacts during Rehabilitation Potential Labour Influx Traffic Social Tension Child Labour Cultural Heritage Traffic & Accessibility Economic Activities	85 85 86 86 86 86 86 87 87

	5.6 F	otential Positive Impacts during Operation	88
	5.6.1	Socioeconomic Environment	88
	5.6.2	Cultural Heritage	88
	5.7 F	otential Negative Environmental Impacts during Operation	88
	5.7.1	Soil & Water Quality	88
	5.7.2	Air Quality	89
	5.7.3	Noise	89
	5.7.4	Use of Natural Resources	89
	5.7.5	Biological Environment	89
	5.7.6	Visual intrusion	90
	5.8 F	otential Health and Safety Impacts during Operation	90
	5.8.1	Traffic and Road Safety	90
	5.9 S	ummary of Potential Impacts	90
6.	Mitiga	tion of Environmental and Social Impacts	
0.	•	nvironmental Mitigation Measures during Rehabilitation	
	6.1.1	Soils and Water Quality	
	6.1.2	Air Quality	
	6.1.3	Noise	
	6.1.4	Use of Natural Resources	
	6.1.5	Land Cover and Biological Environment	
	6.1.6	Visual Intrusion	
	6.1.7	Existing Infrastructure	
		nvironmental Mitigation Measures during Operation	
	6.2.1	Water and Soil Quality	
	6.2.2	Air Quality	
	6.2.3	Noise	
	6.2.4	Use of Natural Resources	97
	6.2.5	Biological Environment and Land Resources	
	6.2.6	Visual Intrusion	
	6.3 S	ocial Mitigation Measures during Rehabilitation	97
	6.3.1	Socioeconomic	97
	6.3.2	Cultural Heritage	100
	6.3.3	Existing Infrastructure	100
	6.4 0	Community and Worker Health and Safety Measures during Rehabilitation	100
	6.4.1	Occupational Health Safety	100
	6.4.2	Community Health and Safety	101
	6.5 S	ocial Mitigation Measures during Operation	102
7.	Enviro	nmental and Social Management and Menitoring Plans	102
7.		nmental and Social Management and Monitoring Plans	
	7.1.1	National Institutions	
	7.1.2	Training	104

7	.2	Environmental and Social Mitigation Plan	105
7	<b>'</b> .3	Monitoring Plan	113
	7.3.1	. Monitoring Plan Implementation	113
	7.3.2	2 Documentation and Reporting	113
	7.3.3	Guidelines for Health and Safety Plan during Rehabilitation	121
8.	Cons	ultation, Disclosure and GRM	122
8	8.1	Public Consultation	122
8	3.2	Grievance Redress Mechanism (GRM)	125
	8.2.1	GRM for Communities	125
	8.2.2	GRM for Workers	127
9.	Cond	lusion	129
9. 10.		lusion	
10.	Bibli		130
10. Anr	Bibli nex 1: I	ography	130 132
10. Anr Anr	Bibli nex 1: I nex 2: (	ography Environmnetal and SOcial Components Along the Road	130 132 137

# LIST OF TABLES

Table 2-1: National Legal Framework related to Project	34
Table 2-2: Relevant Institutions	36
Table 2-3: Limits for Wastewater Discharge into Receiving Water Bodies (MOE Decision 8/1	for 2001)
Table 2-4: NAAQS of MOE Decision 52/1-1996	39
Table 2-5: Permissible Noise Levels in Various Areas	39
Table 2-6: Hours of Work Permitted under Noise Level	39
Table 2-7: Relevant International Treaties and Conventions	41
Table 2-8: WBG EHS and National wastewater effluent quality for the discharge into surface	
bodies	
Table 2-9: WHO Guidelines for Ambient Air Quality of 2005 and NAAQS of MOE Decision 52	
Table 2-10: WHO Noise Level Guidelines Compared to National Levels	
Table 3-1: Proposed Roads within the Caza of Jezzine (Roads 1a and 1c)	
Table 3-2: Percentage of Asphalt Conditions for Each of the Proposed Roads (Based on visua	
Assessment)	
Table 3-3: Materials Used during the Rehabilitation Works	
Table 3-4: Equipment Used during the Rehabilitation Works	55
Table 3-5: Number of Workers for the Different Project Activities	57
Table 3-6: Numbers of the Machinery Drivers	58
Table 4-1: Main geological formations within the study area	60
Table 4-2: Monthly and Yearly Averages of Wind Speed (m/s) and Direction (degrees) registered	ered by
New Nabatiye LARI Station in 2013	66
Table 4-3: Annual Ambient Air Quality at the Project Site for the Year of 2010 (The Roads ar	e Located
on Cells 5, 8 and 9)	67
Table 4-4: Noise Levels Measurements at Site 1 and Site 2 in Jezzine Caza	68
Table 4-5: Visual Classification of Land Use based on Google Maps	68
Table 4-6: Number of Syrian Refugees in the villages through which the proposed roads pas	s 72
Table 4-7: Main agricultural activities and products in the Jezzine Caza	73
Table 4-8: Main farming activities and products in the Jezzine Caza	73
Table 4-9: Main Socio-Economic Activities along the proposed roads	74
Table 5-1: Noise levels emitted from Construction Machinery and Equipment	83

Table 5-2: Summary of Impacts during Rehabilitation Phase	90
Table 5-3: Summary of Impacts during Operation Phase	92
Table 7-1: Environmental and Social Mitigation Plan during Rehabilitation and Operation phases 1	06
Table 7-2: Environmental and Social Monitoring Plan during Rehabilitation and Operation Phases 1	15
Table 8-1: Invited Local NGOs to the Public Hearing and their Activities         1	23
Table 8-2: Consulted International NGOs and their Activities       1	24

# LIST OF FIGURES

Figure 3-1: Overview of Location of Road L3-JE-RD01-a-1, L3-JE-RD01-a-2, L3-JE-RD01-a-3 in Jezzine
Caza
Source: Google Earth, 2019Figure 3-2: Pavement Condition Plan of Road L3-JE-RD01-a-1, L3-JE-RD01-
a-2, L3-JE-RD01-a-3 in Jezzine Caza
Figure 3-3: Overview of Location of Road L3-JE-RD01-c in Jezzine Caza
Figure 3-4: Pavement Condition Plan of Road L3-JE-RD01-c in Jezzine Caza
Figure 3-5: Road L3-JE-RD01-a-1, L3-JE-RD01-a-2, L3-JE-RD01-a-3 (Azour-Tiid-Harf-Btedine El Laqch-
(To Saida-Jezzine Road)
Figure 3-6: Road L3-JE-RD01-a-1, L3-JE-RD01-a-2, L3-JE-RD01-a-3 (Azour-Tiid-Harf-Btedine El Laqch-
(To Saida-Jezzine Road)
Figure 3-7: Road L3-JE-RD01-a-1, L3-JE-RD01-a-2, L3-JE-RD01-a-3 (Azour-Tiid-Harf-Btedine El Laqch-
(To Saida-Jezzine Road)
Figure 3-8: Road L3-JE-RD01-c (Jezzine Kfarhouna Road/Ain Majdlein Road intersection towards Ain
Majdlein)
Figure 3-9: Road L3-JE-RD01-c (Jezzine Kfarhouna Road/Ain Majdlein Road intersection towards Ain
Majdlein)
Figure 3-10: New Pavement Cross Section Scheme53
Figure 4-1 Geology Map of the Study Area62
Figure 4-2 Major Rivers in Jezzine District and Location of Existing Project Road (L3-JE-RD01-a-1, L3-
JE-RD01-a-2, L3-JE-RD01-a-3 and L3-JE-RD01-c)64
Figure 4-3: Climograph of Jezzine at 985 m (Historical Data between 1982-2012)
Figure 4-4: Climograph of Machghara at 1,032 m from LARI Station for the Year 2019
Figure 4-5: The Project Area Divided into Different Cells
Figure 4-6: Road L3-JE-RD01-a-1, L3-JE-RD01-a-2, L3-JE-RD01-a-3 (Azour-Tiid-Harf-Btedine El Laqch-
(To Saida-Jezzine Road)70
Figure 4-7: Location of Jabal El Rihane in reference to the nearest proposed road Jezzine Kfarhouna
Road/Ain Majdlein Road intersection towards Ain Majdlein (L3-JE-RD01-c)
Figure 4-8: Location of Jabal El Rihane in reference to the nearest proposed road Azour-Tiid-Harf-
Btedine El Laqch (To Saida-Jezzine Road) (L3-JE-RD01-a-3)
Figure 4-9: Church along Road Azour-Tiid-Harf-Btedine El Laqch (To Saida-Jezzine Road) (L3-JE-RD01-
a-1)

Figure 4-10: Church along Road Jezzine Kfarhouna Road/Ain Majdlein Road intersection towards Air	n
Majdlein (L3-JE-RD01-c)7	77
Figure 4-11: Nearest Churches, Museum and School to the Roads within Project Area7	78
Figure 7-1: Roads and Employment Project Management Structure 10	)4
Figure 8-1: Grievance Mechanism Process	28

# LIST OF ACRONYMS

AASHTO	American Association of State Highway and Transportation Officials
ACE	Associate Consulting Engineers
BOQs	Bill of Quantities
CBD	Convention on Biological Diversity
CDR	Council of Development and Reconstruction
CEDAW	Convention on the Elimination of All Forms of Discrimination against Women
СО	Carbon Monoxide
CoCs	Codes of Conduct
СОМ	Council of Ministers
EA	Environmental Assessment
EHS	Environmental, Health and Safety
EIA	Environmental Impact Assessment
ESMP	Environmental and Social Management Plans
FHH	Female Headed Household
GBV	Gender Based Violence
GRM	Grievance Redress Mechanism
IBA	Important Bird Area
IFC	International Finance Corporation
ILO	International Labor Organization
LARI	Lebanese Agriculture Research Institute
MOA	Ministry of Agriculture
мос	Ministry of Culture
MOE	Ministry of Environment
MOIM	Ministry of Interior and Municipalities
MOL	Ministry of Labor
MOPWT	Ministry of Public Works and Transportation

NAAQS	National Ambient Air Quality Standards
NGOs	Nongovernmental Organizations
NO	Nitrogen Monoxide
NOx	Nitrogen Oxides
PIU	Project Implementation Unit
PPE	Personal Protective Equipment
REP	Road and Employment project
SEA	Sexual Exploitation and Abuse
SH	Sexual Harassment
UNCCD	United Nations Convention to Combat Desertification
UNFCCC	United Nations Framework Convention on Climate Change
VAC	Violence Against Children
WB	World Bank
WBG	World Bank Group
WHO	World Health Organization

# **EXECUTIVE SUMMARY – NON-TECHNICAL SUMMARY**

## ES1. Introduction

The Council for Development and Reconstruction (CDR) acting as an executing agency on behalf of the Lebanese Council of Ministers (COM) awarded a contract to Associated Consulting Engineers (ACE), hereinafter the Consultant, to prepare the assessment, design and Environmental and Social Management Plans (ESMP) of Lot 3 under Roads and Employment Project (REP). This project is funded by the World Bank (WB).

The Project's main objectives are to enhance the transport connectivity along selected secondary and tertiary road sections in different cazas and to create short-term job opportunities for the Lebanese and Syrian communities. The project will include the rehabilitation of urban and rural stretches of roads from all Lebanese regions. The project covers classified roads in 25 cazas throughout Lebanon with an expected total length of 835 km and grouped in six (6) lots. The project will be implemented over a period of five years.

This document represents an ESMP of the REP in Jezzine Caza and it was prepared according to the WB OP 4.01 (Environmental Assessment). It covers all components of the proposed project during the rehabilitation and operation phase, assesses of the likely environmental and social consequences of a project, and determines the necessary measures to mitigate the negative ones and increase the positive impact on the environment and natural resources throughout a mitigation plan. In addition, the work included the development of a monitoring plan to ensure compliance of the project with environmental and social conditions and regulations. Moreover, public hearing sessions of the project were conducted and included the participation of the public and concerned communities.

## ES2. Existing Policies, Legal and Administrative Framework

The governmental public institutions involved in the different stages of implementation of the roads project as well as its different components are CDR, Ministry of Public Works and Transportation (MOPWT), Ministry of Environment (MOE), Ministry of Labor (MOL), Ministry of Interior and Municipalities (MOIM), Ministry of Agriculture (MOA) and the Ministry of Culture (MOC).

The Project is affected by a number of legislations and regulations covering various sectors including Labour, Environment, Health and Safety, Traffic and Antiquity. The most important legal documents are listed below:

- Labor Law/1946: The Lebanese Labor Code
- Law No. 335/2001: Pursuant to the International Labor Organization ILO Convention No 128
- Decree 8987/2012 Prohibition of employment of minors under the age of 18 in work that may harm their health, safety or morals
- Law 80/2018: Integrated Solid Waste Management
- Decree 3791/2016 on Minimum Wage
- Law 444/2002 Framework Law for Environmental Protection
- Decree 8803/2002 and its amendments: Organization of quarries activity, rehabilitation and licensing procedures
- Decree 11802/2008 Occupational prevention, safety, and health in all enterprises subject to the Code of Labor
- Law 166/1933 amended by Law 37 of 2008: Antiquity Law
- Decree-Law 118/1977 on the Municipal Act

- Law243/2012: New Traffic Law
- Legislative Decree 340/1943: Penal Code
- MOA Decision 3/1 of (1997) Establishment of the Bkassine Pine Forest as a protected forest and Hima

The World Bank Policies and Procedures: OP/BP 4.01on Environmental Assessment, classifies the proposed project under Category 'B' and OP/BP 4.12 on Involuntary Resettlement. However Jezzine Road Project will not include land acquisition or resettlement. In addition to the Public consultation and Disclosure Policy under OP/BP 4.01.

The World Bank Policy governs the public accessibility of information in the Bank's possession. The World Bank allows access to any information in its possession that is not on a list of exceptions.

In addition, some international conventions and treaties are relevant to the project and are as follows: The United Nations Framework Convention on Climate Change (UNFCC), Convention on Biological Diversity (CBD), and International Labour Organization (ILO) Conventions.

## ES3. Description of the Proposed Project

The study area where the proposed roads are located is the Caza of Jezzine of South Lebanon Governorate. The total number of the proposed roads to be rehabilitated under this project is 2 roads with a total length of 15,492 m. All of the roads are already existing and require rehabilitation of various components, including pavement, sidewalks, drainage, safety measures, and street lighting. The selection of the roads was determined by the Cabinet of Ministers in their Meeting Number 32 dated 27/06/2019. The land acquisition did not occur during the design of any road under study.

The proposed project consists of the rehabilitation of existing roads in the Caza of Jezzine. The rehabilitation activities differ for each road depending on the pavement conditions and the road rating that was defined by the consultant.

Determining the condition of the asphalt is important to assign the proper pavement rehabilitation activities. The pavement rehabilitation activities consist of either pavement maintenance or overlay on existing pavement or complete removal of deteriorated pavement and constructing a new one.

The proposed project also consists of other activities beside the pavement rehabilitation works. These activities consist of:

- Construction or improvement of drainage systems
- Construction or improvement of retaining walls
- Installing concrete safety barriers
- Marking lanes and stoppage line
- Adding adequate traffic signs for stoppage give ways as warning signs, mirrors at sharp edges, and other regulatory and warning signs
- Rehabilitating sidewalks
- Repairing street lighting
- Relocation of existing utilities as needed

The duration of the project is 18 months with a one-year liability period. It is assumed that an estimate total number of workers shall range between 150 and 250.

#### ES4. Baseline Environmental and Social Conditions

#### Topography, Geology and Hydrogeology

The Caza of Jezzine is located in the Governorate of South Lebanon and it is about 70 km away from the capital Beirut (IDAL, 2020). Jezzine is the smallest district of the South Lebanon Governorate (IDAL, 2017). The villages of the project area lie between 762 meters to 1,128 meters above sea level (a.s.l). The main geological formation within the study belongs to the following: the Chouf Sandstone formation (C1), the Hammana Formation (C3), the Eocene formation (E2), the Salima Limestone, Portlandian epoch (J7) and the Pleistocene formation (Q). As for the water resources, several water courses are located within the study area along the proposed road Azour-Tiid-Harf-Btedine El Laqch (To Saida-Jezzine Road) (L3-JE-RD01-a-1, L3-JE-RD01-a-2, L3-JE-RD01-a-3) and the road (L3-JE-RD01-c) which is the Jezzine Kfarhouna Road/Ain Majdlein Road intersection towards Ain Majdlein. The hydrological maps representing these water courses and watershed are represented in this report.

#### **Climate and Meteorology**

The village of Jezzine is located in the Caza of Jezzine, specifically along the road (L3-JE-RD01-c) which is the Jezzine Kfarhouna Road/Ain Majdlein Road intersection towards Ain Majdlein. The average annual temperature in the village is 15.3 °C and the average annual precipitation is 1169 mm (climate-data.org, 2020). The historical climate data (1982-2012) of the village Jezzine were represented in a climograph as well as data obtained (temperature, precipitation, wind direction and wind speed) from the Lebanese Agriculture Research Institute (LARI) nearest meteorological stations located in the village of Machghara and New Nabatieh.

## Air Quality and Noise

Ambient air quality of the project area was requested from MOE. Data was available from the UNDP project "Environmental Resources Monitoring in Lebanon 2011-2013" which was conducted across the country including Jezzine. This project was conducted in collaboration with the MoE. The emissions inventory of the Project divided the Lebanese territory into a grid of cells with 5km x 5km each. Annual background average concentrations for criteria pollutants was obtained for each cell. In this project the area surrounding Jezzine is divided into nine cells. For the concentrations of NO<sub>2</sub> in all three cells comply with the national standards and the WHO Guidelines. As for the concentrations of PM<sub>10</sub>, the obtained values were in compliance with the national standards and WHO Guidelines while PM<sub>2.5</sub> in all three cells were not in compliance with the average noise level at 2 sites (one residential and another calm area) were within the national standards for noise limits in residential areas.

#### Land Use/Land Cover

In Jezzine Caza, agricultural activities are seen in different villages as the Caza is characterized with different types of soil and arable lands. The project team has conducted site visits to all the project roads in the Caza of Jezzine in order to collect information about the environmental features along the roads. During the site visits, different kind of trees and areas were observed such as the natural terrains with dense and low vegetation along the roads, in addition to agriculture areas and planted trees. The table below represents the visual classification of land use based on google maps.

Municipality

Land Use

Municipality	Land Use
Azour	Moderately populated with dense trees and vegetation and some agriculture areas
Tiid	Lightly populated with dense trees and vegetation and some agricultural areas
Harf	Scattered houses with dense trees and vegetation and some agricultural areas
Btedine El Laqch	Moderately populated with dense trees and vegetation
Ain Majdlein	Presence of scattered houses with trees, vegetation and some agricultural areas

## **Biological Environment and Ecologically Sensitive Areas**

Jezzine has been known for its pine trees and its agricultural sector (UNDP, 2018). Most of the Jezzine Caza is covered in natural areas. Its location with a variation of elevations, mild climate conditions and different type of soils makes it a distinctive region (IDAL, 2017). The Caza also has important vine yards, vegetable fields and fruit orchards. Trees identified along the proposed roads were mainly Pine trees, Olive trees, Eucalyptus trees, Cypress trees and Oak trees and fruit trees. Land in the Jezzine Caza is also used for significant farming activities and livestock production. The Caza is known for its cattle raising, poultry farming and beekeeping activities.

The Caza of Jezzine hosts Jabal el Rihane which is named as a UNESCO Biosphere Reserve (SOER, 2010), in addition to the 200 Ha Bkassine Pine Forest is listed as a protected forest and Hima (SOER, 2010). Yet, the Jabal el Rihane Reserve is at a distance of 9.4 km away from the road (L3-JE-RD01-c) which is the Jezzine Kfarhouna Road/Ain Majdlein Road intersection towards Ain Majdlein. On the other hand, the Bkassine Pine Forest is at a distance of 1.3 km away from the road Azour-Tiid-Harf-Btedine El Laqch (To Saida-Jezzine Road) (L3-JE-RD01-a-3). (SOER, 2010). The district also hosts abundant water resources, including the Nahr El Awali and the famous Jezzine waterfall. Yet, during the site visits that was conducted in December 2018, none of these ecologically sensitive areas were identified to be in close proximity to the proposed roads.

#### **Demographic Profile**

The Caza of Jezzine, the smallest district of the South Lebanon Governorate (IDAL, 2017), has a population of 25,126 inhabitants, 3,050 and 1,812 of which are registered Syrian Refugees and Palestinian refugees respectively (OCHA, 2016). However, the caza does not host any Palestinian refugee camp. The average household size in the caza is 3.3, the lowest among all the districts, compared to the national average household size in Lebanon of 3.8 individuals (CAS, 2018-2019). The Caza also hosts the largest share of senior persons, 18% compared with the national average of 11% (CAS, 2018-2019). Moreover, the unemployment rate in Jezzine Caza is estimated at 8.3%, less than the national average 11.4% (CAS, 2018-2019). Concerning vulnerable groups, the number of poor<sup>1</sup> Lebanese in Jezzine is 9,125. There is no available information on other groups, such as female headed households (FHH) and people with disabilities. As for the elderly (seniors above the age of 65), they comprise 18% of the total population in the caza compared with the country's national average of 11% (CAS, 2019). The number of Syrian Refugees within the main villages where the proposed roads pass through is 593(UNHCR, 2019). It is worth mentioning that there are no refugee camps in the area, however, the Syrian refugees in the caza are integrated into the community. The refugees are not expected to be affected by proposed projects.

<sup>&</sup>lt;sup>1</sup> Poor is referred to people who are living in bad conditions variously described as marginalised, vulnerable, excluded or deprived. People are in poverty when they are deprived of the basic life conditions such as income, diets, material goods, amenities, standards and services (UNDP, 2006)

## **Economic Activities and Infrastructure**

Most of the Jezzine Caza is covered in natural areas. Its location with a variation of elevations, mild climate conditions and different type of soils makes it a distinctive region (IDAL, 2017). The Caza hosts different agricultural activities and produces a variety of agricultural products (IDAL, 2017). The main agricultural activities and products include vegetables, olives, citrus, apples and grapes. The Caza is also well known for its vast pine forests and vineyards. Moreover, the Caza hosts significant cattle raising, poultry farming and beekeeping activities. In addition, the district has been known for and greatly relies on its handicraft industry and food and beverage industry. During the site visits in December 2018, different observations were recorded along the 2 project roads. All these features were described in the report.

During the site visit electricity lines and streetlights were observed along some of the proposed roads. The area also has water supply networks and wastewater collection networks.

## Education

Jezzine Caza has a total of 11 public schools, five out of which are located in the Jezzine village. The caza maintains a high literacy rate (98%) which is more than the national literacy rate which is 94%. There are two vocational schools in Jezzine, Jezzine Ecole Agricole technique and Maria Aziz Vocational College, yet students usually attend one of Saida's 8 universities (IDAL, 2017). During the site visits, one educational institution was seen in proximity of the road leading to Ain Majdalein.

## **Health Services**

Within the Caza of Jezzine, the Jezzine village hosts the Jezzine Governmental Hospital which is located in the area lying in between the 2 proposed roads. The hospital is at a distance of 1.2 km from the road (L3-JE-RD01-c) which is the Jezzine Kfarhouna Road/Ain Majdlein Road intersection towards Ain Majdlein and at a distance of 3 km from the road Azour-Tiid-Harf-Btedine El Laqch (To Saida-Jezzine Road) (L3-JE-RD01-a-1, L3-JE-RD01-a-2, L3-JE-RD01-a-3). Yet, no hospitals and medical centers were seen near or in proximity of the proposed roads during the site visits. However, the proposed roads might be used to reach to health care facilities in the area.

#### **Cultural Heritage**

Jezzine has been known for its tourist and religious attractions (UNDP, 2018). For example, the Jezzine village hosts many cultural sites such as the Mar Maroun Church, Saydet Al Nabi Church, Evangelical Church, Mar Antonios Church, Saint Coeur Convent, Sports Stadium and a Public Library. In the Azour village there are other cultural sites such as Al-Jamif Citadel and the Old Olive Press. The Btedine El Laqch village is also home to several cultural sites such as Sarcophagi carved in Rocks and the Ruins of an Old Mill (Promenade South Lebanon, n.d.).

As per the Google Maps, there are several churches located in the heart of the Jezzine village are at a distance 1.7 to 2 km away from the proposed road (L3-JE-RD01-c) which is the Jezzine Kfarhouna Road/Ain Majdlein Road intersection towards Ain Majdlein. However, in the Btedine El Laqch village, there is the Saint Joseph Church which is located at only 0.05 km away from the proposed road Azour-Tiid-Harf-Btedine El Laqch (To Saida-Jezzine Road) (L3-JE-RD01-a-1, L3-JE-RD01-a-2, L3-JE-RD01-a-3).

During the site visits, six churches were detected by the team along the proposed roads:

- One church at Sta. 2+680 and one church at Sta. 4+000 along the along the road Azour-Tiid-Harf-Btedine El Laqch (To Saida-Jezzine Road) (L3-JE-RD01-a-1).
- One church at Sta. 1+350, one church at Sta. 1+900, and one church at Sta. 5+650 along the road Azour-Tiid-Harf-Btedine El Laqch (To Saida-Jezzine Road) (L3-JE-RD01-a-2).

• One church at Sta. 3+200 along the road (L3-JE-RD01-c) which is the Jezzine Kfarhouna Road/Ain Majdlein Road intersection towards Ain Majdlein.

## **Summary of Baseline**

During the site visits conducted in December 2018, different kind of trees and areas were observed such as the natural terrains with dense and low vegetation along the roads, in addition to agriculture areas and planted trees. The economic activities that exist along the proposed roads included small facilities and shops in different fields, restaurants, and car maintenance shops.

# ES5. Summary of Potential Environmental and Social Impacts and Mitigation during Rehabilitation and Operation Phases

Potential Impact	Proposed Mitigation	
Enviror	imental Impacts	
Air pollution from emissions of machinery, trucks or open burning activities	Use properly maintained equipment Abide by a dust management plan Water the ground	
Dust pollution from rehabilitation and excavation activities	when extremely windy Mix material in an enclosed space Cover material when transporting	
Noise pollution a result of transportation or delivery of raw materials, trucks movement, concrete mixing, drilling, construction and operation of heavy vehicle movement such as excavators	Maintenance of vehicles and machinery Excavation and any other noisy activity only during working hours Prohibit solid waste disposal into undesignated sites	
Disturbance of nearby areas and animal escape through noise and vibrations		
Contamination of surface water and pollution of ground water from improper disposal of wastewater from workers and of wash water coming from cleaning of machines and equipment	Install temporary structures to prevent runoff from reaching nearby water bodies Avoid working in rainy weather Connect the generated wastewater from workers to the sewage network or to polyethylene tank Discharge the pumped wastewater from the polyethylene tank into nearby operational wastewater treatment plants Prohibit the discharge of wastewater into nearby water bodies under any condition	
Water pollution due to accidental spill of oils and chemicals from trucks and from transportation of chemicals and oils	Prepare and abide by a Spill Prevention & Management Plan Used oil from occasional maintenance of machinery or chemicals must be stored in an appropriate area until it's	
Improper disposal of cut volume may cause contamination of water bodies in rainy weather	collected and disposed in a controlled disposal site Minimize soil exposure time Proper storage of raw material including chemicals and fuel and handling must be on a paved and sealed floor Regular maintenance of vehicles Minimize the use of chemicals Reuse of excavated material whenever possible Disposal of excavated material in controlled disposal site	
Contamination of soil and surface water bodies from the improper disposal of solid waste generated from workers and the used materials, construction waste from excavation and drilling activities	Proper disposal of construction waste in controlled disposal site to be identified by the contractor in coordination with the relevant municipality Proper waste management practices Reuse or recycle the generated	

## Summary of Impacts and Mitigation during Rehabilitation Phase

Potential Impact	Proposed Mitigation
	waste whenever possible Reuse of excavated material whenever possible Disposal of excavated material in controlled disposal site to be identified by the contractor in coordination with the relevant municipality Train workers on waste reduction procedures
High consumption rates of electricity, fossil fuel, etc. contributing to overconsumption and depletion of fuel	Maintenance of the generators and trucks Light in the site offices shut down during the night Construction workers must be trained and provided with awareness sheets on efficient energy use Machinery and equipment must be turned off when not in use
High consumption rates of water for construction related activities Reduction in overall ground and surface water quality due to improper disposal of construction waste	Use water in the most efficient way and reduce wastage Regular site inspection to detect water leakages Whenever possible, use dry-cleaning instead wet cleaning Training and awareness should be raised to workers concerning water usage best practices and water conservation Proper disposal of construction waste
Depletion of natural resources due to the unsustainable extraction of borrowing material (sand,, aggregates,)	Ensure that the borrow material are extracted from legal sites Avoid agricultural lands to extract borrowing material
Socioec	onomic Impacts
Temporary potential Labor Influx	Priority hiring to qualified local community GRM for local communities
Economic Activities and its effect on the livelihood of the shop's owners	Install overpass structures from the road to the shops Proper installation of sign boards Maintain a passing corridor within the alignment to grant access to nearby properties Ensure that access to small shops is not blocked by installing wooden boards where necessary Inform the shops' owners ahead of time about rehabilitation date Timely completion of the rehabilitation phase Ensure access to external GRM
Social tensions in the event of potential labor influx due to discrimination from the local community against the foreign workers	Conduct awareness campaigns for the local community regarding the slight potential of foreign workers influx Inform the local community that worker will sign code of conduct before starting the work GRM for local communities and all relevant stakeholders
Possible unequal wage benefits between local and foreign workers	Ensure that all workers (locals and foreign, skilled and unskilled) shall be compensated and are contracted equally as per the scale of market price rates, have equal contractual benefits and working conditions, and have access to internal GRM
Possible recruitment of children who are under the legal age as workers on the site, especially in the case of the day laborers Disruption of local community to access services	Daily registrations of workers and verification of their age to prevent child labor Abide by the Labor Law Ensure the contractor is aware of the penalties that Labor Law imposes in the case of child labor Oblige the contractor to strictly abide by the Labor Law through the CDR tender documents that should include prohibition of child labor Traffic shall be secured via alternative routes to reach

Potential Impact	Proposed Mitigation
due to construction activities and temporal road closures	relevant destinations in case the works imply the temporary closure of this road Inform the local community about the location of detours, road blockages or diversions through public announcements and proper diversion signage GRM for local communities and all relevant stakeholders
Damage of existing infrastructure	Regular coordination with relevant municipalities especially where new infrastructure project such as the installation of new wastewater network are planned Conducting of trial pits
Potential occurrence of gender-based violence and sexual exploitation and abuse incidents	Draft Code of Conduct (CoCs and the guidelines for a GBV and VAC Action Plan All workers should understand, and sign CoC written in their native language Respond to the reported incidents of sexual abuse exploitation as a matter of priority Regular training on gender-based aspects, internal and external GRM Availability of a GRM with multiple channels to initiate a GBV complaint, which ensures confidential reporting with safe and ethical documenting of GBV cases, including Sexual Exploitation and Abuse (SEA) and Sexual Harassment (SH)
Slight increase in traffic due to the transport of construction materials or due to the material that may fall	Ensure traffic is not blocked during transportation Inform residents and place signs near the working areas Ensure communities have access to GRM
Traffic congestion in the town due to temporal road closure	Cover transported material Abide by traffic regulations Operate well maintained vehicles
Material falling from vehicles during transport may cause traffic accidents or congestion	
Economic Activities and its effect on the livelihood of the shops owners, the visitors of the recreational site and churches	Install overpass structures from the road to the shops and the recreational site entrance and the nearby churches Proper installation of sign boards in culturally appropriate languages and written in clear and understandable manner Timely completion of the rehabilitation phase Ensure access to external GRM
Community and	Worker Health and Safety
Increased traffic, accidents rates and risk on pedestrians	Apply Best Applicable Practices on Road Safety
Accident and injuries to workers and public because of rehabilitation activities	Workers to wear proper safety gear (PPE) Presence of first aid kits (at least three) on the construction site
Dust generation and noise may cause health related problems for workers and disturbance to residents	Inform residents and place signs near the working areas and sensitive areas within the project area (i.e. near schools, medical centers, hospitals and shops) Secure the site and restrict access to it Access to hospitals should not be impeded at no time Proper management of trucks and heavy machinery entering and exiting the construction site Develop a site-specific Public Health and Safety Plan and Occupational Health and Safety Apply Best Applicable Practices on Road Safety

# Summary of Impacts and Mitigation during Operation Phase

Potential Impact	Proposed Mitigation	
Environmental Impacts		
Increased vehicular pollutant levels (CO, NOx, SOx, $PM_{10}$ ) in the area causing public health risks and other impacts on the environment.	Ensure that the road is regularly maintained to ensure good surface conditions Frequent air quality monitoring must be done along the roads area to ensure that ambient air quality parameters are within the standards	
Blockage of drainage systems and overflow of storm water transporting residues and pollutants to nearby water bodies and soils	Ensure that the drainage system is regularly maintained especially before the start of the rainy season and that solid waste is continually collected	
Noise pollution from traffic related noise pollution; vibrations from engines and tires and use of pressure horns disturbing wildlife and nearby residential areas	Installation of signs near sensitive areas to prevent people from using the pressure horns	
Depletion of natural resources (fuel) used for street lighting purposes	Install eco-friendly light fixtures for the streetlight infrastructure to reduce the consumption of non-renewable sources of energy	
Disruption of animal's movement leading to direct mortality or avoidance behavior as a result of increased traffic load in the area	Install speed limit and animal crossing signs at areas were animals cross the roads	
Community a	nd WorkerO Health and Safety	
Increased traffic, accidents rates and risk on pedestrians	Apply Best Applicable Practices on Road Safety	

# ES6.Consultation, Disclosure and GRM

A public hearing was held at the Union of Jezzine Municipalities on Friday, 3 January 2020. The purpose of the hearing was to inform the stakeholders including the municipality representatives, local residents, and the public about the proposed project that will rehabilitate two roads in Jezzine Caza and their accompanying infrastructural works and to take into account their concerns and feedback. A total of Twenty seven people participated in the meeting including 4 women.

During the session, different concerns were raised by the attendees. These are as follows:

- One of the participants asked how will the local community benefit from the proposed project during the rehabilitation phase. Specifically, he asked if CDR would assign contractors from the local community or not. CDR responded by noting that CDR has a list of certified contractors and for this project the contractor must be within this list.
- Questions were raised regarding the origin of the raw material that will be used during the rehabilitation phase. Participants were requesting to purchase the raw material from the local community. CDR responded that if the required raw material is available with the required specifications, the contractor will definitely purchase it from the local community, as he will save more.
- One of the participants raised questions on the timing and budget of the proposed roads in Jezzine caza, which were responded to by the consultant and CDR.
- More than one participant were asking about the criteria that were taken into consideration
  when selecting the roads. The consultant and CDR responded to this comment by noting
  that a study was done for the selection of roads taking into account the current conditions of
  the roads and budget issue. As such, based on this study the current group of roads was
  selected in Jezzine Caza.

- The head of union of Jezzine municipalities noted that in the future other roads will be rehabilitated in the caza from other sources of funds (EIB, JICA, ...)
- It was requested to coordinate with the municipalities before starting the road rehabilitation work not to double the excavation work if the municipality is planning to do any infrastructure project (sewerage networks, electricity cables, etc....). The head of the union responded to this by noting that a meeting will be held in order to identify all the planned infrastructure projects and determine whether these projects interfere with the rehabilitation of the proposed roads or not. The head of the union ensured that if any infrastructure project interferes with the rehabilitation of the proposed roads, no rehabilitation work will be done before finishing the infrastructure work.
- One of the participants requested to plant some trees along the roads and construct retaining walls. This proposal was taken into consideration as a mitigation measure.
- One of the women mentioned that at one of the proposed roads the retaining wall is in poor conditions. She was asking if this project will cover the rehabilitation of this wall. CDR and the consultant responded by ensuring that this will be covered under the proposed project.

Moreover, the women that participated in the women's session expressed the following:

- None of the women voiced out any concerns related to restriction of movement during the rehabilitation works due to the potential influx of workers to the area. However, the women felt that it is important to hire local workers in such projects. The consultant said that they will raise this issue to the contractor.
- All women agreed on the fact that the project will affect the cleanliness of their houses during the rehabilitation phase especially if the proposed road passes near residential areas. However, they said that they will be patient during this phase since the end result will be a safer road to pass on. In any case, the contractor should inform residents of the timing of construction works in order to minimize this impact. This measure has already been included in the ESMP.
- All women felt that it is important to install warning signs during the rehabilitation phase to inform the commuters about road closure or rerouting directions. They also ensured that flash lights must be installed at the project site at night. The consultant said this will be to taken into consideration and will ensure that the contractor will implement all safety measures that were proposed in the design
- They believe that during operation, the project will contribute positively to improving the economy in a direct and indirect way.

In general, the public supports this project and do not see any major environmental, health and safety concerns. It was emphasized that clear communication and transparency is needed throughout the project implementation with widely disseminated GRM in place and awareness of GBV and mitigation measures.

As for NGOs Consultation, this ESMP has targeted them according to their position in Lebanon. They consist of two levels as follows: (1) Local: they are specific to each Caza. . Local NGOs were invited to the hearing however only two NGOs attended the meeting. These are Caritas-Jezzine and Mar Mansour Association. Their mission is to address different concerns and issues among the local society including social, economic, gender equality, environment, poverty, women empowerment, etc. They believe this project can have a positive impact if the associated risks, during both construction and operation phases, are minimized and good practices are put in place and (2) International: They are covering the whole country and their consultation will be applied to all the ESMPs of the REP. These contacted international NGOs are ANERA and ACTED. When the crisis in

Syria erupted in early 2011, numerous International NGOs responded to the humanitarian crisis and worked directly with the Syrian in Lebanon by providing aid and responding to their critical situation.

In addition, it was explained that a formal Grievance Redress Mechanism (GRM) is implemented during both the rehabilitation and operation phases. The purpose of the GRM is to ensure that all feedback and complaints received from stakeholders, customers, employees, contractor staff and the public in general are documented, considered and addressed in an acceptable and timely manner (45 days). All the attendees of the public hearing were informed about this mechanism. The link to the GRM webpage is as follows: http://www.cdr.gov.lb/study/RoadsEmp/RoadsEmp.htm

# ES.7 Conclusion

It was concluded that most of the negative impacts will occur during the rehabilitation phase. These impacts are mainly related to the disruption of nearby residents from the rehabilitation activities along with some impacts on the surrounding environment such as deterioration of soil and water quality if the generated liquid waste and solid waste were not managed properly. In addition to the negative impact on the air quality that might arise as a result of heavy rehabilitation activities especially where new pavement is proposed for the roads, there might also be a negative impact on the traffic movement. On the other hand, job opportunities will be created to the local community during the rehabilitation phase which is considered as a positive impact. However, these impacts are short in term and will diminish as soon as the project is completed. The assessed socioeconomic impacts during the operational phase were mostly positive in nature in terms of traffic and road safety and livelihood improvement within the project area. However, in the long term the proposed project will contribute in increasing vehicular pollutant levels in the area as well as traffic related noise causing public health problems and other impacts on the environment. Nevertheless, the negative environmental impacts that might arise from the rehabilitation of the proposed roads in Jezzine Caza can be minimized and even eliminated through proper management and mitigation practices that were proposed in the report.

# ملخص تنفيذي - موجز غير تقني

## مقدمة

منح مجلس الانماء والاعمار، الذي يعمل كجهة منفذة بإسم مجلس الوزراء اللبناني، عقدا للشركة الإستشاريّة العالمية الهندسية (ACE)، الاستشاري ، لإعداد خطة إدارة بيئية واجتماعية لـ "Lot 3" في اطار مشروع الطرق والعمالة في لبنان الممولة من البنك الدولي.

يهدف هذا المشروع إلى تحسين قطاع الطرق من طرق ثانوية وفرعية في عدة بلدات من كافة الأقضية اللبنانية، وخلق فرص عمل قصيرة الأجل للمجتمعات اللبنانية والسورية. يتضمن المشروع إعادة تأهيل الطرقات الممتدة في المناطق المدنية والريفية في جميع المناطق اللبنانية. يغطي المشروع طرقات مصنفة في ٢٥ قضاء في جميع أنحاء لبنان حيث يبلغ طولها الإجمالي المتوقع ٨٣٥ كيلومترا، موزعة على ست مجموعات وسينفذ المشروع على مدى خمس سنوات.

يمثل هذا التقرير خطة الإدارة البيئية والإجتماعية لقضاء جزين، وقد أعدت الدراسة وفقا لسياسة ضمانات البنك الدولي (سياسة تشغيلية رقم ٤،٠١) (التقييم البيئي). هذا المستند يغطي ايضا جميع عناصر المشروع المقترح خلال مرحلة إعادة التأهيل والتشغيل، ويقيم الأثار البيئية والإجتماعية المحتملة من المشروع ، ويحدد التدابير اللازمة للتخفيف من الآثار السلبية وزيادة الأثر الإيجابي على البيئة والموارد الطبيعية من خلال خطة الإجراءات التخفيفية للأثار السلبية. وإضافة إلى ذلك، يتضمن العمل وضع خطة تحديد وسائل الرصد والمراقبة لضمان إمتثال المشروع .

# السياسات القائمة والإطار القانونى والإداري

المؤسسات الحكومية العامة المعنية بمختلف مراحل تنفيذ مشروع الطرق، فضلا عن مختلف مكوناتها المؤلفة من مجلس الإنماء والإعمار ووزارة النقل ووزارة الأشغال العامة ووزارة البيئة ووزارة العمل ووزارة الداخلية والبلديات ووزارة الزراعة ووزارة الثقافة. يتأثر المشروع بعدد من التشريعات التي تغطى مختلف القطاعات بما في ذلك العمالة والبيئة والصحة والسلامة والسير و الأثار . أهم هذه القو انين مدر جة أدناه: •قانون العمل / ١٩٤٦: قانون العمل اللبناني القانون رقم ٢٠٠١/٣٣٥: عملاً باتفاقية منظمة العمل الدولية رقم ١٢٨ •المرسوم ٢٠١٢/٨٩٨٧ حظر تشغيل القاصرين تحت سن ١٨ سنة في العمل الذي قد يضر بصحتهم أو سلامتهم أو أخلاقهم •المرسوم ٢٠١٦/٣٧٩١ بشأن الحد الأدنى للأجور ·القانون ٢٠٠٢/٤٤٤ القانون الإطاري لحماية البيئة •المرسوم ٢٠٠٢/٨٨٠٣ وتعديلاته: تنظيم نشاط المحاجر وإجراءات التأهيل والترخيص •المرسوم ٢٠٠٨/١١٨٠٢ الوقاية المهنية والسلامة والصحة في جميع الشركات الخاضعة لقانون العمل •القانون ١٩٣٣/١٦٦ المعدل بالقانون ٣٧ لعام ٢٠٠٨: قانون الآثار •المرسوم بقانون ١١٨ لسنة ١٩٧٧ بشأن قانون البلديات القانون ٢٠١٢/٢٤٣: قانون السير الجديد • المرسوم التشريعي ١٩٤٣/٣٤٠: قانون العقوبات قرار وزارة الزراعة ١٩٩٧/١/٣: تحديد غابة الصنوبر في بكاسين غابة محمية وحمى

سياسات و قوانين البنك الدولي: السياسة التنفيذية رقم ٤,٠١ بشأن التقييم البيئي، يصنف المشروع المقترح في إطار الفئة "B" و السياسة التنفيذية رقم ٤,١٢ بشأن إعادة التوطين الجبري (غير أن المشروع لن يشمل حيازة الأراضي أو إعادة التوطين) بالإضافة إلى سياسة أجتماعات الحلقه التشاوريه و عرض النتائج بموجب السياسة التنفيذية رقم٤.٠٤.

تحكم سياسة البنك الدولي سهولة وصول الجمهور إلى المعلومات التي بحوزته. يسمح البنك الدولي بالوصول إلى أي معلومات في حوزته ليست مدرجة في قائمة الاستثناءات. وبالإضافة إلى ذلك، لقد تم عرض في هذا المستند بعض الإتفاقيات والمعاهدات الدولية ذات صلة بالمشروع وهي كما يلي: إتفاقية الأمم المتحدة المتعلقة بإطار العمل بشأن تغير المناخ، واتفاقية التنوع البيولوجي واتفاقيات العمل الدولية.

# وصف المشروع المقترح

يقع المشروع المقترح في قضاء جزين في محافظة لبنان الجنوبية. يبلغ مجموع الطرق المقترحة والتي سيتم إعادة تأهيلها في إطار هذا المشروع طريقان يبلغ طولهما الإجمالي ١٥،٤٩٢ متر. جميع الطرق موجودة سابقا وتتطلب إعادة تأهيل لمختلف مكوناتها بما في ذلك من الطبقات الإسفلتية والاساس، الأرصفة، عبارات لتصريف مياه الأمطار و شبكات إنارة. ولقد اختيرت الطرقات من خلال إجتماع مجلس الوزراء رقم ٣٢ بتاريخ ٢٠١٩/٦/٢٧. لم يتم إستملاك أراضي أثناء تصميم أي طريق ضمن المشروع.

يتضمن المشروع المقترح إعادة تأهيل طرق موجودة سابقا في قضاء جزين. وتختلف أنشطة إعادة التأهيل بالنسبة لكل طريق حسب ظروف الطبقات الإسفلتية والاساس و تصنيف الطرق التي حددها الإستشاري.

بهدف تحديد أنشطة إعادة التأهيل المناسبة، من المهم در اسة حالة الطبقات الإسفلتية والاساس. وتتألف أنشطة إعادة تأهيل الطرق: صيانة أو غشاء الطبقات الإسفلتية القائم أو إزالة الطبقات الإسفلتية المتدهورة بالكامل واعادة انشاءها من جديد.

ويتضمن المشروع المقترح أيضا أنشطة أخرى إلى جانب أعمال إعادة التأهيل. وتتألف هذه الأنشطة من:

- تأمين/تأهيل أقنية، عبارات لتصريف مياه الأمطار
  - تأمين/تأهيل جدر إن دعم إستنادية
    - تأمين/تأهيل حواجز سلامة جانبية
      - تخطيط الطرقات
  - تأمین/تأهیل إشارات سیر و إشارات تحذیر
    - تأهيل أرصفة
    - تأهيل شبكات إنارة
    - نقل المرافق الموجودة حسب الحاجة

تمتد مدة المشروع علّى فتّرة ١٨ شهرًا بالإضافة إلى مدة عام واحد لفترة الصيانة. من المفترض أن يتراوح العدد التقديري الإجمالي للعمال بين ١٥٠ و٢٥٠

الوضع البيئى والاجتماعى الحالى

# التضاريس والجيولوجيا والهيدروجيولوجيا

يقع قضاء جزين في محافظة جنوب لبنان على بعد ٧٠ كيلومترا تقريبا من العاصمة بيروت. يذكر أن جزين هي أصغر قضاء في محافظة جنوب لبنان. وتقع الطرق في جزين ضمن ارتفاع يتراوح بين ٧٦٢ مترا و ١،١٢٨ مترا فوق مستوى سطح البحر. ينتمي التكوين الجيولوجي الرئيسي داخل منطقة الدراسة إلى ما يلي: (Chouf Sandstone (C1), سطح البحر (C3), Eocene (E2), Salima Limestone, Portlandian epoch (J7) Hammana Formation (C3), Eocene (E2), Salima Limestone, Portlandian epoch (J7) (Q) and Pleistocene وفيما يتعلق بمصادر المياه، توجد عدة مصادر مائية داخل منطقة المشروع خاصة على طول الطرق عازور - تييد - حرف - بتدين اللقش (إلى طريق صيدا – جزين) (-L3-RD01-a-1, L3-JE-RL لاحل الطرق عازور - تييد خرف - بتدين اللقش (إلى طريق صيدا – جزين) (-L3-JE-RD01-a-1, L3-JE) مجدلين باتجاه طريق جزين كفر حونة (التقرير الخرائط الهيدرولوجية التي تمثل هذه المصادر المائية وأحواض المياه.

المناخ والأرصاد الجوية

نقع قرية جزين في قضاء جزين، وتحديدا على طول الطريق (L3-JE-RD01-c) وهي طريق تقاطع جزين كفرحونة/عين مجدلين - باتجاه عين مجدلين. ويبلغ متوسط درجة الحرارة السنوية في القرية ١٥,٣ درجة مئوية، ويبلغ متوسط هطول الأمطار السنوي ١،١٦٩ ملم. ووُضعت البيانات المناخية (١٩٨٢-٢٠١٢) لقرية جزين في رسم بياني مناخي وكذلك في البيانات (درجة الحرارة والهطول واتجاه الرياح وسرعة الرياح) التي تم الحصول عليها من أقرب محطة أرصاد جوية في قرية مشغرة التابعة لمصلحة الأبحاث العلمية الزراعية (LARI).

## جودة الهواء والضوضاء

لقد اخذت البيانات المتعلقة بجودة الهواء المحيطة بمنطقة المشروع من وزارة البيئة من خلال مشروع برنامج الأمم المتحدة الإنمائي ٢٠١١-٢٠١٢. تم تنفيذ هذا المشروع بالتعاون مع وزارة البيئة حيث تم تقسيم المناطق إلى عدة خلايا (٥ كم × ٥ كم لكل منهما) في العديد من المناطق اللبنانية وضمنها جزين. تم الحصول على متوسط تركيز ات الخلفية السنوية للملوثات لكل خلية. في هذا المشروع تنقسم المنطقة المحيطة بجزين إلى تسع خلايا. بالنسبة لمنطقة المشروع المعنية، تمر الطرق المقترحة، بثلاث خلايا فقط. وقد أظهرت النتائج في منطقة المشروع أن تركيز ات ثاني أكسيد النيتروجين (NO2) في جميع الخلايا متوافق مع المعايير الوطنية و معايير منظمة الصحة العالمية. اما فيما يتعلق بتركيز ات المواثق (NO2، أظهرت القيم التي تم الحصول عليها انها متوافقة مع معايير منظمة الصحة العالمية. الخاصة بنوعية الهواء لكن لم يكن الحال نفسه لقيم مستوى الضوضاء في المعايير الم تكن ضمن المعايير. أما بالنسبة لمستوى الضوضاء في المنطقة لم يكن الحال نفسه لقيم مستوى الضوضاء في المعايي التي أكسيد النيتر وجين لم يكن الحال نفسه لقيم مستوى الضوضاء في المعايير منظمة الصحة العالمية. أما فيما يتعلق بتركيز ات لم يكن الحال نفسه لقيم مستوى الضوضاء في المونية و معايير منظمة الصحة العالمية الما ميما ينع لم يكن الحال نفسه لقيم مورا من النها متوافقة مع معايير منظمة الصحة العالمية المنوى الموضاء في المنطقة لم يكن الحال نفسه لقيم والتي تم الحصول عليها انها متوافقة مع معايير منظمة الصحة العالمية الحاصة بنو عية الهواء لكن لم يكن الحال نفسه لقيم والتي تم الحصول عليها الما تكن ضمن المعايير. أما بالنسبة لمستوى الضوضاء في المنطقة المعايير الوطنية لمستوى الضوضاء في الموقعين التي أجريت فيهم القياسات (أحدهما سكني والآخر هادئ)انها ضمن

# غطاء الأرض

توجد في قضاء جزين أنشطة زراعية في مختلف القرى نظرًا بتميّز أراضيها بأنواع مختلفة من التربة و خوصبة عالية. وقد قام فريق المشروع بزيارة ميدانية إلى جميع طرق المشروع في جزين من أجل جمع المعلومات عن المعالم البيئية على طول الطرق. وخلال زيارة الموقع، تم رصد أنواع مختلفة من الأشجار والمناطق ذات الغطاء النباتي المرتفع والمنخفض على طول الطرق، بالإضافة إلى المناطق الزراعية والأشجار المزروعة. يمثل الجدول التالي التصنيف البصري لاستخدام الأراضي استنادا إلى خرائط جوجل.

غطاء الأرض	البلدية
ذات كثافة سكانية متوسطة – وجود مناطق زراعية مع غطاء نباتي مرتفع	عازور
قليلة السكان مع وجود مناطق زراعية – مع غطاء نباتي متوسط	تبيد
وجود منازل متفرقة مغطاة بغطاء نباتي مرتفع وجود مناطق زراعية	حرف
ذات كثافة سكانية متوسطة – مع غطاء نباتي مرتفع	بتدين اللقش
وجود منازل متفرقة - مغطاة بغطاء نباتي مرتفع- وجود مناطق زراعية	عين مجدلين

## البيئة البيولوجية والمناطق الحساسة إيكولوجيا

تعرف جزين بأشجار الصنوبر وبقطاعها الزراعي. ومعظم قضاء جزين مغطى بالمناطق الطبيعية. تعتبر جزين منطقة مميزة لاختلاف الارتفاعات فيها واعتدال مناخها ولوجود أنواع مختلفة من التربة كما يوجد في القضاء حقول و بساتين واسعة من الكروم و الفواكه والخضروات إما الأشجار التي تم تحديدها على طول الطرق المقترحة فهي أشجار الصنوبر، وأشجار الزيتون، وأشجار الكينا، وأشجار السرو، وأشجار السنديان. كما تستخدم الأراضي في جزين في أنشطة زراعية هامة وإنتاج المواشي. وتشتهر بنشاطات تربية الماشية وتربية الدواجن وتربية النحل.

يجود أيضافي قضاء جزين منطقة جبل الريحان، التي سميت باسم محمية المحيط الحيوي التابعة لليونسكو ، بالإضافة إلى غابة الصنوبر في بكاسين المدرجة ضمن قائمة الغابات المحمية. ومع ذلك ، تقع محمية جبل الريحان على مسافة 3.4 كلم من الطريق (L3-JE-RD01-c) و هو تقاطع طريق جزين كفر حونة / طريق عين مجدلين باتجاه عين مجدلين. من ناحية أخرى ، تقع غابة بكاسين على بعد ١,٣ كلم من الطريق عازور -تعيد-حرف-بتدين اللقش (إلى طريق صيدا جزين)

يتميز القضاء أيضا بموارد مائية وفيرة، منها نهر الاوالي وشلال جزين الشهير. ومع ذلك، لم يلاحظ أي من هذه المناطق الحساسة إيكولوجيا خلال زيارات الموقع لمشاريع الطرق المقترحة. ومع ذلك ، خلال زيارات الموقع التي أجريت في كانون الأوّل ٢٠١٨ ، لم يتم تحديد أي من هذه المناطق الحساسة بيئيًا بالقرب من الطرق المقترحة.

## الديموغرافيا

يبلغ عدد سكان قضاء جزين الذي يعتبر أصغر قضاء في محافظة جنوب لبنان، ٢٥،١٢٦ نسمة، منهم ٣،٠٥٠ و ١،٨١٢ لاجئا سوريا وفلسطينيا مسجلين على التوالي. ومع ذلك ، فإن القضاء لا يستضيف أي مخيم للاجئين الفلسطينيين. ويبلغ متوسط حجم الأسرة في القضاء ٣,٣ ، وهو أدنى مستوى بين جميع الأقضية، مقارنة بالمتوسط حجم الأسرة في لبنان البالغ ٣,٨ فردا ويستضيف القضاء ٣,٣ ، وهو أدنى مستوى بين جميع الأقضية، مقارنة بالمتوسط حجم بالمتوسط الوطني البالغ ١١ في المائة. و علاوة على ذلك، يقدر معدل البطالة في قضاء جزين بنسبة ٣.٨ في المائة، مقارنة أقل من المتوسط الوطني ١١, في المائة. وعلاوة على ذلك، يقدر معدل البطالة في قضاء جزين بنسبة ٣.٨ في المائة، أي أقل من المتوسط الوطني ١١,٤ في المائة. اما فيما يتعلق بالفئات الضعيفة ان أعداد الفقراء في القضاء ٣.٩ شخص. ولا يوجد معلومات متاحة عن الفئات الأخرى مثل الأسر التي ترأسها امرأة والأشخاص ذوي الحاجات الخاصة. أما كبار السن (كبار السن فوق ٢٥ سنة) فهم يشكلون ١٨٪ من إجمالي السكان في القضاء مقارنة بالمتوسط الوطني البالغ ١١٪. ويبلغ عدد اللاجئين السوريين في القرى الرئيسية التي يمر بها الطريق المقتار حاص. الموسلي الوطني المائة ، المائة الفر عالي ترأسها مرأة والأشخاص ذوي الحاجات الخاصة. أما كبار السن (كبار السن فوق ٢٥ سنة) فهم يشكلون ١٨٪ من إجمالي السكان في القضاء مقارنة بالمتوسط الوطني البالغ ١١٪. ويبلغ عدد اللاجئين السوريين في القرى الرئيسية التي يمر بها الطريق المقتر ح ٥٩٠. لحدير بالذكر أنه لا توجد مخيمات للاجئين في المنطقة ، لكن اللاجئين السوريين في القضاء مقارنة بالمتوسط

# الأنشطة الإقتصادية والبنية التحتية

معظم قضاء جزين مغطى بالمناطق الطبيعية. تعتبر جزين منطقة مميزة لاختلاف الارتفاعات فيها و اعتدال مناخها ولوجود أنواع مختلفة من التربة. يستضيف القضاء أنشطة زراعية مختلفة وينتج مجموعة متنوعة من المنتجات الزراعية وتشمل الأنشطة والمنتجات الزراعية الرئيسية مثل الخضروات والزيتون والحمضيات و التفاح والعنب. وتعرف أيضا بغاباتها الواسعة من الصنوبر والكروم. وهناك وجود أأنشطة كبيرة لتربية الماشية وتربية الدواجن وتربية النحل. وبالإضافة إلى ذلك، كانت المنطقة معروفة وتعتمد اعتمادا كبيرا على صناعتها الحرفية وصناعتها الغذائية والمشروبات. وخلال زيارة الموقع في كانون الأول ٢٠١٨، سجلت ملاحظات مختلفة على طول طريق المشروع. وقد ورد وصف كل هذه السمات في التقرير.

خلال الزيارة تم ملاحظة خطوط الكهرباء وأضواء الشوارع على طول بعض الطرق المقترحة. كما يوجد بالمنطقة شبكات لإمداد المياه وشبكات لجمع مياه الصرف الصحي.

## قطاع التعليم

يوجد في قضاء جزين ١١ مدرسة رسمية، منها ٥ مدارس في قرية جزين. و يحافظ القضاء على نسبة تعليم عالية ، إذ تبلغ نسبة معرفة القراءة والكتابة فيها ٩٨ في المائة، أي أكثر من نسبة معرفة القراءة والكتابة في لبنان التي تبلغ ٩٤ في المائة. توجد مدرستان مهنيتان في جزين" مدرسة جزين التقنية للزراعية "، وكلية ماريا عزيز المهنية، إلا أن الطلاب عادة ما يحضرون واحدة من ٨ جامعات في صيدا. وخلال زيارة الموقع، لم تكن هناك مؤسسات تعليمية على مقربة من الطرق مع ذلك ، يمكن استخدام الطرق المقترحة للوصول إلى المؤسسات التعليمية. وبالتالي ، قد تتأثر الحركة المرورية بسبب أعمال إعادة التأهيل.

# قطاع الرعاية الصحية

داخل قضاء جزين، تستضيف قرية جزين مستشفى جزين الحكومي في المنطقة الواقعة بين الطريقين المقترحين. ويقع المستشفى على بعد ١,٢ كيلومتر من الطريق(L3-JE-RD01-c) و هو تقاطع طريق جزين كفرحونا/عين مجدلين باتجاه عين مجدلين و على مسافة ٣ كيلومترات من طريق (عازور تعيد-حرف-بتدين اللقش) إلى طريق صيدا – جزين.(L3-JE-RD01-a-1, L3-JE-RD01-a-2, L3-JE-RD01-a-3). ومع ذلك، لم يشاهد الفريق أي مستشفيات أو مراكز طبية بالقرب من الطرق المقترحة خلال زيارة الموقع ومع ذلك ، يمكن استخدام المقترحة للوصول إلى مؤسسات الرعاية الصحية وقد تؤثر أعمال إعادة التأهيل على حركة المرور والوصول إلى هذه المواقع.

## التراث الثقافي

عرفت جزين بمعالمها السياحية والدينية. فعلى سبيل المثال، تضم قرية جزين العديد من المواقع الثقافية مثل كنيسة مار مارون، وكنيسة سيدة النبي، والكنيسة الإنجيلية، وكنيسة مار أنطونيوس، ودير القلبين الأقدسين وملعب ومكتبة عامّة. وفي قرية عازور، توجد مواقع ثقافية أخرى مثل قلعة الجاميف ومعصرة زيتون. كما تضم قرية بتدين اللقش عدة مواقع ثقافية مثل التابوت الذي نحت في الصخور وآثار الطاحونة القديمة. ووفقا لخرائط جوجل، توجد عدة كنائس تقع في قلب قرية جزين على بعد ١,٧ إلى ٢ كيلومتر من الطريق المقتر ح-L3-JE-RD01) )، وهو طريق جزين كفر حونا/تقاطع طريق عين مجدلين باتجاه عين مجدلين. ولكن ، في قرية بتدين اللقش، توجد كنيسة القديس يوسف التي تقع على بعد ٥,٠٠ كيلومتر فقط من الطريق المقترح عازور - تبيد - حرف - بتدين اللخ (إلى طريق صيدا - جزين)-L3-JE) درد. حرف من الطريق المقترح عازور - تبيد القام، توجد كنيسة القديس يوسف التي تقع على بعد د. در من من الطريق المقترح عازور الماد علي الماد الله (إلى طريق صيدا - جزين)-L3-L3-L3 درد. حرف من الطريق المقترح عازور - تبيد الماد الماد من الله (إلى طريق صيدا - جزين)-L3-L3-L3

وُخلال زيارة الموقع، اكتشف الفريق ستة كنائس على طول طرق المشروع :

- كنيسة واحدة على محطة ٢+٨٠٠ وكنيسة واحدة على محطة ٤+٠٠٠ على طول الطريق عازور تبيد حرف بتدين اللقتش (إلى طريق صيدا جزين)(L3-JE-RD01-a-1)
  - كنيسة واحدة على محطة ١+٥٠٠، كنيسة واحدة على محطة ١+٥٠٠، وكنيسة واحدة على محطة L3-JE
     ٢٥٠+٥ على طول طريق عازور تييد حرف بتدين اللقتش (إلى طريق صيدا جزين)-L3-JE
     RD01-a-2
    - کنیسة واحدة على محطة ٣+٢٠٠ على طول الطريق (L3-JE-RD01-c) تقاطع طريق جزين كفر حونا/عين مجدلين باتجاه عين مجدلين.

# ملخص الوضع الحالي

وخلال زيارة الموقع في كانون الأول ٢٠١٨، تم تحديد أنواع مختلفة من الأشجار والمناطق ذات الغطاء النباتي الكثيف والمنخفض على طول الطرق، بالإضافة إلى المناطق الزراعية والأشجار المزروعة. وشملت الأنشطة الاقتصادية التي تم تنفيذها على طول الطرق المقترحة منشآت ومتاجر صغيرة في مختلف المجالات، ومطاعم ومحلات لصيانة السيارات.

# موجز الآثار البيئية والاجتماعية المحتملة والتدابير التخفيفية خلال مرحلتى إعادة التأهيل والتشغيل

التدايي التخفيفية	1*51
التداپیل ا <del>لتخدیدی</del> . . ة	الاسر
	uni Stadiinto taliinto taleinto ta
ستخدام معدات خاضعة لصيانة بشكل صحيح	
لالتزام بخطة إدارة الغبار	
ري الأرض عندما تكون الرياح شديدة	
مزج المواد في أمكان مغلقة	
لخطية المواد عند النقل	
صيانة المركبات والألات	تلوث الضوضاء الناجم عن نقل أو المواد الخام وحركة الشاحنات
حصر الحفر وأي نشاط ضوضائي خلال ساعات العمل فقط	والحفر وتشغيل المركبات الثقيلة مثل الحفارات
حظر التخلص منَّ النفايات الصلبةَ في مواقع غير مخصصة	انزعاج الحيوانات والسكان في المنطقة المجاورة من الضوضاء
	والارتجاجات
يركيب هياكل مؤقتة لمنع الجريان السطحي للمياه من الوصول	
لى المياه السطحية القريبة	
بي ي. تجنب العمل في الطقس الممطر	
 نببك مياه الصرف الناتجة عن العمال بشبكة الصرف الصحي أو	
خزان البولي إيثيلين	
ا والع الح ي يد يل تصريف مياه الصرف الصحى المضخ من خزان البولي إيثيلين	
لى محطات معالجة مياه الصرف الصحى القريبة	
من تصريف مياه الصرف الصحى الى المياه السطحية القريبة	
مع مسریف مید (مصرف (مسلی این امید) (مسلی السری) احت أي ظرف	
يت بي طرب لاستعداد والالتزام بخطة منع الانسكاب وإدارته	
الاستعادة والإسرام بعضة ملع الإستناب وبدارك. تخزين الزيوت المستعملة والناتجة عن صيانة الآلات أو المواد	
لكيميائية في منطقة مناسبة حتى يتم جمعها والتخلص منها في تعديد المقدمة	<b>n</b> 1
موقع خاضع للرقابة تارا ـ قرت التربين التربية	
تقليل وقت التعرض للتربة	
جب تخزين المواد الخام بما في ذلك المواد الكيميائية والوقود	
على أرضية معبدة ومغلقة	

ملخص للآثار البيئية والاجتماعية والاقتصادية المحتملة والتدابين التخفيفية خلال مرحلة إعادة التأهيل:

التدابير التخفيفية	الآثار
الصيانة الدورية للمركبات	
التقليل من استخدام المواد الكيميائية	
للعلي عن استعدام المواد المحفورة كلما أمكن ذلك إعادة استخدام المواد المحفورة كلما أمكن ذلك	
التخلص من المواد المحفورة عند المثل ذلك التخلص من المواد المحفورة في المكبات الخاضعة للرقابة	
التخلص السايم من مخلفات البناء في المكبات الخاصعة للرقابة.	
	للوت العربية والمعية المسطحية بنسبب التخليص عير المسيم من النفايات الصلبة الصادرة عن العمال والمواد المستعملة، ومخلفات
ريحديدها من خبل المعاول بالتنسيق مع البندية المعلية إدارة النفايات بالممارسات المناسبة	
دارة التقايات بالمعارسات المعاسبة. إعادة استخدام أو إعادة تدوير النفايات الناتجة كلما أمكن ذلك	البتاع التاجمة على أعمال الكفر
إعادة استحدام أورجادة تدوير التقايات أتناجه كلما أمكل دلك	
إعادة استخدام المواد المحفورة علما أمكن لنك لتخلص من المواد المحفورة في المكبات الخاضعة للرقابة	
لتحلص من المواد المحقور ، في المحبات الخاصعة للرقابة رتحديدها من قبل المقاول بالتنسيق مع البلدية المعنية	
ندريب العمال على إجراءات تخفيف النفايات صيانة المولدات والشاحنات	
طفاء الأضواء في مكاتب الموقع أثناء الليل نسبي ال الذل بتنسب مأ اترات بعد من المرابع	
دريب عمال البناء وتزويدهم بأوراق التوعية حول الاستخدام الفعال للطاقة	
ايقاف تشغيل الألات والمعدات عند عدم استخدامها استندار الربار اكثر الرابية كذارة بالتقابل مديرون	
استخدام المياه بأكثر الطرق كفاءة والتقليل من هدرها	
فحص الموقع بانتظام للكشف عن أي تسرب للمياه	
استخدم التنظيف الجاف بدلاً من التنظيف الرطب كلما أمكن	
نبغي رفع مستوى التدريب والتوعية للعاملين بشأن أفضل	
لممارسات لاستخدام المياه والحفاظ عليها	
التخلص السليم من مخلفات البناء	
	إستخراج مواد الخام واستنفاد الموارد الطبيعية (الرمل، البحص، /
جنب الأراضي الزراعية لاستخراج مواد الخام	
	اقتصادي و
إعطاء أولوية التوظيف الى المجتمع المحلي المؤهل	
ألية مراجعة الشكاوي (GRM) للمجتمعات المحلية	
ركيب هياكل مؤقتة من الطريق إلى المحلات التجارية	
نأكد من عدم حظر الوصول إلى المتاجر الصغيرة من خلال	
نركيب ألواح خشبية كما يستلزم	
إبلاغ أصحاب المحلات مسبقًا عن موعد إعادة التأهيل	
نركيب لوحات الإشارات بشكل صحيح	
الانتهاء من مرحلة إعادة التأهيل في الوقت المناسب	
تظيم حملات توعوية للمجتمع المحلي بشأن احتمال تدفق العمال	
لاجانب	
لبلاغ المجتمع المحلي أن العامل سيوقع على على شروط قواعد	
لسلوك قبل ذكر العمل	
الية مراجعة الشكاوي (GRM) للمجتمعات المحلية وجميع	
أصحاب المصلحة المعنيين	
	توترات إجتماعية نتيجة تصور أن العمال الأجانب يحصلون على
لمهارات أولا) متعاقد معهم على قدم المساواة وفقًا لجدول أسعار	<b>C 1</b>
السوق، ولديهم مزايا تعاقدية وظروف عمل متساوية، وإمكانية	
لناكد من الوصول إلى ألية مراجعة الشكاوي (GRM)	
التسجيلات اليومية للعمال والتحقق من سنهم لمنع عمل الأطفال	<b>C 1</b>
لالتزام بقانون العمل	
التأكد من أن المقاول على علم بالعقوبات التي يفرضيها قانون	
العمل في حال عمل الأطفال	
العمل في حال عمل الأطفال إلزام المقاول بالنقيد الصارم بقانون العمل من خلال وِثائق	
العمل في حال عمل الأطفال الزام المقاول بالتقيد الصارم بقانون العمل من خلال وثائق المناقصة التابعة لمجلس الإنماء والإعمار التي يجب أن تتضمن	
العمل في حال عمل الأطفال إلزام المقاول بالتقيد الصارم بقانون العمل من خلال وثائق المناقصة التابعة لمجلس الإنماء والإعمار التي يجب أن تتضمن حظر عمل الأطفال	
العمل في حال عمل الأطفال الزام المقاول بالتقيد الصارم بقانون العمل من خلال وثائق المناقصة التابعة لمجلس الإنماء والإعمار التي يجب أن تتضمن	تعزر وصول المجتمع المحلي إلى الخدمات بسبب أنشطة اعادة

التدابير التخفيفية	الآثار
الطريق	
إبلاغ المجتمع المحلى عن موقع الطرق المقفلة أو التحويلات من	
خلال الإعلانات العامة ولافتات التحويل المناسبة	
ألية مر أجعة الشكاوي (GRM) للمجتمعات المحلية وجميع	
أصحاب المصلحة المعنيين	
التنسيق المنتظم مع البلديات المعنية خاصبة عندما يتم التخطيط	ضرر على البنية التحتية القائمة
لمشروع البنية التحتية الجديدة مثل تركيب شبكة جديدة لمياه	
الصرف الصحي	
إجراء حفر تجريبية	
مسودة مدونات السلوك والمبادئ التوجيهية لخطة عمل للعنف	
القائم على النوع الاجتماعي (GBV) والعنف ضد الأطفال	واستغلال جنسي بسبب تدفق اليد العاملة
(VAC)	
على جميع العمال التوقيع على مدونات قواعد السلوك المكتوبة	
بأغتهم الأم	
الرد على حوادث الاستغلال الجنسي المبلغ عنها واعطائها	
الأولوية	
تدريبات منتظمة على الجوانب القائمة على نوع الجنس وآلية سياحية الذكار م (CDNA) داناية منابعية	
مراجعة الشكاوي (GRM) داخلية وخارجية تأكرين ترفي التربيل قرال كلم (CRM) برقن ابتربيت درت	
تأكد من توفر ألية مراجعة الشكاوي (GRM) مع قنوات متعددة الديشكي مشترات بالبنز ما النزر ما النزري الابترام (CDN) .	
لبدء شكوى تتعلق بالعنف المبني على النوع الاجتماعي (GBV) ،	
والتي تضمن إعداد تقارير سرية مع توثيق أمن وأخلاقي لحالات العنف المبنى على النوع الاجتماعي ، بما في ذلك الاستغلال	
والاعتداء الجنسيين (SEA) والتحرش الجنسي (SH)	
	إزدحام المرور في المناطق المعنية بسبب نقل مواد البناء والمواد
إعلام السكان ووضع لافتات بالقرب من مناطق العمل	التي قد تسقط أو بسبب الإغلاق المؤقت للطرق
م الم المجتمعات إلى ألية مراجعة الشكاوي (GRM)	
تغطية المواد المنقولة	-
الالتزام بقواعد المرور	حوادث مرور أو إزدحام نتيجة سقوط مواد من المركبات أثناء
تشغيل المركبات التي تتم صيانتها جيدًا	
	الأنشطة الاقتصادية وتأثيرها على حياة أصحاب المحال التجارية
المواقع الترفيهية والكنائس	* · · · · · · · · · · · · · · ·
تركيب لوحات الإشارات بشكل صحيح و باللغات المناسبة	
الواضحة والمفهومة للمجتمع الانتباب بريسا تباجات التأديل فسالية تسالينا بري	
الانتهاء من مرحلة إعادة التأهيل في الوقت المناسب التأكد بين المحمد إسال آلدة مداجمة الشكام (2000)	
التأكد من الوصول إلى ألية مراجعة الشكاوي (GRM) لمهنية و المحتمعية	المحقو السلامة ا
تمهيه، والمجمعية. تطبيق أفضل الممارسات المطبقة على السلامة على الطرق	<b>`</b>
لطبيق المصال المصار سات المطبقة على السرمة على الطرق على العمال ارتداء معدات الحماية الشخصية (PPE) المناسبة	ريادة حرك المرور ومعددت الحوادك والمحاطر على المساه الحوادث والإصابات التي تلحق بالعمال بسبب أنشطة التأهيل
على العمان (ريداع معاد المعادي المعلمية (ريداع) المناسبة. وجود عدّة الإسعافات الأولية (ثلاثة على الأقل) في موقع البناء	
وجود عنه، ومتعادات الرونية (كرك على الرق) في موقع البناع إعلام السكان ووضع لافتات بالقرب من مناطق العمل والمناطق	
الحساسة ضمن طرق المشروع (بالقرب من المدارس، المراكز	وليه منه ومصوف م في يتبع في منتقل القريبين في المقيمين القريبين
الصحية، المستشفيات والمحلات التجارية)	
ضمانة عدم الوصول الي موقع المشروع	
لا ينبغي إعاقة الوصول إلى المستشفيات في أي وقت من الأوقات	
الإدارة السليمة للشاحنات والأليات الثقيلة التي تدخل وتخرج من	
موقع البناء	
وضع خطة للصحة العامة والسلامة الخاصة بالموقع والصحة	
والسلامة المهنية	
تطبيق أفضل الممارسات المطبقة على السلامة على الطرق	

ملخص للأثار البيئية والاجتماعية و الاقتصادية المحتملة والتدابير التخفيفية خلال مرحلة التشغيل: الآثار

Associated Consulting Engineers

التدابير التخفيفية	الآثار
يبئي	الر
تأكد من صيانة الطريق بانتظام لضمان ظروف سطح جيدة	زيادة مستويات تلوث الهواء في المنطقة مما يسبب مخاطر
إجراء مراقبة متكررة لجودة الهواء على طول منطقة الطرق	صحية عامة وآثار أخرى على البيئة
للتأكد من أن جودة الهواء المحيط تقع ضمن المعايير	
التأكد من أن صيانة نظام الصرف بانتظام خاصة قبل بداية	انسداد شبكات الصرف وتدفق مياه الأمطار الناقلة للملوثات
موسم الأمطار وأن النفايات الصلبة تجمع باستمرار	إلى المسطحات المائية والتربة المجاورة
تركيب لافتات بالقرب من المناطق الحساسة لمنع الناس من	تلوث الضوضاء الناجم عن حركة المركبات وارتجاجاتها
استخدام أبواق السيارات	واستخدام الأبواق التي تزعج السكان في المناطق السكنية
	القريبة والحياة البرية
تركيب إضاءة صديقة للبيئة لإضاءة الشوارع لتقليل استهلاك	استنفاد الموارد الطبيعية (الوقود) المستخدمة لإضاءة
مصادر الطاقة غير المتجددة	الشوارع
وضع علامات تحديد السرعة وعلامات عبور الحيوانات في	تعطيل حركة الحيوانات مما يؤدي إلى الموت المباشر أو
المناطق حيث تعبر الطرق	تجنبها بسبب زيادة حركة مرور ألمركبات في المنطقة
المهنية والمجتمعية	الصحة والسلامة
تطبيق أفضل الممارسات المطبقة على السلامة على الطرق	زيادة حركة المرور ومعدلات الحوادث والمخاطر على
	المشاة

# اجتماعات الحلقة التشاورية وعرض النتائج

عقدت جلسة مشاركة عامة في اتحاد بلديات جزين يوم الجمعة، ٣ كانون الثاني/يناير ٢٠٢٠. وكان الغرض من هذه الجلسة اهو إبلاغ أصحاب المصلحة (بما في ذلك المنظمات غير الحكومية في منطقة المشروع)، بالمشروع المقترح لإعادة تأهيل طريقان في قضاء جزين وما يصاحبها من أعمال اخرى، ومراعاة ملاحظاتهم. وشارك في الاجتماع ٢٧ شخصا، منهم ٤ سيدات، اثنتان يعملن في القطاع العام في قضاء جزين. خلال الجلسة، أثار الحضور مخاوف مختلفة. سأل المشاركون كيف سيستغيد المجتمع المحلي من المشروع المقترح خلال مرحلة إعادة التأهيل ، و ما إذا كان مجلس الإنماء والإعمار سيعين مقاولين من المجتمع المحلي أم لا رد مجلس الإنماء والإعمار بالإشارة إلى أن المجلس لديه قائمة بالمقاولين المعتمدين ولهذا المشروع ويجب أن يكون المقاول ضمن هذه القائمة.و قد سأل أكثر من مشارك عن المعايير التي تم أخذها في الاعتبار عند اختيار الطرق. ورد الخبير الاستشاري ومجلس الإنماء والإعمار على هذا التعليق بالإشارة إلى أنه تم إجراء در اسة لاختيار الطرق مع مراعاة الظروف الحال الطرق والميز انية. وأشار رئيس اتحاد بلديات جزين إلى أنه سيتم في المستقبل إعادة تأهيل طرق أخرى في القضاء من مصادر تمويل. وقد طُلب التنسيق مع البلديات قبل البدء في أعمال إعادة تأهيل الطرق لعدم اعادة أعمال الحفر إذا كانت البلدية تخطط للقيام بأي مشروع للبنية التحتية (شبكات الصرف الصحي ، كابلات الكهرباء ، إلخ ...). طلب أحد المشاركين غرس بعض الأشجار على طول الطرق وُبناء الجدران الاستنادية حاصة أن الجدار الحاجز في أحد الطرق المقترحة في حالة سيئة. ورد مجلس الإنماء والإعمار والاستشاري بضمان تغطية هذا المشروع المقترح. أما بالنسبة للتأثيرات التي قد تنجم عن إعادة تأهيل الطرق ، فإن الجمهور لا يرى أي مخاوف بيئية وصحية وسلامة. وتم التأكيد على أن التواصل الواضح والشفافية مطلوبان طوال فترة تنفيذ المشروع من خلال نشر آلية إعادة إعمار غزة ونشرها على نطاق واسع والتّوعية بالعنف المبنى على النوع الاجتماعي وتدابير التخفيف.

بالإضافة، لم تعرب أي من النساء اللواتي شاركن في جلسة عن أي مخاوف بشأن تقييد الحركة أثناء أعمال إعادة التأهيل بسبب احتمال تدفق العمال إلى المنطقة.و اعتقدت المشاركات أنه خلال فترة إعادة التأهيل ، سيسهم المشروع بشكل إيجابي في تحسين اقتصاد المجتمع المحلي. في الواقع ، كانوا يقولون إن العمال سيشترون الطعام والسلع من منطقة المشروع وأنهم قد يستأجرون شققًا خلال مرحلة إعادة التأهيل. اتفقت جميع النساء على حقيقة أن المشروع سيؤثر على نظافة منازلهم خلال مرحلة إعادة التأهيل الطريق المقترح بالقرب من المناطق السكنية. ومع ذلك ، قالوا إنهم سيكونون صبورين خلال هذه المرحلة لأن النتيجة النهائية ستكون طريقًا أكثر أمانًا للمرور..

تمت المشاورات مع المنظمات غير الحكومية في هذه الخطة الإدارية البيئية والاجتماعية وفقًا لموقعها في لبنان وتمثل هذه المنظمات مستويين (١) المحلية: وهي مخصصة لكل قضاء. ولقد دعيت المنظمات غير الحكومية المحلية إلى جلسة الاستماع ، وحضر ها فقط كاريتاس-جزين وجمعية مار منصور. وتتمثل مهمتهم في معالجة مختلف القضايا في المجتمع المحلي، بما في ذلك المسائل الاجتماعية والاقتصادية والمساواة بين الجنسين والبيئة والفقر وتمكين المرأة. و يعتقدون أن هذا المشروع يمكن أن يكون له تأثير إيجابي إذا تم تقليل المخاطر المصاحبة ، خلال كل من مرحلتي الناء و ووضع الممارسات الجيدة موضع التنفيذ و(٢) الدولية: وهي تغطي كل البلد وستطبق المشاورة معها على جميع الدراسات البيئية لمشاريع الطرق والعمالة في لبنان. يجدر الذكر الى انه عندما اندلعت الأزمة في سوريا في مطلع عام ٢٠١١، إستجابت العديد من المنظمات الدولية غير الحكومية للأزمة الإنسانية وعملت بشكل مباشر مع السوريين في لبنان من خلال تقديم المساعدات والاستجابة لأوضاعهم الحرجة.

وبالإضافة إلى ذلك، نُفذّت آلية مراجعة الشكاوى (GRM) خلال مرحلتي اعادة التأهيل والتشغيل. والغرض من هذا هو ضمان توثيق جميع الملاحظات والشكاوى الواردة من المعنيين والزبائن والمقاول والموظفين وللعامة، والنظر فيها ومعالجتها بطريقة مقبولة وفي الوقت المناسب (٤٥ يوم). بالاضافة، لقد تمّ إبلاغ جميع الحاضرين خلال جلسة المشاركة العامة بهذه الآلية. تم إبلاغ جميع الحاضرين في جلسة المشاركة العامة بهذه الآلية. الرابط إلى صفحة : GRM http://www.cdr.gov.lb/study/RoadsEmp/RoadsEmp.htm

# الخلاصة

معظم الآثار السلبية للمشروع يتوقع أن تحدث خلال مرحلة إعادة التأهيل. هذه الآثار تتعلق بإزعاج السكان القريبين من أنشطة إعادة التأهيل إلى جانب بعض الآثار على البيئة المحيطة، مثل تدهورنو عية التربة و المياه إذا لم تتم إدارة النفايات السائلة والنفايات الصلبة بشكل سليم. اضافة إلى ذلك فهناك أثر سلبي على نوعية الهواء نتيجة أعمال اعادة التأهيل خاصة عند إز الة الطبقات الإسفلتية المتدهور بالكامل و اعادة انشاءها من جديد و قد يكون هناك أيضًا تأثير سلبي على حركة المرور. ومن ناحية أخرى سيتم توفير فرص العمل للمجتمع المحلي خلال مرحلة اعادة التأهيل اليرابي على ايجابيا. و لكن تعتبر هذه الآثار قصيرة الأمد وستتقلص بمجرد انهاء المشروع. اما الأثار الاجتماعية والإقتصادية التي تقييمها خلال مرحلة التشغيل فهي إيجابية في معظمها من حيث تحسين حركة المرور والسلامة العامة على الطرقات وتحسين الاحوال الاقتصادية في منطقة المشروع. لكن المشروع ما الآثار الاجتماعية والإقتصادية التي تق ملوثات اللهواء في المنطقة فصيرة الأمد وستتقلص محرد انهاء المقروع. اما الآثار الاجتماعية والإقتصادية التي تق ملوثات الهواء في المنطقة فصيرة الأمر وعائمة من حيث تحسين حركة المرور والسلامة العامة على الطرقات وتحسين الاحوال الاقتصادية في منطقة المشروع. لكن المشروع المقترح سيسهم على المدى الطويل في زيادة مستويات ملوثات اللهواء في المنطقة فضلا عن الضوضاء المتصلة بحركة المرور التي تسبب مشاكل صحية عامة وآثارا أخرى على البيئة. ومع ذلك، يمكن التقليل من الآثار البيئية السلبية التي قد تنشأ عن اعادة تأهيل الطرق المقترحة في قضاء جزين بل واز التها من خلال ممارسات خطة ادارة البيئة و المجتمع و الاجراءات الاحترازية المقترحة في التقرير.

# 1. INTRODUCTION

# 1.1 **Project Background**

The Council for Development and Reconstruction (CDR) acting as an executing agency on behalf of the Lebanese Council of Ministers (COM) awarded a contract to Associated Consulting Engineers (ACE), hereinafter the Consultant, to prepare the assessment, design and Environmental and Social Management Plans (ESMP) of Lot 3 under Roads and Employment Project (REP) – *See more about the Project in Section 3.* 

The Roads and Employment Project is funded by the World Bank (WB). Its objectives are (1) to improve transport connectivity along select paved road sections and (2) to create short term jobs for Lebanese and Syrians. The project covers classified roads<sup>2</sup> in 25 Cazas<sup>3</sup> throughout Lebanon with an expected total length of 835 km and grouped in six (6) lots. The project will be implemented over a period of five years.

This report represents the ESMP of the REP in Jezzine Caza that is part of Lot 3.

# 1.2 **Project Rationale**

Lebanon has a total of around 8,000 km of roads along with a highway network linking the country with Syria (WFP, 2016). Despite this large road network coverage, a significant percentage of these roads is in poor condition. This situation hinders local and economic development mainly in rural and lagging regions, where the condition of the main network is worse than the national average. Moreover, this state has been aggravated by the influx of Syrian refugees which has significantly increased traffic and the utilization of the road network (CDR, 2018). As such, the proposed project aims to improve the efficiency of road sector expenditures through the prioritization of road works and the improvement of road asset management techniques (CDR, 2018).

The Project's main objectives are to enhance the transport connectivity along selected secondary and tertiary road sections in different cazas and to create short-term job opportunities for the Lebanese and Syrian communities. The project will include the rehabilitation of urban and rural stretches of roads from all Lebanese regions.

The specific objectives of the project are as follows:

- Providing road reconstruction/rehabilitation and road safety activities such as pavement structure, retaining walls, drainage systems, edge safety barriers, repairing street lighting, marking and traffic signing;
- Creating job opportunities for the local community by engaging them in several rehabilitation activities;
- Promoting gender workforce equality to the extent possible through encouragement of employment of both genders within the project.

<sup>&</sup>lt;sup>2</sup>Classified roads are based on the official Ministry of Public Works road classification which

classifies the roads in Lebanon as primary, secondary or tertiary.

<sup>&</sup>lt;sup>3</sup>Lebanon is divided administratively into three levels: Governorates (محافظات), cazas or districts (أقضية), and municipalities (بلديات). There are eight governorates, 26 districts, and 1,029 municipalities in the country (as of the 2016 municipal elections).

# **1.3 Report Objectives**

Pursuant to the World Bank OP 4.01 (Environmental Assessment), this ESMP report seeks to satisfy the following objectives:

- Describe all components of the proposed project;
- Identify relevant environmental and social national, international and WB policies and regulations;
- Conduct public consultation to identify public concerns regarding the project and to feed into project design to the extent possible;
- Describe baseline environmental and socio-economic conditions within the study area;
- Identify the significant positive and negative environmental and social impacts associated with the implementation of the proposed project;
- Propose mitigation / enhancement measures for the identified impact whenever possible;
- Facilitate informed decision making, including setting the environmental terms and conditions for implementing the proposed project;
- Develop a plan to monitor the identified impacts and their associated mitigation measures;
- Develop an institutional setup along with capacity building requirements.
- Develop a Grievance Redress Mechanism (GRM)

# 1.4 Methodology

This ESMP of the REP in Jezzine Caza that is part of Lot 3 was prepared to cover all components of the proposed project during the rehabilitation and operation phases, to assess the likely environmental and social consequences of a project, and to determine the necessary measures to mitigate the negative ones and increase the positive impact on the environment. As such, the task was initiated by conducting site visits and a literature review in order to determine the current environmental and social conditions (such as hydro-geological and groundwater quality, air meteorological data, biological and socio-economic conditions, and cultural heritage sites), along with relevant local and WB legislations, guidelines, and standards. The review also included the identification and assessment of the suggested alternatives to the project.

In addition, the environmental team communicated closely with the technical team in order to obtain the necessary information on both the status of each road, as well as the proposed rehabilitation activities, thus describing the proposed project in a thorough manner. In terms of the assessment, negative and positive impacts were identified and mitigation measures were proposed to address the negative ones. As such, an ESMP was developed and included a monitoring plan, which is needed to ensure compliance of the project with environmental and social conditions and regulations.

Furthermore, the scope of work also included the development of an institutional setup to ensure that the project implementers have sufficient technical and human resources available to effectively undertake the environmental management and monitoring tasks. As for the participation of the public and concerned communities, this was done through a public hearing in a central location during which stakeholders and local community were invited to participate.

# 2. EXISTING, LEGAL, ADMINISTRATIVE AND POLICIES FRAMEWORK

# 2.1 National Environmental and Social Legal Framework

The rehabilitation of roads involves a variety of activities that need to abide by national legislations that are enforced by various government institutions. Table 2-1 describes a legal framework governing the REP for Lot 3 in Jezzine Caza, taking into consideration that no land acquisition or expropriation will be required during its implementation.

Year	Law <sup>4</sup> / Decree <sup>5</sup> / Decision <sup>6</sup>	Title	Relevant Provisions		
	Labor				
1946	Labor Law	The Lebanese Labor Code	The Labor Law covers the industrial accident prevention and compensation. It regulates the minimum wage, the minimum age of employment based on their ages and the workplaces, resting periods and vacations for adolescent workers. It also sets the working hours, and the penal code regulation of strikes and lock out in essential employments		
2001	Law No. 335	Pursuant to International Labor Organization (ILO) Convention No 128	This ratified convention addresses the minimum age of employment		
2002	Law No. 400	Pursuant to the ILO Convention No 138	Elimination of the worst form of child labor		
2012	Decree 8987	Prohibition of employment of minors under the age of 18 in work that may harm their health, safety or morals	This Decree restrict the employment of minors under the age of 18 in activities and works that can be harmful to their health, morals and that can limit their education		
2016	Decree 3791	Minimum Wage	Raises the minimum daily wage to 20\$/day		
	Environment				
1933	Decree 2761	The prohibition of wastewater discharge into water streams	States the characteristics of channels and reservoirs where wastewater is discharged. In addition to the prohibition of its discharged into natural environment		
1974	Decree 8735	Conservation of Public Hygiene	Solid waste management including collection and disposal is under the control of the municipality. It restricts disposal of wastes in public or private lands adjacent to roads and residential districts		
1996	Law 558	Protection of forests	Classifies protected forests and defines the		

# Table 2-1: National Legal Framework related to Project

<sup>4</sup>Lebanon's legislative body is represented by the Lebanese Parliament that approves and issues Laws.

<sup>5</sup>Lebanon's executive body is represented by the Council of Ministers (COM) and is headed by the Presidency of the Council of Ministers. The COM enacts regulations in the form of Decisions (denoted COM Decision Number) and Decrees. <sup>6</sup>Decisions are issued by a specific minister and are limited to the affairs of the ministry that promulgated it. Ministerial Decisions are subject specific.

Year	Law <sup>4</sup> / Decree <sup>5</sup> / Decision <sup>6</sup>	Title	Relevant Provisions	
			prohibited activities and works into the mentioned forests. It also contains offences and penalties	
1996	MOE Decision 52/1	Requirements to protect air, water, and soil pollution	Allowable noise level according to type of areas and the permissible duration of exposure	
1997	MOA Decision 3/1	Establishment of the Bkassine Pine Forest as a protected forest and Hima	The Project area is located nearby the AlHibariye Village at a distance of 1.3 km away from the road Azour-Tiid-Harf-Btedine El Laqch (To Saida-Jezzine Road) (L3-JE-RD01-a-3)	
2001	MOE Decision 8/1	Revised standards for air emissions, liquid effluents and wastewater treatment plants	The decision sets limits for discharge of wastewater into water bodies	
2002	Law 444	Framework Law for Environmental Protection	Protect the national environment against all forms of degradation, air and water and soil pollution, and the promotion of sustainable use of natural resources and conservation of biodiversity	
2002	Decree 8803 and its amendments	Organizes the activity of quarries and crushers, licensing procedures, as well as the operation, management and rehabilitation of quarries.	Ensures the provision of construction material and the disposal of construction waste comply with the decree	
2018	Law 77	Water Law	Tackles protection of water resources from pollution and management and monitoring of public wastewater treatment facilities	
2018	Law 78	Air Quality Law	The investment in any facility or establishment that emanate foul or toxic odors should abide by the different environmental conditions issued by a decision from MOE	
2018	Law 80	Integrated Solid Waste Management	Covers the management of non-hazardous and hazardous waste, and responsibilities and penalties related to violations of waste management laws	
	Health and Safety			
2008	Decree 11802	Occupational prevention, safety, and health in all enterprises subject to the Code of Labor	Provides the general regulations for the prevention of occupational hazards and accidents, and the promotion of health and safety in all industrial establishments subject to the Labor Law. These cover prevention and safety, occupational health, the safe use of chemicals at work, as well as occupational noise standards	
		Cultural and Mu	nicipal	
1933	Law 166 amended by law 37 of 2008	Antiquity Law	This law defines heritage and antiquity, identifies its ownership, states legislation for excavation and judicial procedures due to violation	

Year	Law <sup>4</sup> / Decree <sup>5</sup> / Decision <sup>6</sup>	Title	Relevant Provisions
1977	Decree-Law 118	Municipal Act	Defining the responsibilities of municipalities
2008	Law 37	Cultural Policy Law	Any archaeological artefact located in Lebanon and deemed to be of historical, artistic, architectural or anthropological significance by the Ministry of Culture must be protected
	Traffic		
2012	Law 243	New Traffic Law	Provide general driving rules and defines the penalties upon violation of the law
		General	
1943	Legislative Decree 340	Penal Code	The law defines the type of crimes such as rape; lewd acts by threat, violence, or against minors; and other similar crimes. It also states punishments and legality of penalties
1991	Law 58	Expropriation law	States general and specific provisions for land acquisition. Also is includes improvement tax resulting from the implementation of public works
2017	Law 53	Amendment of Penal Code	Under sexual violence Article 522 of the Penal Code exonerated a perpetrator of kidnapping and adultery who married his victim. This was repealed in this law

In terms of the national legal requirements for speed limits, Lebanon uses the American Association of State Highway and Transportation Officials (AASHTO) 7<sup>th</sup> edition "Policy on Geometric Design of Highways and Streets" of 2018, which leaves designers to select the design speed which is appropriate for the roadway and correlate the various features of the design. The selected design speed should realistically represent actual or anticipated operating speeds and conditions on the roadway being designed or studied.

It is worth mentioning here that Decree No. 8633/2012 about Fundamentals of Environmental Impact Assessment (EIA) is not relevant to the Project since this latter is not categorized under either Annex I or II of the EIA Decree.

# 2.2 Institutional

Numerous governmental public institutions will be involved in the different stages of the ESMP of the REP. They are described in Table 2-2, along with their mandate and relevant responsibilities.

Institution	Main Role	Relevant Role
Council for	Securing funding for projects,	Securing funds for rehabilitation of road
Development &	allocating funds to different	networks, issuing invitations for tenders and
Reconstruction (CDR)	government agencies, supervising	awarding construction contracts
	the execution of plans and	
	contributing to the rehabilitation	
	of public institutions	
Ministry of Public	Management of all public roads,	Under the MOPWT, the Directorate General of
Works and	for developing a sustainable	Roads and Buildings is in charge of the design,
Transportation	strategy for the transportation	execution and maintenance of roads, bridges,

Table 2-2: Relevant Institutions

Institution	Main Role	Relevant Role
(MOPWT)	sector, road and street plans	walls and water channels. It is responsible for
	within cities and villages	land use planning and cleaning the sides of the
		roads from wastes
Ministry of	Safeguard natural and	Setting regulations and standards, and
Environment (MOE)	environmental resources in	approving implementation and the
	Lebanon	development of projects sustainably
Ministry of Agriculture	The Forestry and Natural	Under decision 476/1 dated 2012 gives
(MOA)	Resources Administration of	permissions for cutting trees for rehabilitation
	MOA is responsible for	purposes
	constructing public parks and	
	afforestation work in all state	
	lands including communal and	
	private lands. Providing	
	assistance for the	
	implementation of afforestation	
	and reforestation and soil	
	conservation, water conservation	
	and the investment in public and	
	forests	
Ministry of Labor	Responsible for all labor issues. It	Responsible for ensuring that the labor law is
(MOL)	prepares, coordinates and	applied for all workers present on the working
	executes legislations in the labor,	sites
	trade union and social fields	
Ministry of Interior and	The MOIM is responsible for	The MOIM is responsible for law enforcement
Municipalities (MOIM)	internal policy affairs and	and stopping infractions and violations and
/ Municipalities	maintenance of the system and	oversees the affairs and operations of local
	security, supervises governorates	authorities. On the other hand, responsibilities
	affairs, villages, districts, electors,	of municipalities include general programs of
	elective councils, municipalities	works, cleanliness, health, water, lighting
	and municipal federations,	projects, the implementation, rectifying and
	parties and associations. The municipalities and the Union	enlarging of roads, transportation organizing. In addition, it includes preparation of general
	of municipalities represent the	plans related to sanitary projects, maintenance
	level of local government with	of infrastructure including wastewater
	legal status, financial and	networks, as well as working for the protection
	administrative independence,	of the environment
	which exercises powers and	of the environment
	responsibilities over the territory	
	it is granted by law	
Ministry of Culture	Responsible for the protection of	Any artefacts of potential historical importance
(MOC)	heritage, antiquities, arts,	that can be found on a rehabilitation site fall
(	literature, cultural industries and	under the jurisdiction of the Directorate
		-
	historical property in Lebanon.	General of Antiquities at the MOC

# 2.3 Environmental Standards

# 2.3.1 Wastewater Discharge Targets

Table 2-3 represents the allowable contaminants concentration for wastewater when discharged into the surface water bodies, sea, or wastewater network according to the MOE decision 8/1 dated 30/1/2001.

# Table 2-3: Limits for Wastewater Discharge into Receiving Water Bodies (MOE Decision 8/1 for 2001)

COD (dichromate)500Total Phosphorus10 nTotal Nitrogen760 nSuspended solids600AOX5Detergents-Coliform Bacteria 370 C-in 100 ml <sup>8</sup> -SalmonellaeAbseHydrocarbons20 nPhenol Index5 mg	C mg/l mg/l ng/l mg/l mg/l ence ng/l g/l ng/l	Water Bodies           non           6-9           300C           25 mg/l           125 mg/l           10 mg/l           30 mg/l           60 mg/l           5           3 mg/l           2,000           Absence           20 mg/l           0.3 mg/l           30 mg/l	Sea         non         6-9         350C         25 mg/l         125 mg/l         10 mg/l         30 mg/l         60 mg/l         5         3 mg/l         2,000         Absence         20 mg/l         0.3 mg/l
pH6-9Temperature3500BOD (5 day 20°C)125COD (dichromate)500Total Phosphorus10 mTotal Nitrogen760 mSuspended solids600AOX5Detergents-Coliform Bacteria 370 C-in 100 ml <sup>8</sup> -SalmonellaeAbseHydrocarbons20 mPhenol Index5 mg	C mg/l mg/l ng/l mg/l mg/l ence ng/l g/l ng/l	6-9 300C 25 mg/l 125 mg/l 10 mg/l 30 mg/l 60 mg/l 5 3 mg/l 2,000 Absence 20 mg/l 0.3 mg/l	6-9 350C 25 mg/l 125 mg/l 10 mg/l 30 mg/l 60 mg/l 5 3 mg/l 2,000 Absence 20 mg/l 0.3 mg/l
Temperature3500BOD (5 day 20°C)125COD (dichromate)500Total Phosphorus10 nTotal Nitrogen760 nSuspended solids600AOX5Detergents-Coliform Bacteria 370 C-in 100 ml <sup>8</sup> -SalmonellaeAbseHydrocarbons20 nPhenol Index5 mg	mg/l mg/l ng/l mg/l mg/l ence ng/l g/l ng/l	300C 25 mg/l 125 mg/l 10 mg/l 30 mg/l 60 mg/l 5 3 mg/l 2,000 Absence 20 mg/l 0.3 mg/l	350C 25 mg/l 125 mg/l 10 mg/l 30 mg/l 60 mg/l 5 3 mg/l 2,000 Absence 20 mg/l 0.3 mg/l
BOD (5 day 20°C)125COD (dichromate)500Total Phosphorus10 nTotal Nitrogen760 nSuspended solids600AOX5Detergents-Coliform Bacteria 370 C-in 100 ml <sup>8</sup> -SalmonellaeAbseHydrocarbons20 nPhenol Index5 mg	mg/l mg/l ng/l mg/l mg/l ence ng/l g/l ng/l	25 mg/l 125 mg/l 10 mg/l 30 mg/l 60 mg/l 5 3 mg/l 2,000 Absence 20 mg/l 0.3 mg/l	25 mg/l 125 mg/l 10 mg/l 30 mg/l 60 mg/l 5 3 mg/l 2,000 Absence 20 mg/l 0.3 mg/l
COD (dichromate)500Total Phosphorus10 nTotal Nitrogen760 nSuspended solids600AOX5Detergents-Coliform Bacteria 370 C-in 100 ml <sup>8</sup> -SalmonellaeAbseHydrocarbons20 nPhenol Index5 mg	mg/l ng/l mg/l mg/l ence ng/l g/l ng/l	125 mg/l 10 mg/l 30 mg/l 60 mg/l 5 3 mg/l 2,000 Absence 20 mg/l 0.3 mg/l	125 mg/l 10 mg/l 30 mg/l 60 mg/l 5 3 mg/l 2,000 Absence 20 mg/l 0.3 mg/l
Total Phosphorus10 nTotal Nitrogen760 nSuspended solids600AOX5Detergents-Coliform Bacteria 370 C-in 100 ml <sup>8</sup> -SalmonellaeAbseHydrocarbons20 nPhenol Index5 mg	ng/l ng/l mg/l ence ng/l g/l ng/l	10 mg/l 30 mg/l 60 mg/l 5 3 mg/l 2,000 Absence 20 mg/l 0.3 mg/l	10 mg/l 30 mg/l 60 mg/l 5 3 mg/l 2,000 Absence 20 mg/l 0.3 mg/l
Total Nitrogen760 nSuspended solids600AOX5Detergents-Coliform Bacteria 370 C-in 100 ml <sup>8</sup> -SalmonellaeAbseHydrocarbons20 nPhenol Index5 mg	ng/l mg/l ence ng/l g/l ng/l	30 mg/l 60 mg/l 5 3 mg/l 2,000 Absence 20 mg/l 0.3 mg/l	30 mg/l 60 mg/l 5 3 mg/l 2,000 Absence 20 mg/l 0.3 mg/l
Suspended solids600AOX5Detergents-Coliform Bacteria 370 C-in 100 ml <sup>8</sup> -SalmonellaeAbseHydrocarbons20 mPhenol Index5 mg	mg/l ence ng/l g/l ng/l	60 mg/l 5 3 mg/l 2,000 Absence 20 mg/l 0.3 mg/l	60 mg/l 5 3 mg/l 2,000 Absence 20 mg/l 0.3 mg/l
AOX5Detergents-Coliform Bacteria 370 C-in 100 ml^8-SalmonellaeAbsectionHydrocarbons20 mPhenol Index5 mg	ence ng/l g/l ng/l	5 3 mg/l 2,000 Absence 20 mg/l 0.3 mg/l	5 3 mg/l 2,000 Absence 20 mg/l 0.3 mg/l
Detergents-Coliform Bacteria 370 C-in 100 ml^8-SalmonellaeAbsectionHydrocarbons20 mPhenol Index5 mg	ng/l g/l ng/l	3 mg/l 2,000 Absence 20 mg/l 0.3 mg/l	3 mg/l 2,000 Absence 20 mg/l 0.3 mg/l
Coliform Bacteria 370 C in 100 ml8-SalmonellaeAbseHydrocarbons20 nPhenol Index5 mg	ng/l g/l ng/l	2,000 Absence 20 mg/l 0.3 mg/l	2,000 Absence 20 mg/l 0.3 mg/l
in 100 ml <sup>8</sup> - Salmonellae Abse Hydrocarbons 20 m Phenol Index 5 mg	ng/l g/l ng/l	Absence 20 mg/l 0.3 mg/l	Absence 20 mg/l 0.3 mg/l
Hydrocarbons20 nPhenol Index5 mg	ng/l g/l ng/l	20 mg/l 0.3 mg/l	20 mg/l 0.3 mg/l
Phenol Index 5 mg	g/l ng/l	0.3 mg/l	0.3 mg/l
	ng/l	-	
	-	30 mg/l	
Oil and grease 50 n	/1		30 mg/l
Total Organic Carbon (TOC) 750	mg/I	75 mg/l	75 mg/l
Ammonia (NH4+) -		10 mg/l	10 mg/l
Silver (Ag) 0.1 r	mg/l	0.1 mg/l	0.1 mg/l
Aluminum (Al) 10 n	ng/l	10 mg/l	10 mg/l
	mg/l	0.1 mg/l	0.1 mg/l
Barium (Ba) 2 mg		2 mg/l	2 mg/l
	mg/l	0.2 mg/l	0.2 mg/l
Cobalt (Co) 1 mg	-	0.5 mg/l	0.5 mg/l
Chromium total (Cr) 2 mg	-	2 mg/l	2 mg/l
Hovavalant Chromium	mg/l	0.2 mg/l	0.2 mg/l
Copper total(CU) 1 mg	g/l	0.5 mg/l	1.5 mg/l
Iron total (Fe) 5 mg	-	5 mg/l	5 mg/l
	5 mg/l	0.05 mg/l	0.05 mg/l
Manganese (Mn) 1 mg		1 mg/l	1 mg/l
Nickel total [Ni) 2 mg		0.5 mg/l	0.5 mg/l
Lead total (Pb) 1 mg	-	0.5 mg/l	0.5 mg/l
	mg/l	0.3 mg/l	0.3 mg/l
Tin total (Sn) 2 mg	-	2 mg/l	2 mg/l
Zinc total (Zn) 10 n	-	5 mg/l	5 mg/l
Active (Cl2) -	-	1 mg/l	1 mg/l
Cyanides (CN+) 1 mg	g/l	0.1 mg/l	0.1 mg/l
Fluorides (F) 15 n	-	25 mg/l	25 mg/l
Nitrate (NO3-) -	-	90 mg/l	90 mg/l
Phosphate (POP43-) -		5 mg/l	5 mg/l

 <sup>&</sup>lt;sup>7</sup> Sum ot Kjeldohl-N (orgcnic N + NH3).NO3-N. NO2-N
 <sup>8</sup> For discharges in close distance to bathing water stricter environmental limit value could be necessary

Parameter	Discharge into Public Sewer	Discharge into Surface Water Bodies	Discharge into the Sea
Sulphate (SO42-)	1,000 mg/l	1,000 mg/l	1,000 mg/l
Sulphide (S2-)	1 mg/l	1 mg/l	1 mg/l

# 2.3.2 Air Emissions Targets

MOE Decision No. 52/1 of 1996 covers the National Ambient Air Quality Standards (NAAQS) for Lebanon and is presented in Table 2-4.

Parameters	NAAQS Maximum Levels (µG/M3)
Nitrogen dioxide (NO <sub>2</sub> )	200 (1 hr)
	150 (24 hrs)
	100 (Annual)
Carbon Monoxide (CO)	30,000 (1 hr)
	10,000 (8 hrs)
Ground-level Ozone (O <sub>3</sub> )	150 (1 hr)
	100 (8 hrs)
Total Suspended Particles(TSP)	120 (24 hrs)
PM <sub>10</sub>	80 (24 hrs)
PM <sub>2.5</sub>	NA
Lead	1 (annual)
Benzene	16.2 (annual)

# 2.3.3 Noise Emissions Targets

Article 46 of Law 444 recognizes that loud noises, particularly noises caused from machinery and vehicles, may be harmful to human health and the environment. According to MOE decision 52/1 for 1996, noise pollution levels should not exceed the following listed limits in different workplace locations (Table 2-5).

#### Table 2-5: Permissible Noise Levels in Various Areas

	Noise Limit (dB)			
Type of Area	Day (7 am – 6 pm)	Evening (6 pm – 10 pm)	Night (10 pm – 7am)	
Administrative and commercial area in the City Center	55-65	50-60	45-50	
Residential Area with some commercial areas or along main road	50-60	45-55	40-50	
Residential Areas in the City	45-55	40-50	35-45	
City Suburbs	40-50	35-45	30-40	
Rural Areas, hospitals, and gardens	35-45	30-40	25-35	
Industrial Areas	60-70	55-65	50-60	

Table 2-6 contains the hours of work permitted under various noise levels over 90 dB.

#### Table 2-6: Hours of Work Permitted under Noise Level

Noise Level (dB)	95	100	105	110	115
Hours permitted to work	4	3	1	0.5	0.25

# 2.4 Word Bank Policies

## 2.4.1 Safeguards Policies

The Project activities should comply with two safeguards operational policies and procedures of the World Bank– specifically OP/BP 4.01 on Environmental Assessment and OP/BP 4.12 on Involuntary Resettlement.

The OP 4.01 is triggered as the project could have impacts on the environment due to the rehabilitation of roads infrastructures and associated civil works. Under this policy, this project falls under Category "B" according to the Project Appraisal Document (PAD) and the Environmental and Social Management Framework (ESMF) (CDR, 2018).

Although OP 4.12 was triggered by this project, involuntary resettlement or land acquisition will not take place in the proposed project in Jezzine Caza since they did not occur during the design of any road under study

# 2.4.2 Access to Information

This Policy governs the public accessibility of information in the WB's possession. The WB allows access to any information in its possession that is not on a list of exceptions.

- This Policy is based on five principles:
  - Maximizing access to information;
  - Setting out a clear list of exceptions;
  - Safeguarding the deliberative process;
  - Providing clear procedures for making information available; and
  - Recognizing requesters' right to an appeals process.

#### 2.4.3 Consultation and Disclosure Policy

According to OP/BP 4.01, a public consultation with project-affected people and local nongovernmental organizations (NGOs) must be conducted for all projects under Category A and Category B. The aim of the consultation is to present to the public the components of the project along with potential environmental and social impacts and takes their comments and concerns into consideration.

Accordingly, the Consultant organized a public consultation at the union of Jezzine Municipalities on Wednesday, 8 January 2020 (see more details in section 8.1). In addition, this ESMP will be disclosed on the CDR website on the following link <u>https://cdr-lebanon.com/en-US/Studies-and-reports/Roads-and-Employment.aspx</u>.

#### 2.4.4 Guidelines and Manuals

The World Bank Group (WBG) Environmental, Health and Safety (EHS) Guidelines are mandatory and need to be adopted throughout the project duration. In addition, the WB has developed guidelines and manuals that need to be adopted during the ESMP implementation phase of the project. These guidelines and manuals include technical reference documents with general and sector-specific examples of good practices during all phases of the proposed project. Guidelines and manuals include:

- WBG Environmental, Health and Safety (EHS) Guidelines.
- Disclosure Handbook.

- The World Bank Participation Sourcebook.
- Roads and the Environment. A Handbook. World Bank Technical Paper.
- Doing Better Business through Effective Public Consultation and Disclosure A good Practice Manual, issued by IFC.
- Good Practice note addressing Gender Based Violence in Investment Project Financing involving Major Civil Works.

# 2.5 International Treaties and Conventions

Table 2-7 presents the international conventions that Lebanon is a signatory to whose provisions may be relevant to the project.

Convention	Ratification	Description
United Nations Framework	Ratified through Law No. 359 (1994)	Considers greenhouse gas emissions
Convention on Climate Change		from REP activities
(UNFCCC) - 1992		
Convention on Biological	Ratified through Law No. 360	Considers terrestrial biodiversity in the
Diversity (CBD) - 1992	(1/8/1994)	vicinity of the project.
Convention 120 concerning	Ratified by Lebanon in 1977	Protects workers health and ensures
Hygiene in Commerce and		proper sanitation and hygiene.
Offices		
Convention 136 concerning	Ratified by Lebanon in 2000	
Protection against Hazards of		
Poisoning Arising from Benzene		
Convention 139 concerning	Ratified by Lebanon in 2000	
Prevention and Control of		
Occupational Hazards caused by		
Carcinogenic Substances and		
Agents		

**Table 2-7: Relevant International Treaties and Conventions** 

# 2.6 Environmental Health and Safety (EHS) Guidelines of the WB

#### 2.6.1 Wastewater and Ambient Water Quality

Table 2-8 shows the EHS guidelines for treated sanitary sewage discharges into surface water bodies at are adopted by the IFC of the World Bank Group in the Environmental, Health, and Safety Guidelines for environmental wastewater and ambient water quality (WBG-IFC, 2007) and the allowable contaminants concentration for wastewater when discharged into the surface water bodies according to the MOE decision 8/1 dated 30/1/2001. Note that the limits that will apply for Jezzine Caza are those of WBG EHS guidelines for treated sanitary sewage discharges since they are more stringent.

Table 2-8: WBG EHS and National wastewater effluent quality for the discharge into	
surface water bodies	

Pollutant	WBG EHS guidelines for treated sanitary sewage discharges	National discharge to surface water bodies MOE Decision 8/1
рН	6-9	5-9
BOD	30 mg/L	100 mg/L
COD	125 mg/L	250 mg/L
TN	10 mg/L	30 mg/L

Pollutant	WBG EHS guidelines for treated sanitary sewage discharges	National discharge to surface water bodies MOE Decision 8/1
ТР	2 mg/L	10 mg/L
Oil and Grease	10 mg/L	30 mg/L
TSS	50 mg/L	200 mg/L
Total coliform	400	-
bacteria		

Source: EHS 2007 and MOE Decision 8/1 for 2001

# 2.6.2 Air Emissions and Ambient Air Quality

Table 2-9 shows the WHO Ambient Air Quality Guidelines (WHO, 2005) that are adopted by the IFC of the World Bank Group in the Environmental, Health, and Safety Guidelines of Air Emissions and Ambient Air Quality and the NAAQS of MOE Decision 52/1-1996. As can be noted from comparison of these levels, the NAAQS maximum levels of the ambient air quality are much higher for several pollutants comparing to the same pollutants of the WHO. These elements are SO<sub>2</sub>, NO<sub>2</sub>, PM10, Lead and Benzene. However, the other pollutants have similar values. Therefore, for this project, the WHO standards apply.

Table 2-9: WHO Guidelines for Ambient Air Quality of 2005 and NAAQS of MOE
Decision 52/1-1996

Parameters	WHO Guidelines (µG/M3)	NAAQS Maximum Levels (µG/M3)
Sulfur dioxide (SO <sub>2</sub> )	500 (10 minutes)	-
	20 (24 hrs)	
Nitrogen dioxide (NO <sub>2</sub> )	200(1 hr)	200 (1 hr)
	40(Annual)	150 (24 hrs)
		100 (Annual)
Carbon Monoxide (CO)	30,000 (1 hr)	30,000 (1 hr)
	10,000 (8 hrs)	10,000 (8 hrs)
Ground-level Ozone (O <sub>3</sub> )	100 (8 hrs)	150 (1 hr)
		100 (8 hrs)
Total Suspended Particles (TSP)	150 (24 hrs)	120 (24 hrs)
PM10	50 (24 hrs)	80 (24 hrs)
	20 (Annual)	
PM2.5	25 (24 hrs)	NA
	10 (Annual)	
Lead	0.5 (annual)	1 (annual)
Benzene	Unit Risk Life 6.10 <sup>-6</sup>	16.2 (annual)

Source: WHO 2005 and MOE Decision 52/1-1996

# 2.6.3 Noise Management

Table 2-10 shows the noise level guidelines according to the EHS Guidelines. Comparing these levels with the national one, although some characteristics differ for WHO in reference to the type of area and the day hours that extend to 10 pm instead of 6 pm for the national standards, the noise limits for, institutional, and educational areas by the WHO are more stringent and therefore apply. Noise limits for residential, industrial and commercial areas are more stringent in the national standards and therefore apply.

Type of Area	WHO Nois	se Level (dB)	Noise Standards as per MOE Decision 52/1-1996							
	Day	Night	Day	Evening	Night					
	(7 am – 10 pm)	(10 pm – 7 am)	(7 am - 6 pm)	(6 pm – 10 pm)	(10 pm – 7 am)					
Residential	55	45	45-55	40-50	35-45					
Institutional	55	45	-	-	-					
Educational	55	45	55-65	50-60	45-50					
Industrial	70	70	60-70	55-65	50-60					
Commercial	70	70	55-65	50-60	45-50					

# 3. DESCRIPTION OF THE PROPOSED PROJECT

# 3.1 Location

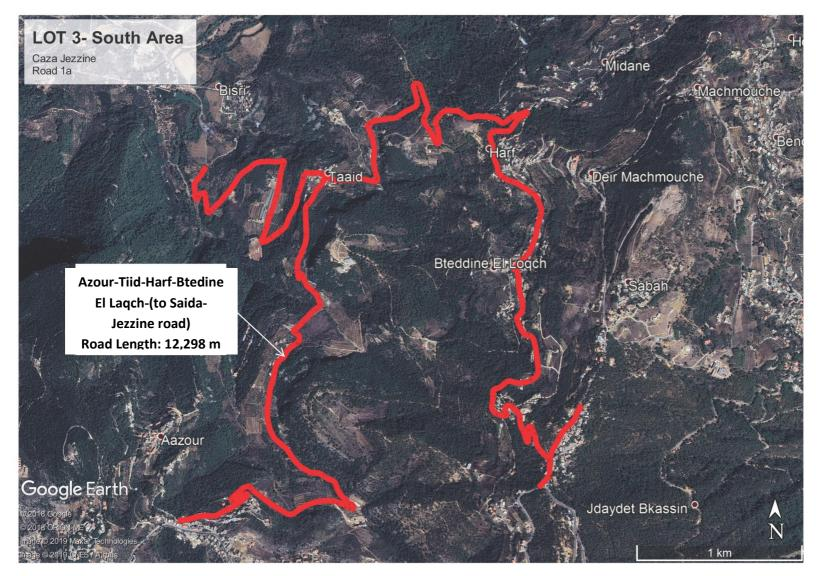
The study area where the proposed roads are located is in the Caza of Jezzine of the Governorate of South Lebanon. Jezzine is the smallest district of the South Lebanon Governorate (IDAL, 2017). The total number of the proposed roads to be rehabilitated under this project is two roads with a total length of 15,492 m. All of the roads are already existing and need rehabilitation works. The land acquisition did not occur during the design of any road under study. The length of each road along with the municipalities that it passes through is presented in the table below (Table 3-1).

An overview of the proposed roads locations is presented in Figure 3-1and Figure 3-3, and their respective pavement condition plans are presented in Figure 3-2 and Figure 3-4.

	Road Code	Road Name	Alignment Name[1]	Classification	Municipalities	Length (m)	Average Width (m)
LOT 3A – Jezzine CAZA (L3-JE)	Road 1a	Azour-Tiid- Harf-Btedine El Laqch-(to Saida-Jezzine road)	L3-JE-RD01-a-1 L3-JE-RD01-a-2 L3-JE-RD01-a-3	Tertiary	Azour Tiid Harf Btedine El Laqch	6,070 5,624 604	4.2 5.9 7.2
	Road 1c	Jezzine Kfarhouna Road/Ain Majdlein Road intersection towards Ain Majdlein	L3-JE-RD01-c	Tertiary	Jezzine Kfarhouna Ain Majdlein	3,194	5.7
					Total Length (m)	15,492	-

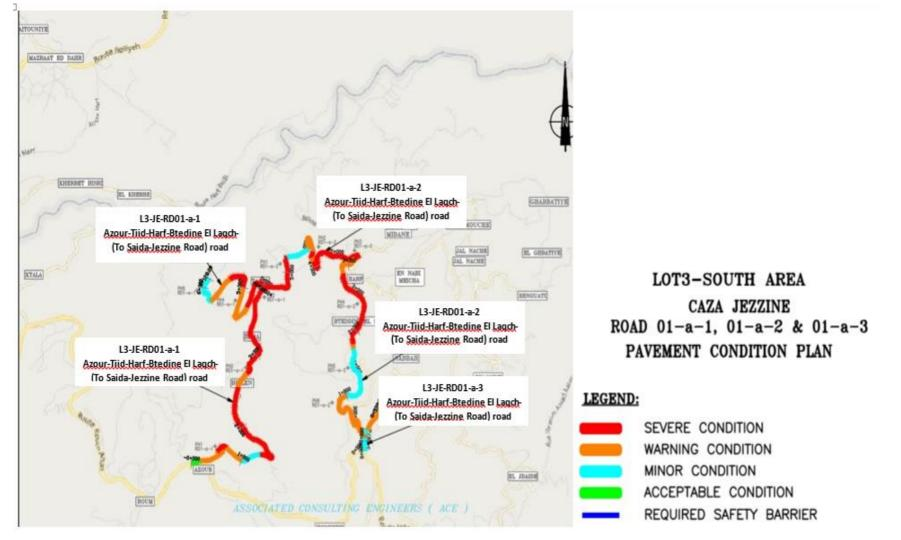
#### Table 3-1: Proposed Roads within the Caza of Jezzine (Roads 1a and 1c)

[1] The code for the roads represents the road label for example for L3–JE–RD01-a: L3=Lot No.3 (Lot Number as per Contract), JE=Jezzine (Name of Caza as per Contract), RD01-a=Road code (as per Contract)



#### Figure 3-1: Overview of Location of Road L3-JE-RD01-a-1, L3-JE-RD01-a-2, L3-JE-RD01-a-3 in Jezzine Caza





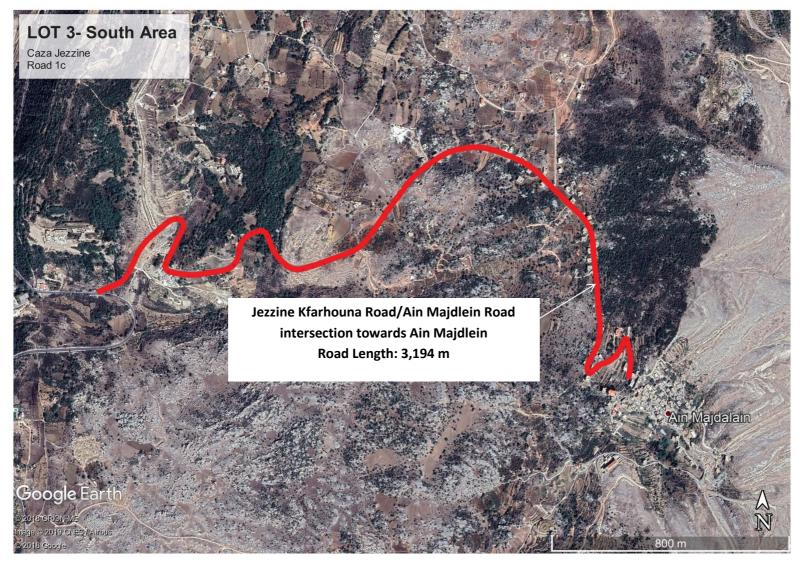
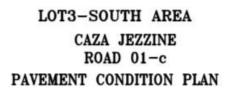


Figure 3-3: Overview of Location of Road L3-JE-RD01-c in Jezzine Caza

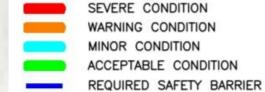
Source: Google Earth, 2019



#### Figure 3-4: Pavement Condition Plan of Road L3-JE-RD01-c in Jezzine Caza



#### LEGEND:



Photos taken during the site visit can be found in Figure 3-5 till Figure 3-9.

# Figure 3-5: Road L3-JE-RD01-a-1, L3-JE-RD01-a-2, L3-JE-RD01-a-3 (Azour-Tiid-Harf-Btedine El Laqch-(To Saida-Jezzine Road)



Source: AM, ACE - November, 2018

Figure 3-6: Road L3-JE-RD01-a-1, L3-JE-RD01-a-2, L3-JE-RD01-a-3 (Azour-Tiid-Harf-Btedine El Laqch-(To Saida-Jezzine Road)



Source: AM, ACE - November, 2018

# Figure 3-7: Road L3-JE-RD01-a-1, L3-JE-RD01-a-2, L3-JE-RD01-a-3 (Azour-Tiid-Harf-Btedine El Laqch-(To Saida-Jezzine Road)



Source: AM, ACE - November, 2018



Figure 3-8: Road L3-JE-RD01-c (Jezzine Kfarhouna Road/Ain Majdlein Road intersection towards Ain Majdlein)

Source: AM, ACE - November, 2018

# Figure 3-9: Road L3-JE-RD01-c (Jezzine Kfarhouna Road/Ain Majdlein Road intersection towards Ain Majdlein)



Source: AM, ACE - November, 2018

# 3.2 Project Activities

The proposed project consists of the rehabilitation of existing roads in the Caza of Jezzine.

# 3.2.1 Road Selection

The road selection was determined by the cabinet of Ministers in their Meeting Number 32 dated 27/06/2019. The assessment of pavement condition follows several steps before identifying the type of repair activity needed for each stretch of road. The first step is the initial visual assessment of the engineering design team. The outcome of such step is reflected in the following Table 3-2.

(Based on visu	centage of Asp ual Assessmen	ons for Each of	the Propose	d Roads

Road	Road Code	Severe Conditions	Warning Conditions	Minor Conditions	Acceptable Conditions
	L3-JE-RD01-a-1	56.30%	30.68%	11.06%	1.96%
Road 1a	L3-JE-RD01-a-2	49.57%	31.36%	19.07%	0.00%
	L3-JE-RD01-a-3	0.00%	56.87%	43.13%	0.00%
Road 1c	L3-JE-RD01-c	0.00%	28.44%	66.78%	4.79%
Тс	otal	40.05%	31.44%	26.74%	1.78%

The next step is a thorough visual examination of the identified distresses. After carrying out further studies such as Geotechnical investigation, Automated Traffic Counts and Road geometry, the pavement structure calculation takes place leading to identifying the right type of activity needed for each stretch of road.

# 3.2.2 Rehabilitation Works

Determining the condition of the asphalt is important to assign the proper pavement rehabilitation activities. The pavement rehabilitation activities consist of three activities: (1) either pavement maintenance or (2) overlay on existing pavement or (3) complete removal of deteriorated pavement and constructing a new one.

An estimated 80% of the works to be executed within this project fall under the following pavement related types of activities:

- A- Patching
- B- Milling and Overlay
- C- Pavement Total Reconstruction.

The phases for the main three activities are as follows:

A- Phases of Construction for a stretch of road that needs: Pavement Patching

- A.1- Saw-cut existing pavement in a rectangular shaped area where pavement distresses are located as per tender drawings and specifications.
- A.2- Remove asphalt layer within the limits of the executed saw-cut using hammer drill breaker operated by air compressor.
- A.3- Examine the exposed pavement structure under the removed asphalt using proper testing for base course and sub-base course layers as well as the subgrade level & material.
- A.4- Remove and replace or repair under asphalt layers as per technical assessments and recommendations.
- A.5- Execute asphalt layer(s) similar to surrounding asphalt thicknesses and parameters by either applying binder course asphalt layer and a wearing course asphalt layer (with prime coat & tack coat where required) or by applying directly the final wearing course after spraying prime coat over the prepared base course surface.

B- Phases of Construction for a stretch of road that needs: Milling & Overlay

- B.1- Contractor to proceed with the milling activity as described in the tender document with regards to the thicknesses of existing asphalt to be milled.
- B.2- New surface of asphalt obtained after milling shall be cleaned from all debris and dust with the use of mechanical road sweepers and water jets.
- B.3- Tack coat will be sprayed on the newly prepared clean surface of existing asphalt.
- B.4- Asphalting activity will take place using the right thickness of the new asphalt layer as per the design/tender documents. Such activity includes spreading asphalt as well as compaction of the new layer.

C- Phases of Construction for a stretch of road that needs: Pavement Total Reconstruction (Figure 3-10)

- C.1- Scrape and remove asphalt layer(s) to reach base course level.
- C.2- Excavate and remove the sub-base and base course layers to reach subgrade level.
- C.3- Prepare sub-grade surface after making sure by soil tests that reached subgrade level is suitable to receive pavement structure. If not, unsuitable material

to be replaced by suitable borrow fill and compacted to reach required compaction percentage.

- C.4- Execute sub-base/base course layers as per specifications and thicknesses according to tender documents. Compact sub-base/base-course layers to reach required compaction level/percentage.
- C.5- Spray prime coat over the prepared and leveled surface of base course in order to receive asphalt binder course layer(s).
- C.6- Spread and compact asphalt binder course layer(s) as per the thicknesses and specifications specified in tender documents.
- C.7- Spray tack coat over the newly executed asphalt binder course in order to receive asphalt wearing course layer.
- C.8- Spread and compact asphalt wearing course layer as per the required specifications and thicknesses).

1.3% (MIN.) 1.3% (MIN.) 1.3% (MIN.) TACK COAT WEARING COURSE BINDER COURSE BINDER COURSE BASE COURSE DESE TYPICAL SECTION NEW PAVEMENT NOT TO SCALE

Figure 3-10: New Pavement Cross Section Scheme

The road sections in Jezzine Caza that require new pavement are as follows:

- From Station 1+000 to 6+128 of Azour-Tiid-Harf-Btedine El Laqch (To Saida-Jezzine Road) (L3-JE-RD01-a-1).
- From Station 3+100 to 5+507 of Azour-Tiid-Harf-Btedine El Laqch (To Saida-Jezzine Road) (L3-JE-RD01-a-2).

The proposed project also consists of other activities beside the pavement rehabilitation works. These activities consist of:

- Installing concrete safety barriers
- Adding adequate traffic signs for stoppage give ways as warning signs, mirrors at sharp edges, and other regulatory and warning signs
- Marking lanes and stoppage line
- Rehabilitating sidewalks
- Construction or improvement of drainage systems
- Construction or improvement of retaining walls

- Relocation of existing utilities as needed
- Repairing street lighting

During the execution of rehabilitation activities, activities, roads will not be closed or shutdown. Works will be executed on the road right of way/passageway only and will not use or undermine any existing adjacent facilities. In addition, the rehabilitation activities will maintain a passing corridor within the alignment to grant access to nearby properties.

In case the works imply any temporary closure of the road, traffic will be secured by the project Contractor via alternative routes to reach relevant destinations. Detours and diversions were not included in the design. Therefore, before the execution of rehabilitation works, the Contractor, based on the schedule of works and if needed, will secure the access and traffic movement via other alternative routes and means in coordination with the related Municipality. Accordingly, all detours will be on existing alternative roads (public domain properties) and there is no need to use or rent some land to create the detour.

With regards to electrical street lighting activities, existing networks along the selected roads shall be assessed, repaired and rehabilitated. Works shall be limited to:

- Replacing damaged light poles or brackets,
- Replacing lighting luminaires or bulbs,
- Repairing electrical wiring (directly buried or laid in pipes),
- Adding light poles where needed,
- Removing light poles obstructing the road and placing them at proper locations in addition to executing of other miscellaneous electrical repairs to the existing street lighting network.

As this project is a road rehabilitation project, the speed limit will be assigned based on existing road curves. The designer thus defined the best fit center line for each road, in which the existing radius of each curve could be identified and posted the speed limit that complies with the minimum radius of curvature. The applicable speed limit for most of the roads were 60 kph based on road geometry in general cases and was reduced accordingly at stretches where sharp curves were encountered in which it was reduced as much as to reach 30pkh at very sharp curves. The depth of excavations for each proposed road is not more than 15cm in roads sections, and not more than 1.5m for walls and 3 to 4m for new culverts.

# 3.3 Materials and Equipment

The required main materials and equipment for the rehabilitation of the proposed roads and its associated works are presented in the table below (Table 3-3).

Materials	Quantity
Aggregates (fine and coarse)	5070 cu.m
Asphalt mix	5470 cu.m
Liquid Asphalt	14910 liters
Concrete mix	2819 cu.m
Water**	
Fuel**	
Thermoplastic Paint Material	8703 sq.m
Steel Guardrails	0

Table 3-3: Materials Used during the Rehabilitation Works

Materials	Quantity
Stones (for stone pitching)	4465 m
Reinforcing Steels	277 tons
Manhole Covers	67
Rubber Bitumen	1030 sq.m
Cat Eyes	1502
Delineators	176
Traffic Signals	388

\*\*These items could not be estimated at this stage

#### Table 3-4: Equipment Used during the Rehabilitation Works

Equipment	Quantity
Steel-wheeled Rollers	2
Pneumatic-tyred Rollers	1
Asphalt Distributor	0
Concrete mixing trucks	2
Trucks	5
Excavators	1
Loaders	2
Asphalt Milling Machines	1
Steel Rollers	1
Motor Graders	1
Thermoplastic Road Marking Machines	1
Liquid Asphalt Spraying Tanks	1
Guardrail Post Driving Machines	0
Paver instead of Asphalt Distributors	1
Dumper Trucks instead of Trucks	5
Air Compressors	2
Asphalt Cutters	1

# 3.4 Site Construction Staffing

The total number of workers for the overall road/project shall be based on the total volume of each activity as per the bill of quantities of the tender documents, as well as the independent assessment of the awarded contractor subject to the project duration and the planner's effort to produce a relevant program of work to cover all project activities. Therefore, the total number will be deduced accordingly.

As a result, the total number of labor (including equipment operators and machinery drivers) shall be in correlation with:

- Volume of each type of work (quantities in Bill of Quantities BOQs)
- Division of work as per the program of works to be submitted for approval by the awarded contractor. Such program of works shall be resource loaded to cover all required activities as per the tender documents and shall reflect actual numbers of labor with regards to each activity and the time dedicated for it, as well as for the total of the Project.

Furthermore, some indicative numbers of workers and drivers are provided in Table 3-5 and Table 3-6 per task and per day. All rehabilitation activities need the involvement of a certain number of workers ranging from unskilled labors to equipment drivers to foremen/engineers.

As described in Table 3-5, the activities vary from pavement works to earthworks, piping, electrical, structural, and road safety. Each of such activity require specialized/skilled

resources. As shown in tables below Table 3-5 and Table 3-6, the number of persons involved from engineers, technicians to workers as well as machinery drivers is variable as per the activity needed on each road. It is assumed that an estimate total number of workers shall range between 150 and 250. In addition, efforts will be made by the contractor minimize labor influx and to equally hire local (from the same region as the project location) and foreign (refugees) workers and drivers with equal contractual benefits and working conditions. Since priority will be given to people living in the region, labor influx is not expected. If labor influx is needed, it will be as minimized as possible. It is worth to mention that the workers will sign code of conduct before starting the work and training sessions will be conducted to inform the workers about their responsibility to act ethically. The duration of the project is 18 months with a one-year liability period

#	ACTIVITIES	Site Engineer	Safety Officer	Foreman	Surveyor	Assistant Surveyor	Skilled Carpenter	Semi-skilled Carpenter	Bar Bender (Steel Fixer)	Skilled Electrician	Skilled Welder	Skilled Laborer	Semi-skilled Laborer	Laborer	Total
1	Pavement Patching	1	1	1	1	1						1	1	4	11
2	Milling & Overlay	1	1	1	1	1						1	1	6	13
3	Pavement Total Reconstruction	1	1	1	1	1						2	2	10	19
4	Concrete Retaining Walls	1	1	1			1	1	1					3	9
5	Concrete Safety Barriers	1	1	1			1	1	1					3	9
6	Electrical Street Lighting Work	1	1							1	1			2	6
7	Culverts & Channels	1	1	1	1	1	1	1				1	1	4	13
8	Traffic Marking	1	1		1	1		1	1		1		1	2	10
9	Guardrails Fixing	1	1	1	1	1								2	7
10	Sidewalk & Tiling	1	1	1	1	1						2		4	11
11	Structural Elements	1	1	1			1	4	2					4	14
12	Earthwork (Excavation & Backfill)	1	1	1	1	1						2	4	10	21
13	Piping or Pipe Repair	1	1	1								1		2	6

#### Table 3-6: Numbers of the Machinery Drivers

									MACH	IINERY C	DRIVERS							
#	ACTIVITIES	Loader	Excavator	Motor Grader	Steel Roller	Milling Machine	Dump Truck	Water Tank Truck	Aspnait emulsion Sprayer	Asphalt Paver	Pneumatic Asphalt Roller	Mobile Crane	чагаган Post Driving Machine	Concrete Mixer Truck	ivionie Concrete Pump	Road Marking Machine	Pick-up Truck	Total
1	Pavement Patching	1	1		2		1	1	1	1	1						1	10
2	Milling & Overlay	1			1	1	3	1	1	1	1						1	11
3	Pavement Total Reconstruction	1	2	1	2	1	6	1	1	1	1						1	18
4	Concrete Retaining Walls							1				1		1	1		1	5
5	Concrete Safety Barriers							1						1	1		1	4
6	Electrical Street Lighting Work											1					1	2
7	Culverts & Channels	1						1						1			1	4
8	Traffic Marking							1				1				1	1	4
9	Guardrails Fixing						1						1				1	3
10	Sidewalk & Tiling							1									1	2
11	Structural Elements							1				1		1	1		1	5
12	Earthwork (Excavation & Backfill)		2		1		2	1									1	7
13	Piping or Pipe Repair																1	1

# 3.5 Site Facilities

The Project site will not include any facilities on-site including site offices for Engineers and for the Contractor, laborers camps, lodging on site, containers, power generators and repair garages.

During the work implementation, the Contractor will have to rent a flat located in the Project area to serve as a Project Offices. These offices will be used by the Contractor Engineers, technical skilled workers and Supervising Consultants. The flat will be equipped with toilet, kitchen (including drinking water and appliances), lockers and other supplies needed for the daily administrative activities. It might also serve as a meeting point for all Project workers at the start and end of their shifts.

The work implementation will also require unskilled workers (laborers) needed to perform earthworks on-site. The Contractor will be encouraged to hire laborers from the local community living in the Project area in order to prevent labor influx. Yet, if not all required labor skills area is available locally in the project region, then the Contractor will be obliged to hire laborers from other regions. This may generate a potential labor influx. This option should be kept to the minimum to the extent possible by the Contractor. During working hours, laborers will be entitled with a one-hour break on-site. Usually, every laborer brings from home his own food and drinking water. The on-site rest point will be decided by the Contractor at the time of works.

The Contractor will have to service the site with portable cabin toilet. The porta cabin will be mobile and its placement depends on the length of the work zone. Accordingly, the Contractor will have to move it based on the progress of rehabilitation works. The Contractor should link the porta cabin toilet to the existing wastewater network. In case the network is not available within the work zone, the Contractor will need to link it to a polyethylene storage tank and the Supervising Consultant shall inspect it on a regular basis and ensure the application of proper mitigation measures.

For vehicles and equipment, the Contractor will have to rent a land within the Project area. This land should be fenced and used for parking purpose only. The Contractor shall not perform any repair on site and is obliged to execute vehicles and equipment maintenance in a repair shop preferably located within the Project area.

# 4. **BASELINE ENVIRONMENTAL & SOCIAL CONDITIONS**

This section presents an overall description of the baseline environmental and social conditions in the study area, which is the Caza of Jezzine. It is divided into three sections covering the physical, biological and socioeconomic environment. Additional details on environmental components occurring along each of the roads are presented in Annex 1.

# 4.1 Physical Environment

# 4.1.1 Topography

The Caza of Jezzine is located in the Governorate of Bekaa and it is about 70 km away from the capital of Beirut (IDAL, 2020). The villages of the project area lie between 762 meters to 1,128 meters above sea level (a.s.l).

# 4.1.2 Geology

The geological formation of the proposed roads that are located within the Caza of Jezzine are presented in Figure 4-1. Based on the geological map below, the main geological formations within the study area are shown in the Table 4-1:

Road Code	Road Name		Geological Period	Formation	Description
	Lanch-(to	L3-JE- RD01-a-1	Cretaceous	Hammana Formation (C3)	It is a variable unit which can be most easily defined as the beds between the top of the Mdairej Limestone cliff and the base of the massive carbonates of the Sannine Formation. It is a varied sequence of generally thin bedded carbonates, marls and terrigenous sands that is generally brown in colour with a good marine bivalve fauna. The general trend is for carbonates to replace terrigenous clastics upwards and westwards. The entire Hammana Formation is around 140 m thick at the type section.
Road			Jurassic	Bikfaya Limestone (J6) Salima Limestone (J7)	It is a very variable sequence of brown-yellow ferruginous oolitic limestones, often burrowed and cross bedded, that alternate with brown marls. The unit is mainly fairly thin bedded (although some massive units occur, especially at the top) and a relatively recessive topography occurs. Thickness varies from zero-few meters to 150 m.
1a			Eocene	Eocene (eb)	This rock formation is widespread in South Lebanon. It is composed of marly and chalky limestone with a thickness in the range of 4500 m–550 m. With a thick succession, it has a good potential to store groundwater.
		L3-JE- RD01-a-2	20 02		It is an often ferruginous brown to white sandstone with associated clays, shales and lignites. Some of the darker layers contain woody or coaly fragments, often with pyrite, marcasite and amber. Locally, the Chouf Sandstone contains basaltic volcanics and reddish clayey beds which appear to be weathered volcanic tuffs. The Chouf Sandstone is very variable in thickness, ranging from a few metres to 300 m thick and in places showing rapid lateral changes.
			Jurassic	Bikfaya Limestone (J6)	It is a very variable sequence of brown-yellow ferruginous oolitic limestones, often burrowed and cross bedded, that alternate with brown marls. The unit is

Table 4-1: Main geological formations within the study area

			Salima Limestone (J7)	mainly fairly thin bedded (although some massive units occur, especially at the top) and a relatively recessive topography occurs. Thickness varies from zero-few meters to 150 m.
	L3-JE- RD01-a-3	Cretaceous	Chouf Sandstone (C1)	It is an often ferruginous brown to white sandstone with associated clays, shales and lignites. Some of the darker layers contain woody or coaly fragments, often with pyrite, marcasite and amber. Locally, the Chouf Sandstone contains basaltic volcanics and reddish clayey beds which appear to be weathered volcanic tuffs. The Chouf Sandstone is very variable in thickness, ranging from a few metres to 300 m thick and in places showing rapid lateral changes.
Road 1c	Jezzine Kfarhouna Road/Ain Majdlein Roa intersection towards A Majdlein	( refaceous	Sannine Limestone of Cenemonain (C4)	<ul> <li>This unit is divided into three subunits namely: <ul> <li>Dolomitic Limestone (C4a): this formation is characterized by geodes of different sizes filled or voided and a thickness of about 300 meter. Within this unit Ammonites and fish fossils were found.</li> <li>Bluish marl and shale (C4b): this formation contains crystals of quartz, chert nodules and bands form. The thickness of this unit is in the range of 80-100 meter</li> <li>Limestone and dolomitic limestone (C4c): The Limestone of this unit is highly karstifie. The color of this formation is white to brown and its thickness is about 300 meter.</li> </ul> </li> </ul>

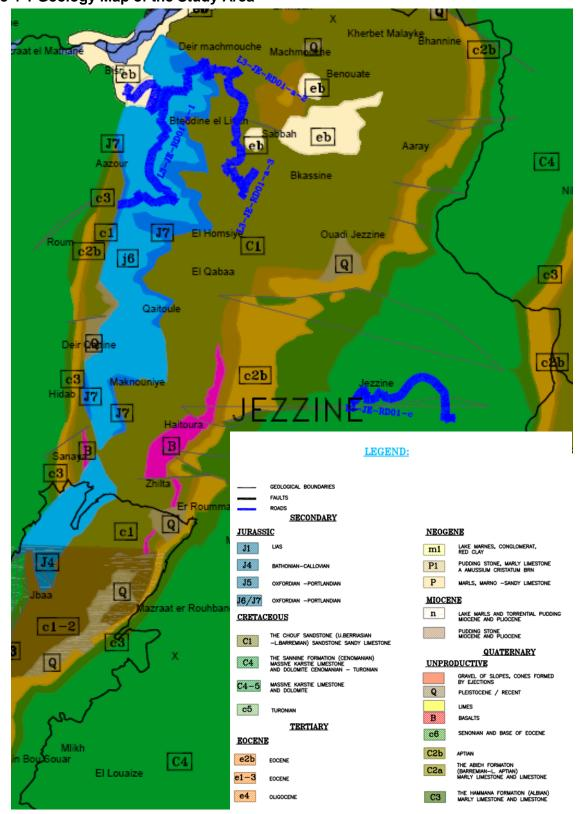


Figure 4-1 Geology Map of the Study Area

Source: Prepared by ACE based on the geological map of Dubertret scale s1/50000

# 4.1.3 Hydrogeology

The district also hosts abundant water resources, including the Nahr El Awali that passes through the Jezzine Caza, yet it is 1 km away from the road Azour-Tiid-Harf-Btedine El Laqch (To Saida-Jezzine Road) (L3-JE-RD01-a-1, L3-JE-RD01-a-2, L3-JE-RD01-a-3), while it is 1.3 km away from the road (L3-JE-RD01-c) which is the Jezzine Kfarhouna Road/Ain Majdlein Road intersection towards Ain Majdlein. In addition, the Jezzine village hosts the famous Jezzine waterfall which is 1.5 km away from the road (L3-JE-RD01-c) which is the Jezzine Kfarhouna Road/Ain Majdlein Road intersection towards Ain Majdlein. In addition, the Jezzine village hosts the famous Jezzine waterfall which is 1.5 km away from the road (L3-JE-RD01-c) which is the Jezzine Kfarhouna Road/Ain Majdlein Road intersection towards Ain Majdlein.

As for the proposed roads, the hydrological map shows that there are several streams in the areas surrounding the project roads (L3-JE-RD01-a-1, L3-JE-RD01-a-2, L3-JE-RD01-a-3) and (L3-JE-RD01-c). The distance between the proposed roads to the various streams differ between around 1 km to more than a few km. Figure 4-2 represents the hydrological maps of the proposed roads, including all the streams along the proposed road Azour-Tiid-Harf-Btedine El Laqch (To Saida-Jezzine Road) (L3-JE-RD01-a-1, L3-JE-RD01-a-2, L3-JE-RD01-a-3) and the road (L3-JE-RD01-c) which is the Jezzine Kfarhouna Road/Ain Majdlein Road intersection towards Ain Majdlein.

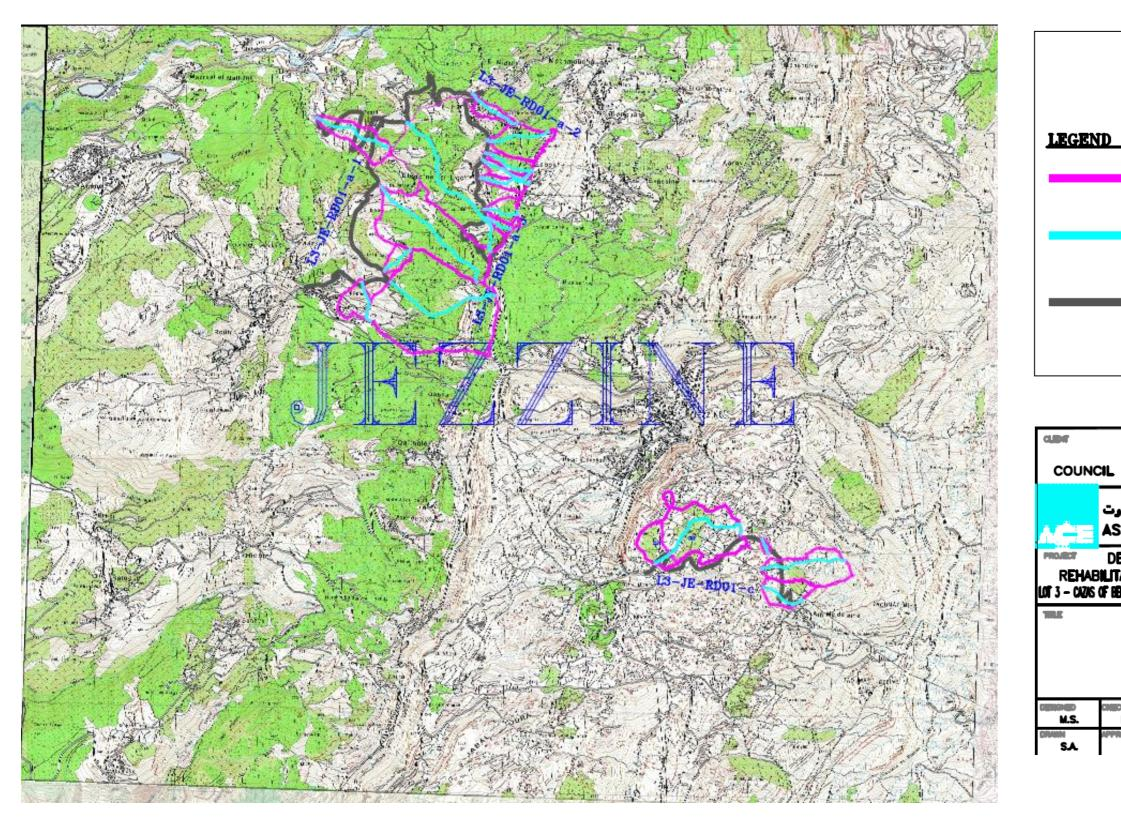


Figure 4-2 Major Rivers in Jezzine District and Location of Existing Project Road (L3-JE-RD01-a-1, L3-JE-RD01-a-2, L3-JE-RD01-a-3 and L3-JE-RD01-c)

Source: Armée Libanaise, Direction des Affaires Géographiques, échelle 1/20000

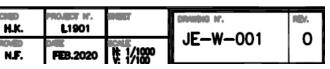
i	Catchment
	River/Water course
	Road

# REPUBLIC OF LEBANON COUNCIL FOR DEVELOPMENT AND RECONSTRUCTION

# المكتب الهندسي الاستشاري – ايس <sup>م</sup>رير بيررت ASSOCIATED CONSULTING ENGINEERS أف BERUT

REHABILITATION OF SELECTED ROAD LINKS IN LEBANON LOT 3 - CAZIS OF BENT JOHL, INSENIA, JEZZNE, WIRKNOW, WEATHER, MCINKA, SUDA, SOUR & BEMA WEST

> WATERSHED AREA CAZA OF JEZZINE



# 4.1.4 Climate and Meteorology

The village of Jezzine is located in the Caza of Jezzine, specifically at a distance of 1.5 km away from the road (L3-JE-RD01-c) which is the Jezzine Kfarhouna Road/Ain Majdlein Road intersection towards Ain Majdlein. The average annual temperature in the village is 15.3 °C. The month of August is the warmest month with an average temperature of 22.3 °C, however, the average temperature occurring in the coldest month that is January is 7.2 °C. The driest month is July with 1 mm of precipitation. Most of the precipitation here falls in January, averaging 284 mm. However, the average annual precipitation is 1169 mm (climate-data.org, 2020). The Climograph of Jezzine village is represented in Figure 4-3.

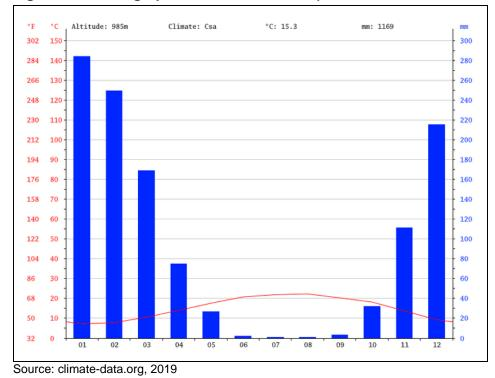


Figure 4-3: Climograph of Jezzine at 985 m (Historical Data between 1982-2012)

Additional data on climate in the area was obtained from the Lebanese Agriculture Research Institute (LARI) from its station in the village of Machghara located at the altitude 1032 meters and at around 5.3 Km away from the road (L3-JE-RD01-c) which is the Jezzine Kfarhouna Road/Ain Majdlein Road intersection towards Ain Majdlein. This data represents the average temperatures and average precipitation of the year 2019 (Figure 4-4).

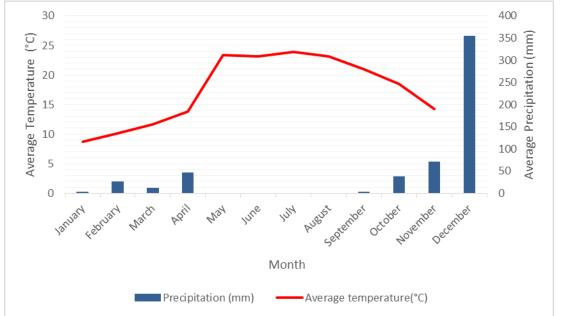


Figure 4-4: Climograph of Machghara at 1,032 m from LARI Station for the Year 2019

As for the wind data, wind speed and direction data were also obtained from LARI's station in New Nabatiye which was the nearest station to the road Azour-Tiid-Harf-Btedine El Laqch (To Saida-Jezzine Road) (L3-JE-RD01-a-1, L3-JE-RD01-a-2, L3-JE-RD01-a-3) at around 20 km away. The station in New Nabatiye is at an elevation of 498 m, while the elevation of the road Azour-Tiid-Harf-Btedine El Laqch (To Saida-Jezzine Road) specifically at the part (L3-JE-RD01-a-1) is around 520 m (Tiid). Yet, this station for the wind data was taken into consideration since it was the closest station to the proposed roads in Jezzine and had an approximately similar elevation. Table 4-2represents the average monthly and annual wind speed and direction for the year of 2017.

Table 4-2: Monthly and Yearly Averages of Wind Speed (m/s) and Direction (degrees) registered by New Nabatiye LARI Station in 2013

Month	Jan	Feb	Mar	Apr	May	June	July	Aug	Sep	Oct	Nov	Dec	Average per year 2017
Monthly Average Wind Speed (m/s)	0.05	0.055	0.18	0.16	0.08	0.09	0.1	0.14	0.15	0.14	0.04	0.12	0.109
Monthly Average Wind Direction (Degrees)		151.78	181.87	183.1	203.3	218.43	231.48	226.16	201.86	193.81	163.93	150.54	189.42

Source: Data provided by LARI on January 21, 2020

# 4.1.5 Air Quality and Noise

Ambient air quality of the project area was requested from MOE. Data was available from the UNDP project "Environmental Resources monitoring in Lebanon" which is based at the Ministry of Environment for the year 2010. The available data is for criteria pollutants: Particulate Matter (PM), Ozone (O<sub>3</sub>), Carbon monoxide (CO), Nitrogen dioxide (NO<sub>2</sub>), Sulfur dioxide (SO<sub>2</sub>). The project area was divided into different cells (Figure 4-5) and the data of the annual background average concentrations in  $\mu$ g/m<sup>3</sup> was obtained. Table 4-3 shows the detected annual concentrations, the national limit values dictated in Decision 52/1 dated 1996 and WHO Guidelines. For some

Source: LARI, 2019

parameters, the obtained data on air quality is the annual concentrations while some of the standards are available only for intervals of 8 hours or 24 hours.

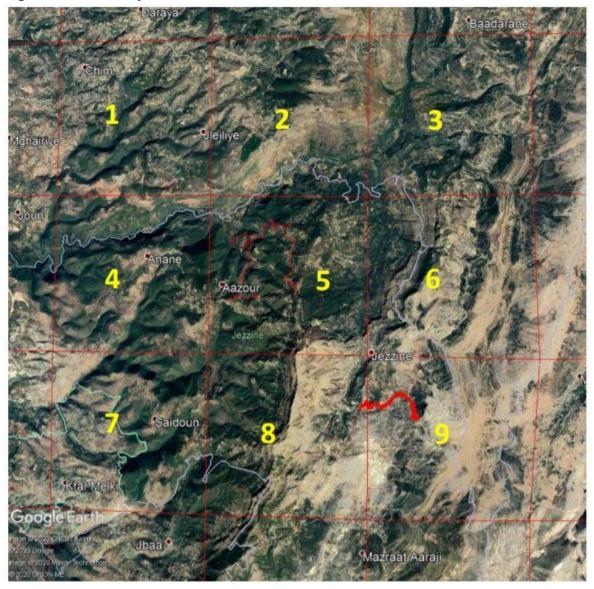


Figure 4-5: The Project Area Divided into Different Cells

Source: Data provided by the Ministry of Environment on January 3, 2020

Table 4-3: Annual Ambient Air Quality at the Project Site for the Year of 2010 (The	
Roads are Located on Cells 5, 8 and 9)	

Pollutant (µg.m-3)	NO2	03	PM10	PM2.5	SO2	СО
Concentration in Cell 5	13.78	88.79	18.93	16.34	10.93	318.12
Concentration in Cell 8	15.15	86.59	18.90	16.40	11.06	316.06
Concentration in Cell 9	9.70	88.67	17.20	15.00	8.49	263.09
Lebanese Standards	100 (Annual)	100 (8 hrs)	80 (24 hrs)	-	-	10,000 (8 hrs)
WHO Guidelines	40 (Annual)	100 (8 hrs)	20 (Annual)	10 (Annual)	20 (24 hrs)	10,000 (8 hrs)

Source: Data provided by the Ministry of Environment on January 3, 2020

The results have shown that the concentrations of  $NO_2$  in all the cells comply with the national standards and the WHO Guidelines. As for the concentrations of  $PM_{10}$ , the obtained values were in

compliance with the national standards and WHO Guidelines while  $PM_{2.5}$  in all the cells were not in compliance with the WHO standards for air quality.

The noise levels in the Jezzine Caza were measured by the team. The first site has been chosen along the road Btedine El Laqch to Azour (L3-JE-RD01-a-2), and the second site has been chosen in the village of Ain Majdleine through which the road (L3-JE-RD01-c) passes. The measurements were taken during day time in March 2020. The team made sure to take different measurements, such as one near a residential area and another site near a calm area. Generally, the road at Site 1 was near a residential area through villages, while Site 2 was near a calm area. The noise was measured during a period of 3 minutes. Table 4-4 below shows the results of the noise measurements. From the results it is shown that the equivalent continuous sound level (Leq) at Site 1 and Site 2 were 48 dB and 49 dB respectively as the value of both Site 1 and Site 2 are within the national standards for noise limits in residential areas (45-55 dB).

Looption	Noise Level in Decibels (dB)						
Location	Minimum	Average	Maximum				
Site 1 (Residential site): Btedine El Laqch to Azour	27.6	49	81.1				
Site 2 (Calm site): Ain Majdleine	26.5	48	83.7				

#### 4.1.6 Land Use/Land Cover

In Jezzine Caza, agricultural activities are seen in different villages as the Caza is characterized with different types of soil and arable lands. The Caza has a variation of elevations, mild climate conditions and different type of soils makes it a distinctive region (IDAL, 2017). All these render the agricultural sector as a primary source of economic activity for the inhabitants. The Caza hosts different agricultural activities and produces a variety of agricultural products such as fruits (apples, grapes, pears, citrus), vegetables, olives, grapes, pine and organic farming. (IDAL, 2017). The project team has conducted site visits to all the project roads in the Caza of Jezzine in order to collect information about the environmental features along the roads.

Some of the roads passes through urbanized villages within Jezzine caza and others are surrounded with agricultural lands as shown in the table below (Table 4-5).

Municipality	Land Use
Azour	Moderately populated with dense trees and vegetation and some agriculture areas
Tiid	Lightly populated with dense trees and vegetation and some agricultural areas
Harf	Scattered houses with dense trees and vegetation and some agricultural areas
Btedine El Laqch	Moderately populated with dense trees and vegetation
Ain Majdlein	Presence of scattered houses with trees, vegetation and some agricultural areas

Table 4-5: Visual Classification of Land Use based on Google Maps

Source: Google Maps, 2020

A detailed list of the existing areas along the roads is presented in Annex 1.

# 4.2 Biological Environment

#### 4.2.1 Flora

Jezzine has been known for its pine trees and its agricultural sector (UNDP, 2018). Most of the Jezzine Caza is covered in natural areas. Its location with a variation of elevations, mild climate conditions and different type of soils makes it a distinctive region (IDAL, 2017).

Stone pine Pinus pinea forests extend on altitudes ranging between sea level and 1500m in several regions including on the sandy soil of Jezzine region (FAO, 2016; SOER, 2010). The area covered by these forests has decreased primarily as a result of war, forest fires, and urban development (UNDP/CEDRO, 2012). The number of processors/traders of pine nuts is estimated to be 5 in the Jezzine area. (FAO, 2016). The Caza also has important vine yards, vegetable fields and fruit orchards.

Within the Jezzine Caza, Jabal el Rihane is named as a UNESCO Biosphere Reserve (SOER, 2010), and the Bkassine Pine Forest is listed as a protected forest and hima (SOER, 2010) *See more details in Section 4.2.3* 

During the site visits, different kind of trees and areas were observed such as the natural terrains with high and low vegetation along the roads, in addition to agriculture areas and planted trees. Various types of trees and cultivated areas can be found within the project area. These are as follows:

- Pine trees, Olive trees, Eucalyptus trees, Cypress trees and Oak trees and fruit trees along the road Azour-Tiid-Harf-Btedine El Laqch (To Saida-Jezzine Road) (L3-JE-RD01-a-1, L3-JE-RD01-a-2, L3-JE-RD01-a-3).
- Pine trees, Cypress trees and Oak trees and fruit trees along the road (L3-JE-RD01-c) which is the Jezzine Kfarhouna Road/Ain Majdlein Road intersection towards Ain Majdlein.

During the site visits, there was no floral and tree species of an ecological importance observed along the roads of the project area. Trees identified along both proposed roads, are shown in the Figure 4-6 below.

#### Figure 4-6: Road L3-JE-RD01-a-1, L3-JE-RD01-a-2, L3-JE-RD01-a-3 (Azour-Tiid-Harf-Btedine El Laqch-(To Saida-Jezzine Road)



Source: AM, ACE - November, 2018

#### 4.2.2 Fauna

Land in the Jezzine Caza is also used for significant farming activities and livestock production. The Caza is known for its cattle raising, poultry farming and beekeeping activities. As such its hosts around 430 dairy cows, 8,650 goats, 90 poultry farmers and 3,000 beehives (IDAL, 2017). During the site visits, wild animals including mammals and birds were not encountered. Although grazing is a very common practice especially in the Ain Majdlein area, the presence of grazing livestock was not noticed along the project roads. This can be explained by the fact that the site visits were done during winter month of February.

# 4.2.3 Ecologically Sensitive Areas

The Caza of Jezzine is home for remarkable natural sites and caves providing opportunities for ecotourism and summer activities for many visitors. The Caza also hosts Jabal el Rihane which is named as a UNESCO Biosphere Reserve (SOER, 2010), in addition to the 200 Ha Bkassine Pine Forest is listed as a protected forest and Hima (SOER, 2010). Yet, the Jabal el Rihane Reserve is at a distance of 9.4 km away from the road (L3-JE-RD01-c) which is the Jezzine Kfarhouna Road/Ain Majdlein Road intersection towards Ain Majdlein. On the other hand, the Bkassine Pine Forest is at a distance of 1.3 km away from the road Azour-Tiid-Harf-Btedine El Laqch (To Saida-Jezzine Road) (L3-JE-RD01-a-3) (Figure 4-7 and Figure 4-8).

# Figure 4-7: Location of Jabal El Rihane in reference to the nearest proposed road Jezzine Kfarhouna Road/Ain Majdlein Road intersection towards Ain Majdlein (L3-JE-RD01-c)



Source: Google Maps, 2020

Figure 4-8: Location of Jabal El Rihane in reference to the nearest proposed road Azour-Tiid-Harf-Btedine El Laqch (To Saida-Jezzine Road) (L3-JE-RD01-a-3)



Source: Google Maps, 2020

The district also hosts abundant water resources, including the Nahr El Awali passes through the Jezzine Caza, yet it is 1 km away from the road Azour-Tiid-Harf-Btedine El Laqch (To Saida-Jezzine Road) (L3-JE-RD01-a-1, L3-JE-RD01-a-2, L3-JE-RD01-a-3), while it is 1.3 km away from the road (L3-JE-RD01-c) which is the Jezzine Kfarhouna Road/Ain Majdlein Road intersection towards Ain Majdlein. In addition, the Jezzine village hosts the famous Jezzine waterfall which is 1.5 km away from the road (L3-JE-RD01-c) which is the Jezzine Kfarhouna Road/Ain Majdlein Road intersection towards Ain Majdlein. Set the Jezzine Kfarhouna Road/Ain Majdlein Road intersection towards Ain Majdlein. Yet, none of these ecologically sensitive areas were observed during the site visits to the proposed road projects.

Moreover, the closest Important Bird Area (IBA) to the proposed roads is found in the Marjayoun Caza which is around 19 km away from the road (L3-JE-RD01-c) which is the Jezzine Kfarhouna Road/Ain Majdlein Road intersection towards Ain Majdlein (BirdLife International, 2020).

# 4.3 Socio Economic Environment

## 4.3.1 Demographic Profile

The Caza of Jezzine, the smallest district of the South Lebanon Governorate (IDAL, 2017), has a population of 25,126 inhabitants, 3,050 and 1,812 of which are registered Syrian Refugees and Palestinian refugees respectively (OCHA, 2016). However, the caza doesn't host any Palestinian refugee camp. Concerning vulnerable groups, the number of poor<sup>9</sup> Lebanese in Jezzine is 9,125 (OCHA, 2016). There is no available information on other groups, such as female headed households and people with disabilities. As for the elderly (seniors above the age of 65), they comprise 18% of the total population in the caza compared with the country's national average of 11% (CAS, 2019). The average household size in the caza is 3.3, the lowest among all the districts, compared to the average household size in Lebanon of 3.8 individuals (CAS, 2018-2019). The Caza also hosts the largest share of senior persons, 18% compared with the national average of 11% (CAS, 2018-2019). Moreover, the unemployment rate in Jezzine Caza is estimated at 8.3%, less than the national average 11.4% (CAS, 2018-2019).. According to the UNHCR, the South Governorate hosts 130 informal tented settlements for Syrian Refugees none of which are present in Jezzine caza (OCHA, 2016). The number of Syrian Refugees within the he main villages through which the proposed roads pass through is 593 as shown in Table 4-6(UNHCR, 2019). It is worth to mention that there are no refugee camps in the area, as the Syrian refugees in the caza are integrated into the community.

Table 4-6: Number of Syrian Refugees in the villages through which the proposedroads pass

Village	Number of Syrian Refugees
Azour	48
Tiid	9
Harf	8
Btedine El Laqch	19
Jezzine-Ain Majdlein	509

# 4.3.2 Economic Activities and Infrastructure

Most of the Jezzine Caza is covered by natural areas. Its location with a variation of elevations, mild climate conditions and different type of soils makes it a distinctive region (IDAL, 2017). In addition, the Caza has 3 rivers spanning its territory and this renders the agricultural sector as a primary source of economic activity for the inhabitants. The Caza hosts different agricultural activities and produces a variety of agricultural products (IDAL, 2017). Out of the three major slaughterhouses located in the South Lebanon Governorate, one is located in the Caza of Jezzine (UNDP/CEDRO, 2012). The main agricultural activities and products are shown in Table 4-7 and Table 4-8.

<sup>&</sup>lt;sup>9</sup> Poor is referred to people who are living in bad conditions variously described as marginalised, vulnerable, excluded or deprived. People are in poverty when they are deprived of the basic life conditions such as income, diets, material goods, amenities, standards and services (UNDP, 2006)

Region	Products
	Citrus
	Loquat
Coastal Regions	Vegetables
	Olives
	Organic farming
	Olives
	Grapes
Central Regions	Vegetables
	Some pine forests
	Organic farming
Higher Regions	Pine forests Fruit produce (mainly apples, grapes, pears)

#### Table 4-7: Main agricultural activities and products in the Jezzine Caza

#### Table 4-8: Main farming activities and products in the Jezzine Caza

Activity	Products
Cattle Raising	45 farmers 430 dairy cows 8,650 goats
Poultry Farming	90 poultry famers
Beekeeping	150 beekeepers 3,000 beehives

However, during the war, out of the total 18,000 beehives completely destroyed, 450 of them were located in Jezzine (FAO, 2006).

Moreover, Jezzine is the only southern region of the country with a quality of soil that allowed for the flourishment of the wine industry in the region. There is only 1 winery operating in Jezzine, even though wineries from other regions are planting vineyards in the region (IDAL, 2020).

Jezzine has been known for and greatly relies on its handicrafts (soap making, knife design, sweets, and others) and restaurants as an important source of business. Given its location and weather, several agricultural businesses started to cater to local needs (UNDP, 2018). In Jezzine, several sectors are at the core of development plans: ecotourism, agribusiness, and public-private partnerships are being encouraged. For instance, UNDP supported the establishment of an agroprocessing factory in Jezzine (UNDP, 2018). Individual activities are mostly concentrated in non-mineral and metal subsectors. Stones, marbles and cutlery are commonly produced have resulted in the development of a handicraft industry (IDAL, 2017). A significant number of the labor force in the Caza is engaged in the food and beverage industry. The village of Jezzine is the center of the industrial activities of the district, hosting around 40% of the industrial companies and around 40% of the total industrial workforce. Moreover, a large number of the products manufactured in Jezzine are exported to Europe and Africa, while the majority of these manufacturing companies rely on raw material import from Europe (IDAL, 2017).

During the site visits in December 2018, different observations were recorded along both proposed roads, such as small facilities and shops in different fields, and car maintenance shop mainly along the road Azour-Tiid-Harf-Btedine El Laqch (To Saida-Jezzine Road) (L3-JE-RD01-a-1, L3-JE-RD01-a-2, L3-JE-RD01-a-3). These shops are located at an approximate distance of three to four meters from the side of the road. In fact, there is a car parking space that separates these stations from the main

road alignment. There were also residential buildings and villas. More details of these main economic activities can be found in Table 4-9.

Road	Socio-Economic (Shops, Residential areas, traffic,)
L3-JE-RD-01-a (Azour - Tiid - Harf -	S0: building under construction, few residential buildings
Btedine el Laqch - (to Saida - Jezzine	S300: Some residential buildings on the left
road)	S2500: residential buildings on the left
	S2680: Church on the left, greenhouses
	S2700: few residential buildings
	S4000: Church on left, few residential buildings
	S5600: facility on the left
	Towards Tiid
	S620: Few residential buildings
	Towards Harf
	S2700: Villa on the right
	Btedine El laqch
	S3450: Residential on the left
	S4700: Few residential buildings
	S5100: municipal sport stadium
	Mafraq Btedine El Laqch – Tiid
	S325: few residential buildings
	S500: few residential buildings
	S1350: Church and cemetery
	S1700: residential area
	S1900: Municipality on left
	S1900: Church
	S2100: Residential area
	S2400-S2500: Few residential buildings
	S2650: Villa on left
	S5650: Church on the left
	Towards Sabbah
	S0: Barber shop (right)
	S370: Car maintenance shop, residential buildings
	S575: villa on left
	S900: restaurant on left
	Roum Public school and Jezzine Public Primary School which are located at 1km
	and 1.8 km from this road
L3-JE-RD-01-c (Jezzine Kfarhouna	S300: excavation activities and machinery on right
Road/Ain Majdlein Road	S650: Residential villa
intersection towards Ain Majdlein)	S1800: Few residential buildings
	S2000: Few residential buildings
	S2200: Residential buildings
	S2400: Residential buildings, waste bins
	S2725: cemetery
	S3100: residential area
	S3200: Church on right
	Farid Serhal Musuem at 200 m away from this road
	Ain Majdlein public school located at around 80m from this road and at 200 m
	south the church (S3200)

During the site visit electricity lines and streetlights were observed along some of the proposed roads. The area also has water supply networks and wastewater collection networks. In fact, according to the CDR progress reports a project for the rehabilitation of drinking water supply system was implemented in Jezzine. In addition, a project for the installation of sewer networks in Jezzine was expected to be completed in December 2017. However, no updated data is available regarding the status of this project (CDR, 2017 and CDR, 2018).

#### 4.3.3 Education Services

Jezzine Caza has 11 public schools, five out of which are located in Jezzine village. The caza maintains a high literacy rate (98%) which is more than the national literacy rate which is 94%. There are two vocational schools in Jezzine, Jezzine Ecole Agricole technique and Maria Aziz Vocational College, yet students usually attend one of Saida's 8 universities (IDAL, 2017).

As per the Google Maps, the Roum Public school is located at a distance of 1 km from the proposed road Azour-Tiid-Harf-Btedine El Laqch (To Saida-Jezzine Road) (L3-JE-RD01-a-1, L3-JE-RD01-a-2, L3-JE-RD01-a-3). Also, the Jezzine Public Primary School which is located 1.8 km away from the proposed road Azour-Tiid-Harf-Btedine El Laqch (To Saida-Jezzine Road) (L3-JE-RD01-a-1, L3-JE-RD01-a-2, L3-JE-RD01-a-2, L3-JE-RD01-a-3). The village Ain Majdlein, through which passes the proposed L3-JE-RD01-c road of Jezzine Kfarhouna Road/Ain Majdlein Road intersection towards Ain Majdlein, hosts the Ain Majdlein public school that is located at around 80 m from the project's proposed road and at 200 m south the church in Ain Majdlein. However, during the site visits, no educational institutions were observed directly along either of the proposed roads. Yet, the proposed roads might be used to reach other educational establishments in the area.

#### 4.3.4 Health Services

Within the Caza of Jezzine, the Jezzine village hosts the Jezzine Governmental Hospital which is located in the area lying in between the 2 proposed roads. The hospital is at a distance of 1.2 km from the road (L3-JE-RD01-c) which is the Jezzine Kfarhouna Road/Ain Majdlein Road intersection towards Ain Majdlein and at a distance of 3 km from the road Azour-Tiid-Harf-Btedine El Laqch (To Saida-Jezzine Road) (L3-JE-RD01-a-1, L3-JE-RD01-a-2, L3-JE-RD01-a-3). Yet, the proposed roads might be used to reach to health centers within the area

#### 4.3.5 Cultural Heritage

Jezzine has been known for its tourist and religious attractions (UNDP, 2018). According to the Ministry of Tourism (2011), the Jezzine village hosts many cultural sites, including:

- Mar Maroun Church;
- Saydet Al Nabi Church;
- Evangelical Church;
- Mar Antonios Church;
- Saint Coeurs Convent;
- Sports Stadium;
- Public Library.

Moreover, according to the Ministry of Tourism (2011), the Aazour village hosts many cultural sites, including Al-Jamif Citadel and The Old Olive Press while Btedine El Laqch village hosts many cultural sites, including Sacrophagi carved in Rocks and the Ruins of an Old Mill.

As per the Google Maps, there are several churches located in the heart of the Jezzine village are at a distance 1.7 to 2 km away from the proposed road (L3-JE-RD01-c) which is the Jezzine Kfarhouna Road/Ain Majdlein Road intersection towards Ain Majdlein. However, in the Btedine El Laqch village, there is the Saint Joseph Church which is located at only 0.05 km away from the proposed road Azour-Tiid-Harf-Btedine El Laqch (To Saida-Jezzine Road) (L3-JE-RD01-a-1, L3-JE-RD01-a-2, L3-JE-RD01-a-3).


During the site visits in December 2018, six churches were detected by the team along the roads as shown in Figure 4-9 and Figure 4-10 below:

- One church at Sta. 2+680 and one church at Sta. 4+000 (Figure 4-9) along the along the road Azour-Tiid-Harf-Btedine El Laqch (To Saida-Jezzine Road) (L3-JE-RD01-a-1).
- One church at Sta. 1+350, one church at Sta. 1+900, and one church at Sta. 5+650 along the road Azour-Tiid-Harf-Btedine El Laqch (To Saida-Jezzine Road) (L3-JE-RD01-a-2).

One church at Sta. 3+200 along the road (L3-JE-RD01-c) which is the Jezzine Kfarhouna Road/Ain Majdlein Road intersection towards Ain Majdlein (Figure 4-10).

Moreover, the proposed roads might be used to reach to the other sites such as Farid Serhal museum (which is 200m away from road Jezzine Kfarhouna Road/Ain Majdlein Road intersection towards Ain Majdlein (L3-JE-RD01-c).

# Figure 4-9: Church along Road Azour-Tiid-Harf-Btedine El Laqch (To Saida-Jezzine Road) (L3-JE-RD01-a-1).



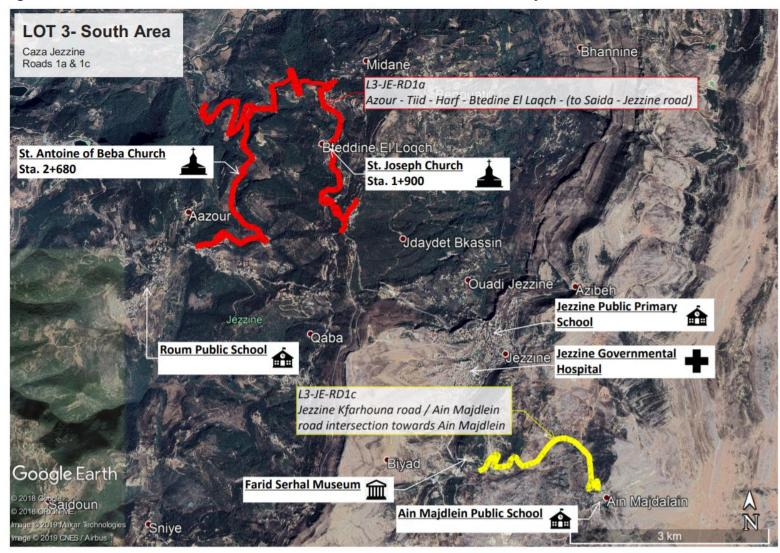
# Figure 4-10: Church along Road Jezzine Kfarhouna Road/Ain Majdlein Road intersection towards Ain Majdlein (L3-JE-RD01-c)



#### 4.3.6 Road sensitive receptors

Categories considered as sensitive receptors during road rehabilitation are schools, churches, hospitals, mosques, closest residential buildings and commercial shops, and other archeological features.

As per Google Maps (see Figure 4-11) and Annex 1, six churches were detected by the team along the roads: Two along the road Azour-Tiid-Harf-Btedine El Laqch (To Saida-Jezzine Road) (L3-JE-RD01-a-1), three along the road Azour-Tiid-Harf-Btedine El Laqch (To Saida-Jezzine Road) (L3-JE-RD01-a-2) and one church along the road (L3-JE-RD01-c) which is the Jezzine Kfarhouna Road/Ain Majdlein Road intersection towards Ain Majdlein. The Museum of Farid Serhal is located at around 200 m from road L3-JE-RD01-c. In addition, neither educational institutions nor health centers were in close proximity to the proposed roads. As for residential buildings and commercial shops, these were noticed more along the road Azour-Tiid-Harf-Btedine El Laqch (To Saida-Jezzine Road) (L3-JE-RD01-a-1, L3-JE-RD01-a-2, L3-JE-RD01-a-3).





Source: ACE

# 4.4 Summary of Baseline

The proposed roads lie within a range of 762 m to 1,128 m above sea level. The average annual temperature in the village is 15.3 °C and the average annual precipitation is 1169 mm. The main geological formation within the study area belongs to the following: Chouf Sandstone (C1), Hammana Formation (C3), Eocene (E2), Salima Limestone, Portlandian epoch (J7) and Pleistocene (Q). As for the water resources, there are streams along the proposed road Azour-Tiid-Harf-Btedine El Laqch (To Saida-Jezzine Road) (L3-JE-RD01-a-1, L3-JE-RD01-a-2, L3-JE-RD01-a-3) and the road (L3-JE-RD01-c) which is the Jezzine Kfarhouna Road/Ain Majdlein Road intersection towards Ain Majdlein.

Results of air quality data show that the concentrations of NO2 comply with the national standards and the WHO Guidelines. As for the concentrations of PM10, the obtained values were in compliance with the national standards and WHO Guidelines while PM2.5 were not in compliance with the WHO standards for air quality.

During the site visits in December 2018, different kind of trees and areas were observed such as the natural terrains with dense and low vegetation along the roads, in addition to agriculture areas and planted trees. Trees identified along the proposed roads were mainly Pine trees, Olive trees, Eucalyptus trees, Cypress trees and Oak trees and fruit trees. The Caza of Jezzine hosts Jabal el Rihane which is named as a UNESCO Biosphere Reserve (SOER, 2010), in addition to the 200 Ha Bkassine Pine Forest is listed as a protected forest and Hima (SOER, 2010). Yet, the Jabal el Rihane Reserve is at a distance of 9.4 km away from the road (L3-JE-RD01-c) which is the Jezzine Kfarhouna Road/Ain Majdlein Road intersection towards Ain Majdlein. On the other hand, the Bkassine Pine Forest is at a distance of 1.3 km away from the road Azour-Tiid-Harf-Btedine El Laqch (To Saida-Jezzine Road) (L3-JE-RD01-a-3).

Azour and Btedine El Laqch are relatively the villages with denser population within the study area. Alongside the proposed roads is also a low vegetation cover and some agricultural areas. Furthermore, no livestock farms were noticed along one of the roads.

The total resident population in the Jezzine District is 25,126 inhabitants, 3,050 and 1,812 of which are registered Syrian Refugees and Palestinian refugees respectively (OCHA, 2016). The number of Syrian Refugees along the main villages through which the proposed roads pass is 593 (UNHCR, 2019). The economic activities that exist along the proposed roads included small facilities and shops in different fields and car maintenance shops mainly along the road Azour-Tiid-Harf-Btedine El Laqch (To Saida-Jezzine Road) (L3-JE-RD01-a-1, L3-JE-RD01-a-2, L3-JE-RD01-a-3).

Figure 4-11 and Annex 1 show the exact location of the churches along the proposed roads.

# 5. POTENTIAL ENVIRONMENTAL AND SOCIAL IMPACTS

This section describes the potential anticipated positive and negative environmental and social impacts associated with the rehabilitation of the selected roads and the required networks in Jezzine Caza.

# 5.1 Assessment Methodology

The evaluation of potential environmental and social impacts was based on relevant scientific evidence, literature review and the professional judgment of the Consultant. The impact classification and ranking approach that was applied is as follows:

- Identification of project-related activities (during both rehabilitation/reconstruction and operation phases) and environmental aspects;
- Determination of potential impacts on the natural and man-made environment that might arise from these activities;
- Assessment and evaluation of potential impacts based on the criteria set out in the Environmental and Social Management Framework of the project.

As such, impacts were weighted on the scale of P, 2P, O, N, 2N to signify Positive, strongly Positive, Neutral, Negative, and Strongly Negative impacts respectively.

# 5.2 Potential Positive Impacts during Rehabilitation

The rehabilitation of the proposed roads in Jezzine Caza is considered as an economic opportunity for the selected contractor and their subcontractors. Local businesses may benefit from rehabilitation activities through selling raw materials, equipment, machinery and goods and the project will create jobs and could hire labors from the local community (Lebanese and Syrian). For example, the different shops and the car maintenance shops that are located along the proposed roads (Section 4.3.2) will benefit from the workers during the rehabilitation activities as workers will buy materials from these small shops.. In addition, local garages will benefit from increased business in vehicle and equipment maintenance and residents will benefit from the rent fees of the offices and residences as well as vehicle and equipment parking area. The potential influx of workers will also increase economic activity in the area as they will likely purchase their daily requirements from the surrounding shops. This will have a ripple effect within the communities where the roads will be rehabilitated. This impact is, however, temporary and jobs will be discontinued as soon as rehabilitation works are complete.

As such this impact on economic activity in the region is considered as a positive impact (P).

## 5.3 Potential Environmental Negative Impacts during Rehabilitation

Most of impacts resulting from the project will occur during the road rehabilitation phase. However, most of these impacts are temporary for the duration of the works.

#### 5.3.1 Water and Soil Quality

Contamination of soil, underground and surface water from the rehabilitation of the proposed project might occur as a result of several activities. These include the improper disposal of solid waste and excavated material, inappropriate discharge of liquid waste, wastewater, accidental oil

and chemical spillages, and diversion of contaminated rainwater runoff from the project site. As such, if the generated solid waste and liquid waste were not contained properly, surface water pollution might occur through the transport of pollutants such as debris and suspended solids into the river and water bodies through runoff especially that there are several water streams on the proposed road Azour-Tiid-Harf-Btedine El Laqch (To Saida-Jezzine Road) (L3-JE-RD01-a-1, L3-JE-RD01-a-2, L3-JE-RD01-a-3) and the road (L3-JE-RD01-c) which is the Jezzine Kfarhouna Road/Ain Majdlein Road intersection towards Ain Majdlein as shown in the Figure 4-2.

A detailed description of the sources of pollution along with the associated activities is listed below:

#### 5.3.1.1 Liquid Waste from Rehabilitation

Major rehabilitation activities that lead to the generation of liquid waste include:

- Concrete mixing for the retaining walls and sidewalks;
- Excavation road sections that are in severe conditions generating runoffs contaminated with suspended solids, especially during rainy days if the rehabilitation work will start in the fall season;
- Storm water runoff that contains high amounts of suspended solids.

This liquid waste might pollute nearby water courses, streams and soils if not discharged and managed properly.

#### 5.3.1.2 Wastewater

Workers will be needed during the rehabilitation of the proposed roads and its associated works. As such workers will generate wastewater during the entire rehabilitation phase. If the wastewater, generated from the workers' accommodation sites or porta cabins, was not managed to be discharged in specific tanks or connected to existing sewage network, nearby surface water bodies might be polluted with high organic loads especially where water was identified based on the hydrological map (4.1.3) which showed that there are several water streams proposed road Azour-Tiid-Harf-Btedine El Laqch (To Saida-Jezzine Road) (L3-JE-RD01-a-1, L3-JE-RD01-a-2, L3-JE-RD01-a-3) and the road (L3-JE-RD01-c) which is the Jezzine Kfarhouna Road/Ain Majdlein Road intersection towards Ain Majdlein.

#### 5.3.1.3 Accidental Spillage

Water and soil can be polluted as a result of accidental oil and lubricant spills from the equipment used for rehabilitation of the roads. The spills may occur from the transportation of oil and lubricant and during re-fueling of oil supplies for machinery generators. Accidental spill of oils may occur and contaminate the underground water resources especially in the case where soil layers are permeable to these materials that could be easily infiltrated. The spills may also affect water quality of the waterbodies during the rehabilitation of the proposed roads affecting negatively the water streams along the proposed road Azour-Tiid-Harf-Btedine El Laqch (To Saida-Jezzine Road) (L3-JE-RD01-a-1, L3-JE-RD01-a-2, L3-JE-RD01-a-3) and the road (L3-JE-RD01-c) which is the Jezzine Kfarhouna Road/Ain Majdlein Road intersection towards Ain Majdlein. During site visits, water channels were detected alongside the road Azour-Tiid-Harf-Btedine El Laqch (To Saida-Jezzine Road) (L3-JE-RD01-a-1, L3-JE-RD01-a-2, L3-JE-RD01-a-3) at stations S0, S225, S650, S770, S900, S1000, S1500, S1700, S2700 and S3100. Also, water channels were seen at the stations S0 and S300 alongside the road (L3-JE-RD01-c) which is the Jezzine Kfarhouna Road/Ain Majdlein.

#### 5.3.1.4 Solid Waste Generation

The rehabilitation activities of the roads may generate solid waste from construction workers, construction materials such as cement and their resulting empty bags, electrical wiring, rebar, wood and piles of sand, ruined asphalt and dirt due to excavation. Inappropriate waste handling and improper disposal practices of this type of waste may result in ground and surface water contamination due to leaching and runoffs, hence, reduction in overall water quality. In addition, these materials could be directly discharged into the nearby water courses of roads. Furthermore, in the case of an accidental event of improper disposal of solid waste, inappropriate discharge of wastewater and accidental spills (fuel, oil) can have a negative impact on the soil quality.

As such, the impact on the water and soil quality in the area of the proposed project during rehabilitation is evaluated as negative (N).

#### 5.3.2 Air Quality, Noise and Light

The machinery and vehicles used during the rehabilitation phase produce air emissions and gases that can temporarily affect local air quality. In general, air emissions generated from the combustion of diesel used by machinery and vehicles contain particulate matter, Benzene, Toluene, Xylenes, Ozone, Nitrogen Oxides, and Sulfur Oxides, Carbon Dioxide and Carbon Monoxide.

Rehabilitation activities, movement and transportations practiced by heavy machinery on surfaces generate particulate emissions such as dust that can affect the local air quality. Fugitive dust emissions could disturb many receptors including workers and the residents especially where the proposed road Azour-Tiid-Harf-Btedine El Laqch (To Saida-Jezzine Road) (L3-JE-RD01-a-1, L3-JE-RD01-a-2, L3-JE-RD01-a-3) passes through the moderately populated residential areas in Azour and Btedine El Laqch villages. Also, the proposed roads are located and near Pine, Eucalyptus, Cypress and Olive trees that dominated the majority of the sides of the proposed roads. As such, this type of vegetation will be disturbed by the different rehabilitation activities and all the resulting emissions. The generated emissions include dust and particulate matter that accumulate at the surface of the leaves thus affecting the photosynthesis process. The significance of dust emissions is highly dependent on the wind conditions during the rehabilitation phase. In the case of an accidental event of open burning of solid waste or other material on site could release emissions accompanied by toxins. It is worth to mention that some of the road sections in Jezzine Caza require new pavement. At these stations identified in Section 3.2, the impact on the air quality will be higher than at sections where only patching and overlay is required.

The road sections in Jezzine Caza that require new pavement are as follows:

- From Station 1+000 to 6+128 of Azour-Tiid-Harf-Btedine El Laqch (To Saida-Jezzine Road) (L3-JE-RD01-a-1).
- From Station 3+100 to 5+507 of Azour-Tiid-Harf-Btedine El Laqch (To Saida-Jezzine Road) (L3-JE-RD01-a-2).

As such, during rehabilitation, the impact on the air quality in the area of the proposed project is evaluated as negative (N).

As for odor emissions during the rehabilitation phase, the improper storage and disposal of solid wastes and the accidental liquid waste leakages will lead to odor emissions. It is important to note that the improper disposal is not an adopted measure but rather an accidental one.

Thus the generation of odor emissions during rehabilitation is considered a negative impact (N).

Noise will be generated during the rehabilitation of the proposed roads and its associated works. These activities include transportation or delivery of raw materials, trucks movement, concrete mixing, excavation, and operation of heavy vehicle movement such as excavators, stabilizers, pneumatic drills and stone crushers. All these activities require heavy construction machineries and onsite equipment. A list of major machineries and equipment along with their noise levels decibels (dB) is shown in Table 5-1.

Machinery/Equipment	Noise Level at 16 m (50 ft) from source in dB (A)
Loader	80
Concrete Mixer Truck	85
Dump Truck	84
Pile Driver	95
Excavator	80
Pneumatic tyred roller	85
Source: Knauer et al. 2006	

Source: Knauer et al., 2006

Therefore, noise from rehabilitation will likely temporarily disturb the workers and town residents of the relatively denser populated areas in Azour and Btedine El Lagch through which the proposed roads Azour-Tiid-Harf-Btedine El Lagch (To Saida-Jezzine Road) (L3-JE-RD01-a-1, L3-JE-RD01-a-2, L3-JE-RD01-a-3) passes. Noise from rehabilitation will also affect the animals and birds that use the area for foraging and breeding. However, noise levels are highly dependent on the extent and duration of the rehabilitation activities and are temporary and specific to the rehabilitation phase.

Moreover, during the rehabilitation phase of the project roads, the machinery lights and artificial lights might be used in the periods of insufficient natural lights. This might disturb the passers-by, people living in the residential areas as well as animals that might pass. However, this will likely be temporary as the rehabilitation works won't be extended to the night period.

Thus the generation of nuisances-noise and lights is considered a negative impact (N).

#### 5.3.3 Use of Natural Resources

#### 5.3.3.1 Energy and Water Consumption

During the rehabilitation phase high consumption rates of fossil fuel is required for the operation of heavy machinery, generators and other construction equipment, thus contributing to overconsumption and depletion of fuel. In addition, water is needed for different processes in the rehabilitation activities. It is needed for concrete mixing, cleaning of tools and the used machinery, dust suppression, and earth works activities. Energy and water consumption in the rehabilitation site may be overused causing overexploitation of energy and water resources. Moreover, the supply of water and electricity for the project activities might disturb the water and electricity availability and supply to the existing communities. This impact is evaluated as negative (N).

#### 5.3.3.2 Natural Material Sourcing

The proposed project requires the use of borrow material such as aggregates and sand. As such, any potential excavation of lands for the extraction of borrow material may result in removal of land resource. This leads to the change in the morphology of the land. Also in some cases the change might be severe whereby the soil losses its fertile top layer affecting the productivity of the area.

Hence this impact is high negative in nature (N). It is worth to mention that illegal quarries will not be used by local contractors to provide the project with the required borrow material.

#### 5.3.4 Land Cover

The rehabilitation of the proposed roads will not change the land use of the area since the roads already exist and the REP aim is to rehabilitate them. However, at certain sections some shrubs and trees may be removed to be replaced by the rehabilitated sidewalks or retaining walls thus losing some of the vegetation around the proposed roads. It is worth to mention that trees should not be removed before getting a permit from the MoA which is usually given conditional to the reforestation or a compensation paid by the contractor to the MoA in order to buy a number of new plants. However, in this proposed project trees will not be removed. As for shrubs, in case of removal, these are not of significant ecological importance, thus this impact is evaluated as neutral (O).

#### 5.3.5 Biological Environment (Flora and Fauna)

As mentioned in Section 4.2.5, during the site visits, many trees were observed such as the Pine trees, Eucalyptus and Olive trees that were present alongside the proposed roads. In addition, most of the area is dominated by a natural low vegetation cover while only some were covered by a denser vegetation cover. Moreover, none of these trees gender is considered as endangered.

Trees will not be removed within the area of the proposed project. Shrubs might be removed when necessary to carry out the rehabilitation works of the proposed road. In addition, the main rehabilitation activities that may have a negative effect on the study area flora are the activities of heavy machinery movement and removal of deteriorated asphalt layers. However, the tree species mentioned above were observed away from the road alignment. As such the dust generated from the rehabilitation phase is a short-term phase and the impacts of such activities will disappear as soon as the work is completed.

The impact of the rehabilitation activities is therefore assessed as slightly negative (N).

As for the fauna, no animals were observed during the site visits especially that the site visits were done during the winter while grazing activities occur during the other seasons. However, the animals that are present in the area and may approach or cross the proposed roads have the tendency to be disturbed and escape due to the noise and vibrations emanating from the undertaken activities as well as from the sources of light and generated dust. Nevertheless, this phase is temporary and the disturbance impact will diminish as soon as this phase ends. This impact is considered negative (N).

#### 5.3.6 Visual Intrusion

As mentioned previously this project will not change the landscape of the area since the roads already exist. However, the project contractor will try to the extent possible to prevent visual intrusion for nearby people due to the presence of heavy equipment and machinery, as well as sources of light, during the rehabilitation works. This impact is temporary and will diminish as soon as the project is completed and is considered as a neutral impact (O).

## 5.3.7 Existing Infrastructure

The rehabilitation works may impact existing below ground infrastructure including utility cables (phone, electricity, internet), sewage, and water networks. Unplanned digging and milling of deteriorated road pavement may damage the existing infrastructure that is possibly serving nearby areas and residents. This damage will interrupt the functioning of utility cables and will cut-off the operation of water and sewage networks. Consequently, the supply of water to nearby areas will be affected and residents or passengers may smell bad odors from contaminated water accumulated within the broken sewage network. This impact is temporary and will diminish as soon as the project is completed and is considered as slightly negative impact (N).

# 5.4 Potential Socioeconomic Impacts during Rehabilitation

#### 5.4.1 Potential Labour Influx

Sexual Exploitation and Abuse (SEA) induced by the potential labor influx and sexual harassment (SH) in the workplace are potential gender-associated impacts that may arise during the project rehabilitation phase. These impacts will most likely occur due to labor mobilization and the unfamiliar cultural and social settings. Moreover, social interactions between workers living in the area (in rented apartments), surrounding communities, local vendors and sellers can cause culturally insensitive behavior and relationships leading to gender-based violence (GBV) and sexual abuse and exploitation incidents (GGITR & GTGDR, 2018). Yet, the contractor will maximize efforts to hire local workers in order to prevent labor influx. If the latter is needed, it will be minimized as much as possible. This impact is considered to be negative (N).

#### 5.4.2 Traffic

The REP rehabilitation works will not close or shutdown any road under study. The proposed rehabilitation activities and the on-site traffic management may pose a challenge for the circulation. As a result of rehabilitation works, the road width might become narrower and might experience a delay in traffic. Moreover, the movement of heavy machinery and rehabilitation activities may lead to temporary traffic jam or might result in accidents and cause inconvenience to the people using those roads especially at the relatively denser populated areas in Azour and Btedine El Laqch through which the proposed roads Azour-Tiid-Harf-Btedine El Laqch (To Saida-Jezzine Road) (L3-JE-RD01-a-1, L3-JE-RD01-a-2, L3-JE-RD01-a-3) passes. In addition, traffic could be disrupted by the rehabilitation activities throughout traffic diversions, detours or blockage.

In addition, traffic could be disrupted by the rehabilitation activities throughout traffic diversions, and detours. This would be the case if the Contractor will be obliged to temporary close the road. As mentioned before, the location of these detours will be specified by the contractor during the rehabilitation phase however all detours (if needed) will be on existing alternative roads (public domain properties). These impacts are temporary and will vanish as soon as the project is completed. As such, this impact is assessed as a negative impact (N).

#### 5.4.3 Social Tension

In case of potential labor influx, social tensions may arise between local and foreign workers should the former perceive that most of the job opportunities created are being offered to foreign workers. Social tensions between locals and foreign might also arise if they are not equally compensated as per the scale of market price rates. In addition, discrimination by the local community of foreign workers residing in residential buildings (in rented apartments) may have a negative impact on the wellbeing of these workers. There needs to be transparency, good communication and outreach, and robust GRM during project implementation to prevent, minimize or mitigate this perception. This impact is considered to be negative (N).

#### 5.4.4 Child Labour

During rehabilitation works, it is possible that the contractor may recruit children who are under the legal age as workers on the site, especially in the case of the day laborers. Without proper mitigation and enforcement measures, this impact would be considered as a strongly negative impact (2N).

#### 5.4.5 Cultural Heritage

The project is not expected to result in any significant impacts on archaeological sites as the proposed roads are not located in close proximity to these sites. Although access to cultural sites such as the nearby churches and Farid Serhal Museum are unlikely to be disrupted due to the presence of at least 3m distance from these sites and the road alignment, measures need to be put in place to ensure this. During excavations, depth of excavations is not more than 15cm in roads sections, and not more than 1.5m for walls and 3 to 4m for new culverts). The impact is slightly negative (N).

#### 5.4.6 Traffic & Accessibility

During the rehabilitation activities, some of the trade and supply flows of goods will be disturbed in the project area and due to the possible detours and diversions. Moreover, women within the project area might be affected from the presence of rehabilitation activities and workers along the proposed roads. In addition, some disturbance might occur on the traffic movement as the proposed roads can be used in order to reach cultural heritage or touristic sites in the area as well as educational or health facilities in the region. This impact is therefore considered negative (N).

#### 5.4.7 Economic Activities

During the site visits, different observations were recorded along both proposed roads, such as small facilities and shops in different fields, and car maintenance shops mainly along the road Azour-Tiid-Harf-Btedine El Laqch (To Saida-Jezzine Road) (L3-JE-RD01-a-1, L3-JE-RD01-a-2, L3-JE-RD01-a-3).

During the rehabilitation phase, the economic activity of these existing shops might be affected due to change of accessibility, the possible detours and diversions, presence of excavation activities and heavy machinery near those shops. Thus, causing nuisance to the shops owners and visitors of these features. Nevertheless, this impact will be limited for the duration of works on that section of the road. In addition, there are no expected physical impacts on houses or shops along the road, as the works are limited to the road corridor only and therefore there will be no encroachments on any private property. It is worth to mention that the shops are not located directly on the road alignment (usually there is a car parking space separating it from the main road alignment) and therefore access is not expected to be disrupted. This impact is temporary and will vanish as soon as the project is completed. As such, this impact is assessed as a negative impact (N).

On the other hand, as mentioned previously in Section 5.2, snack shops and other shops will benefit from the rehabilitation activities as workers will buy goods from these small shops. Therefore, the community affected by the roads under study is not expected to experience an economic displacement (loss of assets or loss of access to assets that leads to loss of income sources or means of livelihood).

It is important to note that no land acquisition will take place for the proposed project in Jezzine Caza and that the identified shops are not expected to close during the rehabilitation works. However, proper mitigation measures mentioned in section 6.3.1.1 need to be implemented by the contractor to minimize any nuisances from the construction activities such as noise and dust emissions. These are only expected for a short duration.

# 5.5 Potential Health and Safety Impacts during Rehabilitation

#### 5.5.1 Occupational Health and Safety

During summer, high temperatures could cause heat stress and dehydration to some of the workers. Accident and injuries to workers and the public may be caused by commuting accidents, falls, electric shock from street light repairing activities, mishandling of machinery and other rehabilitation related accidents. The high noise generated from the machinery could damage the hearing of the workers and dust generation from the different rehabilitation activities, movements and transportations may cause respiratory problems for workers on site if appropriate personal protection equipment are not being used. As such most of the health problems that might affect the workers results from the generated air pollutants at the construction site. The following are potential airborne health risks along with the associated rehabilitation activity:

- Acute respiratory disorders, lung and heart diseases due to the generation of particulates from vehicular emissions and constructional machinery that operates on fuel as well as silica in dust from the earth agitated by heavy machinery on unpaved roads.
- Acute irritation of the upper airways resulting in coughs and cold from large particulates.
- Acute manifestations including inflammatory conditions like bronchitis, bronchiolitis and pneumonia which may be rapidly fatal from the inhalation of small size particulates (2.5u to 10u).
- Pollutants such as SO<sub>2</sub>, NO<sub>2</sub> and CO emitted from vehicular emissions contribute to respiratory ill health.
- Long term exposure is associated with chronic lung diseases such as lung cancer and silicosis (GoG-MRH, 2017).

Other health related effects that are associated with the generation of dust include irritation of mucous membranes or allergic reactions that might be harmful to the eyes and skin (GoG-MRH, 2017). Thus occupational health and safety impacts for the workers and nearby residents are evaluated as a strongly negative impact (2N).

Occupational health risks at construction sites also include:

- Over-exertion and ergonomic injuries from repetitive motion, lifting heavy objects, or working in an awkward position
- Slips and falls on the same elevation due to the presence of loose construction materials, oil or liquid spills, and unorganized electrical cords and ropes on the ground
- Falls from elevation associated with working with ladders (especially when rehabilitating street lights) causing of fatal or permanent disabling injury
- Direct injuries due to the movement of trucks and lifting equipment in the movement of onsite (WB-IFC, 2007).

#### 5.5.2 Public Safety

Residents of villages may be injured as a result of activities associated with the rehabilitation of the proposed roads in the nearby towns. In fact, these activities can lead to car accidents especially when safety and road rerouting signs are not installed properly. Also accidents are more prominent to occur with the local residents who are not familiar with presence of heavy equipment and machinery. In addition, the generated dust and noise from the rehabilitation activities can also cause health problems to nearby residents. Since this impact will vanish as soon as the project is complete, the impact of public safety is considered temporary and negative (N).

# 5.6 Potential Positive Impacts during Operation

#### 5.6.1 Socioeconomic Environment

#### 5.6.1.1 Economic Activities

Once the project is completed the improved infrastructure will encourage new business opportunities and marketing activities in project region. Moreover, female participants in the public hearing believed that during operation the project will contribute positively to improving their participation in the economy by making transportation easier, safer and convenient.

Tourism is expected to increase in the region since the improvement of the road infrastructure conditions in the region will attract more visitors (WB/GoKP/IDA, 2019).

As such, this impact on economic activities in the region is considered as a strongly positive impact (2P).

#### 5.6.1.2 Traffic and Road Safety

The rehabilitation of the roads including adding adequate traffic signs for stoppage give ways as warning signs, mirrors at sharp edges, and other regulatory and warning signs will improve road conditions resulting in a smoother vehicular movement providing safer conditions for locals and tourists to commute. Thus, this is evaluated as a positive impact (P). This issue is addressed further in Section 5.8.1.

#### 5.6.2 Cultural Heritage

Some churches were identified along the proposed roads and Farid Serhal Museum was located at around 200 m from road L3-JE-RD01-c. However, there is no evidence of any archeological vestige in the location of these roads. Thus, the proposed project will not impact the cultural heritage of the region during the operation phase. However, the improvement of road conditions will enhance touristic activities to historical and archaeological landmarks and the monasteries, churches, museums and other worship places in the region. Thus, it is assessed as a positive impact (P).

# 5.7 Potential Negative Environmental Impacts during Operation

#### 5.7.1 Soil & Water Quality

The rehabilitation of the already existing roads will not have major negative impacts on groundwater and surface water during the operational phase. However, some accidental oil spills might be released from vehicles, oil tankers and infrequent spills in the service areas. Such spills contain high oil and grease content and could be transported through runoff into nearby surface and groundwater bodies during heavy rain events. Although the project will include the rehabilitation of drainage system, these systems could be blocked by sediments and debris leading to storm water overflow. If overflow occurs, this water might be transported into nearby water bodies and soils. This impact is occasional and restricted up to the road surface nature.

As such, the impact on the water quality in the area of the proposed project during operation is evaluated as negative (N).

#### 5.7.2 Air Quality

The rehabilitation of the proposed roads will improve the road condition thus reducing traffic related emissions by inducing a smoother traffic flow in the project area. Nevertheless, in the long run, as business opportunities will increase and different establishments will be newly constructed along the rehabilitated roads traffic levels might increase leading to increased vehicular pollutant levels (CO, NOx, SOx, PM<sub>10</sub>) in the area. The increase of such pollutants in the atmosphere may cause public health risks and other impacts on the environment.

As such, during operation, the impact on the air quality in the area of the proposed project is evaluated as negative (N).

#### 5.7.3 Noise

During the operation, noise is expected to arise due to traffic related noise pollution; vibrations from engines and tires and use of pressure horns. Noise pollution might disturb wildlife and nearby residential areas. This impact is permanent and negative in nature (N).

#### 5.7.4 Use of Natural Resources

#### 5.7.4.1 Energy and Water Consumption

Energy will be consumed during the operation phase for lighting purposes thus slightly contributing in the depletion of natural resources if the new lighting infrastructure was not based on renewable energy. Also in some cases the cleaning of the roads include washing by water thus consuming a significant amount of water. However, this type of cleaning is infrequent and will not cause depletion in the water resources if properly used.

Thus the impact of energy and water consumption is evaluated as a negative impact (N).

#### 5.7.5 Biological Environment

Improving the conditions of the proposed roads will increase the traffic load in the area. As a consequence, if some animals cross the roads they might be exposed to direct mortality or avoidance behavior. The probability of crossing these roads is higher at night and the possible animal hitting accidents will be lower. However, this impact won't affect drastically the condition as the road and this impact already exist.

As for the terrestrial ecosystem, the increase in traffic will lead to increased exhaust emissions from the vehicles passing through the proposed roads thus affecting the life cycle of the trees and vegetation around the roads.

Associated Consulting Engineers

Thus the impact on the biological environment is evaluated as a negative impact (N).

#### 5.7.6 Visual intrusion

As the project is the rehabilitation of existing roads in Jezzine Caza, the surrounding environment, vegetation, and the aesthetical value of the surrounding areas is not likely to be significantly affected. The impact is therefore evaluated as neutral (O).

# 5.8 Potential Health and Safety Impacts during Operation

#### 5.8.1 Traffic and Road Safety

After the rehabilitation of the proposed roads an increase in traffic rates will occur as people will frequently use the rehabilitated roads. In addition, improving the conditions of the road will lead to enhanced vehicular movement and speed thus increasing the chances of road accidents. However, installing safety walls, safety signs, speed limit signs and speed bumps along the proposed roads will decrease the possibility of such accidents and protect pedestrians. In addition, the law enforcement in Lebanon is not always implemented in the country and limited law enforcement is anticipated in Jezzine. As such, this impact is evaluated as negative (N).

# 5.9 Summary of Potential Impacts

After evaluating the potential negative and positive impacts that might arise from the proposed project during both phases (rehabilitation and operation), it was concluded that most of the negative impacts will occur during the rehabilitation phase. These impacts are mainly related to the disruption of nearby residents from the rehabilitation activities along with some impacts on the surrounding environment such as deterioration of soil and water quality if the generated wastewater and solid waste were not managed properly. In addition to the negative impact on the air quality that might arise as a result of heavy rehabilitation activities especially where new pavement is proposed for the roads. On the other hand, job opportunities will be created to the local community during the rehabilitation. It is worth to mention that these impacts are short in term and will diminish as soon as the project is completed. As for the operational phase, the assessed socioeconomic impacts were mostly positive in nature in terms of livelihood improvement within the project area. However, on the long term the proposed project will contribute in increasing vehicular pollutant levels (CO, NOx, SOx,  $PM_{10}$ ) in the area as well as traffic related noise causing public health problems and other impacts on the environment. Table 5-2 and Table 5-3 summarize the impacts during the rehabilitation and operations phases.

Impact	Media	Nature
	Environmental	
Air pollution from emissions of machinery, trucks or open burning activities	Air, nearby communities and workers	Ν
Dust pollution from rehabilitation and excavation activities	Air, nearby communities	Ν
Noise pollution a result of transportation or delivery of raw materials, trucks movement, concrete mixing, drilling, construction and operation of heavy vehicle movement such as excavators	Nearby communities and workers	Ν
Disturbance of nearby areas and animal	Biodiversity and sensitive habitats	Ν

Table 5-2: Summar	y of Impacts during	<b>Rehabilitation Phase</b>
-------------------	---------------------	-----------------------------

Impact	Media	Nature
escape from noise and vibrations		
Contamination of surface water from improper disposal of wastewater from workers, water coming from cleaning of machines and equipment Reduction in overall surface water quality due to improper disposal of construction waste Water pollution due to accidental spill of	Water resources, soil, nearby communities	N
oils and chemicals Contamination of soil from accidental spills of oils and chemicals on the soil from machines and trucks and from	Soil, subsoil and land	N
transportation of chemicals and oils Improper disposal of cut volume may cause contamination of water bodies in rainy weather	Water resources	N
Surface water and soil pollution from improper disposal of solid waste generated from workers and the used materials, construction waste from excavation and drilling activities	Water resources, soil, subsoil and land	N
High consumption rates of electricity, fossil fuel, etc. contributing to overconsumption and depletion of fuel	Energy resources	N
High consumption rates of water for construction related activities	Water resources	Ν
Over extraction of borrowing material and depletion of natural resources (sand, aggregates,)	Soil, subsoil and land	Ν
Tree and floral species disturbance near the site during rehabilitation activities	Biodiversity and sensitive habitats	Ν
Disturbance of animals in the area	Biodiversity and sensitive habitats	N
Potential damage to existing infrastructure	Existing infrastructure and nearby communities	Ν
	Socioeconomic	
Creation of job opportunities for local communities	Local workers, socio-economic activities	Ρ
Local garages will benefit from the equipment oil maintenance and residents will benefit from the rent fees of the offices and the equipment parking area.	Nearby communities, socio-economic activities	P
Small shops will benefit from workers buying goods	Shop owners/renters	Р
Potential Labour Influx	Foreign Workers	N
Possible unequal wage benefits between local and foreign workers	Local and foreign Workers	N
Social tensions due to discrimination from the local community against the foreign workers in the event of potential labor influx	Foreign Workers	Ν
Social tensions in the event of potential labor influx as a result of perception that foreign workers being offered a major proportion of the jobs created by the project	Local and foreign workers	N
Potential child labor for construction activities	Local and foreign children	2N
Traffic congestion in the concerned towns	Nearby communities, socio-economic	N

Impact	Media	Nature
due to transport of construction	activities	
materials, the material that may fall or		
due to temporal road closure		
Potential occurrence of sexual abuse and	Nearby communities	N
exploitation and GBV incidents		
Disruption of local community to access	Nearby communities and socio-	N
services due to construction activities and	economic activities	
temporal road closure		
Disruption in access to shops, nearby	Shop's owners and church visitors	N
churches and Farid Serhal Museum as a		
result of rehabilitation activities and		
possible detours and diversions, thus		
affecting livelihood of shops' owners,		
visitors of the nearby churches and the		
museum		
Material falling from vehicles during	Nearby communities	N
transport may cause traffic accidents or		
congestion		
Com	munity and Worker Health and Safe	ty
Accident and injuries to workers because	Workers	2N
of construction activities risks and injuries		
include: respiratory health risks, over-		
exertion and ergonomic injuries, slips and		
falls		
Injuries from car accidents due to the	Nearby communities	N
presence of construction sites and closure		
of some roads		
Dust generation and noise may cause	Nearby communities	N
health related problems to nearby		
residents		

# Table 5-3: Summary of Impacts during Operation Phase

Impact	Media	Nature
	Environmental	
Increased vehicular pollutant levels in	Air, Nearby communities	N
the area causing public health risks and		
other impacts on the environment		
Noise pollution from traffic related noise	Nearby communities, biodiversity	Ν
pollution; vibrations from engines and	and sensitive habitats	
tires and use of pressure horns		
disturbing wildlife and nearby residential		
areas		
Depletion of natural resources (fuel)	Energy resources	Ν
used for street lighting purposes		
Disruption of animals movement leading	Biodiversity and sensitive habitats	Ν
to direct mortality or avoidance behavior		
as a result of increased traffic load in the		
area		
Possible oil spills events transported	Water resources, soil, subsoil and	Ν
through runoff and storm water overflow	land, nearby communities	
polluting nearby surface and		
groundwater bodies	Conin conversio activitica recebu	N
Accident occurrence due to the	Socio-economic activities, nearby	IN
enhancement of vehicular movement	communities	
resulted from the improvement of road conditions		
	Socioeconomic	
Encouragement of new business	Socio-economic activities, nearby	2P

opportunities, and marketing activities in project region, the increase in land values and facilitate the access to services and improve the living standards	communities	
Improvement in road conditions due to installation of proper safety signs	Socio-economic activities, nearby communities	Р
Enhancement of tourism	Socio-economic activities, nearby communities	Р
Community and Worker Health and Safety		
Increased traffic, accidents rates and risk on pedestrians,	Socio-economic activities, nearby communities	Ν

# 6. MITIGATION OF ENVIRONMENTAL AND SOCIAL IMPACTS

This section outlines the measures required in order to mitigate all impacts identified in Section 5 as well as ensure proper monitoring. These measures have been included in an Environmental and Social Management Plan (ESMP).

# 6.1 Environmental Mitigation Measures during Rehabilitation

#### 6.1.1 Soils and Water Quality

The contractor should install temporary structures (i.e. barriers) to prevent runoff from reaching nearby water courses and avoid working in rainy weather. The contractor should also ensure that the volume of cut will be disposed properly during the rehabilitation phase in controlled disposal sites to be identified by the contractor in coordination with the relevant municipality. It is also recommended to reuse the excavated material whenever possible. In addition, the contactor should ensure that proper waste management practices are being implemented and train workers on waste reduction procedures including reuse or recycle the generated waste whenever possible.

As for the wastewater generated from the workers on site, it is important to ensure the installation of the porta cabin toilets. These toilets should be connected to the existing network or to the polyethylene tank if sewerage network is not available within the project site. The collected wastewater in the polyethylene tank should be discharged into nearby operational wastewater treatment plants if any. In addition, the discharge of wastewater into nearby water courses should be prohibited under any condition especially that there are several water streams proposed road Azour-Tiid-Harf-Btedine El Laqch (To Saida-Jezzine Road) (L3-JE-RD01-a-1, L3-JE-RD01-a-2, L3-JE-RD01-a-3) and the road (L3-JE-RD01-c) which is the Jezzine Kfarhouna Road/Ain Majdlein Road intersection towards Ain Majdlein.

In addition, the contractor should present and abide by a spill prevention and management plan that includes the following:

- Proper handling of chemical and oil on a paved ground;
- Used oil or chemical must be stored in an appropriate area until it's collected and disposed in licensed sites;
- A spill response plan including a spill clean-up procedure should be present at the construction site and all workers should be trained in order to implement it in case of accidental spillage;
- The reduction in use of chemicals and the regular maintenance of the used vehicles and machines;
- A spill collection tank must be installed under generators and specific equipment;
- Used oil from occasional maintenance of machinery should be collected in specific containers and stored on concrete ground.

## 6.1.2 Air Quality

In order to reduce the project's impact on air quality, the following mitigation measures must be implemented:

• Vehicles, equipment and machinery used during rehabilitation should be regularly maintained;

- Mix material in an enclosed space
- Open burning of solid waste must be prohibited;
- Vehicles must move at a low speed on unpaved (20-30km/h);
- Loading of raw material should be done under dust preventive measures (i.e. water sprinkling);
- Raw material storage areas should be covered;
- Water should be sprinkled in order to suppress dust. During windy weathers, dust generating activities should be stopped;
- Transported material should be covered.

#### 6.1.3 Noise

In order to reduce and control the noise generated during the rehabilitation phase especially in the moderately populated residential areas where the road Azour-Tiid-Harf-Btedine El Laqch (To Saida-Jezzine Road) (L3-JE-RD01-a-1, L3-JE-RD01-a-2, L3-JE-RD01-a-3) passes through, the following mitigation measures must be implemented:

- Regular maintenance of all noisy equipment and machinery. This includes changing lubricants, replacing damaged parts, and installing mufflers;
- Drilling and excavation activities should be executed only during working hours;
- Heavy machinery such as percussion hammers and pneumatic drills should not be used during the night without prior approval of the municipality or client.

#### 6.1.4 Use of Natural Resources

Several mitigation measures can be implemented in an effort to reduce natural resource depletion and consumption. These measures include:

- Use water efficiently and reduce water wastage whenever possible;
- Regular site inspection to detect water leakages;
- Whenever possible, use dry-cleaning instead wet cleaning;
- Training and awareness should be raised to workers concerning water usage best practices and water conservation;
- Water use for rehabilitation activities should be obtained in such a way that doesn't disturb the water availability and supply to the existing communities;
- Regular maintenance of the generators and trucks;
- The light in the offices must be shut down during the night when offices are not in use;
- Construction workers must be trained and provided with awareness sheets on efficient energy use;
- Machinery and equipment must be turned off when not in use;
- Ensure that the borrow material are extracted from legal quarrying sites;
- Avoid agriculture land for borrow materials.

#### 6.1.5 Land Cover and Biological Environment

As mentioned earlier, the flora within the project site will not be significantly affected; however, it is important to suppress dust by sprinkling water during rehabilitation especially when rehabilitation activities generate significant amounts of dust. It is also recommended not to undertake dust emitting activities during windy weather. This can minimize the impact of dust accumulation on nearby trees. Moreover, in case of any tree removal, ensure that the contractor will get a permit from the MoA prior to the removal on any tree which is usually given conditional to the reforestation or a compensation paid by the contractor to the MoA in order to buy a number of new plants.

Associated Consulting Engineers

As for the fauna, the following mitigation measures must be implemented:

- Maintenance of vehicles and machinery;
- Drilling, excavation and any other noisy activity only during working hours;
- Prohibit solid waste disposal into nearby areas.

#### 6.1.6 Visual Intrusion

Although visual intrusion during the rehabilitation phase is temporary and will diminish at project completion, some mitigation measures must be implemented during this phase to minimize the impact of visual intrusion on nearby residents. These measures include:

- All sources of light must be shut down during night time to avoid disturbance from light pollution at night;
- Green landscape areas must be preserved whenever possible.

#### 6.1.7 Existing Infrastructure

The impacts on the existing infrastructure were assessed as temporary and were considered as neutral. Following are the mitigation measures:

• Regular coordination with relevant municipalities and authorities should be done in order not to affect existing infrastructures (water, wastewater networks, phone cables...). Splitting works into the road segments will be done to ensure quick progression through roads while causing minimal disruption to traffic.

# 6.2 Environmental Mitigation Measures during Operation

#### 6.2.1 Water and Soil Quality

The rehabilitation of the already existing roads will have minimal negative impacts on groundwater and surface water during the operational phase. Although the project will include the rehabilitation of drainage system, however, local authorities are responsible for regularly maintaining these systems in order to prevent the storm water runoff carrying pollutants, deposits and residues from road surfaces and reaching at the end surface and groundwater water resources and soil and to prevent their blockage and storm water overflow. It is recommended to maintain this system especially before the start of the rainy season and continually collect solid waste in order to prevent the blockage of the drainage system.

#### 6.2.2 Air Quality

The following mitigation measures must be implemented in order to reduce traffic related pollutant emissions:

- Ensure that the road is regularly maintained to ensure good surface conditions;
- Fixing speed limit along then roads;
- Frequent air quality monitoring must be done along the roads area to ensure that ambient air quality parameters are within the standards.

#### 6.2.3 Noise

Mitigation measures that should be implemented in order to minimize the traffic related noise include sound signs should be placed near sensitive areas to prevent people from using the pressure horns.

#### 6.2.4 Use of Natural Resources

The following mitigation measures must be implemented in order to reduce the impact on natural resources:

- If possible, use of eco-friendly light bulbs as during the operation phase of the project this will reduce the consumption of energy;
- Cleaning activities that requires a lot of water must be replaced by dry cleaning techniques.

#### 6.2.5 Biological Environment and Land Resources

In order to minimize the impact on the existing biological environment the following must be implemented:

- Install signs such as speed limit signs and animal crossing signs at areas where animals (i.e. cats, sheep, goats, dogs) cross from one side of the road to another.
- Prohibit solid waste disposal in undesignated locations areas;
- Ensure that the road is regularly maintained to ensure good surface conditions
- Plant some trees along the roads as proposed by the participants during the public hearing

#### 6.2.6 Visual Intrusion

As the project is the rehabilitation of existing roads in Jezzine Caza, the surrounding environment, vegetation, and the aesthetical value of the surrounding areas is not likely to be significantly affected. Hence no mitigation measures are proposed.

# 6.3 Social Mitigation Measures during Rehabilitation

#### 6.3.1 Socioeconomic

#### 6.3.1.1 Economic Activities

The proposed project is considered to have a positive impact on the economical profile of the local community. In order to enhance this impact, priority of hiring should be given to qualified local residents, especially jobs that require skills and professional jobs. In addition, the contractor must abide by the following mitigation measures to prevent any disturbance to the local community:

- Warn the staff strictly not to involve in any unethical activities and to obey the local standards and cultural norms;
- Select specific timings for the rehabilitation activities especially near residential areas;
- Ensure that the generated solid waste and liquid waste is disposed or discharged in an environmentally friendly way and in selected areas;
- Ensure GRM is accessible to local communities and workers to send their suggestions, concerns and complaints.

Moreover, as mentioned earlier, the owners of the identified shops mainly along the road Azour-Tiid-Harf-Btedine El Laqch (To Saida-Jezzine Road) (L3-JE-RD01-a-1, L3-JE-RD01-a-2, L3-JE-RD01-a-3), and the visitors of both churches in Azour (L3-JE-RD01-a-1), the three churches in Btedine El Laqch (L3-JE-RD01-a-2), and the one church in Ain Majdlein along the road (L3-JE-RD01-c) which is the Jezzine Kfarhouna Road/Ain Majdlein Road intersection towards Ain Majdlein within the project site will be affected during the rehabilitation phase. Some mitigation measures must be implemented during this phase to minimize this impact such as:

- Ensure that access to small shops is not blocked by installing wooden boards where necessary;
- Maintain a passing corridor within the alignment to grant access to nearby properties;
- Inform the shops' owners ahead of time about rehabilitation date;
- Proper installation of sign boards;
- Timely completion of the rehabilitation phase;
- Proper communication and coordination with affected shop owners and robust GRM that is fully functional and operational that should be widely disseminated.

It is worth mentioning that shops will not be closed during the rehabilitation phase and if the proposed mitigation measures were undertaken properly, the livelihood of the shops' owners will not be negatively affected.

#### 6.3.1.2 Potential Labor Influx

The proposed project is not expected to cause labor influx. Yet, in case of potential labor influx, the risk of sexual abuse and exploitation and sexual harassment induced by labor influx, should be reduced as much as possible. The contractor should implement the following prior to project rehabilitation:

Draft CoC and the guidelines for a GBV and Violence Against Children (VAC) Action Plan;

- Ensure that workers at the rehabilitation site understand and sign the Code of Conduct, presented in annex 2 that targets GBV risks, specifically Sexual Exploitation and Abuse and/or Sexual Harassment induced by labor influx, and penalizes the perpetrators of GBV
- All workers including contractor, foreign workers and possibly international consultants should sign CoC written in a language that is appropriate;
- All workers are committed to prevent and report sexual abuse and exploitation incidents within the work site and in its immediate surrounding communities;
- Respond to the reported incidents as a matter of priority. The contractor should coordinate with a service provider in this regard;
- Inform workers and the local communities that a GRM is available coordinate with the relevant municipalities and all affected parties in order to ensure that they are informed of all the contractor activities including a potential labor influx. The GRM should be widely disseminated and include an anonymous channel for potential gender-based violence survivors to report incidents channel to ensure confidentiality and protection to GBV survivors reporting incidents. (See more details in Section 8.2.2).
- Availability of a GRM with multiple channels to initiate a GBV complaint, which ensures confidential reporting with safe and ethical documenting of GBV cases, including Sexual Exploitation and Abuse and Sexual Harassment.

#### 6.3.1.3 Social Tensions

The following mitigation measures must be implemented in order to minimize the social tension during the rehabilitation works between local and the foreign workers as a result of a potential labor influx:

- Conduct awareness campaigns for the local community regarding the potential foreign worker influx and how their engagement can affect the local economic sector in a positive way. These campaigns must also inform the local community that these workers will sign code of conduct before starting the work and thus their behavior will be controlled. There needs to be transparency, good communication and outreach, and robust and fully functional GRM during project implementation to prevent, minimize or mitigate this perception;
- Ensure that all workers (locals and foreign, skilled and unskilled) will be compensated equally as per the scale of market price rates and have equal contractual benefits and working opportunities.
- Ensure GRM is accessible to local communities including all relevant stakeholders who can use this mechanism to send their suggestions, concerns and complaints.

#### 6.3.1.4 Child Labor

The following mitigation measures must be implemented in order to ensure that the contractor will not recruit children who are under the legal age as workers on the site, especially in the case of the day laborers:

- Daily registrations of workers and verification of their age to prevent child labor;
- Abide by the Labor Law and ensure that workers below 18 years are not engaged in construction works;
- Ensure the contractor is aware of the penalties that Labor Law is imposing in the case of child labor;
- Oblige the contractor to strictly abide by the Labor Law through the CDR tender documents that should include prohibition of child labor
- The contractor should follow a code of labor practice that details the policy for hiring individuals and that prevents child labor.

#### 6.3.1.5 Traffic & Road Safety

As mentioned earlier, improving the conditions of the road will lead to enhanced vehicular movement and speed thus increasing the chances of road accidents. However, implementing the several mitigation measures can decrease the possibility of such accidents and protect pedestrians. Implementing the following measures can also minimize the traffic congestion and resident's inconvenience and ensure road safety during the rehabilitation of the roads:

- Install safety walls, safety signs, speed limit signs and speed bumps along the proposed roads;
- Ensure that the road is regularly maintained to ensure good surface conditions;
- Inform the local community about the location of detours, road blockages or diversions through public announcements and proper diversion signage;
- In case the works imply the temporary closure of some of the busy roads within the project site, traffic shall be secured via alternative routes to reach relevant destinations;
- Inform public about schedule of rehabilitation and place signs near the working areas;
- Take into consideration to restrict the period of rehabilitation works during summer as suggested by the women during the public hearing session;
- Prepare and abide by a Spill Prevention & Management Plan;
- Abide by traffic regulations;
- Install proper warning in culturally appropriate languages and written in clear and understandable manner;

- A flagman should be positioned on the proposed roads to warn the passing cars and ensure the traffic is not blocked;
- Coordinate with the municipality police to help in traffic management;
- Vehicles carrying construction materials will be restricted during the daytime;
- The contractor should also ensure that the transported material by the trucks is well covered;
- Ensure access to external GRM.

#### 6.3.2 Cultural Heritage

The proposed project is located within an area that does not include archaeological sites. However, unknown artefacts may be uncovered during drilling activities. If any archaeological finding was therefore suspected during this phase, work should be halted immediately and the Directorate General of Antiquities must be informed. Moreover, the contractor should ensure the access to the cultural sites that includes the six churches and the museum of Farid Saleh is not blocked and easily accessed through the wooden structures if necessary.

#### 6.3.3 Existing Infrastructure

Regular coordination with relevant municipalities and authorities should be undertaken in order to avoid any existing infrastructures along the road (water, wastewater networks, phone cables) and in case of accidental damage, coordination with the relevant authorities should be undertaken immediately to avoid interrupting any services from the local population.

# 6.4 Community and Worker Health and Safety Measures during Rehabilitation

#### 6.4.1 Occupational Health Safety

#### 6.4.1.1 Personal Protective Equipment and Worker Safety

The contractor should ensure workers safety from any possible accident. Workers should wear personal protective equipment (PPE) and the contractor should supplement the working site by a first aid kit:

- Workers should wear hard hats to avoid any potential objects fall or accidental head contact with electrical hazards;
- Safety glasses should be worn during the rehabilitation phase in order to avoid the exposure to flying particles or harmful chemicals;
- Workers should wear the right gloves to protect their hands. Different type of gloves could be used according to the undertaken rehabilitation activity;
- Boots with slip-resistant and puncture-resistant soles should be worn by the workers on construction site;
- Contractors should submit an Occupational Health and Safety plan to be reviewed and approved by the Supervision Engineer;
- The contractor should abide by the assigned work schedule (OSHA, 2011).

In order to minimize the occupational health risks, the following mitigation measures must also be implemented at the construction site:

• Training of workers in lifting and materials handling techniques;

- Planning work site layout to minimize the need for manual transfer of heavy loads;
- Implementing administrative controls into work processes, such as job rotations and rest or stretch breaks;
- Sorting and placing loose construction materials or demolition debris in established areas away from foot paths;
- Cleaning up excessive waste debris and liquid spills regularly;
- Training and use of temporary fall prevention devices, such as rails or other barriers able to support a weight;
- Planning and segregating the location of vehicle traffic, machine operation, and walking areas, and controlling vehicle traffic through the use of one-way traffic routes, establishment of speed limits, and on-site trained flag-people wearing high-visibility vests or outer clothing covering to direct traffic;
- Ensuring moving equipment is outfitted with audible back-up alarms (WB-IFC, 2007).

In addition, effective Occupational Health and Safety Plan for rehabilitation should include at least the following components:

- Proper signage in and around the site in local languages;
- Fire-fighting measures;
- Guard rails and toe boards on all openings and edges;
- Proper storage and signage of materials including Material Safety Data Sheets;
- Safety measures during demolition works;
- Safety measures according to type of equipment;
- Personal safety equipment;
- Medical services which includes medical examination for all workers, first aid kit and personnel, and keeping logs of all medical records;
- Fencing around the construction site at all times;
- Sanitary facilities;
- Sanitary facilities to be covered, easily accessible, ventilated, well lit, maintained, and sanitized;
- Safe drinking water in accordance with regulations.

#### 6.4.1.2 Electrical Safety

The following mitigation measures must be implemented in order to minimize electrical hazards and accidents:

- The electrical activities and working on new and existing hot electrical circuits should be prohibited if all power is still turned on.
- All frayed, damaged or worn electrical cords or cables should be replaced and flexible cords and cables should be protected from damage.
- All electrical tools and equipment should be maintained and checked regularly for any defect.

#### 6.4.2 Community Health and Safety

Local resident and passer-by safety should be ensured as well. For this purpose, the following mitigation measures must be implemented:

- Proper safety and diversion signs must be installed at sensitive areas within the project area (i.e. near schools, medical centers, hospitals and shops) as well as physical obstacles such as bumps and rumble strips;
- Secure the site and restrict access to it;

- Access to hospitals should not be impeded at no time;
- Training of heavy machinery drivers about road safety;
- Inform the local community about the rehabilitation schedule and abide by assigned timing;
- Install pedestrian and vehicular passages near residential areas Accidental oil spillage shall be well controlled;
- Develop a site-specific Public Health and Safety Plan and Occupational Health and Safety;
- Apply Best Applicable Practices on Road Safety;
- Ensure access to external GRM.

# 6.5 Social Mitigation Measures during Operation

The socioeconomic conditions of the area where the proposed roads are rehabilitated will be improved positively. However, public health and safety should always be ensured through applying the best practices on road safety along the rehabilitated roads.

# 7. ENVIRONMENTAL AND SOCIAL MANAGEMENT AND MONITORING PLANS

# 7.1 Institutional Setup and Capacity Building

#### 7.1.1 National Institutions

The project works will be executed on the main road network which is under the jurisdiction of the MOPWT. In Lebanon, donor-funded road works projects are implemented by CDR upon the request of the Council of Ministers (COM). Therefore, in the context of REP project, CDR (Road and Transport Department) will execute the project on behalf of the Government/MOPWT.

In order to achieve proper environmental and social management and monitoring, a clear, functional institutional structure was defined (refer to Figure 7-1). During the rehabilitation phase, the contractor would be the primary actor; ensuring compliance of works with the different items specified in the environmental and social management plan. Accordingly, the contractor will be supervised by several entities appointed by CDR. CDR will be responsible for constant monitoring of the rehabilitation works through weekly and/or monthly reports (sent by the contractor) and site visits, ensuring and enforcing mitigation measures.

More specifically, the CDR will develop a Project Implementation Unit (PIU) dedicated to the project, which includes social and environmental specialists to monitor and evaluate the project. Moreover, it will engage a supervising consultant to directly monitor the contractor. In this context, planning, implementation and supervision of environmental and social safeguards will thus take place at different stages (a) PIU, (b) Supervising Consultant, and (c) Contractor.

PIU will be responsible for providing the overall plan direction, technical support, appraisal and validation of environmental and social management plans, and monitoring of environmental and social compliance and progress reporting to the World Bank. The responsibility of implementation and management of environmental/social safeguards by the PIU will be coupled with the assignment of supervising consultant (focal point(s) for environmental and social safeguards) who will be in charge of ensuring sound application of the ESMP. Finally, implementation of the ESMPs will mainly be the Supervising Engineer duty and consequently the Supervising Engineer will have to appoint qualified environmental, health and safety consultant and a social development consultant in order to ensure that the Contractor is compliant with the ESMPs during the rehabilitation phase of the project.

The main concerned municipalities will be involved in managing and communicating local community's potential complaints to the CDR (PIU) through the Grievance Redress Mechanism (GRM) process through a local GRM based in each project site road location for local communities' accessibility.

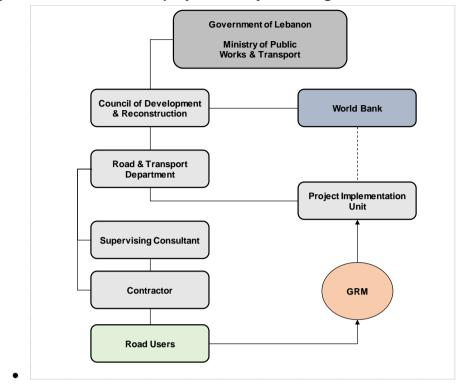


Figure 7-1: Roads and Employment Project Management Structure

#### 7.1.2 Training

In the context of the proposed project, the supervising consultant will prepare environmental and social training course (environmental and social management, health and safety issues) prior to the handover of the road project for the contractors and field supervision staff.

The main objective of the training is to:

- Meet regulatory requirements in capacity development in support of road rehabilitation;
- Develop technical and administrative procedures for monitoring air quality, traffic scheme recording accidents number;
- Implement data collection for monitoring activities;
- Establish a continuous improvement process for safety;
- Ensure that staff knows and understands the potential risks associated with road safety;
- Enhance knowledge and skills of municipality employees, enabling them to perform their responsibilities in the areas of health and safety.

Training programs must be incorporated with a feedback loop to ensure their relevance and acceptance by staff and will be reviewed periodically and updated when necessary. The implementation of the training programs will raise awareness to the involved municipalities of the Caza in the following topics:

- Environmental and social laws, regulations, and standards;
- Traffic and Road Management System;
- Occupational hazard and personal protective equipment;
- Emergency response and chemical spills;
- Sampling techniques and environmental and social monitoring guidelines;
- Risks associated with road conditions, lack of safety measures and signage;
- Pollution health impacts and prevention measures;

- Operating procedures on the rehabilitated roads (Incident Reporting and Investigation);
- Grievance Redress Mechanism (GRM);
- Codes of Conduct.

# 7.2 Environmental and Social Mitigation Plan

Table 7-1 presents the Environmental and Social Mitigation Plan for road rehabilitation project during the rehabilitation and operation phases respectively. The plan for the rehabilitation phase should be included in the contractor's tender documents to ensure that all requirements have been taken into consideration by them and will be implemented during the rehabilitation phase.

Project Activity	Potential Impact	Proposed Mitigation	Responsibility of Mitigation	Responsibility of Direct Supervision	Estimated Cost	
Rehabilitation	Environmental Impacts					
	Air pollution from emissions of machinery, trucks or open burning activities	Use properly maintained equipment Abide by a dust management plan Water the ground when extremely windy Mix material in an enclosed space Cover material when transporting	Contractor	Supervision Engineer	4,000 \$	
	Dust pollution from rehabilitation and excavation activities					
	Noise pollution a result of transportation or delivery of raw materials, trucks movement, concrete mixing, drilling, construction and operation of heavy vehicle movement such as excavators	Maintenance of vehicles and machinery Excavation and any other noisy activity only during working hours Prohibit solid waste disposal into undesignated sites	Contractor	Supervision Engineer	3,000 \$	
	Disturbance of nearby areas and animal escape through noise and vibrations					
	Contamination of surface water and pollution of ground water from improper disposal of wastewater from workers and of wash water coming from cleaning of machines and equipment	Install temporary structures to prevent runoff from reaching nearby water bodies Avoid working in rainy weather Connect the generated wastewater from workers to the sewage network or to polyethylene tank Discharge the pumped wastewater from the polyethylene tank into nearby operational wastewater treatment plants Prohibit the discharge of wastewater into nearby water bodies under any condition	Contractor	Supervision Engineer	5,000 \$	
	Water pollution due to accidental spill of oils and chemicals from trucks and from	Prepare and abide by a Spill Prevention & Management Plan Used oil from occasional maintenance of	Contractor	Supervision Engineer	5,000 \$	

#### Table 7-1: Environmental and Social Mitigation Plan during Rehabilitation and Operation phases

Project Activity	Potential Impact	Proposed Mitigation	Responsibility of Mitigation	Responsibility of Direct Supervision	Estimated Cost
	transportation of chemicals and oils Improper disposal of cut volume may cause contamination of water bodies in rainy weather	machinery or chemicals must be stored in an appropriate area until it's collected and disposed in a controlled disposal site Minimize soil exposure time Proper storage of raw material including chemicals and fuel and handling must be on a paved and sealed floor Regular maintenance of vehicles Minimize the use of chemicals Reuse of excavated material whenever possible Disposal of excavated material in controlled			
	Contamination of soil and surface water bodies from the improper disposal of solid waste generated from workers and the used materials, construction waste from excavation and drilling activities	disposal site Proper disposal of construction waste in controlled disposal site to be identified by the contractor in coordination with the relevant municipality Proper waste management practices Reuse or recycle the generated waste whenever possible Reuse of excavated material whenever possible Disposal of excavated material in controlled disposal site to be identified by the contractor in coordination with the relevant municipality Train workers on waste reduction procedures	Contractor	Supervision Engineer	1,500 \$
	High consumption rates of electricity, fossil fuel, etc. contributing to overconsumption and depletion of fuel	Maintenance of the generators and trucks Light in the site offices shut down during the night Construction workers must be trained and provided with awareness sheets on efficient energy use Machinery and equipment must be turned off when not in use	Contractor	Supervision Engineer	5,000 \$

Project Activity	Potential Impact	Proposed Mitigation	Responsibility of Mitigation	Responsibility of Direct Supervision	Estimated Cost		
wat acti Red and to ir	High consumption rates of water for construction related activities	Use water in the most efficient way and reduce wastage Regular site inspection to detect water leakages Whenever possible, use dry-cleaning instead wet cleaning Training and awareness should be raised to workers concerning water usage best practices and water conservation Proper disposal of construction waste	Contractor	Supervision Engineer	5,000 \$		
	Reduction in overall ground and surface water quality due to improper disposal of construction waste						
	Depletion of natural resources due to the unsustainable extraction of borrowing material (sand, aggregates,)	Ensure that the borrow material are extracted from legal sites Avoid agricultural lands to extract borrowing material In case extraction was done from	Contractor of the quarry site	Supervision Engineer			
	Potential disruption of existing flora	Suppress dust by sprinkling water during rehabilitation In case of any tree removal, ensure that the contractor will get a permit from the MoA	Contractor	Supervision Engineer	-		
	Social Impacts						
	Temporary potential Labour Influx	Priority hiring to qualified local community GRM for local communities	Contractor	Supervision Engineer	-		
effect shop o Distur access	Economic Activities and its effect on the livelihood of the shop owners	Install overpass structures from the road to the shops, churches and museum Maintain a passing corridor within the alignment to grant access to nearby properties Ensure that access to small shops, churches and museum is not blocked by installing wooden boards Inform the shops' owners, churches and the museum ahead of time about rehabilitation date	Contractor	Supervision Engineer			
	Disturbance of visitors and the access to the six churches and Farid Serhal Museum				-		

Project Activity	Potential Impact	Proposed Mitigation	Responsibility of Mitigation	Responsibility of Direct Supervision	Estimated Cost
		Proper installation of sign boards in culturally appropriate languages and written in clear and understandable manner Timely completion of the rehabilitation phase Ensure access to external GRM			
	Discrimination from the local community against the potential influx of foreign workers	Conduct awareness campaigns for the local community regarding foreign workers influx Inform the local community that worker will sign code of conduct before starting the work GRM for local communities and all relevant stakeholders	Contractor	Supervision Engineer	
	Possible unequal wage benefits between local and foreign workers	Ensure that all workers (locals and foreign, skilled and unskilled) shall be compensated and are contracted equally as per the scale of market price rates, have equal contractual benefits and working conditions, and have access to internal GRM	Contractor	Supervision Engineer	-
	Possible recruitment of children who are under the legal age as workers on the site, especially in the case of the day laborers	Daily registrations of workers and verification of their age to prevent child labor Abide by the National Labor Law Ensure the contractor is aware of the penalties that Labor Law imposes in the case of child labor Oblige the contractor to strictly abide by the Labor Law through the CDR tender documents that should include prohibition of child labor	Contractor	Supervision Engineer	-
	Disruption of local community to access services due to construction activities and temporal road closures	Traffic shall be secured via alternative routes to reach relevant destinations in case the works imply the temporary closure of this road	Contractor	Supervision Engineer	-

Project Activity	Potential Impact	Proposed Mitigation	Responsibility of Mitigation	Responsibility of Direct Supervision	Estimated Cost
		Inform the local community about the location of detours, road blockages or diversions through public announcements and proper diversion signage Ensure access to external GRM			
	Damage of existing infrastructure	Regular coordination with relevant municipalities especially where new infrastructure project such as the installation of new wastewater network are planned Conducting trial pits	Contractor	Supervision Engineer	-
	Potential occurrence of gender- based violence, sexual abuse and exploitation incidents	Draft CoC and the guidelines for a GBV and VAC Action Plan All workers should understand, and sign CoC written in their native language Respond to the reported incidents of sexual abuse exploitation as a matter of priority Regular training on gender-based aspects, internal and external GRM that includes an anonymous channel for protection of complainants' identity and confidentiality Availability of a GRM with multiple channels to initiate a GBV complaint, which ensures confidential reporting with safe and ethical documenting of GBV cases, including Sexual Exploitation and Abuse (SEA) and Sexual Harassment (SH)	Contractor	Supervision Engineer	-
	Slight increase in traffic due to the transport of construction materials or due to the material that may fall	Ensure traffic is not blocked during transportation Inform residents and place signs near the working areas in culturally appropriate	Contractor	Supervision Engineer	1,500\$
	Traffic congestion in the town due to temporal road closure	languages and written in clear and understandable manner Ensure communities have access to GRM			
	Material falling from vehicles	Cover transported material			

Project Activity	Potential Impact	Proposed Mitigation	Responsibility of Mitigation	Responsibility of Direct Supervision	Estimated Cost
	during transport may cause traffic accidents or congestion	Abide by traffic regulations Operate well maintained vehicles			
	Accident and injuries to workers and public because of rehabilitation activities	Workers to wear proper safety gear (PPE) Presence of first aid kits (at least three) on the construction site			
	Dust generation and noise may cause health related problems for workers and disturbance to residents	Inform residents and place signs near the working areas Proper management of trucks and heavy machinery entering and exiting the construction site Develop a site-specific Public Health and Safety Plan and Occupational Health and Safety Apply Best Applicable Practices on Road Safety	Contractor	Supervision Engineer	3,000 \$
		Community and Wor	ker Health and Safety		
	Accident and injuries to workers and public because of rehabilitation activities	Develop and implement a site-specific Public Health and Safety Plan and Occupational Health and Safety Plan			
	Dust generation and noise may cause health related problems for workers and disturbance to residents	Workers to wear proper safety gear (PPE) Presence of first aid kits (at least three) on the construction site Inform residents and place signs near the working areas Proper management of trucks and heavy machinery entering and exiting the construction site Apply Best Applicable Practices on Road Safety	Contractor	Supervision Engineer	3,000 \$
Operation		Environme	ntal Impacts		
	Increased vehicular pollutant levels (CO, NOx, SOx, PM <sub>10</sub> ) in the area causing public health	Ensure that the road is regularly maintained to ensure good surface conditions Frequent air quality monitoring must be	Local authorities	-	3,000 \$

Project Activity	Potential Impact	Proposed Mitigation	Responsibility of Mitigation	Responsibility of Direct Supervision	Estimated Cost
	risks and other impacts on the environment.	done along the roads area to ensure that ambient air quality parameters are within the standards			
	Blockage of drainage systems and overflow of storm water transporting residues and pollutants to nearby water bodies and soils	Ensure that the drainage system is regularly maintained especially before the start of the rainy season and that solid waste is continually collected	Local authorities	-	-
	Noise pollution from traffic related noise pollution; vibrations from engines and tires and use of pressure horns disturbing wildlife and nearby residential areas	Installation of signs near sensitive areas to prevent people from using the pressure horns	Local authorities	-	4,500 \$
	Depletion of natural resources (fuel) used for street lighting purposes	Install eco-friendly light fixtures for the streetlight infrastructure to reduce the consumption of non-renewable sources of energy	Local authorities	-	Quotation to be provided from local or international suppliers
	Disruption of animalmovement leading to direct mortality or avoidance behavior as a result of increased traffic load in the area	Install speed limit and animal crossing signs at areas were animals cross the roads	Local authorities	-	2,500
		Community and Wor	ker Health and Safety		
	Increased traffic, accidents rates and risk on pedestrians	Apply Best Applicable Practices on Road Safety	Local authorities	-	1,500

# 7.3 Monitoring Plan

Continuous monitoring during both rehabilitation and operation of the project will be required to ensure the effectiveness of the proposed mitigation measures. Through sound environmental and social management and implementation of a monitoring plan, the rehabilitation of the roads in Jezzine Caza will avoid incurring the major adverse impacts. The aims of the monitoring plan are:

- Verify the environmental and social impacts predicted in the ESMP study;
- Determine project compliance with national and international requirements and standards;
- Monitor the performance of the project and the effectiveness of mitigation measures;
- Take remedial action if unexpected problems and unanticipated impacts arise.

For additional information, refer to Section 7.3.2 for Reporting and Section 7.1 for Institutional setup and capacity building. Table 7-2 shows the Environmental Monitoring Plan for the rehabilitation and operation phases.

### 7.3.1 Monitoring Plan Implementation

To ensure implementation of the plan during rehabilitation a Health, Safety and Environmental Officer and a social development consultant should be appointed on site by the Supervision Engineer at all times and at all the locations of the sensitive receptors that were presented in Figure 4-11.

In order to properly implement the monitoring plan during operation, suitable equipment and technical skills are required. These are necessary to ensure the proper implementation of all proposed mitigations activities that this report recommends. The monitoring plan should be implemented in collaboration with CDR and local authorities.

## 7.3.2 Documentation and Reporting

### 7.3.2.1 During Rehabilitation

During the rehabilitation phase, regular monitoring results must be documented in order to track and analyze the frequency of potential impacts and accidents that might occur. The project supervision engineer is responsible for the reporting and establishing a comprehensive database for all monitoring activities. The report must include key indicators such as:

- Type of the activity monitored;
- Date of monitoring and weather conditions;
- Photographic documentation;
- Name of the person that is conducting the monitoring;
- Method of monitoring (sampling, visual inspection, ...);
- Number and type of samples;
- Results of the monitoring (concentrations, accidents, frequency, etc.);
- Number of internal and external grievances as per the log;

- Code of conduct trainings and number of signed forms, attendance sheets to GBV trainings, worker's age, GRM log, etc...
- Dates of trainings;
- Mitigation measures undertaken,
- Title and dates of training programs.

After documenting, the supervision engineer must submit the reports to the CDR and the WB on a quarterly basis. In addition, there should be immediate reporting of severe incidents (such as fatal accidents).

### 7.3.2.2 During Operation

Quarterly environmental and social monitoring reports should be prepared to analyze the collected data, assess monitoring activities and provide recommendations to ensure the effectiveness of the overall environmental and social monitoring and management plan during the project life span.

An independent monitoring and evaluation consultant will be responsible for submission of an annual report concerning the different updates of the project status during postcompletion phase.

Table 7-2 shows the Environmental and Social Monitoring Plan for the rehabilitation and operation phases.

Project Activity	Impact	Monitoring Indicators	Responsibility	Frequency / Duration	Location	Methods	Estimated Cost
Rehabilitation			Environme	ental Impacts			
	Air pollution (Dust /GHG Emissions)	<ul> <li>Volume of dust dispersion</li> <li>Plume color</li> </ul>	Supervision Engineer	Weekly and during activities that generates significant amount of air pollutants	Throughout the project area near sensitive receptors	Visual observation and photographic documentation of dust dispersion (scale and direction) and 1-hr and 24- hr measurements when significant amount of air pollutants are generated	\$1,500/event
	Noise and Light Pollution	• Leq, Lmin and Lmax	Supervision Engineer	Weekly and during activities generating significant noise levels or upon receiving a complain	Throughout the project area near sensitive receptors	Single sample per location (average 1hr reading- 15minintervals) during morning (7-8am), evening (1-2pm) and night (4-5pm)	\$300 (cost of noise monitoring machine)
	Contamination of surface water bodies and soil from the generated	<ul> <li>Check for leakages in the connections between the porta cabin toilets and the existing network or polyethylene tank</li> </ul>	Supervision Engineer	Weekly	Throughout the project area and at the porta cabin toilet sites	Visual inspection	-No Cost

### Table 7-2: Environmental and Social Monitoring Plan during Rehabilitation and Operation Phases

Project Activity	Impact	Monitoring Indicators	Responsibility	Frequency / Duration	Location	Methods	Estimated Cost
	domestic wastewater from workers and liquid waste from rehabilitation activities	<ul> <li>Check the discharge endpoint of the pumped wastewater from the polyethylene tank</li> <li>Effluent from construction activities (Concrete mixing, dust minimizing, washing of equipment)</li> </ul>					
	Contamination of surface water bodies and soil from the generated solid waste	<ul> <li>Ensure active solid waste management plan</li> <li>Construction and demolition waste</li> <li>Waste of the workers on site</li> </ul>	Supervision Engineer	Weekly	Collection points present on sites	Visual inspection	-
	Reduction in overall surface water and soil quality Accidental Releases	<ul> <li>Ensure active spill prevention and management plan</li> <li>Chemicals, oils and fuel spill incidents</li> </ul>	Supervision Engineer	Weekly	Active construction sites	Visual inspection	-
	Depletion of non-renewable energy resources	<ul> <li>Inspection of the quantities and types of the used fuel and oils</li> </ul>	Supervision Engineer	Weekly	Fuel and oils purchase bills	Visual inspection	-
	Depletion of water resources	<ul> <li>Inspection of water quantities</li> <li>Monitoring the different drilling and construction activities</li> <li>Ensure active spill and accident prevention plan</li> </ul>	Supervision Engineer	Weekly	Water purchase bills	Visual inspection	-

Project Activity	Impact	Monitoring Indicators	Responsibility	Frequency / Duration	Location	Methods	Estimated Cost
	Destruction of existing Land Resources	<ul> <li>Check the infrastructure locations and that excavation works do not interfere with it</li> </ul>	Supervision Engineer	Weekly	In location where excavation and drilling is planned (mainly where new pavement is assigned)	Visual inspection	-
	Tree and floral species disturbance near the site during rehabilitation activities	Site observation	Supervision Engineer	Weekly	Around proposed roads	-	-
			Social	Impacts			
	Traffic congestion	<ul> <li>Check traffic conditions during transportation of materials</li> <li>Ensure traffic is not blocked</li> <li>Ensure traffic is relocated properly</li> <li>Ensure all safety precautions are abided by</li> </ul>	Supervision Engineer	Daily	Throughout the project area	Visual inspection	-
	Labor conditions	<ul> <li>Proportion of Lebanese vs Syrian workers</li> <li>Worker's age</li> <li>GRM log</li> <li>Attendance sheets to GBV trainings</li> <li>Number of workers trained to SEA</li> </ul>	Supervision Engineer	Monthly			

Project Activity	Impact	Monitoring Indicators	Responsibility	Frequency / Duration	Location	Methods	Estimated Cost
		<ul> <li>Number of workers who signed Code of Conduct</li> </ul>					
	Labor Influx	<ul> <li>Number of reported Sexual abuse and exploitation (SEA) incidents</li> </ul>	Supervision Engineer	Monthly			
		<ul> <li>Number of reported inappropriate communication and language incidents among the workers</li> </ul>	Supervision Engineer	Monthly			
		Com	munity and Worker O	ccupational Health and	Safety		
	Accident and injuries to workers	<ul> <li>OHS plan approved by the Owner and implemented by Contractor.</li> <li>Worker training records</li> <li>Permit to Work for high risk activities</li> <li>OHS supervisor notes</li> <li>Ensure signs are in place before works begin</li> <li>Visual inspections to ensure that all workers are wearing their PPEs</li> <li>Accident log recording injuries and accidents within the workers</li> </ul>	Supervision Engineer	Daily	Along the proposed roads	Visual inspection Accidents records	-
	Accident and injuries to the public	Ensure the installation of pedestrian and vehicular	Supervision Engineer	Daily	Along the proposed roads	Visual inspection Accidents	-

Project Activity	Impact	Monitoring Indicators	Responsibility	Frequency / Duration	Location	Methods	Estimated Cost
		<ul> <li>passages near residential areas</li> <li>Ensure road diversion and construction attention signs are in place before works begin</li> <li>Record injuries and accidents within passers- by</li> <li>Site-specific Public Health and Safety Plan approved by Engineer and implemented by contractor</li> <li>Best practices are applied</li> <li>Community complains</li> </ul>				records Complains	
Operation			Environme	ental Impacts			
	Water and soil pollution (Storm water overflow due to drainage systems blockage)	<ul> <li>Clean water drainage systems</li> <li>Visual inspection of water over flows on the roads</li> </ul>	Local authorities	Before the beginning of the winter season	Along the drainage systems and culverts	Visual inspection	-
	Air pollution (dust emissions)	<ul> <li>Total Suspended</li> <li>Particles (TSP), PM10,</li> <li>PM2.5 (wherever feasible), SOx, NOx and CO</li> </ul>	Ministry of Environment	As nationally or locally planned or upon community complain	At main receptors along the proposed roads	1-hr and 24- hrmeasurements ,and visual observation of dust dispersion(scale and direction)	Within MOE budget

Project Activity	Impact	Monitoring Indicators	Responsibility	Frequency / Duration	Location	Methods	Estimated Cost
	Noise pollution	• Leq, Lmin and Lmax	Ministry of Environment	As nationally or locally planned or upon community complain	At main receptors along the proposed roads	Single sample per location (average1hr reading- 15minintervals) during morning (7-8am), evening (1-2pm) and night (4-5pm)	Within MOE budget
			Community and Wo	orker Health and Safety			
	Car accidents	<ul> <li>Number of car accidents</li> <li>Cause of accidents</li> <li>Location of accidents</li> </ul>	Traffic Authorities	Annually	Along the proposed roads	Records of car accidents, cause of accidents and location of accidents	-

### 7.3.3 Guidelines for Health and Safety Plan during Rehabilitation

An effective Occupational Health and Safety Plan for rehabilitation should include at least the following components:

- Proper signage in and around the site in local languages and access to an internal GRM;
- Fire-fighting measures;
- Guard rails and toe boards on all openings and edges;
- Proper storage and signage of materials including Material Safety Data Sheets;
- Safety measures during demolition works;
- Safety measures according to type of equipment;
- Personal safety equipment;
- Medical services which includes medical examination for all workers, first aid kit and personnel, and keeping logs of all medical records;
- Fencing around the construction site at all times;
- Sanitary facilities (washing basin, urinal);
- Sanitary facilities to be covered, easily accessible, ventilated, well lit, maintained, and sanitized;
- Safe drinking water in accordance with regulations.
- Access to an Internal GRM.

All construction staff should be trained on the Health & Safety Plan and the specific safety measures related to their own activities.

# 8. CONSULTATION, DISCLOSURE AND GRM

# 8.1 **Public Consultation**

A public hearing was held at the Union of Jezzine Municipalities on Friday, 3 January 2020. The purpose of the hearing was to inform the stakeholders including the municipality representatives, local residents, NGOs and the public about the proposed project that will rehabilitate two roads in Jezzine Caza and their accompanying infrastructural works and to take into account their concerns and feedback. The hearing was organized in coordination with CDR and the concerned municipalities to ensure proper representation of various communities. Moreover, different NGOs were invited to the public hearing. Table 8-1 represents the name of the invited NGOs and their work.

During the hearing, the Consultant presented the Project design and activities, preliminary findings of the ESMP study and obtained feedback of the participants in order to include in the report.

A total of Twenty-seven people participated in the meeting in the Jezzine Caza including 4 women. Participants were informed that a GRM procedure will be developed for the project and were given contact information of the Project Consultant in order to inquire about it.

During the session, different concerns were raised by the attendees as follows:

- Participants asked how the local community will benefit from the proposed project during the rehabilitation phase, specifically if the CDR would assign contractors from the local community or not. CDR responded by noting that CDR has a list of certified contractors and for this project and the contractor must be within this list.
- Questions were raised regarding the origin of the raw material that will be used during the rehabilitation phase. Participants were requesting to purchase the raw material from the local community. CDR responded that if the required raw material is available with the required specifications, the contractor will definitely purchase it from the local, as he will save more.
- More than one participant were asking about the criteria that were taken into consideration when selecting the roads. The consultant and CDR responded to this comment by noting that a study was done for the selection of roads taking into account the current conditions of the roads and budget issue.
- The head of union of Jezzine municipalities noted that in the future other roads will be rehabilitated in the Caza from other sources of funds (EIB, JICA...). It was requested to coordinate with the municipalities before starting the road rehabilitation work not to double the excavation work if the municipality is planning to do any infrastructure project (sewerage networks, electricity cables, etc....). The head of the union responded to this by noting that a meeting will be held in order to identify all the planned infrastructure projects and determine whether these projects interfere with the rehabilitation of the proposed roads or not.
- One of the participants requested to plant some trees along the roads and construct retaining
  walls especially that at one of the proposed roads the retaining wall is in poor conditions. CDR
  and the consultant responded by ensuring that this will be covered under the proposed
  project. In general, the public supports this project and do not see any major environmental,
  health and safety concerns.
- Employment opportunities were discussed for both Lebanese and Syrian workers. The latter contributes significantly in the construction sector throughout Lebanon including Jezzine Caza. Besides private entities, the municipalities are resorting to Syrian labor in this sector in particular. There appears to be a clear split in job types between the two communities. The

delineation line is between skilled jobs (mainly taken by the Lebanese workforce) and unskilled labor (filled primarily by Syrian workers). This split has resulted in a control of potential tensions or conflict between the communities.

Moreover, the women that participated in the women's session stated the following:

- None of the women voiced out any concerns related to restriction of movement during the rehabilitation works due to the potential influx of workers to the area. However, the women felt that it is important to hire local workers in such projects. The consultant said that they will raise this issue to the contractor.
- All women agreed on the fact that the project will affect the cleanliness of their houses during the rehabilitation phase especially if the proposed road passes near residential areas. However, they said that they will be patient during this phase since the end result will be a safer road to pass on. In any case, the contractor should inform residents of the timing of construction works in order to minimize this impact. This measure has already been included in the ESMP.
- All women felt that it is important to install warning signs during the rehabilitation phase to inform the commuters about road closure or rerouting directions. They also ensured that flash lights must be installed at the project site at night. The consultant said this will be to taken into consideration and will ensure that the contractor will implement all safety measures that were proposed in the design
- They believe that during operation, the project will contribute positively to improving the economy in a direct and indirect way.

Moreover, GBV aspects and GRM are to be clearly communicated to women in these communities before project implementation and to be documented accordingly.

The list of attendees, in addition to the proceedings of the hearing, along with the presentation made to the public hearing participants can be found in Annex 3.

As for NGOs Consultation, this ESMP has targeted them according to their position in Lebanon. During the public consultation, Caritas-Jezzine NGO and Mar Maroun Association attended. They consist of two levels as follows:

Local NGOs: they are specific to each Caza. Their mission is to address different concerns and issues among the local society including social, economic, gender equality, environment, poverty, women empowerment, etc.

Local NGOs were invited to the public hearing that was held at the Union of Jezzine Municipalities on Friday, 3 January 2020. The local NGOs that were invited to the hearing are represented in Table 8-1 along with their names and their field of activity. However, two NGOs that were not listed in the table attended the session. These are Caritas-Jezzine and Mar Maroun Association. Those local NGOs may serve as advocates to reduce projects' social and environmental risks and promote good practice. They believe this project can have a positive impact if the associated risks, during both the rehabilitation and operation phases, are minimized and good practices are put in place.

Name of NGO	Activity
Environmental Protection Society in Jabal	Works to maintain a balance between human
Al-Rayhan	development and natural resources protection
Green Future Society	Promotes health education, healthy community, healthy environment, preventing pollution and improving agricultural production by educating farmers

### Table 8-1: Invited Local NGOs to the Public Hearing and their Activities

Name of NGO	Activity
Social Cultural Association	Works to develop cooperation and friendship
	among the members of the community of the
	town, to encourage and highlight cultural energies
	and to establish charitable, social, cultural activities
	in cooperation with the active bodies in the town
The Cultural Council of Jezzine District	Promotes the importance of culture and its
	preservation through several activities (literary,
	artistic and developmental)
Lebanese Association for Rural	Promotes environmental and human sustainable
Development	development through the mobilization of the local
	communities
SOS	Supports the right of the children who are deprived
	of parental care or at risk of losing it by providing
	them with family-based care and preventing child
	abandonment

International NGOs: they are covering the whole country and their consultation will be applied to all the ESMPs of the REP. They provide relief and developmental aid to many developing countries. They support the society in responding to crises and helps people whose lives and livelihoods are shattered by conflict and disaster to survive, recover and gain control of their future. When the crisis in Syria erupted in early 2011, numerous International NGOs responded to the humanitarian crisis and worked directly with the Syrian in Lebanon by providing aid and responding to their critical situation.

This ESMP consulted International NGOs (see Table 8-2) to inform them about the Project, disseminate it, ask them to circulate its impacts and activities among Syrian and tell them that they can inquire about additional information and/or submit a complaint (if any) by contacting the Grievance Redress Mechanism (GRM) Unit on 01980096 ext:317 or send an Email to rstephan@cdr.gov.lb or register by hand an official letter at the CDR.

Registered Syrian refugees in Jezzine Caza were also contacted through the International NGOs to seek their feedback about the Project. Accordingly, this ESMP did not receive any concern about the Project.

NGO Name	Contacts	Intervention Sector(s)	Comments
ANERA Lebanon	Mrs. Dima Zayat Deputy Country Director T: 01382590 (ext: 105) M: 70051813 E: dzayat@aneralebanon.org	<ul> <li>Children &amp; Youth</li> <li>Development</li> <li>Education</li> <li>Relief Services</li> <li>Water sanitation and hygiene</li> </ul>	Mrs. Zayat received the Project information sheet and explained that recently ANERA operations in Lebanon have grown substantially to cope with the Syrian crisis. they have six offices throughout Lebanon. She

### Table 8-2: Consulted International NGOs and their Activities

NGO Name	Contacts	Intervention Sector(s)	Comments
ACTED	Mr. Jack French	Development	welcomed the idea of the Project and will disseminate it across her organization. Mr. French received
	Deputy Country Director T: 01324331 M: 79160375 E: jack.french@acted.org	<ul> <li>Development</li> <li>Infrastructure &amp; Services Rehabilitation</li> <li>Labor &amp; Livelihoods</li> <li>Shelter</li> <li>Water sanitation and hygiene</li> </ul>	the Project information sheet and explained that ACTED is working with Syrian in Beirut and northern districts of Mount Lebanon (Baabda, Metn, Keserwane and Jbeil), as well as in Akkar District. He welcomed the idea of the Project and will disseminate it across his organization.

## 8.2 Grievance Redress Mechanism (GRM)

The purpose of a grievance mechanism is to ensure that all feedback and complaints received from stakeholders, customers, employees, contractor staff and the public in general are documented, considered and addressed in an acceptable and timely manner. It is important to note that this mechanism was shared with the participants and that there are two mechanisms for filing a grievance, one for the surrounding communities and one for the workers. Moreover, GRM will be disseminated to the affected municipalities prior to rehabilitation works. Anonymous grievances will be addressed in both levels and the maximum anticipated time needed to close a GRM case is 45 days.

## 8.2.1 **GRM for Communities**

The GRM will be accessible to all relevant stakeholders who can use this mechanism to send their suggestions, concerns and complaints related to the project. The complaints, suggestions and concerns can be sent by email, mail, phone (through a hotline), in person and other means such as a grievance complaint logging sheet where grievances are registered in writing and maintained as a database. The phone number, e-mail address, and address for receiving complaints will be disclosed among the population and will be posted at the rehabilitation sites in Jezzine Caza, before commencement of project implementation. Moreover, the information on how to access the GRM should be available through billboards, CDR website (http://www.cdr.gov.lb/study/RoadsEmp/RoadsEmp.htm), etc.

The GRM levels of the project are the following (see Figure 8-1: Grievance Mechanism Process):

• Level 1: If any person has any complaint, concern or suggestion regarding the project implementation, he or she can lodge an oral or written grievance through e-mail

(GRM.REP@cdr.gov.lb), phone call or text message (01980096 ext:317), or website link (http://www.cdr.gov.lb/study/RoadsEmp/RoadsEmp.htm) to the site engineer or manager of the roads to be rehabilitated in Jezzine Caza. In case an oral complaint is made, it should be written on paper by the receiving unit. The above issue will be resolved within a maximum duration of one week.

- Level 2: If the person is not satisfied with the action of the site manager's Office, he or she can bring the complaint to the attention of the Environmental and Social Specialist of the PIU for the project through e-mail (rstephan@cdr.gov.lb), phone call or text message (01980096 ext:317), or website link (http://www.cdr.gov.lb/study/RoadsEmp/RoadsEmp.htm). The issue shall be resolved within a maximum of two weeks.
- Level 3: If the person is not satisfied with the decision of the Environmental and Social Specialist of PIU, he or she can bring the complaint to the attention of the PIU Director's Office through e-mail (elieh@cdr.gov.lb), phone call or text message (01980096 ext:159), or website link (http://www.cdr.gov.lb/study/RoadsEmp/RoadsEmp.htm). Once the PIU Director receives the complaint, it needs to be resolved within a maximum of two weeks.

Meanwhile, it is recommended that a feedback mechanism should be in effect as part of the GRM process so that the aggrieved party is consulted and be informed of the course of action being taken, and when a result may be expected.

Moreover, reporting of the complaints to the PIU should be done on a monthly basis except for urgent cases. The designated person at each level should report to the PIU on the number and subject of new complaints received, and the status of the already existing complaints, if any. The report should also inform the PIU of complaints that could not be resolved at the lower levels and are being elevated to the PIU Director's attention. The PIU aggregates information received into a status report each quarter, indicating the number and subject of complaints. The quarterly status report also provides up-to-date information on the number and subject of complaints that have been resolved, and the manner in which they have been resolved. This information will be shared with the Bank.

The Complaints Register form (refer to Annex 4) includes the following:

- i) Details and nature of the complaint;
- ii) The complainant name and their contact details as an optional field in case the complainant wishes to remain anonymous;
- iii) Date;
- iv) Length of time needed to close the complaint case;
- v) Corrective actions taken in response to the complaint.

The GRM does not exclude the formal legal process of the national law. If a grievance remains unresolved following application of the project GRM process, the affected person can initiate legal proceedings in accordance with national law and may have recourse to the Appeals Court as warranted.

Figure 8-1 (overleaf) presents a detailed flowchart describing the process of grievance starting form reception of grievance to implementation of corrective measures.

## 8.2.2 GRM for Workers

A GRM for internal employees, namely the laborers onsite are also necessary. It aims to allow labors to report any wrongdoings in their favor or important concerns they might have. This internal GRM is similar in nature to the one previously discussed (in terms of accessibility, reporting means, etc...). The only main difference is the contact people for each level. In this context, the first level involves reporting to the health and safety officer of the contractor and has a duration of one week. The second level involves reporting to the PIU Director and should be resolved within two weeks. It also follows the Complaints Register form (refer to Annex 4).

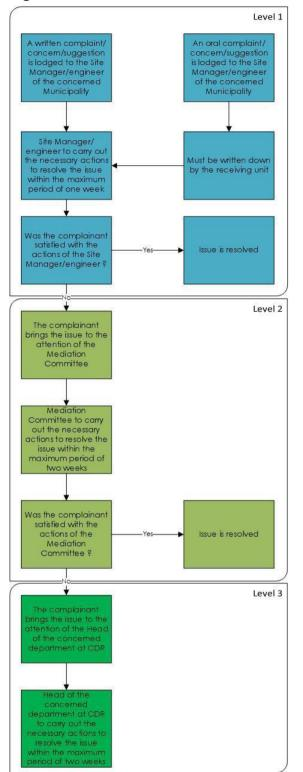


Figure 8-1: Grievance Mechanism Process

Source: CDR, 2018

# 9. CONCLUSION

After evaluating the potential negative and positive impacts that might arise from the proposed project during both phases (rehabilitation and operation), it was concluded that most of the negative impacts will occur during the rehabilitation phase. These impacts are mainly related to the disruption of nearby residents from the rehabilitation activities along with some impacts on the surrounding environment such as deterioration of soil and water quality if the generated liquid waste and solid waste were not managed properly. In addition to the negative impact on the air quality that might arise as a result of rehabilitation activities especially where new pavement is proposed for the roads.

On the other hand, job opportunities will be created to the local community during the rehabilitation phase. It is worth to mention that these impacts are short in term and will diminish as soon as the project is completed. As for the operational phase, the assessed socioeconomic impacts were mostly positive in nature in terms of traffic and road safety and livelihood improvement within the project area. However, on the long term the proposed project will contribute to increasing vehicular pollutant levels (CO, NO<sub>x</sub>, SO<sub>x</sub>, PM<sub>10</sub>) in the area as well as traffic related noise causing public health problems and other impacts on the environment.

However, the negative environmental impacts that might arise from the rehabilitation of the proposed roads in Jezzine Caza can be minimized and even eliminated through proper management and mitigation practices. The proponents of the proposed project are committed to putting in place several measures to mitigate the negative environmental and social impacts associated with the rehabilitation and operation of the proposed project. It is recommended that in addition to this commitment, the proponents shall focus on implementing the measures stated in the ESMP as well as abiding with all relevant national and international policies, standards and regulations.

# **10. BIBLIOGRAPHY**

BirdLife International (2020) Important Bird Areas factsheet: Hima Ebel es-Saqi. Available at http://datazone.birdlife.org/site/factsheet/hima-ebel-es-saqi-iba-lebanon. Accessed on 12/03/2020

CAS. (2019). Labour Force and Household Living Conditions Survey (LFHLCS), 2018-2020, Lebanon. Central Administration of Statistics. Lebanon.

Climate Data Website, 2020. Jezzine Climate. Available at: <u>https://en.climate-data.org/asia/lebanon/qada-sour/jezzine-47444/#climate-graph</u>. Accessed on 12/3/2020.

Council of Development and Reconstruction (CDR). (2018). Roads and Employment Project (REP). ENVIRONMENTAL AND SOCIAL MANAGEMENT FRAMEWORK (ESMF).

Council of Development and Reconstruction (CDR). (2017). Progress Report.

Council of Development and Reconstruction (CDR). (2018). Progress Report.

El Laithy, H., Abu-Ismail, K., & Hamdan, K. (2008). Poverty, growth and income distribution in Lebanon (No. 13). International Policy Centre for Inclusive Growth.

FAO. (2016). Non Wood Forest Product Value Chain in Lebanon. Available at: <u>http://www.fao.org/3/a-i6506e.pdf</u>. Accessed on 15/3/2020

Government of Ghana (GoG) - Ministry of Roads and Highways (MRH). (2017). ENVIRONMENTAL AND SOCIAL ASSESSMENT FOR TRANSPORT SECTOR IMPROVEMENT PROJECT (P151026).

IDAL. (2020). South Lebanon Governorate. Available at <u>https://investinlebanon.gov.lb/en/lebanon\_at\_a\_glance/invest\_in\_regions/south\_lebanon\_governo</u> rate. Accessed on 14/3/2020.

IDAL. (2017). Investment opportunities in Jezzine 2017. Available at <u>https://investinlebanon.gov.lb/Content/uploads/SideBlock/170630010659765~INVESTMENT%20OP</u> <u>PORTUNITIES%20IN%20JEZZINE%202017.pdf</u>. Accessed on 14/3/2020.

IGSPS. (2012). National Health Statistics Report in Lebanon. Institute of Health Management and Social Protection (IGSPS) at Saint-Joseph University.

Knauer, H. S., Pedersen, S., Reherman, C. N., Rochat, J. L., Thalheimer, E. S., Lau, M. C., ... & Corbisier, C. (2006). FHWA highway construction noise handbook (No. DOT-VNTSC-FHWA-06-02). United States. Federal Highway Administration.

OCHA. (2016). South and El Nabatieh Governorates Profile. The United Nations Office for the Coordination of Humanitarian Affairs. Available at <a href="https://reliefweb.int/sites/reliefweb.int/files/resources/30052016">https://reliefweb.int/sites/reliefweb.int/sites/reliefweb.int/sites/reliefweb.int/files/resources/30052016</a> South%20and%20El%20Nabatieh %20profile.pdf. Accessed on 15/3/2020.

OSHA. (2011). Occupational Safety and Health Administration. Workers Safety Series. Protecting Yourself from Noise in Construction.

PromenadeSouthLebanon.Availableat:http://www.destinationlebanon.gov.lb/content/uploads/DiscoverLebanonDetail/140429124235024~~BOOKSOUTH.pdf. Accessed on 15/3/2020

SOER. (2010). State & Trends of the Lebanese Environment. Available at: <u>http://www.undp.org.lb/communication/publications/downloads/SOER\_en.pdf</u>. Accessed on 15/3/2020

SPNL Website. (2020). Hima. Society for the Protection of Nature in Lebanon. Available at https://www.spnl.org/hima/ Accessed on 4/2/2020

Taylor, K. C. (1984). Automobile catalytic converters. In Catalysis (pp. 119-170). Springer, Berlin, Heidelberg

Transport Global Practice (GGITR) and the Gender Group (GTGDR). (2018). Good Practice Note: Addressing Gender Based Violence in Investment Project Financing involving Major Civil Works. Retrieved from: http://documents.worldbank.org/curated/en/399881538336159607/Environmentand-Social-Framework-ESF-Good-Practice-Note-on-Gender-based-Violence-English.pdf

UNDP. (2018). Saida and Jezzine: South 1 Electoral District Pre-elections Dynamics and Atmospherics,ConflictAnalysisReport–April2018.Availaleat:https://www.undp.org/content/dam/lebanon/docs/CrisisPreventionRecovery/PeaceBuilding/UNDP%20Saida%20and%20Jezzine%20booklet%20English-Final%20Approved.pdf.Accessed on 15/3/2020

UNDP/CEDRO. (2012). The National Bioenergy Strategy for Lebanon. United Nations Development Programme. Available at <u>https://www.undp.org/content/dam/lebanon/docs/Energy%20and%20Environment/Publications/T</u> <u>he-National-Bioenergy-Strategy-report.pdf</u>. Accessed on 11/2/2020.

UNHCR. (2019). Syria Refugee Response. South and Nabatiyeh Governorates. Lebanon. Distribution of the Registered Syrian Refugees at Cadastral Level. United Nations High Commissioner for Refugees. Available at <u>https://reliefweb.int/sites/reliefweb.int/files/resources/71731.pdf. Accessed on 16/3/2020</u>.

World Bank (WB), Government of KP (GoKP), and International Development Association (IDA) (2019). KHYBER PAKHTUNKHWA INTEGRATED TOURISM DEVELOPMENT PROJECT. ENVIRONMENTAL & SOCIAL IMPACT ASSESSMENT (ESIA) AND ENVIRONMENTAL & SOCIAL MANAGEMENT PLAN (ESMP).

World Bank Group-International Finance Corporation. (2007). Environmental, Health, and Safety (EHS) Guidelines. GENERAL EHS GUIDELINES: ENVIRONMENTAL WASTEWATER AND AMBIENT WATER QUALITY.

WHO. (2005). Air Quality Guidelines Global Update. PM 24-hour value is the 99th percentile. World Health Organization.

World Food Programme (WFP). (2016). Lebanon Road Network.

# ANNEX 1: ENVIRONMNETAL AND SOCIAL COMPONENTS ALONG THE ROAD

S120: pine and oak treesleftresidentialS300: pine, oaks and shrubsS120: Rocky wall fence, water channelS300: SomS500: oak and pine trees(right), waste binsS2500: resS750: Green areas of pine, oaks and shrubs (denseS300: rocky wallS2680: Chon the right)S500: waste bins, lightening, no traffic signs,S2700: fewS1000: Dense green areas on the rightroad (4 to 5 m)S4000: Ch	conomic (Shops, Residential areas, traffic,)
Road 1aJezzineLagur - Tiid - Harf - Btedine el Lagch - (to Saida - Jezzinecypress and oak) 	v residential buildings Harf Ila on the right

Road Code	CAZA	Name	Natural Environment (Trees, land use, surface water)	Infrastructure (Lighting, Phone/Electricity lines, culverts, water canals,)	Socio-Economic (Shops, Residential areas, traffic,)
			S5600: Olive orchards on either road sides, dense	S5350: Infrastructure on right	S1900: Church
			pine forest	S5600: cracks	S2100: Residential area
			S6200: Olive orchards on either road sides, grass	S6200: Sher Bisri, cracks	S2400-S2500: Few residential buildings
			area on left	S6400: cracks, culvert, Bisri road	S2650: Villa on left
					S5650: Church on the left
			Towards Tiid	Towards Tiid	
			S0: Fruit orchards	S0: Road in bad condition, excavations for	Towards Sabbah
			S315: oak and pine, rocky cliffs	infrastructure on right	SO: Barber shop (right)
			S720: olive, pine and other trees	S315: box culvert, excavations for	S370: Car maintenance shop, residential
				infrastructure on right and left	buildings
				S720: waste bins, electric poles	S575: villa on left
					S900: restaurant on left
			Towards Harf		
			S1000-S2700: Pine trees		Roum Public school and Jezzine Public Primary
				Towards Harf	School which are located at 1km and 1.8 km
				S1000: No lightening	from this road
				S1320: Box culvert, road ratting and bumps	
			Btedine El Laqch	S1400: Settlement, cracks and manholes	
			S3750: Cypress trees	S1750: Deterioration of road sides (no storm	
			S4700: pine trees	water channels)	
				S1800: deterioration of road, retaining wall	
				(10 m; 3m)	
				S2700: Road in bad condition, water channel	
			Mafraq Btedine El Laqch - Tiid	on left	
			S0: Pine trees	S2900: Road in bad condition, excavation	
			S100: Pine trees on either road sides	works for water supply on the right	
			S325: Pine and Cypress trees	S3000: Retaining wall (1.5 m high)	
			S500: Cypress and pine	S3450: Btedine El Laqch, road in bad	
			S650: Pine trees	condition, rehabilitation works, storm water	
			S770: Pinus pinea	channel (left), power generator on the road	
			S900: Pinus brutia and pinea	side (right)	
			S1000: Olive orchard	S3750: Asphalt in good condition, few	
			S1300: Cypress, pine, oak and other trees	manholes	
			S1500: Rocky cliffs on right, cypress and pine	S4500: Infrastructure works (Telephone)	

Road Code	CAZA	Name	Natural Environment (Trees, land use, surface water)	Infrastructure (Lighting, Phone/Electricity lines, culverts, water canals,)	Socio-Economic (Shops, Residential areas, traffic,)
			S1700: Cypress trees on left	S4600: Retaining wall on the right (30 m)	
			S2000: Olive orchard	S4700: 3 Retaining walls, telephone	
			S2100: Palm trees	infrastructure	
			S2250: Pine trees	S5100: retaining wall	
			S2400: oaks		
			S2500: Olive orchard on left		
			S2600: pine and shrubs		
			S2650: pine trees	Mafraq Btedine El LaqCh – Tiid	
			S3000-S3500: pine trees with some oaks	S0: sidewalks with metal fences on the left,	
			S3650: Rocky cliffs on left	water channel on the right	
			S3800: pine forest trees	S225: Retaining wall (1m high), water	
			S4050: Olive orchard and rocky cliffs at right	channel	
			S4200-S4500: Pine forest	S325: retaining wall on the left, small rocky	
			S4700: Olive orchards on either road sides, pine	wall on the right	
			trees	S500: retaining walls, waste bins	
			S5000: olive orchards	S770: waste bins and water channel on right	
			S5350: Olive orchards	S900: cracks, water channel	
				S975: Retaining wall (left), cracks	
				S1000: water channel (right)	
			Tauranda Calibala	S1500: water channel (right)	
			Towards Sabbah	S1700: sidewalks (right), water channel on	
			S0: fenced pine trees	right	
			S370: Pinus pinea	S1900: Works along the road	
				S2000: waste bins S2200: Base coarse	
				S2250: Base coarse, wastewater supply on left	
				S2400: Base coarse	
				S2500: Base coarse	
				S2650: Water channel on right	
				S2800: Valley on left, road needs storm	
				water channels to decrease deterioration of	
				road sides	
				S3000: road (4 to 5 m width)	
				S3450: Deteriorated road	
				S3650: Retaining wall right (30 m), channels	

Road Code	CAZA	Name	Natural Environment (Trees, land use, surface water)	Infrastructure (Lighting, Phone/Electricity lines, culverts, water canals,)	Socio-Economic (Shops, Residential areas, traffic,)
				on road sides naturally sculpt by storm	
				water flow	
				S3950: deteriorated road	
				S4500: Road 4 m	
				S4700: Waste bins	
				S5000: water supply infrastructure	
				S5350: Box Culvert	
				Towards Sabbah	
				S0: Sidewalks (left)	
				S575: Sidewalks on right (10.5 m to 2 m),	
				infrastructure wastewater on right	
				S750: Water Infrastructure on left	
				S900: Tallit Sabbah	

Road Code	CAZA	Name	Natural Environment (Trees, land use, surface water)	Infrastructure (Lighting, Phone/Electricity lines, culverts, water canals,)	Socio-Economic (Shops, Residential areas, traffic,)
Road 1c	Jezzine	Jezzine Kfarhouna Road/Ain Majdlein Road intersection towards Ain Majdlein	S0: Green areas from either road sides (shrubs and pine trees), areas rich in gravels, pine trees S300: different trees and shrubs on the left, valley on the right S650: Pine trees and Cypress S900: Oak on either road sides, some shrubs and a valley to the right S1300: Fruit orchards on either road sides S1600: Rocky areas on the right side of the road, Brutia pine S1800: Pine trees and green areas S1900: Green areas, shrubs and Callicotome S2000: Brutia Pine S2400: fruit orchards on the left S2525: Different shrubs and oak trees S2900: Fruit orchard	S0: Water channel on the left, insufficient lightening, few cracks above infrastructure S300: New asphalt, water channel continues on the left, waste bins S650: Infrastructure on the left S1300: Rocky walls and metal fences S1400: Road depressions and cracks S1800: Waste bins S2150: wastewater infrastructure, waste bins, handmade rocky fences S2200: handmade rocky fences on either road sides S2775-S2825: High retaining wall of 4 m S2900: rocky and metal fences around the orchards S3000: Concrete wall fence and a retaining wall on the left (200m; 4m) S3100: retaining wall without any protection on the right (5 to 6 m high) S3250: retaining wall + guard rail	S300: excavation activities and machinery on right S650: Residential villa S1800: Few residential buildings S2000: Few residential buildings S200: Residential buildings S2400: Residential buildings, waste bins S2725: cemetery S3100: residential area S3200: Church on right Farid Serhal Museum at 200 m away from this road Ain Majdlein Public School located at around 80 m from this road and 200 m south the church located at Station 3200

# ANNEX 2: CODE OF CONDUCT

### 1. Background

The purpose of these *CoCs and Action Plan to Prevent Gender-based Violence (GBV)* and *Child Abuse/Exploitation (CAE)* is to introduce a set of key definitions, core Codes of Conduct and guidelines that establish mechanisms for reporting, addressing, monitoring and sanctioning GBV and CAE within the work site and in its immediate surrounding communities.

The CoCs aim to prevent and/or mitigate the risks of GBV and CAE within the context of Roads and Employment Project for the Government of Lebanon to be funded under the World Bank financed Roads and Employment Project (REP). These CoCs are to be adopted by the civil works contractors, as well as supervision consultants.

Mutual respect and fair treatment by all parties, that include an understanding on the impact their presence has on the communities living in the areas targeted by the project, are deemed of utmost importance to create a respectful, pleasant and productive work environment. This will help prevent issues with GBV and CAE, thereby guaranteeing a safe environment to work in and around. The Codes also present clear guidelines for sanctions of staff should they be warranted. By ensuring that the project's staff respects the project environment and its communities, a successful attainment of the project objectives will be achieved.

2. Definitions

The following definitions apply:

- Gender-Based Violence (GBV) is defined as any conduct, comment, gesture, or contact perpetrated by an individual (the perpetrator) on the work site or in its surroundings, or in any place that results in, or is likely to result in, physical, sexual or psychological harm or suffering to another individual (the survivor) without his/her consent, including threats of such acts, coercion, or arbitrary deprivations of liberty.
- Child Abuse and Exploitation (CAE)- is defined as physical, sexual or psychological harm of minor children (i.e. under the age of 18) including using for profit, labor, sexual gratification, or some other personal or financial advantage. This also includes other activities such as using computers, mobile phones, or video and digital cameras appropriately, and never to exploit or harass children or to access child pornography through any mediums
- **Child Protection (CP)** An activity or initiative designed to protect children from any form of harm, particularly arising from CAE.

- **Child** is used interchangeably with the term 'minor' and, in accordance with the United Nations United Nations Glossary on Sexual Exploitation and Abuse, refers to a person under the age of 18
- Grooming is defined as behaviors that make it easier for a perpetrator to procure a child for sexual activity. For example, an offender might build a relationship of trust with the child, and then seek to sexualize that relationship (for example by encouraging romantic feelings or exposing the child to sexual concepts through pornography).
- **Online Grooming-** is the act of sending an electronic message with indecent content to a recipient who the sender believes to be a minor, with the intention of procuring the recipient to engage in or submit to sexual activity with another person, including but not necessarily the sender. For further details, refer to the *Criminal Code Act 1995*, Division 474 (telecommunications offences, subdivision C).
- **Survivor/Survivors-** is defined as the person(s) adversely affected by GBV or CAE. Women, men and children can be survivors of GBV; children of CAE.
- **Perpetrator** is defined as the person(s) who commit(s) or threaten(s) to commit an act or acts of GBVorCAE.
- Work site- is defined its the area in which Roads Rehabilitation works are being conducted, as · part of interventions planned under the World-Bank-funded Roads and Employment Project (REP).
- Work site surroundings-are defined as the' Project Area of Influence' which are any area, urban or rural, directly affected by the project, or located within the distance of three kilometers radius from the work site and/or worker's camps, including all human settlements found on it.
- Consent is defined as the informed choice underlying an individual's free and voluntary intention, acceptance or agreement to do something. No consent can be found when such acceptance or agreement is obtained through the use of threats, force or other forms of coercion, abduction, fraud, deception, or misrepresentation. Any use of a threat to withhold a benefit, or of a promise to provide a benefit, or actual provision of that benefit (monetary and nonmonetary), aimed at obtaining an individual's agreement to do something, constitutes an abuse of power; any agreement obtained in presence of an abuse of power shall be considered non-consensual. In accordance with the United Nations, the World Bank considers that consent cannot be given by children under the age of 18, even in the event that national legislation of the country into which the code of conduct is introduced has a lower age Mistaken belief regarding the age of the child and consent from the child is not a defense.

- Contractor is defined as any fim1, company, organization or other institution that has been awarded a contract to conduct Roads Rehabilitation works in the context of the Roads and Employment Project (REP) and has hired managers and/or employees to conduct this work.
- **Consultant** is defined as .any firm, company, organization or other institution that has been awarded a contract to provide consulting services in the context of the REP, and has hired managers and/or employees to conduct this work.
- Manager- is defined as any individual offering labor to the contractor or consultant, on or off the work site, under a formal employment contract and in exchange for a salary, with responsibility to control or direct the activities of a contractor's team, unit, division or similar, and to supervise and manage a predefined number of employees.
- **Employee** is defined as any individual offering labor to the contractor or consultant on or off the work site, under a formal or informal employment contract or arrangement, typically but not necessarily in exchange for a salary (e.g. including unpaid interns and volunteers), with no responsibility to manage or supervise other employees.
- **Grievance Response Mechanism (GRM)** the process established by the REP project to receive and address complaints.
- **Standard Reporting Procedure** is defined as the prescribed procedure to be followed when reporting cases of GBV or CAE.
- Accountability Measures- is defined as the measures put in place to ensure the confidentiality of survivors and to hold contractors, consultants and the client responsible for instituting a fair system of addressing cases of GBV and CAE.
- **Response Protocol** is defined as the mechanisms set in place to respond to cases of GBV and CAE.
- **GBV and CAE Compliance Team:** A team established by the Contractor and/or Consultant to address GBV and CAE issues with the work force.
- 3. Codes of Conduct

This chapter presents three Codes of Conduct for use:

Company Code of Conduct: Commits the company to addressing GBV and CAE issues;

- **Manager's Code of Conduct:** Commits managers to implementing the Company Code of Conduct, as well as those signed by individuals; and,
- Individual Code of Conduct: Code of Conduct for each individual working on REP.

### Company Gender Based Violence and Child Abuse/Exploitation Code of Conduct

Contractors and consultants are obliged to create and maintain an environment which prevents gender based violence (GBV) and child abuse/exploitation (CAE) issues, and where the unacceptability of GBV and actions against children are clearly communicated to all those engaged on the project. In order to prevent GBV and CAE, the following core principles and minimum standards of behavior will apply to all employees without exception:

1. GBV or CAE constitutes acts of gross misconduct and are therefore grounds for sanctions, penalties and/or termination of employment. All fonns of GBV and CAE including grooming are unacceptable be it on the work site, the work site surroundings, or at worker's camps. Prosecution of those who c01mnit GBV or CAE will be pursued.

2. Treat women and children (persons under the age of 1.8) with respect regardless of race, color, language, religion, political or other opinion, national, etlmic or social origin, property, disability, birth or other status.

3. Do not use language or behavior towards women or children that is inappropriate, harassing, abusive, sexually provocative, demeaning or culturally inappropriate.

4. Sexual activity with children under 18-including through digital media-is prohibited. Mistaken belief regarding the age of a child and consent from the child is not a defense.

5. Exchange of money, employment, goods, or services for sex, including sexual favors or other forms of humiliating, degrading or exploitative behavior is prohibited.

6. Sexual interactions between contractor's and consultant's employees at any level and member of the communities surrounding the work place that are not agreed to with full consent by all parties involved in the sexual act are prohibited (see definition of consent above). This includes relationships involving the withholding, promise of actual provision of benefit (monetary or nonmonetary) to community members in exchange for sex- such sexual activity is considered "nonconsensual" within the scope of this Code.

7. Where an employee develops concems or suspicions regarding acts of GBV or CAE by a fellow worker, whether in the same contracting finn or not, he or she must report such concerns in accordance with Standard Reporting Procedures.

8. All employees are required to attend an induction training course prior to commencing work on site to ensure they are familiar with the GBV and CAE Code of Conduct.

9. All employees must attend a mandatory training course once a month for the duration of the contract starting from the first induction training prior to commencement of work to reinforce the understanding of the institutional GBV and CAE Code of Conduct.

I O. All employees will be required to sign an individual Code of Conduct confirming their agreement to support GBV and CAE activities.

#### Company Gender Based Violence and Child Abuse/Exploitation Code of Conduct

Contractors and consultants are obliged to create and maintain an environment which prevents gender based violence (GBV) and child abuse/exploitation (CAE) issues, and where the unacceptability of GBV and actions against children are clearly communicated to all those engaged on the project. In order to prevent GBV and CAE, the following core principles and minimum standards of behavior will apply to all employees without exception:

- GBV or CAE constitutes acts of gross misconduct and are therefore grounds for sanctions, penalties
  and/or termination of employment. All forms of GBV and CAE including grooming are
  unacceptable be it on the work site, the work site surroundings, or at worker's camps. Prosecution
  of those who commit GBV or CAE will be pursued.
- Treat women and children (persons under the age of 18) with respect regardless of race, color, language, religion, political or other opinion, national, ethnic or social origin, property, disability, birth or other status.
- Do not use language or behavior towards women or children that is inappropriate, harassing, abusive, sexually provocative, demeaning or culturally inappropriate.
- Sexual activity with children under 18—including through digital media—is prohibited. Mistaken belief regarding the age of a child and consent from the child is not a defense.
- Exchange of money, employment, goods, or services for sex, including sexual favors or other forms
  of humiliating, degrading or exploitative behavior is prohibited.
- 6. Sexual interactions between contractor's and consultant's employees at any level and member of the communities surrounding the work place that are not agreed to with full consent by all parties involved in the sexual act are prohibited (see definition of consent above). This includes relationships involving the withholding, promise of actual provision of benefit (monetary or nonmonetary) to community members in exchange for sex – such sexual activity is considered "nonconsensual" within the scope of this Code.
- Where an employee develops concerns or suspicions regarding acts of GBV or CAE by a fellow worker, whether in the same contracting firm or not, he or she must report such concerns in accordance with Standard Reporting Procedures.
- All employees are required to attend an induction training course prior to commencing work on site to ensure they are familiar with the GBV and CAE Code of Conduct.
- All employees must attend a mandatory training course once a month for the duration of the contract starting from the first induction training prior to commencement of work to reinforce the understanding of the institutional GBV and CAE Code of Conduct.
- All employees will be required to sign an individual Code of Conduct confirming their agreement to support GBV and CAE activities.

I do hereby acknowledge that I have read the foregoing Code of Conduct, do agree to comply with the standards contained therein and understand my roles and responsibilities to prevent and respond to GBV and CAE. I understand that any action inconsistent with this Code of Conduct or failure to take action mandated by this Code of Conduct may result in disciplinary action.

FOR THE COMPANY	
Signed by	
Title:	
Date:	

### Manager's Gender Based Violence and Child Protection Code of Conduct

Managers at all levels play an important role in creating and maintaining an environment which prevents GBV and prevents CAE. They need to support and promote the implementation of the Company and Individual Codes of Conduct. To that end, they must adhere to the Manager's Codes of Conduct. This commits them to support and developing systems which maintain a GBV-free and child safe work environment. These responsibilities include but are not limited to:

#### 1. Mobilization

- Establish a GBV and CAE Compliance Team (GCCT) from the contractor's and consultant's staff to write an Action Plan that will implement the GBV and CAE Codes of Conduct.
- 2. The Action Plan shall, as a minimum, include the
  - Standard Reporting Procedure to report GBV and CAE issues through the project Grievance Response Mechanism (GRM);
  - b. Accountability Measures which will be taken against perpetrators; and,
  - c. Response Protocol applicable to GBV survivors/survivors and perpetrators.
- Coordinate and monitor the development of the Action Plan and submit for review to the CDR and the PIU safeguards specialist, as well as the World Bank prior to mobilization.
- 4. Update the Action Plan to reflect feedback and ensure the Action Plan is carried out in its entirety.
- Provide appropriate resources and training opportunities for capacity building so members of the GCCT feel confident in performing their duties. Participation in the GCCT will be recognized in employee's scope of work and performance evaluations.
- Ensure that contractor, consultant and client staff are familiar with the REP GRM and that they can use it to anonymously report concerns over GPV and CAE (See Section 4.2 in the Action Plan).
- Hold quarterly update meetings with the GCCT to discuss ways to strengthen resources and GBV and CAE support for employees and community members.

#### 2. Training

- All managers are required to attend an induction manager training course prior to commencing work on site to ensure that they are familiar with their roles and responsibilities in upholding the GBV and CAE Codes of Conduct. This training will be separate from the induction training course required of all employees and will provide managers with the necessary understanding and technical support needed to begin to develop the Action Plan for addressing GBV and CAE issues.
- Provide time during work hours to ensure that direct reports attend the mandatory REP facilitated induction GBV and CAE training required of all employees prior to commencing work on site.
- Ensure that direct reports attend the monthly mandatory training course required of all employees to combat increased risk of GBV and CAE during civil works.
- Managers are required to attend and assist with the REP facilitated monthly training courses for all
  employees. Managers will be required to introduce the trainings and announce the self- evaluations.
- Collect satisfaction surveys to evaluate training experiences and provide advice on improving the effectiveness of training.

#### 3. Prevention

 All managers and employees shall receive a clear written statement of the company's requirements with regards to preventing GBV and CAE in addition to the training.

- Managers must verbally and in writing explain the company and individual codes of conduct to all direct reports.
- All managers and employees are to sign the individual 'Code of Conduct for GBV and CAE', including acknowledgment that they have read and agree with the code of conduct.
- 4. To ensure maximum effectiveness of the Codes of Conduct, managers are required to prominently display the Company and Individual Codes of Conduct in clear view in public areas of the work space. Examples of areas include waiting, rest and lobby areas of sites, canteen areas, health clinics.
- All posted and distributed copies of the Company and Individual Codes of Conduct should be translated into the appropriate language of use in the work site areas (ex. Arabic, French, English).
- Managers will encourage employees to notify the GRM of any acts of threats or violence to women
  or children they have witnessed or received, or have been told that another person has witnessed or
  received, or any breaches of this code of conduct.
- Mangers should also promote internal sensitization initiatives (e.g. workshops, campaigns, on-site demonstrations etc.) throughout the entire duration of their appointment in collaboration with the GCCT and in accordance to the Action Plan.
- Managers must provide support and resources to the GCCT to create and disseminate the internal sensitization initiatives through the Awareness-raising strategy under the Action Plan.

#### 4. Response

- 1. Managers will be required to provide input, final decisions and sign off on the **Standard Reporting Procedures** and **Response Protocol** developed by the GCCT as part of the Action Plan.
- Once signed off, managers will uphold the Accountability Measures set forth in the Action Plan to maintain the confidentiality of all employees who report or (allegedly) perpetrate incidences of GBV and CAE (unless a breach of confidentiality is required to protect persons or property from serious harm or where required by law).
- 3. If a manager develops concerns or suspicions regarding any form of GBV or CAE by one of his/her direct reports, or by an employee working for another contractor on the same work site, s/he shall immediately refer the case to the competent authorities (Police) and, at the same time, report the case to the GRM and the GCCT for internal processing according to the established reporting and accountability measures. Always respecting the survivor's choices if a survivor has been identified.
- 4. Once a sanction has been determined, the relevant manager(s) is/are expected to be personally responsible for ensuring that the measure is effectively enforced, within a maximum timeframe of <u>14 days</u> from the date on which the decision was made.
- Managers failing to comply with such provision can be in turn subject to disciplinary measures, to be determined and enacted by the company's CEO, Managing Director or equivalent highestranking manager. Those measures may include:
  - Informal warning
  - b. Formal warning
  - c. Additional Training
  - d. Loss of up to one week's salary.
  - e. Suspension of employment (without payment of salary), for a minimum period of 1 month up to a maximum of 6 months.
  - f. Termination of employment.
- Ultimately, failure to effectively respond to GBV and CAE cases on the work site by the contractor's managers or CEO may provide grounds for legal actions by authorities.

I do hereby acknowledge that I have read the foregoing Code of Conduct, do agree to comply with the standards contained therein and understand my roles and responsibilities to prevent and respond to GBV and CAE. I understand that any action inconsistent with this Code of Conduct or failure to take action mandated by this Code of Conduct may result in disciplinary action.

FOR THE EMPLOYER
Signed by
Title:
Date:

# ANNEX 3: PUBLIC DISCLOSURE HEARING

## Roads and Employment Project Public Hearing Session ESMP for the rehabilitation of Selected Roads in Jezzine Caza

Location: Union of Jezzine Municipalities Date & Time: 03/01/2020 from 10:00 am to 12:00 am Attendees: 27 attendees (List below)

#### **Proceedings:**

#### 1. Welcome Remarks

The public hearing opened with a word from ACE representative who introduced the overall project and its objectives and relevant organizations including CDR and the World Bank.

#### 2. Presentation

The Environmental Expert from ACE provided a detailed description of the roads and proposed rehabilitation works, purpose of the hearing, EIA process, World Bank requirements, and listed the potential environmental issues associated with construction and operation of the project.

#### 3. Discussion

There were 27 attendees during the hearing session. The floor was then opened for discussion and questions. The main issues that were raised are as follows:

- One of the participants asked how will the local community benefit from the proposed project during the rehabilitation phase. Specifically, he asked if CDR would assign contractors from the local community or not. CDR responded by noting that CDR has a list of certified contractors and for this project the contractor must be within this list.
- Questions were raised regarding the origin of the raw material that will be used during the rehabilitation phase. Participants were requesting to purchase the raw material from the local community. CDR responded that if the required raw material is available with the required specifications, the contractor will definitely purchase it from the local, as he will save more.
- One of the participants raised questions on the timing and budget of the proposed roads in Jezzine caza, which were responded to by the consultant and CDR.
- More that one participant were asking about the criteria that were taken into consideration when selecting the roads. The consultant and CDR responded to this comment by noting that a study was done for the selection of roads taking into account the current conditions of the roads and budget issue. As such, based on this study the current group of roads was selected in Jezzine Caza.
- The head of union of Jezzine municipalities noted that in the future other roads will be rehabilitated in the caza from other sources of funds (EIB, JICA, ...)
- It was requested to coordinate with the municipalities before starting the road rehabilitation work not to double the excavation work if the municipality is planning to do any infrastructure project (sewerage networks, electricity cables, etc...). The head of the union responded to this

by noting that a meeting will be held in order to identify all the planned infrastructure projects and determine whether these projects interfere with the rehabilitation of the proposed roads or not. The head of the union ensured that if any infrastructure project interferes with the rehabilitation of the proposed roads, no rehabilitation work will be done before finishing the infrastructure work.

- One of the participants requested to plant some trees along the roads and construct retaining walls. This proposal was taken into consideration as a mitigation measure.
- One of the women mentioned that at one of the proposed roads the retaining wall is in poor conditions. She was asking if this project will cover the rehabilitation of this wall. CDR and the consultant responded by ensuring that this will be covered under the proposed project.
- In general, the public supports this project and do not see any major environmental, health and safety concerns.

### 4. Women's Session

Following the main discussion, a separate session was held with the female participants (4 women). The purpose of the session was to obtain women's feedback on the project and focus on their concerns and suggestions. The main issues raised during this session are as follows:

- None of the women voiced out any concerns related to restriction of movement during the rehabilitation works due to the potential influx of workers to the area. However, the women felt that it is important to hire local workers in such projects. The consultant said that they will raise this issue to the contractor.
- All women agreed on the fact that the project will affect the cleanliness of their houses during the rehabilitation phase especially if the proposed road passes near residential areas. However, they said that they will be patient during this phase since the end result will be a safer road to pass on. In any case, the contractor should inform residents of the timing of construction works in order to minimize this impact. This measure has already been included in the ESMP.
- All women felt that it is important to install warning signs during the rehabilitation phase to inform the commuters about road closure or rerouting directions. They also ensured that flash lights must be installed at the project site at night. The consultant said this will be to taken into consideration and will ensure that the contractor will implement all safety measures that were proposed in the design
- They believe that during operation, the project will contribute positively to improving the economy in a direct and indirect way..

Local and International NGOs were invited to the public consultation. Local NGOs that are specific to Jezzine Caza were the Environmental Protection Society in Jabal Al-Rayhan, Green Future Society, Social Cultural Association, The Cultural Council of Jezzine District, Lebanese Association for Rural Development and SOS. Their mission is to address different concerns and issues among the local society including social, economic, gender equality, environment, poverty, women empowerment, etc. However, two NGOs that were not invited attended the session. These are Caritas-Jezzine and Mar Maroun Association. Those local NGOs may serve as advocates to reduce projects' social and environmental risks and promote good practice. During the hearing they believed that this project can have a positive impact if the associated risks, during both the rehabilitation and mitigation operation phases, are minimized and good practices are put in place. As for the International NGOs, these are covering the whole country and their consultation will be applied to all the ESMPs of the REP. They provide relief and developmental aid to many developing countries. They support the

society in responding to crises and helps people whose lives and livelihoods are shattered by conflict and disaster to survive, recover and gain control of their future. When the crisis in Syria erupted in early 2011, numerous International NGOs responded to the humanitarian crisis and worked directly with the Syrian in Lebanon by providing aid and responding to their critical situation.

This ESMP consulted International NGOs such as ANERA and ACTED to inform them about the Project, disseminate it, ask them to circulate its impacts and activities among Syrian and tell them that they can inquire about additional information and/or submit a complaint (if any) by contacting the Grievance Redress Mechanism (GRM) Unit on 01980096 ext:317 or send an Email to rstephan@cdr.gov.lb or register by hand an official letter at the CDR.

Photographic documentation of the public hearing can be found on the following pages.






















#### List of Attendees

		PUBLIC HEARING -	جلسة مشاركة عام ATTENDANCE SHEET مشروع الطرق وال				
te: 3-Jan-20							
الامضاء Signature	A DESCRIPTION OF A DESCRIPTION OF A DESCRIPTION	الصفة Position	البادة Town	المؤسسة Institution	South & State State State State State State		
- the	03-929296	Senior Environmental	Beinet	ALE / Exocentra.	متية الفيب		
Au	03-203215	Paged Condinator		ACE	على الام		
RATE	03-228981	Engineer		COR	NEGUÍDI		
fight	21 - 76 36 28	Engineer		ACE	صراس الخرى		
St	03-760350	عديرة مرتز إنى	ie ip	وزارم الستؤدن الاتجا س	كلودين أسعر		
æ	03-459489	نافيه رنب	1	der and a set	cies L		
the	76/319413	کا تک	~	بدية بترين المنش	عبتا بمب		
est	03-489411	فاكر	.32	قاعظ مح قطار جزي	ele quio		
INF OP	07/780620	Sel Lis	all	ا شرا تية عز من -	cipist1		
11	03-375619	y the	10:15	the is ship	and year		
1->	70296992	Formana	stile	the	كلر در بركيم		
_0	03032328	dé	Gist	Phoenop	dent up 1		
- IP	03 488 483	245	6.1	is up up as	His fill		
H-	03 \$3246	-lise	vil	منار جزلا	all Custory list		
Cz.)	03/22 8550	plan	~_ <u>`</u> _	كاربنام جنون	الظوات بولا خر		
132	03.204378/07.803037		فيتقرلي	reies to are d.	جعزف عون		
The	V7/ALACEE	une by	47	Iglie to ared	en decisto es		
	/		wist	in g ilis	المتار دو بن قرط عن		
-					Culto is AW		
- here's	VYILLALL	alie		Jul se he file	cuidu		
APS	03/138102	مت المعادين	البابا-عازور	فعاد سمر الحا النقا	نصر بشاره		
A	76/358786	153		قيار تعد	6 4 D USP		

جلسة مقاركة عامة الحضور PUBLIC HEARING - ATTENDANCE SHEET مشروع الطرق والعملانة في ليتنان 3.1 - Jezzine Dute: 10.000						
Date:	الامضاء	A REAL PROPERTY AND A REAL	الصغة	البلدة	المؤسسة	الاسم
th	Signature	03/570369	Position حد میر	Town	Institution	Name
the	ma	031570365	entre la		21, 10, 1, 1, 1, 1, 1, 1, 1, 1, 1, 1, 1, 1, 1,	محد ودی مرامی ۲ الا ان جری در از میرز دن جا زمان
11	olq.	03/891132 03/2777997	من بلو لم	علاقر	مرتبس بلوبه تحارثور	حبير: بن ما دورى
_				preg	Ederaje.	جال حرفاس
	14	70/504129	app of in unles	it.	VI CYAJSI	in vie
					/	
-						

#### Presentation during Public Hearing

نقاط حوار الجلسة





#### مقدمة

- يخطَّط مجلس الانماء والاعمار التنفيذ مشروع الطرق والعمالة في لبنان عبر تمويل من البنك الدولي

- يشمل المشروع أعمال تأهيل عدة طرق في بلدات من كاقة الأقضية . الليدتية

- بهدف هذا المشروع إلى تحسين كفاءة قطاع الطرق من خلال تحديد أولويات أعمال الطرق وتحسين تقنيات إدارة شبكة الطرق والسلامة العامة

.....

#### مقدمة

....

تتمتع شبكة الطرق في لبدان بنطاق وتغطية كافيين بشكل عام

- لكن نسبة كبيرة من نلك الطرق في حالة سينة و هو الأمر الذي يؤدي إلى إعقاد التنمية المحلية والاقتصادية، خاصة في المناطق الريفية التي تعتبر فيها حالة شبكة الطرق أدنى مستوئ من حالة الطرقات على المستوى الوطني ككل

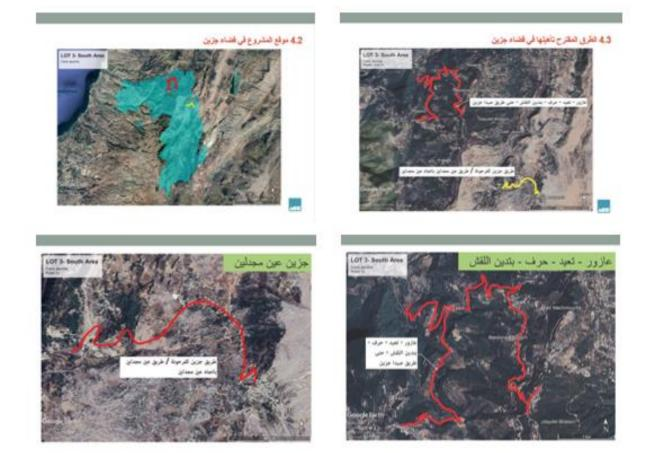
### الجهات المعنية بالمشروع

الجهة	الصقة
البنك الدولي	ممؤل المشروع
مجلس الاتماء والاعمار	إدارة وتنفيذ
المكتب الهندسي الإستشار ي ACE	استشاري هندسي و بيني

#### 1. أهداف اللقاء

- إعلام الرأي العام بالمشروع لإبداء ملاحظاتهم وفقا لسياسة ضمانات البنك الدولي (سياسة تشغيلية رقم 4.01)
- عرض لأهم الاثار البينية والاجتماعية والتدابين التخفيفية المرتبطة بتنفيذ المشروع
- مشاركة الحضور بمناقشة القضايا المطروحة وطرحهم لقضايا جديدة لم تذكر
  - مناقشة خطة الإدارة البينية والإجتماعية للمشروع













Road 1a - Sta 3+645





Road 1c - 2+725



## ماذا يتضمن المشروع خلال مرحلة التنفيذ؟

بِناءَ على الدراسات الهندسيَّة، إن أعمال التأهيل المقترحة خلال مرحلة التنفيذ تضمَ التَّالي حسب المتطلبات الفنية والسلامة العامة:

تأمين/تأهيل أقنية، عبارات لتصريف مياه الأمطار

- تاهيل شبكات إنارة

، تاهيل ار صفة

## ماذا يتضمن المشروع خلال مرحلة التنفيذ؟

يناة على الدراسات الهندينة. إن أصال التأمل الطنرحة خلال مرحلة التقيلا تشتر الألى حسب الستحيات الطنة والسلامة العامة:

> - تلمين/تأهيل الطبقات الإسفلنية والاساس - تلمين/تأهيل إشارات سير و تخطيط الطرقات - تلمين/تأهيل جدران دعم إستنادية - تلمين/تأهيل حواجز سلامة جانبية

> > .....

### 7. الآثار البينية والاجتماعية السلبية المحتملة للمشروع خلال مرحلة التنفيذ

لأثر المعتمل	ρ	فشط
غية	أضرار على البلية التط	أعمال بذاء أواصلاح مجاري مياء الأمطار
ولې	ضرر على التوع العيو	قلع الأشجار والنباتات
	تلوث الترية والمياء	التظعن غير السليم من النفايات المسلبة
	نلوث التربة والمياء	احتسال أحالة حرانت تسرب
	ايير التظيفية	۵
	سال التفيذ	<ul> <li>التقص البلير من الفايات السلبة الاثنية من أه</li> </ul>
	ζΨ,	<ul> <li>مىرلة كافة الأليات بشكل نوري لملع حوانث الله</li> </ul>

## الأثار البينية والاجتماعية الإيجابية للمشروع

تقليل الازدهام المزوري وتسهيل التنقل في وإلى القضاء

- خلق فرص عمل لأبناء المنطقة والمساهمة في التنمية الاقتصادية المطية
- المعافظة على السلامة العامة في الطرقات من خلال تقليل حوادث السير والانجرافات
  - تشجنع الشركات المعلية من خلال بنع المواد الخام والألات والسلع
    - · ازدهار الشمية الاقتصادية والاجتماعية في المذاطق الريغية

· الثقايل من تلوث الهواء والغبار

#### .....

## ع. الآثار البينية والاجتماعية السلبية المحتملة للمشروع خلال مرحلة التنفيذ

الأثر المعتمل	فتشاط
زيادة احتمال حوانث المبير	حركة الأليات والمركليات
ضرر على السلامة العامة وسلامة العمال	انبعاثك الغبار وزيادة نسبة الضجيج
هاير مغيلية	
ن مرطف لهاء الغاية	<ul> <li>إدارة حركة الدرور الثاء تلفيذ السئروع وتعيير</li> </ul>
سابة طاهرة وموجودة في الأملكان المكلطة وخامسة قرب المدارس	<ul> <li>الثلامن أن الاشارات التعليرية وأنظمة الإط والمستشفيات والمناطق التجارية</li> </ul>
	<ul> <li>حصر أصال التفيذ خلال فترة النهار</li> </ul>

#### 8. الآثار البينية والاجتماعية السلبية المحتملة للمشروع خلال مرحلة التشغيل فلال مرحلة التشغيل الدامة قررر الدامن مراد قرر الدامن مراد قرر الماري المراد الم مراد المراد م مراد المراد المر

زيادة حركة اللنقل على الطرق	زيادة انبعاث سأؤثاث الهواء والضجيع والارتجاجات
زياءة الإسكانات والتسريبات التقية عن البركيات السلطة	نلارث الترية والنية
	هير منبية
1.1.2.21	

السينة التررية تطرق سيئة البنية النطيّة مع تفادي تأثيرها على الطرق

مدینه جیپ حصی دی دی در داخت المراق
 تقبل حرکة درور الشاهنات القبلة بیتف السماهنة على الطریق

.....

أسئلة ومناقشة عامة بمتكرانه، رايكر: مر تفرسل مع ملف، 1497250 مناط27250 مناط27550	شکــــراً لحضورکم ومشارکتکم
برید الکترونی: " تو عبر انتراسل مع وجدة مشروع الطرق وقصالة قریسطن الاسام والاساز Ext. 317 01/980096 برید الکترونی: " <u>rstephan@cor.povib</u>	Jac.

## ANNEX 4: GRIEVANCE REDRESS MECHANISM (GRM) FORM

Reference No:         Contact Information (Name should be optional for allowing for anonymity)       By Post: Please provide mailing address:         Please mark how you wish to be contacted (mail, telephone, e-mail).       By Telephone:         By Telephone:
be contacted (mail, telephone, e-mail).       By Telephone:
be contacted (mail, telephone, e-mail).       By Telephone:
Preferred Language communication       for       Arabic         English       English
communication       Arabic         English    Description of Incident or Grievance: What happened? Where did it happen? Who did it happen to?
English         Description of Incident or Grievance:       What happened? Where did it happen? Who did it happen to?
Date of Incident/Grievance
One time incident/grievance (date)
<ul> <li>Happened more than once (how many times?)</li> <li>On-going (currently experiencing problem)</li> </ul>
What would you like to see happen to resolve the problem?

Date: \_\_\_\_\_

## **GRM Log Book**

Name/group	Complaint	Descriptio	Proposed	Date of	Status		
of	Received date	n of Issues	Corrective	Response	Solved	Ongoing	Pendin
commenter/			Actions				g
complainant							