## ROADS & EMPLOYMENT PROJECT



DETAILED ENGINEERING DESIGN FOR THE REHABILITATION OF SELECTED ROAD LINKS IN LEBANON

LOT 3A

NABATIYEH - MARJAYOUN - BEKAA WEST - RACHAYA - HASBAIYA

### APPENDIX 85

FOR REHABILITATION OF THE SELECTED ROADS IN
BEKAA WEST CAZA

September 2020

ASSOCIATED CONSULTING ENGINEERS (ACE) P.O. BOX 11-3446 - BEIRUT - LEBANON



المكتب الهندس الاستشار في - (أيس) عني ب ١٩٠٣٤١٦ بيروت - لينان

**Final Report** 

#### **TABLE OF CONTENTS**

Table of Contents	2
List of Tables	6
List of Figures	8
List of Acronyms	9
Executive Summary – Non-Technical Summary	11
ملخص تنفيذي - موجز غير تقني	22
1. Introduction	31
1.1 Project Background	31
1.2 Project Rationale	31
1.3 Report Objectives	32
1.4 Methodology	32
2. Existing, Legal, Administrative and Policies Framework	
2.1 National Environmental and Social Legal Framework	
2.2 Institutional	
2.3 Environmental Standards	
2.3.1 Wastewater Discharge Targets	
2.3.2 Air Emissions Targets	
2.3.3 Noise Emissions Targets	39
2.4 Word Bank Policies	39
2.4.1 Safeguards Policies	39
2.4.2 Access to Information	40
2.4.3 Consultation and Disclosure Policy	40
2.4.4 Guidelines and Manuals	40
2.5 International Treaties and Conventions	40
2.6 Environmental Health and Safety (EHS) Guidelines of the	WB41
2.6.1 Wastewater and Ambient Water Quality	41
2.6.2 Air Emissions and Ambient Air Quality	41
2.6.3 Noise Management	42
3. Description of the Proposed Project	43
3.1 Location	43
3.2 Project Activities	48
3.2.1 Road Selection	48
3.2.2 Rehabilitation Works	49
3.3 Materials and Equipment	51
3.4 Site Construction Staffing	52
3.5 Site Facilities	56

4.	Baselin	e Environmental & Social Conditions	57
	4.1 Pl	nysical Environment	57
	4.1.1	Topography	57
	4.1.2	Geology	57
	4.1.3	Hydrogeology	59
	4.1.4	Climate and Meteorology	62
	4.1.5	Air Quality and Noise	63
	4.1.6	Land Use/Land Cover	65
	4.2 Bi	ological Environment	65
	4.2.1	Flora	65
	4.2.2	Fauna	66
	4.2.3	Ecologically Sensitive Areas	66
	4.3 Sc	ocio Economic Environment	67
	4.3.1	Demographic Profile	67
	4.3.2	Economic Activities and Infrastructure	68
	4.3.3	Education Services	71
	4.3.4	Health Services	71
	4.3.5	Cultural Heritage	72
	4.3.6	Road Sensitive Receptors	72
	4.4 Su	ımmary of Baseline	72
5.	Potent	ial Environmental and Social Impacts	74
٠.		ssessment Methodology	
		otential Positive Impacts during Rehabilitation	
		otential Environmental Negative Impacts during Rehabilitation	
	5.3.1	Water and Soil Quality	
	5.3.2	Air Quality, Noise and Light	
	5.3.3	Use of Natural Resources	
	5.3.4	Land Cover	77
	5.3.5	Biological Environment (Flora and Fauna)	
	5.3.6	Visual Intrusion	
	5.3.7	Existing Infrastructure	
	5.4 Po	otential Socioeconomic Impacts during Rehabilitation	78
	5.4.1	Potential Labor Influx	78
	5.4.2	Traffic	79
	5.4.3	Social Tension	79
	5.4.4	Child Labor	79
	5.4.5	Cultural Heritage	79
	5.4.6	Accessibility	80
	5.4.7	Economic Activities	80
	5.5 Po	otential Health and Safety Impacts during Rehabilitation	80
	5.5.1	Occupational Health and Safety	

	5.6 Pc	otential Positive Impacts during Operation	82
	5.6.1	Socioeconomic Environment	82
	5.6.2	Cultural Heritage	82
	5.7 Pc	otential Negative Environmental Impacts during Operation	82
	5.7.1	Soil & Water Quality	82
	5.7.2	Air Quality	83
	5.7.3	Noise	83
	5.7.4	Use of Natural Resources	83
	5.7.5	Biological Environment	83
	5.7.6	Visual intrusion	84
	5.8 Pc	otential Health and Safety Impacts during Operation	84
	5.8.1	Traffic and Road Safety	84
	5.9 Su	ımmary of Potential Impacts	84
6.	Mitigat	ion of Environmental and Social Impacts	22
υ.		vironmental Mitigation Measures during Rehabilitation	
	6.1.1	Soils and Water Quality	
	6.1.2	Air Quality	
	6.1.3	Noise	
	6.1.4	Use of Natural Resources	
	6.1.5	Land Cover and Biological Environment	
	6.1.6	Visual Intrusion	
	6.1.7	Existing Infrastructure	
		vironmental Mitigation Measures during Operation	
	6.2.1	Water and Soil Quality	
	6.2.2	Air Quality	
	6.2.3	Noise	
	6.2.4	Use of Natural Resources	
	6.2.5	Biological Environment and Land Resources	
	6.2.6	Visual Intrusion	
	6.3 Sc	ocial Mitigation Measures during Rehabilitation	
	6.3.1	Socioeconomic	
	6.3.2	Traffic & Road Safety	93
	6.3.3	Cultural Heritage	94
	6.3.4	Existing Infrastructure	94
	6.4 Co	ommunity and Worker Health and Safety Measures during Rehabilitation	94
	6.4.1	Occupational Health Safety	
	6.4.2	Community Health and Safety	
	6.5 Sc	cial Mitigation Measures during Operation	
7.	Enviro	amontal and Social Management and Monitoring Plans	07
7.		mental and Social Management and Monitoring Plans stitutional Setup and Capacity Building	
		National Institutions	
	/	1144101141 HIJHKUHOIIJ	

	7.1.	2	Training	98
7	7.2	Er	nvironmental and Social Mitigation Plan	99
7	7.3	Μ	Ionitoring Plan	108
	7.3.	1	Monitoring Plan Implementation	108
	7.3.	2	Documentation and Reporting	108
	7.3.	3	Guidelines for Health and Safety Plan during Rehabilitation	116
8.	Con	sul	tation, Disclosure and GRM	117
8	3.1	Pι	ublic Consultation	117
8	3.2	G	rievance Redress Mechanism (GRM)	120
	8.2.	1	GRM for Communities	120
	8.2.	2	GRM for Workers	121
9.	Con	clu	sion	123
10.	Bibl	iog	raphy	124
Anı	nex 1:	Env	vironmnetal Components Along the Road	126
Anı	nex 2:	Co	de of Conduct	130
Anı	nex 3:	Pul	blic Disclosure Hearing	138
Anı	nex 4:	Gri	evance Redress Mechanism (GRM) Form	150

#### **LIST OF TABLES**

Table 2-1: National Legal Framework related to Project	33
Table 2-2: Relevant Institutions	36
Table 2-3: Limits for Wastewater Discharge into Receiving Water Bodies (MOE Decision	8/1
for 2001)	37
Table 2-4: NAAQS of MOE Decision 52/1-1996	38
Table 2-5: Permissible Noise Levels in Various Areas	39
Table 2-6: Hours of Work Permitted under Noise Level	39
Table 2-7: Relevant International Treaties and Conventions	41
Table 2-8: WBG EHS and National wastewater effluent quality for the discharge into sur	rface
water bodies	41
Table 2-9: WHO Guidelines for Ambient Air Quality of 2005 and NAAQS of MOE Decisio	n
52/1-1996	42
Table 2-10: WHO Noise Level Guidelines Compared to National Levels	42
Table 3-1: Proposed Roads within the Caza of Bekaa West (Roads 1a and 6b)	43
Table 3-2: Percentage of Asphalt Conditions for Each of the Proposed Roads (Based on	visual
Assessment)	48
Table 3-3: Materials Used during the Rehabilitation Works	51
Table 3-4: Equipment Used during the Rehabilitation Works	52
Table 3-5: Number of Workers for the Different Project Activities	54
Table 3-6: Numbers of the Machinery Drivers	55
Table 4-1: Main geological formation within the study area	57
Table 4-2: Monthly and Yearly Averages of Wind Speed (m/s) and Direction (degrees)	
registered by Hasbaiya LARI Station in 2019	63
Table 4-3: Annual Ambient Air Quality at the Project Site for the Year of 2010 (The Road	ds are
Located on Cells 1, 2, 3 and 4)	64
Table 4-4: Noise Levels Measurements at Site 1 and Site 2 in Bekaa West Caza	65
Table 4-5: Visual Classification of Land Use based on Google Maps	65
Table 4-6: Number of Syrian Refugees in the villages through which the proposed roads	pass
	68
Table 4-7: Main Socio-Economic Activities along the proposed roads	69
Table 5-1: Noise levels emitted from Construction Machinery and Equipment	76
Table 5-2: Summary of Impacts during Rehabilitation Phase	84
Table 5-3: Summary of Impacts during Operation Phase	86

Table 7-1: Environmental and Social Mitigation Plan during Rehabilitation and Operat	tion
Phases	100
Table 7-2: Environmental and Social Monitoring Plan during Rehabilitation and Opera	ation
Phases	110
Table 8-1: Invited Local NGOs to the Public Hearing and their Activities	119
Table 8-2: Consulted International NGOs and their Activities	120

#### **LIST OF FIGURES**

Figure 3-1: Overview of Location of Road Kefraya intersection - Barouk Jib Janine (L3-BW-	
RD01a) in Bekaa West Caza	44
Figure 3-2: Pavement Condition Plan of Road L3-BW-RD01a in Bekaa West Caza	45
Figure 3-3: Overview of Location of Road Yohmor- Qellya (L3-BW-RD06b) in Bekaa West C	aza
	46
Figure 3-4: Pavement Condition Plan of Road L3-BW-RD06b in Bekaa West Caza	47
Figure 3-5: Road L3-BW-RD1a (Kefraya intersection - Barouk Jib Janine)	48
Figure 3-6: New Pavement Cross Section Scheme	50
Figure 4-1: Geology Map of the Study Area	58
Figure 4-2: Major Rivers in Bekaa West District and Location of Existing Project Road (L3-B	3W-
RD01a)	60
Figure 4-3: Major Rivers in Bekaa West District and Location of Existing Project Road	
Yohmor- Qellya (L3-BW-RD06b)	61
Figure 4-4: Climograph of Zellaya at 813 m (Historical Data between 1982-2012)	62
Figure 4-5: Climograph of Rachaya Al Fakhar at 564 m from LARI Station for the Year 2019	63
Figure 4-6: The Project Area Divided into Different Cells	64
Figure 4-7: Observed trees along the road L3-BW-RD6b (Yohmor- Qellya)	66
Figure 4-8: Location of Ebel Es Saqi IBA in reference to the nearest road (L3-BW-RD06b)	67
Figure 4-9: Informal Settlements in the Caza of Bekaa West with respect to the proposed	
roads	68
Figure 4-10: several shops along Road L3-WB-RD01A	70
Figure 4-11: Several Shops along Road L3-WB-RD06B	71
Figure 7-1: Roads and Employment Project Management Structure	98
Figure 8-1: Grievance Mechanism Process	122

#### LIST OF ACRONYMS

AASHTO American Association of State Highway and Transportation

Officials

ACE Associate Consulting Engineers

BOQs Bill of Quantities

CBD Convention on Biological Diversity

CDR Council of Development and Reconstruction

CEDAW Convention on the Elimination of All Forms of Discrimination

against Women

CoC Codes of Conduct

CO Carbon Monoxide

COM Council of Ministers

EA Environmental Assessment

EHS Environmental, Health and Safety

EIA Environmental Impact Assessment

ESMP Environmental and Social Management Plans

FHH Female Headed Households

GBV Gender Based Violence

GRM Grievance Redress Mechanism

IBA Important Bird Area

IFC International Finance Corporation

ILO International Labor Organization

LARI Lebanese Agriculture Research Institute

MOC Ministry of Culture

MOE Ministry of Environment

MOIM Ministry of Interior and Municipalities

MOL Ministry of Labor

MOPWT Ministry of Public Works and Transportation

MOT Ministry of Tourism

NAAQS National Ambient Air Quality Standards

NGOs Nongovernmental Organizations

NO Nitrogen Monoxide

NOx Nitrogen Oxides

PIU Project Implementation Unit

PPE Personal Protective Equipment

REP Road and Employment project

SEA Sexual Exploitation and Abuse

SH Sexual Harassment

UNCCD United Nations Convention to Combat Desertification

UNFCCC United Nations Framework Convention on Climate Change

VAC Violence Against Children

WB World Bank

WBG World Bank Group

WHO World Health Organization

#### **EXECUTIVE SUMMARY – NON-TECHNICAL SUMMARY**

#### ES1. Introduction

The Council for Development and Reconstruction (CDR) acting as an executing agency on behalf of the Lebanese Council of Ministers (COM) awarded a contract to Associated Consulting Engineers (ACE), hereinafter the Consultant, to prepare the assessment, design and Environmental and Social Management Plans (ESMP) of Lot 3 under Roads and Employment Project (REP). This project is funded by the World Bank (WB).

The Project's main objectives are to enhance the transport connectivity along selected secondary and tertiary road sections in different cazas and to create short-term job opportunities for the Lebanese and Syrian communities. The project will include the rehabilitation of urban and rural stretches of roads from all Lebanese regions. The project covers classified roads in 25 cazas throughout Lebanon with an expected total length of 835 km and grouped in six (6) lots. The project will be implemented over a period of five years.

This document represents an ESMP of the REP in Bekaa West Caza and it was prepared according to the WB OP 4.01 (Environmental Assessment). It covers all components of the proposed project during the rehabilitation and operation phase, assesses of the likely environmental and social consequences of a project, and determines the necessary measures to mitigate the negative ones and increase the positive impact on the environment and natural resources throughout a mitigation plan. In addition, the work included the development of a monitoring plan to ensure compliance of the project with environmental and social conditions and regulations. Moreover, public hearing sessions of the project were conducted and included the participation of the public and concerned communities.

#### ES2. Existing Policies, Legal and Administrative Framework

The governmental public institutions involved in the different stages of implementation of the roads project as well as its different components are CDR, Ministry of Public Works and Transportation (MOPWT), Ministry of Environment (MOE), Ministry of Labor (MOL), Ministry of Interior and Municipalities (MOIM), Ministry of Agriculture (MOA) and the Ministry of Culture (MOC).

The Project is affected by a number of legislations and regulations covering various sectors including Labour, Environment, Health and Safety, Traffic and Antiquity. The most important legal documents are listed below:

- Labor Law/1946: The Lebanese Labor Code
- Law No. 335/2001: Pursuant to the International Labor Organization (ILO) Convention No 128
- Decree 8987/2012 Prohibition of employment of minors under the age of 18 in work that may harm their health, safety or morals
- Law 80/2018: Integrated Solid Waste Management
- Decree 3791/2016 on Minimum Wage
- Law 444/2002 Framework Law for Environmental Protection
- Decree 8803/2002 and its amendments: Organization of quarries activity, rehabilitation and licensing procedures
- Decree 11802/2008 Occupational prevention, safety, and health in all enterprises subject to the Code of Labor

- Law 166/1933 amended by Law 37 of 2008: Antiquity Law
- Decree-Law 118/1977 on the Municipal Act
- Law243/2012: New Traffic Law
- Legislative Decree 340/1943: Penal Code

The World Bank Policies and Procedures: OP/BP 4.01on Environmental Assessment, classifies the proposed project under Category 'B' and OP/BP 4.12 on Involuntary Resettlement (However the project will not include land acquisition or resettlement). In addition to the Public consultation and Disclosure Policy under OP/BP 4.01.

The World Bank Policy governs the public accessibility of information in the Bank's possession. The World Bank allows access to any information in its possession that is not on a list of exceptions.

In addition, some international conventions and treaties are relevant to the project and are as follows: The United Nations Framework Convention on Climate Change (UNFCC), Convention on Biological Diversity (CBD) and International Labor Organization Conventions.

#### ES3. Description of the Proposed Project

The study area where the proposed roads are located is the Caza of Bekaa West of Bekaa Governorate. The total number of the proposed roads to be rehabilitated under this project is 2 roads with a total length of 10,840 m. All of the roads are already existing and require rehabilitation of various components, including pavement, sidewalks, drainage, safety measures, and street lighting. The selection of the roads was determined by the Cabinet of Ministers in their Meeting Number 32 dated 27/06/2019. The land acquisition did not occur during the design of any road under study.

The proposed project consists of the rehabilitation of existing roads in the Caza of Bekaa West. The rehabilitation activities differ for each road depending on the pavement conditions and the road rating that was defined by the consultant.

Determining the condition of the asphalt is important to assign the proper pavement rehabilitation activities. The pavement rehabilitation activities consist of either pavement maintenance or overlay on existing pavement or complete removal of deteriorated pavement and constructing a new one.

The proposed project also consists of other activities beside the pavement rehabilitation works. These activities consist of:

- Construction or improvement of drainage systems
- Construction or improvement of retaining walls
- Installing concrete safety barriers
- Marking lanes and stoppage line
- Adding adequate traffic signs for stoppage give ways as warning signs, mirrors at sharp edges, and other regulatory and warning signs
- Rehabilitating sidewalks
- Repairing street lighting
- Relocation of existing utilities as needed

During the execution of rehabilitation activities, activities, roads will not be closed or shutdown. Works will be executed on the road right of way/passageway only and will not use or undermine any existing adjacent facilities. In addition, the rehabilitation activities will maintain a passing corridor within the alignment to grant access to nearby properties.

In case the works imply any temporary closure of the road, traffic will be secured by the project Contractor via alternative routes to reach relevant destinations. Detours and diversions were not included in the design. Therefore, before the execution of rehabilitation works, the Contractor, based on the schedule of works and if needed, will secure the access and traffic movement via other alternative routes and means in coordination with the related Municipality. Accordingly, all detours will be on existing alternative roads (public domain properties) and there is no need to use or rent some land to create the detour.

The duration of the project is 18 months with a one-year liability period. It is assumed that an estimate total number of workers shall range between 150 and 250.

#### ES4. Baseline Environmental and Social Conditions

#### Topography, Geology and Hydrogeology

The Caza of Bekaa West is located in the Governorate of Bekaa and it is about 54.4 km away from the capital of Beirut. The villages of the project area lie between 852 meters to 1036 meters above sea level (a.s.l). The main geological formation within the study belongs to the following: the Abeih Formation (C2a), the Chouf Sandstone formation (C1), the Eocene formation (E2), and the Pleistocene formation (Q). As for the water sources, several water courses are located within the study area mainly along the proposed road Kefraya intersection-Barouk Jib Janine road (L3-BW-RD01a) and road Yohmor- Qellya (L3-BW-RD06b). The hydrological map representing water courses near the proposed roads are represented in this report.

#### **Climate and Meteorology**

The village of Zellaya is located in the Caza of Bekaa West, near the road (L3-BW-RD06b). The average annual temperature in the village is 16.2 °C and the average annual precipitation is 879 mm. The historical climate data (1982-2012) of the village Zellaya were represented in a climograph as well as data obtained (temperature, precipitation, wind speed and wind direction) from the nearest meteorological station, in the village of Rachaya Al Fakhar, of the Lebanese Agriculture Research Institute (LARI).

#### **Air Quality and Noise**

Ambient air quality of the project area was requested from MOE. Data was available from the UNDP project "Environmental Resources Monitoring in Lebanon 2011-2013", which was conducted across the country including Bekaa West. This project was conducted in collaboration with the MoE. The emissions inventory of the Project divided the Lebanese territory into a grid of cells with 5km x 5km each. Annual background average concentrations for criteria pollutants was obtained for each cell. In this project the area surrounding Bekaa West is divided into four cells. The proposed roads pass through these four cells. The results of the above study have shown that the concentrations of  $NO_2$  in all four cells comply with the national standards and the WHO Guidelines. As for the concentrations of  $PM_{10}$ , the obtained values were in compliance with the national standards and WHO Guidelines while  $PM_{2.5}$  in all four cells were not in compliance with the WHO standards for air quality. Noise measurements that were conducted onsite showed that the average noise level at site 1

(calm area) is within the national standards for noise limits in residential areas, while the average noise level at site 2 (residential area) was above the national standards for noise limits in residential areas.

#### Land Use/Land Cover

In Bekaa West Caza, agricultural activities are seen in different villages as the Caza has arable lands. The project team has conducted site visits to all the project roads in the Caza of Bekaa West in order to collect information about the environmental features along the roads. During the site visits, different kind of trees and areas were observed such as the natural terrains with low vegetation along the roads, in addition to agriculture areas and planted trees. The table below represents the visual classification of land use based on google maps.

Municipality	Land Use
Kefraya	Moderately populated with agriculture areas
Yohmor	At one end, the site is densely populated in some sites with vast agricultural areas. Gradually, the road becomes moderately to lightly populated, yet it is still surrounded with vegetation, trees, and agriculture areas
Qellya	Presence of scattered houses with scattered trees and vegetation

#### **Biological Environment and Ecologically Sensitive Areas**

The Governorate of Bekaa is known for its fertile soil and vast agricultural lands. Not only the Caza of Bekaa West has one in qualities soil best soil qualities in the Lebanon, but it is also one of the major agricultural intensive regions in the country. It has important vine yards, vegetable fields and fruit orchards. Trees identified along the proposed road Kefraya intersection - Barouk Jib Janine (L3-BW-RD01a) and (L3-BW-RD06b) were mainly Pine trees, Olive trees, and Eucalyptus trees. Land in the Bekaa West is also used for farming activities and livestock production as it is an important concentration area of dairy factories.

The Caza Bekaa West includes the Hima Kfar Zabad (SOER, 2010) which is at a distance of 26.3 km away from the road (L3-WB-RD01a). The district also hosts abundant water resources including the country's largest dam and wetland: the Litani River, Qaraoun Lake and Ammiq wetland. These areas have strengthened the eco-tourism in the district. Yet, none of these ecologically sensitive areas were observed during the site visits to the proposed road projects.

#### **Demographic Profile**

The Caza of Bekaa West has a population of 129,540 inhabitants (including Syrians and Palestinians Refugees) which accounts for 25% of the Bekaa Governorate's population of 519,607. The average household size in the caza is 4.2 compared to the national average household size of 3.8 individuals. The Caza of Bekaa West possesses a poverty rate of 20%, lower than the national average 27%. Moreover, the unemployment rate in Bekaa West Caza is estimated at 12.3%, more than the national average 11.4%. Concerning vulnerable groups, such as female headed households (FHH) and people with disabilities, there is no available information on any of the national, UN or other resources. As for the elderly (seniors above the age of 65), they comprise 9.4% of the total population in the caza compared with the country's national average of 11% (CAS, 2019). The total number of Syrian Refugees in the caza is 60,876 (UNHCR, 2020), only 486 are located in the villages through which the proposed roads pass. As for Informal Settlements, there are 406 in the Caza of Bekaa West (Refworld, 2015), none of which were observed during the site visit. One fifth of the 53,000

Palestine Refugees from Syria (PRS) are hosted in Bekaa, mostly living outside of Palestinian camp (OCHA, 2014).

#### **Economic Activities and Infrastructure**

The Governorate of Bekaa is known for its fertile soil and vast agricultural lands. Not only the Caza of Bekaa West has one in qualities soil best soil qualities in the Lebanon, but it is also one of the major agricultural intensive regions in the country. It has important vine yards, vegetable fields and fruit orchards. Around 60% of agricultural workers perform farming activities in the district. More than 90% of the permanent agricultural land is used for the production of olives, raisins, seeds and stone fruits. Bekaa West also hosts 23 industrial companies. Agro-food and furniture production are the most common economic activities in the district alongside a few of metal and chemical industries. The Caza has also witnesses an increase in the number of dairy and wine factories. During the site visits, different observations were recorded along the 2 project roads. All these features were described in the report. Additionally, during the site visit electricity lines and street lights were observed all along the roads. The area also has water supply networks and wastewater collection system in the area.

#### **Education**

The Caza of Bekaa West has two universities, one public university and one private university. Both universities mainly offer business and science majors with 50% of the students graduating in the fields of business or engineering. The total number of university students in the year 2015-2016 was 692. Moreover, the Bekaa Governorate also host several schools, including both public and private schools. In addition, the present schools in the Caza suffer from the lack of capabilities and from the lack of availability of new programs and curricula, especially in the field of informatics, technology and the arts. During the site visits, there were no educational institutions seen in proximity of the roads.

#### **Health Services**

The Caza of Bekaa West encompasses around 10 hospitals and medical centers. There is only the Kherbi hospital located at a distance of 3 km away from the road Kefraya intersection - Barouk Jib Janine (L3-BW-RD01a). Yet, no hospitals and medical centers were seen near the proximity of the proposed roads during the site visits.

#### **Cultural Heritage**

The Caza of Bekaa West is rich in eco-tourism. The Caza not only hosts historical sites, natural heritage and religious sites, but also it vine yards, wineries, and famous cities such as Zahle and Ammiq attract visitors all across the country and even international tourists. The dam of the Qaraoun Lake is also a major tourist attraction. As per the Google Maps, the Kefraya Church is at a distance of 0.28 km from the road (L3-WB-01a). However, none of these sites of archeological or cultural importance were detected by the team along the roads.

## ES5. Summary of Potential Environmental and Social Impacts and Mitigation during Rehabilitation and Operation Phases

#### **Summary of Impacts and Mitigation during Rehabilitation Phase**

Potential Impact	Proposed Mitigation	
Environmental Impacts		
Air pollution from emissions of machinery, trucks or open burning activities	Use properly maintained equipment	

Potential Impact	Proposed Mitigation
Dust pollution from rehabilitation and excavation activities	Abide by a dust management plan Water the ground when extremely windy Mix material in an enclosed space Cover material when transporting
Noise pollution a result of transportation or delivery of raw materials, trucks movement, concrete mixing, drilling, construction and operation of heavy vehicle movement such as excavators  Disturbance of nearby areas and animal escape through noise and vibrations	Maintenance of vehicles and machinery Excavation and any other noisy activity only during working hours Prohibit solid waste disposal into undesignated sites
Contamination of surface water and pollution of ground water from improper disposal of wastewater from workers and of wash water coming from cleaning of machines and equipment	Install temporary structures to prevent runoff from reaching nearby water bodies Avoid working in rainy weather Connect the generated wastewater from workers to the sewage network or to polyethylene tank Discharge the pumped wastewater from the polyethylene tank into nearby operational wastewater treatment plants Prohibit the discharge of wastewater into nearby water bodies under any condition
Water pollution due to accidental spill of oils and chemicals from trucks and from transportation of chemicals and oils Improper disposal of cut volume may cause contamination of water bodies in rainy weather	Prepare and abide by a Spill Prevention & Management Plan Used oil from occasional maintenance of machinery or chemicals must be stored in an appropriate area until it's collected and disposed in a controlled disposal site Minimize soil exposure time Proper storage of raw material including chemicals and fuel and handling must be on a paved and sealed floor Regular maintenance of vehicles Minimize the use of chemicals Reuse of excavated material whenever possible Disposal of excavated material in controlled disposal site
Contamination of soil and surface water bodies from the improper disposal of solid waste generated from workers and the used materials, construction waste from excavation and drilling activities	Proper disposal of construction waste in controlled disposal site to be identified by the contractor in coordination with the relevant municipality Proper waste management practices Reuse or recycle the generated waste whenever possible Reuse of excavated material whenever possible Disposal of excavated material in controlled disposal site to be identified by the contractor in coordination with the relevant municipality Train workers on waste reduction procedures
High consumption rates of electricity, fossil fuel, etc. contributing to overconsumption and depletion of fuel	Maintenance of the generators and trucks Light in the site offices shut down during the night Construction workers must be trained and provided with awareness sheets on efficient energy use Machinery and equipment must be turned off when not in use
High consumption rates of water for construction related activities  Reduction in overall ground and surface water quality due to improper disposal of construction waste	Use water in the most efficient way and reduce wastage Regular site inspection to detect water leakages Whenever possible, use dry-cleaning instead wet cleaning Training and awareness should be raised to workers concerning water usage best practices and water conservation Proper disposal of construction waste
Depletion of natural resources due to the unsustainable extraction of borrowing material (sand,, aggregates,)	Ensure that the borrow material are extracted from legal sites Avoid agricultural lands to extract borrowing material
Socioec	onomic Impacts

Potential Impact	Proposed Mitigation
Temporary potential Labor Influx	Priority hiring to qualified local community GRM for local communities
Economic Activities and its effect on the livelihood of the shop's owners	Install overpass structures from the road to the shops Maintain a passing corridor within the alignment to grant access to nearby properties Ensure that access to small snack and coffee stations is not blocked by installing wooden boards where necessary Inform the shops' owners ahead of time about rehabilitation date and coordinate with relevant municipalities Proper installation of sign boards that are clear and understandable to the public Timely completion of the rehabilitation phase Ensure access to external GRM
Social tensions in the event of potential labor influx due to discrimination from the local community against the foreign workers  Possible unequal wage benefits between local	Conduct awareness campaigns for the local community regarding the potential of foreign workers influx Inform the local community that worker will sign code of conduct before starting the work GRM for local communities and all relevant stakeholders Ensure that all workers (locals and foreign, skilled and
and foreign workers	unskilled) shall be compensated and are contracted equally as per the scale of market price rates, have equal contractual benefits and working conditions, and have access to internal GRM
Possible recruitment of children who are under the legal age as workers on the site, especially in the case of the day laborers	Daily registrations of workers and verification of their age to prevent child labor Abide by the Labor Law Ensure the contractor is aware of the penalties that Labor Law imposes in the case of child labor Oblige the contractor to strictly abide by the Labor Law through the CDR tender documents that should include prohibition of child labor
Disruption of local community to access services due to construction activities and temporal road closures	Traffic shall be secured via alternative routes to reach relevant destinations in case the works imply the temporary closure of this road Inform the local community about the location of detours, road blockages or diversions through public announcements and proper diversion signage GRM for local communities and all relevant stakeholders
Damage of existing infrastructure	Regular coordination with relevant municipalities Conducting of trial pits
Potential occurrence of gender-based violence and sexual exploitation and abuse incidents induced by labor influx	Draft Codes of Conduct and the guidelines for a Gender Based Violence (GBV) and Violence Against Children (VAC) Action Plan Conduct training sessions for workers on Sexual Exploitation and Abuse and/or Sexual Harassment All workers should understand, and sign codes of conduct written in their native language Respond to the reported incidents of sexual abuse exploitation as a matter of priority Regular training on gender-based aspects, internal and external GRM Availability of a GRM with multiple channels to initiate a GBV complaint, which ensures confidential reporting with safe and ethical documenting of GBV cases, including Sexual Exploitation and Abuse (SEA) and Sexual Harassment (SH)
Slight increase in traffic due to the transport of construction materials or due to the material that may fall	Ensure traffic is not blocked during transportation Inform residents and place signs near the working areas Ensure communities have access to GRM

Potential Impact	Proposed Mitigation
Traffic congestion in the town due to temporal	Cover transported material
road closure	Abide by traffic regulations
Material falling from vehicles during transport	Operate well maintained vehicles
may cause traffic accidents or congestion	
Economic Activities and its effect on the	Install overpass structures from the road to the shops and
livelihood of the shop owners, the visitors of the	the recreational site entrance
recreational site and other visited places Effect	Proper installation of sign boards in culturally appropriate
of traffic on	languages and written in clear and understandable
	manner
	Timely completion of the rehabilitation phase
	Ensure access to external GRM
Community and V	Vorkers Health and Safety
Increased traffic, accidents rates and risk on	Apply Best Applicable Practices on Road Safety
pedestrians	
Accident and injuries to workers and public	Workers to wear proper safety gear (PPE)
because of rehabilitation activities	Presence of first aid kits (at least three) on the
Dust generation and noise may cause health	construction site
related problems for workers and disturbance	Inform residents and place signs near the working areas
to residents	and sensitive areas within the project area (i.e. near
	schools, medical centers, hospitals and shops)
	Secure the site and restrict access to it
	Access to hospitals should not be impeded at no time
	Proper management of trucks and heavy machinery
	entering and exiting the construction site
	Develop a site-specific Public Health and Safety Plan and
	Occupational Health and Safety
	Apply Best Applicable Practices on Road Safety

**Summary of Impacts and Mitigation during Operation Phase** 

Potential Impact	Proposed Mitigation		
Environmental Impacts			
Increased vehicular pollutant levels (CO, NOx, SOx, $PM_{10}$ ) in the area causing public health risks and other impacts on the environment.	Ensure that the road is regularly maintained to ensure good surface conditions Frequent air quality monitoring must be done along the roads area to ensure that ambient air quality parameters are within the standards		
Blockage of drainage systems and overflow of storm water transporting residues and pollutants to nearby water bodies and soils	Ensure that the drainage system is regularly maintained especially before the start of the rainy season and that solid waste is continually collected		
Noise pollution from traffic related noise pollution; vibrations from engines and tires and use of pressure horns disturbing wildlife and nearby residential areas	Installation of signs near sensitive areas to prevent people from using the pressure horns		
Depletion of natural resources (fuel) used for street lighting purposes	Install eco-friendly light fixtures for the streetlight infrastructure to reduce the consumption of non-renewable sources of energy		
Disruption of animal's movement leading to direct mortality or avoidance behavior as a result of increased traffic load in the area	Install speed limit and animal crossing signs at areas were animals cross the roads		
Community and Workers Health and Safety			
Increased traffic, accidents rates and risk on pedestrians  Apply Best Applicable Practices on Road Safety			

#### ES6. Consultation, Disclosure and GRM

A public hearing was held at the Husseiniyeh of Yohmour Village on Thursday, 9 January 2020. The purpose of the hearing was to inform the stakeholders, including the municipality representatives, local residents, and the public, about the proposed project that will rehabilitate two roads in Bekaa West Caza and their accompanying infrastructural works and to take into account their concerns and feedback. Fifty people participated in the meeting including 17 women, including over 10 women working in a local NGO dedicated for women, two women who are teachers, in addition to housewives. It is worth to mention that this NGO (Women Development Association) was invited to the public hearing session.

During the session different concerns were raised such as:

- One concern was about the width of the road that will be covered by the asphalt and if there is a possibility to reduce the acuteness of the sharp curves within the project area and what will be the thickness of the asphalt. The CDR representative and the consultant responded to the road widening comment by saying that the project will not cover the widening of the road except for special safety conditions. The consultant also ensured that land acquisition will not be considered in this project as it is a long procedure and require different documents and there is no available budget for this. As for the thickness of the asphalt, the consultant indicated that this will depend on different parameters including the condition of the base coarse and the volume of traffic.
- A mayor proposed and emphasized the importance of creating a main highway that connects the Bekaa West to the South Governorate, the Jezzine – Kfarhoune road.
   The consultant said this can be taken into consideration in the future.
- A participant mentioned to the CDR that they used to get funds that include the rehabilitation of roads with the construction of infrastructure. However, he claims that after the road rehabilitation project, new infrastructure works could be done by the municipalities and causing as a consequence the damage of the rehabilitated roads. The CDR said this must be taken into consideration by coordinating with the municipalities to identify any new infrastructure works prior to the implementation of the road rehabilitation works.
- All participants were noting that CDR and the Consultant must stress on the contractor to hire local workers. CDR the participants assured that efforts will be maximized to hire local workers.
- The mayor of Sohmor village mentioned that other roads could have a priority such as the rehabilitation of the bridge that connects Machghara to Sohmor. Moreover, another attendee mentioned that Sohmor village has a water drainage issue as it does not include a storm water drainage system. Hence, he is certain that the rehabilitation of the road will be of no purpose if this network won't be implemented. CDR responded that the project designer is taking drainage issues into consideration for all selected roads. However, it is important to note that this particular section of the road (Machghara Sohmor bridge) is not part of the selected road.
- Concerns were expressed about the sharp curve at the quarry site on the road of Yohmour, Zelleya and Qellya. The consultant assured the participants that the project will take this into consideration and that it will ensure all the required safety measures

Moreover, the women that participated in the women's session raised the following issues:

 All the women claimed that it is essential to do all the rehabilitation works during summer time as this period is safer for their children. Moreover, they insisted that this period should not take a long time. The consultant assured the participants that the project will take this into consideration and that it will ensure all the required measures.

- They mentioned that the road at the entrance of the village called Ain El Tineh is in a very bad condition and should be rehabilitated as soon as possible.
- A woman mentioned that the bad conditions of the roads have limited their movement from village to another and have limited their shopping activities from neighboring villages.
- All the woman agreed that the existing road bumps should be adequately
  implemented. They claimed that the distance between road bumps as well as their
  elevation is not reasonable at all. The Consultant mentioned that this issue will be
  relayed to the design team and will be incorporated whenever possible.
- A woman expressed her concern about the height of the side walls. She claimed that
  the road sides have various cliffs and that the walls should be of adequate height to
  prevent the fall of cars in the case of accidents and ensure safety. The consultant
  assured the participants that the project will take this into consideration and that it
  will ensure all the required safety measures
- None of the women expressed any concerns about restriction of movement during
  the construction works due to the potential influx of workers to the area. However,
  the women claimed that they will definitely cooperate with them and sell them food
  so this will contribute positively to improve the economy.
- All woman mentioned that the main problem on the project roads is the lack of lightening. This has regularly prevented them from driving along these roads especially in the sections that do not have any residential areas, hence, women are scared to drive along these obscure roads. The consultant assured the participants that this issue will be relayed to the design team and incorporated whenever feasible.
- A women mentioned that the bad conditions of the roads are mainly due to the high and regular movement of heavy trucks entering and leaving the quarrying site on the road of Yohmour, Zelleya and Qellya. The consultant stated that proper signs mentioning the restriction if truck movement on specific roads will be installed whenever possible and according to the recommendations of the design team.

As for NGOs Consultation, this ESMP has targeted them according to their position in Lebanon. They consist of two levels as follows: (1) Local: they are specific to each Caza. Local NGOs were invited to the hearing and only the Women Development Association attended. Their mission is to address different concerns and issues among the local within the Caza including social, economic, gender equality, environment, poverty, women empowerment, etc. They believe this project can have a positive impact if the associated risks, during both construction and mitigation phases, are minimized and good practices are put in place. and (2) International: They are covering the whole country and their consultation will be applied to all the ESMPs of the REP. These contacted international NGOs are ANERA and ACTED. When the crisis in Syria erupted in early 2011, numerous International NGOs responded to the humanitarian crisis and worked directly with the Syrian in Lebanon by providing aid and responding to their critical situation.

In addition, a formal grievance redress mechanism (GRM) is implemented during both the rehabilitation and operation phases. The purpose of the GRM is to ensure that all feedback and complaints received from stakeholders, customers, employees, contractor staff and the public in general are documented, considered and addressed in an acceptable and timely

manner (45 days). All the attendees of the public hearing were informed about this mechanism. The link to the GRM webpage is as follows: http://www.cdr.gov.lb/study/RoadsEmp/RoadsEmp.htm

#### **ES.7 Conclusion**

It was concluded that most of the negative impacts will occur during the rehabilitation phase. These impacts are mainly related to the disruption of nearby residents from the rehabilitation activities along with some impacts on the surrounding environment such as deterioration of soil and water quality if the generated liquid waste and solid waste were not managed properly. In addition to the negative impact on the air quality that might arise as a result of heavy rehabilitation activities especially where new pavement is proposed for the roads, there might also be a negative impact on the traffic movement. On the other hand, job opportunities will be created to the local community during the rehabilitation phase which is considered as a positive impact. However, these impacts are short in term and will diminish as soon as the project is completed. The assessed socioeconomic impacts during the operational phase were mostly positive in nature in terms of traffic and road safety and livelihood improvement within the project area. However, on the long term the proposed project will contribute to increasing vehicular pollutant levels in the area as well as traffic related noise causing public health problems and other impacts on the environment. Nevertheless, the negative environmental impacts that might arise from the rehabilitation of the proposed roads in Bekaa West Caza can be minimized and even eliminated through proper management and mitigation practices that were proposed in the report.

#### ملخص تنفيذي - موجز غير تقني

#### مقدمة

منح مجلس الانماء والاعمار، الذي يعمل كجهة منفذة بإسم مجلس الوزراء اللبناني، عقدا للشركة الإستشارية العالمية المالمية المهندسية (ACE)، الاستشاري، لإعداد خطة إدارة بيئية واجتماعية لـ "Lot 3" في اطار مشروع الطرق والعمالة في لبنان الممولة من البنك الدولي.

يهدف هذا المشروع إلى تحسين قطاع الطرق من طرق ثانوية وفرعية في عدة بلدات من كافة الأقضية اللبنانية، وخلق فرص عمل قصيرة الأجل للمجتمعات اللبنانية والسورية. يتضمن المشروع إعادة تأهيل الطرقات الممتدة في المناطق المدنية والريفية في جميع المناطق اللبنانية. يغطي المشروع طرقات مصنفة في ٢٥ قضاء في جميع أنحاء لبنان حيث يبلغ طولها الإجمالي المتوقع ٥٣٥ كيلومترا، موزعة على ست مجموعات وسينفذ المشروع على مدى خمس سنوات.

يمثل هذا التقرير خطة الإدارة البيئية والإجتماعية لقضاء البقاع الغربي، وقد أعدت الدراسة وفقا لسياسة ضمانات البنك الدولي (سياسة تشغيلية رقم ٢٠,١) (التقييم البيئي). هذا المستند يغطي ايضا جميع عناصر المشروع المقترح خلال مرحلة إعادة التأهيل والتشغيل، ويقيم الأثار البيئية والإجتماعية المحتملة من المشروع ، ويحدد التدابير اللازمة للتخفيف من الأثار السلبية وزيادة الأثر الإيجابي على البيئة والموارد الطبيعية من خلال خطة الإجراءات التخفيفية للآثار السلبية. وإضافة إلى ذلك، يتضمن العمل وضع خطة تحديد وسائل الرصد والمراقبة لضمان إمتثال المشروع للانظمة البيئية والإجتماعية. بالإضافة، عقدت جلسات المشاورة العامة وشملت مشاركة المعنيين والهتمين بالمشروع.

#### السياسات القائمة والإطار القانوني والإداري

المؤسسات الحكومية العامة المعنية بمختلف مراحل تنفيذ مشروع الطرق، فضلا عن مختلف مكوناتها المؤلفة من مجلس الإنماء والإعمار ووزارة النقل ووزارة الأشغال العامة ووزارة البيئة ووزارة العمل ووزارة الداخلية والبلديات ووزارة الزراعة ووزارة الثقافة.

يتأثر المشروع بعدد من التشريعات التي تغطي مختلف القطاعات بما في ذلك العمالة والبيئة والصحة والسلامة والسير والأثار. أهم هذه القوانين مدرجة أدناه:

- •قانون العمل / ١٩٤٦: قانون العمل اللبناني
- •القانون رقم ٢٠٠١/٣٣٥: عملاً باتفاقية منظمة العمل الدولية رقم ١٢٨
- •المرسوم ٢٠١٢/٨٩٨٧ حظر تشغيل القاصرين تحت سن ١٨ سنة في العمل الذي قد يضر بصحتهم أو سلامتهم أو أخلاقهم
  - •المرسوم ٢٠١٦/٣٧٩١ بشأن الحد الأدنى للأجور
  - •القانون ٢٠٠٢/٤٤٤ القانون الإطاري لحماية البيئة
  - •المرسوم ٢٠٠٢/٨٨٠٣ وتعديلاته: تنظيم نشاط المحاجر وإجراءات التأهيل والترخيص
- •المرسوم ٢٠٠٨/١١٨٠٢ الوقاية المهنية والسلامة والصحة في جميع الشركات الخاضعة لقانون العمل
  - •القانون ١٩٣٣/١٦٦ المعدل بالقانون ٣٧ لعام ٢٠٠٨: قانون الأثار
    - •المرسوم بقانون ١١٨ لسنة ١٩٧٧ بشأن قانون البلديات
      - القانون ٢٠١٢/٢٤٣: قانون السير الجديد
      - المرسوم التشريعي ٢٩٤٣/٣٤٠: قانون العقوبات

سياسات و قوانين البنك الدولي: السياسة التنفيذية رقم ٤,٠١ بشأن التقييم البيئي، يصنف المشروع المقترح في إطار الفئة "B" و السياسة التنفيذية رقم ٤,١٢ بشأن إعادة التوطين الجبري (غير أن المشروع لن يشمل حيازة الأراضي أو إعادة التوطين) بالإضافة إلى سياسة أجتماعات الحلقه التشاوريه و عرض النتائج بموجب السياسة التنفيذية رقم ٤,٠١.

تحكم سياسة البنك الدولي سهولة وصول الجمهور إلى المعلومات التي بحوزته. يسمح البنك الدولي بالوصول إلى أي معلومات في حوزته ليست مدرجة في قائمة الاستثناءات..

وبالإضافة إلى ذلك، لقد تم عرض في هذا المستند بعض الإتفاقيات والمعاهدات الدولية ذات صلة بالمشروع وهي كما يلي: إتفاقية الأمم المتحدة المتعلقة بإطار العمل بشأن تغير المناخ، واتفاقية التنوع البيولوجي واتفاقيات العمل الدولية.

#### وصف المشروع المقترح

يقع المشروع المقترح في قضاء البقاع الغربي في محافظة البقاع. يبلغ مجموع الطرق المقترحة والتي سيتم إعادة تأهيلها في إطار هذا المشروع طرقان يبلغ طولهما الإجمالي ١٠،٨٤٠ متر. جميع الطرق موجودة سابقا وتتطلب إعادة تأهيل لمختلف مكوناتها بما في ذلك من الطبقات الإسفلتية والاساس، الأرصفة، عبارات لتصريف مياه الأمطار و شبكات إنارة. ولقد اختيرت الطرقات من خلال إجتماع مجلس الوزراء رقم ٣٢ بتاريخ ٢٠١٩/٦/٢٧ لم يتم إستملاك أراضي أثناء تصميم أي طريق ضمن المشروع.

يتضمن المشروع المقترح إعادة تأهيل طرق موجودة سابقا في قضاء البقاع الغربي. وتختلف أنشطة إعادة التأهيل بالنسبة لكل طريق حسب ظروف الطبقات الإسفلتية والاساس و تصنيف الطرق التي حددها الإستشاري.

بهدف تحديد أنشطة إعادة التأهيل المناسبة، من المهم در اسة حالة الطبقات الإسفلتية والاساس. وتتألف أنشطة إعادة تأهيل الطرق: صيانة أو غشاء الطبقات الإسفلتية القائم أو إزالة الطبقات الإسفلتية المتدهورة بالكامل واعادة انشاءها من جديد.

ويتضمن المشروع المقترح أيضا أنشطة أخرى إلى جانب أعمال إعادة التأهيل. وتتألف هذه الأنشطة من:

- تأمين/تأهيل أقنية، عبارات لتصريف مياه الأمطار
  - تأمين/تأهيل جدران دعم إستنادية
  - تأمين/تأهيل حواجز سلامة جانبية
    - تخطيط الطرقات
  - تأمین/تأهیل إشارات سیر و إشارات تحذیر
    - تأهيل أرصفة
    - تأهيل شيكات انارة
    - نقل المرافق الموجودة حسب الحاجة

تمتد مدة المشروع على فترة ١٨ شهرًا بالإضافة إلى مدة عام واحد لفترة الصيانة. من المفترض أن يتراوح العدد التقديري الإجمالي للعمال بين ١٥٠ و ٢٥٠.

#### الوضع البيئي والاجتماعي الحالي

#### التضاريس والجيولوجيا والهيدر وجيولوجيا

يقع قضاء البقاع الغربي في محافظة البقاع على بعد ٤,٤٠ كلم من العاصمة بيروت. وتقع قرى منطقة المشروع ضمن ارتفاع يتراوح بين ٨٥٢ مترا و ١،٠٣٦ مترا فوق مستوى سطح البحر (s.a.l). ينتمي التكوين الجيولوجي الرئيسي داخل منطقة الدراسة إلى ما يلي: Abeih Formation (C2a), Chouf. (لمياه الموجودة داخل (Sandstone (C1), Eocene (E2), and Pleistocene (Q) منطقة المشروع، فقد وُجد عدّة سواقي لا سيما على طريق تقاطع كفرايا المقترح - طريق باروك وجب جنين منطقة المشروع، فقد وُجد عدّة سواقي لا سيما على طريق تقاطع كفرايا المقترح الخرائط الهيدرولوجية التقرير الخرائط الهيدرولوجية التي تمثل هذه المصادر.

#### المناخ والارصاد الجوية

تقع قرية زلايا في منطقة البقاع الغربي قرب طريق L3-BW-RDO6b حيث يبلغ متوسط درجة الحرارة السنوية 13,7 درجة مئوية، ويبلغ متوسط معدل هطول الأمطار السنوي ١٦,٢ ملم. ووُضعت البيانات التاريخية للمناخ (١٩٨٢) لمنطقة البقاع الغربي في رسم بياني مناخي وكذلك البيانات (درجة الحرارة والهطول وسرعة الرياح واتجاه الرياح) التي تم الحصول عليها من أقرب محطة أرصاد جوية تابعة لمصلحة الأبحاث العلمية الزراعية (LARI).

#### جودة الهواء والضوضاء

أما بالنسبة لمستوى الضوضاء في المنطقة فقد تبين أن متوسط مستوى الضوضاء في الموقع (المنطقة الهادئة) ضمن المعايير الوطنية لمستوى الضوضاء في المناطق السكنية غير أن متوسط مستوى الضوضاء في الموقع ٢ (المنطقة السكنية) تخطّى المعايير الوطنية لمستوى الضوضاء في المناطق السكنية

#### غطاء الأرض

تعتبر أراضي البقاع الغربي أراضي صالحة للزراعة نظرًا لخصوبة تربتها. قام فريق المشروع بزيارة ميدانية إلى جميع طرق المشروع في منطقة البقاع الغربي من أجل جمع المعلومات عن المعالم البيئية على طول الطرق. وتم رصد خلال الزيارة أنواع مختلفة من الأشجار والمناطق ذات الغطاء النباتي القليل على طول الطرق، بالإضافة إلى المناطق الزراعية والأشجار المزروعة. يمثل الجدول التالي التصنيف البصري لاستخدام الأراضي استنادا إلى خرائط جوجل.

غطاء الأرض	البلدية
ذات كثافة سكانية معتدلة ــ وجود أراضي زراعية	كفريا
دات كثافة سكانية مرتفعة - وجود مساحات زراعية شاسعة -تدريجيا يصبح الطريق مزدحما	يحمر
بدرجة متوسطة لكن محاطة بالنباتات والأشجار والمناطق الزراعية	
وجود منازل متناثرة -وجود أشجار ونباتات متناثرة	قلايا

#### البيئة البيولوجية والمناطق الحساسة إيكولوجيا

تعرف محافظة البقاع بأرضها الخصبة والزراعية الشاسعة. وهي واحدة من أكبر المناطق الزراعية في لبنان. ولديها كروم العنب وحقو لالخضروات وبساتين الفواكه. وتم رصد بعض الأشجار على طول تقاطع كفرايا المقترح - باروك جب جنين (L3-BW-RD01a) / (L3-BW-RD01a) مثل أشجار الصنوبر، أشجار الزيتون، وأشجار الكينا. كما تستخدم الأراضي في البقاع الغربي لأنشطة إنتاج المواشي، لأنها منطقة مهمة للمصانع المنتجة للألبان.

ويضم البقاع الغربي منطقة حيما كفرزبد والتي تقع على بعد ٢٦,٣ كيلومترا من الطريق -L3-WB الذي يمر عبر كفرايا .

كما يوجد موارد مياه وفيرة تشمل أكبر سد في البلاد والأراضي الرطبة مثل نهر الليطاني وبحيرة قرعون ومستنقعات عميق. وتعمل هذه المناطق على تعزيز السياحة البيئية في المنطقة ومع ذلك، لم يلاحظ أي من هذه المناطق الحساسة إيكولوجيا خلال زيارات الموقع لمشاريع الطرق المقترحة.

#### الديموغرافيا

يبلغ عدد سكان البقاع الغربي بمن فيهم اللاجئين السوريون والفلسطينيون ١٢٩,٥٤٠ نسمة , يمثلون ٢٥ في المائة من سكان محافظة البقاع البالغ عددهم ١٩٦,٦٠٥ نسمة . ويبلغ متوسط حجم الأسرة ٢,١ مقارنة بالمتوسط الإجمالي لحجم الأسرة البالغ ٢,٨ فردا. يذكر أن نسبة الفقر في البقاع الغربي هو ٢٠ في المائة في حين أن المتوسط الوطني هو ٢٧ في المائة ويقدر معدل البطالة في البقاع الغربي ١٢,٣ في المائة، أي أكثر من المعدل الوطني البالغ ١١,٤ في المائة المائة ويقدر معدل البطالة في البقاع الغربي ١٢,٣ في المائة، أي أكثر من المعدل الوطني البالغ ١١,٤ في المائة أو عير ها. والأشخاص ذوي الحاجات الخاصة، فلا يوجد معلومات متاحة من المصادر الوطنية أو الأمم المتحدة أو غير ها. أما كبار السن (كبار السن فوق ٦٠ سنة) فهم يشكلون ١٠٤٪ من إجمالي السكان في القضاء مقارنة بالمتوسط الوطني البالغ ١١٪. ويبلغ عدد اللاجئين السوريين ٢٠٨٠، الاجئا يقع ٢٨٦ منهم فقط داخل القرى الرئيسية التي تمر بها الطرق المقترحة اما بالنسبة للمستوطنات غير الرسمية ، فهناك ٢٠١ مستوطنات غير رسمية في البقاع الغربي ولم يلاحظ أي منها خلال زيارة الموقع . ولا توجد مخيمات فلسطينية في البقاع الغربي .

#### الانشطة الاقتصادية و البنية التحتية

تعرف محافظة البقاع بأرضها الخصبة والزراعية الشاسعة وهي واحدة من أكبر المناطق الزراعية في لبنان. ولديها كروم عنب وحقولخضار وبساتين فواكه. ويمارس حوالى ٦٠ في المائة من العمال الزراعيين انشطة زراعية في المنطقة. ويستخدم أكثر من ٩٠ في المائة من الأراضي الزراعية لإنتاج الزيتون والزبيب والبذور والفواكه. كما يوجد في البقاع الغربي ٢٣ شركة صناعية ويعتبر إنتاج الأغذية الزراعية والأثاث من أكثر الأنشطة الاقتصادية شيوعا إلى جانب عدد قليل من الصناعات المعدنية والكيميائية. وتم لاحظ القضاء زيادة في عدد مصانع الألبان والخمر. وخلال زيارة الموقع، سجلت مختلف الميزات على طول طريق المشروع وقد ورد وصفها كلها في التقرير.

وقد شوهد خلال زيارة الموقع خطوط الكهرباء وإنارة الشوارع على طول الطرق. يوجد في المنطقة أيضا شبكات تزويد المياه و شبكات الصرف الصحى.

#### قطاع التعليم

يوجد في قضاء البقاع الغربي جامعتان، واحدة حكومية والثانية خاصة. وتقدم كل من الجامعتين تخصصات في مجال الأعمال والعلوم، حيث يتخرج ٥٠ في المائة من الطلاب في مجالات الأعمال والهندسة. وبلغ العدد الإجمالي للطلبة الجامعيين في العام (٢٠١٥-٢٠١٦) ٢٩٢ طالبا . هذا وتم رصد في محافظة البقاع عددا من المدارس الحكومية والخاصة. وبالإضافة إلى ذلك، تعاني المدارس الحالية من الافتقار إلى القدرات وعدم توفر البرامج والمناهج الجديدة، ولا سيما في مجال المعلوماتية والتكنولوجيا والفنون وخلال زياراة الموقع، لم تكن هناك مؤسسات تعليمية على مقربة من الطرق.

#### قطاع الرعاية الصحية

يضم قضاء البقاع الغربي نحو ١٠ مستشفيات ومراكز طبية. ولا يوجد سوى مستشفى الخربي الواقع على بعد ٣ كيلومترات من تقاطع كفرايا - باروك جب جنينL3-BW-RD01a . ومع ذلك، لم تحدد أي مستشفيات أو مراكز طبية بالقرب من الطرق المقترحة خلال زيارة الموقع.

#### التراث الثقافي

يعتبر قضاء البقاع الغربي غني بالسياحة البيئية والمواقع التاريخية والدينية والتراث الطبيعي، كما يوجد أيضا بعض المدن الشهيرة مثل زحلة وعميق التي تجذب الزوار في جميع أنحاء البلاد. ويعد سد بحيرة القرعون أيضا من أهم المعالم السياحية. ووفقا لخرائط جوجل، تقع كنيسة كفرايا على بعد ٢٨٠٠ كيلومتر من الطريق L3-WB-RD01aغير أن الفريق لم يكتشف أيا من هذه المواقع ذات الأهمية الأثرية أو الثقافية على طول الطرق.

# موجز الآثار البيئية والاجتماعية المحتملة والتدابير التخفيفية خلال مرحلتي إعادة التأهيل والتشغيل ملخص للآثار البيئية والاجتماعية والاقتصادية المحتملة والتدابير التخفيفية خلال مرحلة إعادة التأهيل:

التدابير التخفيفية	الآثار
البينية	
استخدام معدات خاضعة لصيانة بشكل صحيح	تلوث الهواء الناجم عن انبعاثات الألات أو الشاحنات
الالتزام بخطة إدارة الغبار	
1 2 2 2 2 2 2 2 2 2 2 2 2 2 2 2 2 2 2 2	تلوث الغبار الناجم عن أنشطة إعادة التأهيل والحفر
مزَّج المواد في أمكان معلقة	
تغطية المواد عند النقل	
صيانة المركبات والألات	تلوث الضوضاء الناجم عن نقل أو المواد الخام
حصر الحفر وأي نشاط ضوضائي خلال ساعات العمل فقط	وحركة الشاحنات والحفر وتشغيل المركبات الثقيلة
حظر التخلص من النفايات الصلبة في مواقع غير مخصصة	مثل الحفارات
	انز عاج الحيوانات والسكان في المنطقة المجاورة من
	الضوضاء والارتجاجات
تركيب هياكل مؤقتة لمنع الجريان السطحي للمياه من الوصول إلى	·
	من مياه الصرف الصحي من العمال والمياه القادمة
تجنب العمل في الطقس الممطر	
شبك مياه الصرف الناتجة عن العمال بشبكة الصرف الصحي أو	
بخزان البولي إيثيلين	
تصريف مياه الصرف الصحي المضخ من خزان البولي إيثيلين	
إلى محطات معالجة مياه الصرف الصحي القريبة	
منع تصريف مياه الصرف الصحي الى المياه السطحية القريبة	
تحت أي ظرف	
· · · · · · · · · · · · · · · · · · ·	تلوث المياه بسبب انسكاب الزيوت والمواد الكيميائية
تخزين الزيوت المستعملة والناتجة عن صيانة الآلات أو المواد	
الكيميائية في منطقة مناسبة حتى يتم جمعها والتخلص منها في ت ١٠٠١ ت	
موقع خاضع للرقابة تتال قت الترين الترية	,
تقليل وقت التعرض للتربة دون تغذين المداد الغارسا في ذاك المداد الكدرائية بالمقد عا	المياه في الطقس الممطر
يجب تخزين المواد الخام بما في ذلك المواد الكيميائية والوقود على ا أرضية معبدة ومغلقة	
ارتصية معيده ومعطة الصيانة الدورية للمركبات	
التقليل من استخدام المواد الكيميائية	
العدي من المصدام المواد المحفورة كلما أمكن ذلك	
التخلص من المواد المحفورة في المكبات الخاضعة للرقابة	
التخلص السليم من مخلفات البناء في المكبات الخاضعة للرقابة	
وتحديدها من قبل المقاول بالتنسيق مع البلدية المعنية	
	والمواد المستعملة، ومخلفات البناء الناجمة عن أعمال
أعادة استخدام أوإعادة تدوير النفايات الناتجة كلما أمكن ذلك	الحفر
أعادة استخدام المواد المحقورة كلما أمكن ذلك	g
التخلص من المواد المحفورة في المكبات الخاضعة للرقابة	
و تحديدها من قبل المقاول بالتنسبق مع البلدية المعنية	
تدريب العمال على إجراءات تخفيف النفايات	ارتفاع معدلات إستهلاك الكهرباء مما يسهم في زيادة
صيانة المولدات والشاحنات	إرتفاع معدلات إستهلاك الكهرباء مما يسهم في زيادة
اطفاء الأصواء في مكانب الموقع انناء الليل	إستهلاك الوقود واستنفاده
تدريب عمال البناء وتزويدهم بأوراق التوعية حول الاستخدام	
الفعال للطاقة	
إيقاف تشغيل الألات والمعدات عند عدم استخدامها	

التدابير التخفيفية	الآثار
استخدام المياه بأكثر الطرق كفاءة والتقليل من هدرها	إرتفاع معدلات إستهلاك المياه في الأنشطة المتصلة
فحص الموقع بانتظام للكشف عن أي تسرب للمياه	ياعادة التأهيل
استخدم التنظيف الجاف بدلاً من التنظيف الرطب كلما أمكن	
ينبغي رفع مستوى التدريب والتوعية للعاملين بشأن أفضل	,
الممارسات لاستخدام المياه والحفاظ عليها	
التخلص السليم من مخلفات البناء تأكد من استخراج مواد الخام من المواقع القانونية	إستخراج مواد الخام واستنفاد الموارد الطبيعية
تحد من الشعراع مواد الحام من المواتع الحاولية تجنب الأراضي الزراعية لاستخراج مواد الخام	
مادی و اجتماعی	
إعطاء أولوية التوظيف الى المجتمع المحلي المؤهل	
ألية مراجعة الشكاوي (GRM) للمجتمعات المحلية	
تركيب هياكل مؤقتة من الطريق إلى المحلات التجارية	
الاحتفظ بممر ضمن حدود الطريق لمنح الوصول إلى المحلات	
التجارية القريبة	
تأكد من عدم حظر الوصول إلى المتاجر الصغيرة من خلال	
تركيب ألواح خشبية كما تستلزم الحاجة	
إبلاغ أصحاب المحلات مسبقًا عن موعد إعادة التأهيل والتنسيق	
مع البلديات ذات الصلة	
تركيب لوحات الإشارات بشكل صحيح الانتمام من معاملة المادة التأميل في المقت المناسب	
الانتهاء من مرحلة إعادة التأهيل في الوقت المناسب تنظيم حملات توعوية للمجتمع المحلي بشأن احتمال تدفق العمال	
للعيم حمرت توعويد تمجيم المحتي بسال الحتمال تنقق العمال الأجانب	
البلاغ المجتمع المحلي أن العامل سيوقع على على شروط قواعد	ا الماليور على الماليور
. ع	
آلية مراجعة الشكاوي (GRM) للمجتمعات المحلية وجميع	
أصحاب المصلحة المعنبين	
التأكد أن جميع العمال (السكان المحليين والأجانب ، ذوي	
المهارات أولا) متعاقد معهم على قدم المساواة وفقًا لجدول أسعار	
السوق، ولديهم مزايا تعاقدية وطروف عمل متساوية، وإمكانية	-
التأكد من الوصول إلى آلية مراجعة الشكاوي (GRM)	_
التسجيلات اليومية للعمال والتحقق من سنهم لمنع عمل الأطفال	
الالتزام بقانون العمل	=
الناكد من أن المقاول على علم بالعقوبات التي يفرضها قانون العمل	
في حال عمل الأطفال	
الزام المقاول بالتقيد الصارم بقانون العمل من خلال وثائق المنات ترازل تراسل الإدراس الأحمال الترسيس أنست	
المناقصة التابعة لمجلس الإنماء والإعمار التي يجب أن تتضمن حظر عمل الأطفال	
معرض المرابعة المرور عبر طرق بديلة للوصول إلى الوجهات ذات	
الصلة في حال استدعت أعمال التأهيل لإغلاق مؤقت لهذا الطريق	
إبلاغ المجتمع المحلي عن موقع الطرق المقفلة أو التحويلات من	3 33 3 73
خلال الإعلانات العامة ولافتات التحويل المناسبة	
آلية مراجعة الشكاوي (GRM) للمجتمعات المحلية وجميع	
أصحاب المصلحة المعنيين	
التنسيق المنتظم مع البلديات المعنية	
إجراء حفر تجريبية	
مسودة مدونات السلوك والمبادئ التوجيهية لخطة عمل للعنف القائم	احتمال وقوع حوادث عنف قائم على النوع
على النوع الاجتماعي (GBV) والعنف ضد الأطفال (VAC)	الاجتماعي واعتداء واستغلال جنسي بسبب تدفق اليد العاملة
عقد دورات تدريبية للعاملين حول الاستغلال والاعتداء الجنسي و / أو التحرش الجنسي	
او التحريل الجنسي على جميع العمال التوقيع على مدونات قواعد السلوك المكتوبة	
على جميع المعدن التوليع على الدولات تواحد التسوف المعتوب. بلغتهم الأم	
الرد على حوادث الاستغلال الجنسي المبلغ عنها و اعطائها الأولوية	
3,5,5,5,5,5,5,5,5,5,5,5,5,5,5,5,5,5,5,5	

التدابير التخفيفية	الآثار
تدريبات منتظمة على الجوانب القائمة على نوع الجنس وآلية	
مر اجعة الشكاوي (GRM) داخلية وخارجية	
تأكد من توفر آلية مراجعة الشكاوي (GRM) مع قنوات متعددة لبدء	
شكوى تتعلق بالعنف المبنى على النوع الاجتماعي (GBV) ، والتي	
تضمن إعداد تقارير سرية مع توثيق آمن وأخلاقي لحالات العنف العنف	
المبني على النوع الاجتماعي ، بما في ذلك الاستغلال والاعتداء	
الجنسبين (SEA) والتحرش الجنسي (SH	
التأكد من عدم حظر حركة المرور أثناء النقل	إزدحام المرور في المناطق المعنية بسبب نقل مواد
إعلام السكان ووضع لافتات بالقرب من مناطق العمل	البناء والمواد التي قد تسقط أو بسبب الإغلاق المؤقت
ضمان وصول المجتمعات إلى آلية مراجعة الشكاوي (GRM)	
تغطية المواد المنقولة	
الالتزام بقواعد المرور	,
تشغيل المركبات التي تتم صيانتها جيدًا	
	المركبات أثناء النقل
تركيب هياكل مؤقتة من الطريق إلى المحلات التجارية ومدخل	
المواقع الترفيهية	
تركيب لوحات الإشارات بشكل صحيح و باللغات المناسبة	
الو اضحة و المفهومة للمجتمع الانتهاء من مرحلة إعادة التأهيل في الوقت المناسب	
<del></del>	
التأكد من الوصول إلى آلية مراجعة الشكاوى (GRM) لامة المهنية والمجتمعية	
عرمه المهلية والمجتمعية تطبيق أفضل الممار سات المطبقة على السلامة على الطرق	Ÿ
تطبيق اعضل الممارسات المطبعة على السادمة على الطرق	رياده خرجه المرور ومعدلات الحوالت والمحاطر على المشاة
على العمال ارتداء معدات الحماية الشخصية (PPE) المناسبة	
و ود عدة الإسعافات الأولية (ثلاثة على الأقل) في موقع البناء	
وبود عده المسكان ووضع الافتات بالقرب من مناطق العمل والمناطق	
الحساسة ضمن طرق المشروع (بالقرب من المدارس، المراكز	
الصحيّة، المستشفيات والمحلات التجارية)	
ضمانة عدم الوصول الى موقع المشروع	
لا ينبغي إعاقة الوصول إلى المستشفيات في أي وقت	
الإدارة السليمة للشاحنات والأليات الثقيلة التي تدخل وتخرج من	
موقع البناء	
وضع خطة للصحة العامة والسلامة الخاصة بالموقع والصحة	
والسلامة المهنية	
تطبيق أفضل الممارسات المطبقة على السلامة على الطرق	

## ملخص للآثار البيئية والاجتماعية و الاقتصادية المحتملة والتدابير التخفيفية خلال مرحلة التشغي<u>ل:</u>

التدابير التخفيفية	الآثار
البيئي	
تأكد من صيانة الطريق بانتظام لضمان ظروف سطح جيدة	زيادة مستويات تلوث الهواء في المنطقة مما يسبب
إجراء مراقبة متكررة لجودة الهواء على طول منطقة الطرق	مخاطر صحية عامة وآثار أخرى على البيئة
للتأكد أن جودة الهواء المحيط ضمن المعايير	
التأكد من أن صيانة نظام الصرف بانتظام خاصة قبل بداية	انسداد شبكات الصرف وتدفق مياه الأمطار الناقلة
موسم الأمطار وأن النفايات الصلبة تجمع باستمرار	للملوثات إلى المسطحات المائية والتربة المجاورة
تركيب لافتات بالقرب من المناطق الحساسة لمنع الناس من	تلوث الضوضاء الناجم عن حركة المركبات
استخدام أبواق السيارات	وارتجاجاتها واستخدام الأبواق التي تزعج السكان
	في المناطق السكنية القريبة والحياة البرية
تركيب إضاءة صديقة للبيئة لإضاءة الشوارع لتقليل استهلاك	استنفاد الموارد الطبيعية (الوقود) المستخدمة
مصادر الطاقة غير المتجددة	لإضاءة الشوارع

التدابير التخفيفية	الآثار			
وضع علامات تحديد السرعة وعلامات عبور الحيوانات في المناطق حيث تعبر الطرق	تعطيل حركة الحيوانات مما يؤدي إلى الموت المباشر أو تجنبها بسبب زيادة حركة مرور المركبات في المنطقة			
المناطق حيث تعبر الطرق	المباشر أو تجنبها بسبب زيادة حركة مرور			
	المركبات في المنطقة			
الصحة والسلامة المهنية والمجتمعية				
تطبيق أفضل الممارسات المطبقة على السلامة على الطرق	زيادة حركة المرور ومعدلات الحوادث والمخاطر			
	على المشاة			

#### اجتماعات الحلقة التشاورية وعرض النتائج

عقدت جلسة مشاركة عامة في حسينية بلدة يحمر يوم الخميس، ٩ كانون الثاني/يناير ٢٠٠٠. وكان الغرض من هذه الجلسة اهو إبلاغ أصحاب المصلحة (بما في ذلك ممثلين البلدية، السكان المحليين و هيئات القطاع العام داخل منطقة المشروع منطقة المشروع)، بالمشروع المقترح لإعادة تأهيل طريقان في قضاء البقاع الغربي وما يصاحبها من أعمال اخرى، ومراعاة ملاحظاتهم. وشارك في الاجتماع ٥٠ شخصا، منهم ١٧ سيدة، عشرة منهن يعملن في منظمات غير حكومية للنساء، امرأتان هما معلمتان والاخريات هي ربات منزل. خلال الجلسة، أثار الحضور مخاوف مختلف منها.

- كانت أحد المخاوف حول عرض الطريق الذي سيتم تغطيته بالإسفلت وإذا كان هناك إمكانية لتقليل حدة المنحنيات الحادة داخل منطقة المشروع وما هو سمك الأسفلت. ورد ممثل مجلس الإنماء والإعمار والاستشاري على تعليق توسيع الطريق بالقول إن المشروع لن يغطي توسيع الطريق باستثناء ظروف السلامة الخاصة. كما أكد المستشار على أنه لن يتم النظر في حيازة الأراضي في هذا المشروع لأنه إجراء طويل ويتطلب وثائق مختلفة وليس هناك ميزانية متاحة لذلك. أما بالنسبة لسمك الأسفلت، فقد أوضح المستشار أن ذلك سيعتمد على معايير مختلفة بما في ذلك حالة الخشنة الأساسية وحجم حركة المرور.
- اقترح رئيس البلدية وأكد على أهمية إنشاء طريق سريع يربط البقاع الغربي بمحافظة الجنوب طريق جزين كفرحون. قال مندوب المجلس أن هذا يمكن أن يؤخذ في الاعتبار في المستقبل.
- ذكر أحد المشاركين لمجلس الإنماء والإعمار أنهم كانوا يحصلون على موارد مالية تشمل إعادة تأهيل الطرق مع بناء البنية التحتية. ومع ذلك ، يدعي أنه بعد مشروع إعادة تأهيل الطرق ، يمكن للبلديات أن تقوم بأعمال البنية التحتية الجديدة مما يتسبب في أضرار الطرق التي تم إصلاحها. أجاب المجلس إنه يجب أخذ ذلك في الاعتبار بالتنسيق مع البلديات لتحديد أي أعمال بنية تحتية جديدة قبل تنفيذ أعمال إعادة تأهيل الطرق.
  - أشار جميع المشاركين إلى أن مجلس الإنماء والإعمار والاستشاري يجب أن يشددا على المقاول لتوظيف عمال محليين. وأكد مندوب المجلس أنه سيتم مضاعفة الجهود لتوظيف عمال محليين.
- ذكر مختار قرية سحمر أن الطرق الأخرى يمكن أن يكون لها أولوية مثل إعادة تأهيل الجسر الذي يربط مشغرة بسحمر. علاوة على ذلك ، ذكر أحد الحضور أن قرية سحمر تعاني من مشكلة تصريف المياه لأنها لا تشمل نظام تصريف مياه الأمطار. ومن ثم ، فهو يؤكد أن إعادة تأهيل الطريق لن يكون لها أي غرض إذا لم يتم تنفيذ هذه الشبكة. وقال مندوب المجلس أن هذا يجب أن يؤخذ في الاعتبار خلال مرحلة إعادة التأهيل.
- تم الإعراب عن مخاوف بشأن الانحناء الحاد في موقع المحجر على طريق يحمر وزلية وقليلة. وأكد مندوب المجلس أن المشروع سيأخذ ذلك في الاعتبار وأنه سيضمن جميع تدابير السلامة المطلوبة

#### بالاضافة، ذكرت النساء اللواتي شاركن في جلسة مشاركة المرأة التالي:

- أنه من الضروري القيام بجميع أعمال إعادة التأهيل خلال فصل الصيف حيث أن هذه الفترة أكثر أمانًا لأطفالهن. علاوة على ذلك ، أصروا على ألا تستغرق هذه الفترة وقتًا طويلاً. وأكد المستشار للمشاركين أن المشروع سيأخذ ذلك في الاعتبار وأنه سيضمن جميع الإجراءات المطلوبة
- أن الطريق عند مدخل قرية عين التينة في حالة سيئة للغاية ويجب إعادة تأهيله في أقرب وقت ممكن.
- أن الظروف السيئة للطرق حدت من تحركها من قرية إلى أخرى وحدت من أنشطة التسوق من القرى المحاورة.
  - ضرورة تنفيذ المطبات الموجودة بشكل ملائم. وزعموا أن المسافة بين المطبات وكذلك ارتفاعها ليست معقولة على الإطلاق.

- أعربت امرأة عن قلقها من ارتفاع الجدران الجانبية. وزعمت أن جوانب الطريق بها منحدرات مختلفة وأن الجدران يجب أن تكون ذات ارتفاع مناسب لمنع سقوط السيارات في حالة الحوادث وضمان السلامة. وأكد المستشار للمشاركين أن المشروع سيأخذ ذلك في الاعتبار وأنه سيضمن جميع تدابير السلامة المطلوبة
  - لم تعرب أي من النساء عن أي مخاوف بشأن تقييد الحركة أثناء أعمال البناء بسبب احتمال تدفق العمال إلى المنطقة. ومع ذلك ، زعمت النساء أنهن بالتأكيد سيتعاونن معهن ويبيعن لهن الطعام حتى يساهم ذلك بشكل إيجابي في تحسين الاقتصاد.
  - أن المشكلة الرئيسية في طرق المشروع هي نقص الإضاءة. وقد منعهم ذلك بانتظام من القيادة على هذه الطرق خاصة في الأقسام التي لا تحتوي على أي مناطق سكنية ، وبالتالي ، تخشى النساء من القيادة على هذه الطرق الغامضة. وأكد المستشار للمشاركين أنه سيتم نقل هذه المشكلة إلى فريق التصميم وإدراجها كلما كان ذلك ممكنًا
- أن الظروف السيئة للطرق ترجع بشكل رئيسي إلى الحركة الشديدة والمنتظمة للشاحنات الثقيلة التي تدخل وتخرج من موقع المحجر على طريق يحمر وزلية وقليلة. وأوضح الاستشاري أنه سيتم تثبيت اللافتات المناسبة التي تشير إلى قيود حركة الشاحنات على طرق معينة كلما أمكن ذلك ووفقًا لتوصيات فريق التصميم.

تمت المشاورات مع المنظمات غير الحكومية في هذه الخطة الإدارية البيئية والاجتماعية وفقًا لموقعها في لبنان وتمثل هذه المنظمات مستويين (١) المحلية: وهي مخصصة لكل قضاء و لقد دعيت المنظمات غير الحكومية المحلية إلى جلسة الاستماع، وحضر ها فقط" Women Development Association" وتتمثل مهمتهم في معالجة مختلف القضايا في المجتمع المحلي، بما في ذلك المسائل الاجتماعية والاقتصادية والمساواة بين الجنسين والبيئة والفقر وتمكين المرأة و يعتقدون أن هذا المشروع يمكن أن يكون له تأثير إيجابي إذا تم تقليل المخاطر المصاحبة ، خلال كل من مرحلتي البناء والتخفيف ، ووضع الممارسات الجيدة موضع التنفيذ و (٢) الدولية: وهي تغطي كل البلد وستطبق المشاورة معها على جميع الدراسات البيئية لمشاريع الطرق والعمالة في البنان. يجدر الذكر الى انه عندما اندلعت الأزمة في سوريا في مطلع عام ٢٠١١، إستجابت العديد من المنظمات الدولية غير الحكومية للأزمة الإنسانية وعملت بشكل مباشر مع السوريين في لبنان من خلال تقديم المساعدات والاستجابة لأوضاعهم الحرجة.

وبالإضافة إلى ذلك، نُفذّت آلية مراجعة الشكاوى (GRM) خلال مرحلتي اعادة التأهيل والتشغيل. والغرض من هذا هو ضمان توثيق جميع الملاحظات والشكاوى الواردة من المعنيين والزبائن والمقاول والموظفين وللعامة، والنظر فيها ومعالجتها بطريقة مقبولة وفي الوقت المناسب (٤٥ يوم). بالاضافة، لقد تمّ إبلاغ جميع الحاضرين خلال جلسة المشاركة العامة بهذه الألية. الرابط خميع الحاضرين في جلسة المشاركة العامة بهذه الألية. الرابط http://www.cdr.gov.lb/study/RoadsEmp/RoadsEmp.htm: GRM

#### الخلاصة

معظم الآثار السلبية للمشروع يتوقع أن تحدث خلال مرحلة إعادة التأهيل. هذه الآثار تتعلق بإز عاج السكان القريبين من أنشطة إعادة التأهيل إلى جانب بعض الآثار على البيئة المحيطة، مثل تدهورنوعية التربة و المياه إذا لم تتم إدارة النفايات السائلة والنفايات الصلبة بشكل سليم. اضافة إلى ذلك فهناك أثر سلبي على نوعية الهواء نتيجة أعمال اعادة التأهيل خاصة عند إزالة الطبقات الإسفلتية المتدهور بالكامل و اعادة انشاءها من جديد و قد يكون هناك أيضًا تأثير سلبي على حركة المرور. ومن ناحية أخرى سيتم توفير فرص العمل للمجتمع المحلى خلال مرحلة اعادة التأهيل التي تعتبر اثرا ايجابيا. و لكن تعتبر هذه الآثار قصيرة الأمد وستتقلص بمجرد انهاء المشروع. اما الآثار الاجتماعية والإقتصادية التي تم تقييمها خلال مرحلة التشغيل فهي إيجابية في معظمها من حيث تحسين حركة المرور والسلامة العامة على الطرقات وتحسين الاحوال الاقتصادية في منطقة المشروع. لكن المشروع المقترح سيسهم على المدى الطويل في زيادة مستويات ملوثات االهواء في المنطقة فضلا عن الضوضاء المتصلة بحركة المرور التي تسبب مشاكل صحية عامة وآثارا أخرى على البيئة. ومع فضلا عن التقليل من الآثار البيئية السلبية التي قد تنشأ عن اعادة تأهيل الطرق المقترحة في قضاء البقاع الغربي بل وازالتها من خلال ممارسات خطة ادارة البيئة و المجتمع و الاجراءات الاحترازية المقترحة في التقرير.

#### 1. INTRODUCTION

#### 1.1 Project Background

The Council for Development and Reconstruction (CDR) acting as an executing agency on behalf of the Lebanese Council of Ministers (COM) awarded a contract to Associated Consulting Engineers (ACE), hereinafter the Consultant, to prepare the assessment, design and Environmental and Social Management Plans (ESMP) of Lot 3 under Roads and Employment Project (REP) – See more about the Project in Section 3.

The Roads and Employment Project is funded by the World Bank (WB). Its objectives are (1) to improve transport connectivity along select paved road sections and (2) to create short term jobs for Lebanese and Syrians. The project covers classified roads<sup>1</sup> in 25 Cazas<sup>2</sup> throughout Lebanon with an expected total length of 835 km and grouped in six (6) lots. The project will be implemented over a period of five years.

This report represents the ESMP of the REP in Bekaa West Caza that is part of Lot 3.

#### 1.2 Project Rationale

Lebanon has a total of around 8,000 km of roads along with a highway network linking the country with Syria (WFP, 2016). Despite this large road network coverage, a significant percentage of these roads is in poor condition. This situation hinders local and economic development mainly in rural and lagging regions, where the condition of the main network is worse than the national average. Moreover, this state has been aggravated by the influx of Syrian refugees which has significantly increased traffic and the utilization of the road network (CDR, 2018). As such, the proposed project aims to improve the efficiency of road sector expenditures through the prioritization of road works and the improvement of road asset management techniques (CDR, 2018).

The Project's main objectives are to enhance the transport connectivity along selected secondary and tertiary road sections in different cazas and to create short-term job opportunities for the Lebanese and Syrian communities. The project will include the rehabilitation of urban and rural stretches of roads from all Lebanese regions.

The specific objectives of the project are as follows:

- Providing road reconstruction/rehabilitation and road safety activities such as pavement structure, retaining walls, drainage systems, edge safety barriers, repairing street lighting, marking and traffic signing;
- Creating job opportunities for the local community by engaging them in several rehabilitation activities;
- Promoting gender workforce equality to the extent possible through encouragement of employment of both genders within the project.

-

 $<sup>^1</sup>$ Classified roads are based on the official Ministry of Public Works road classification which classifies the roads in Lebanon as primary, secondary or tertiary.

<sup>&</sup>lt;sup>2</sup>Lebanon is divided administratively into three levels: Governorates (محافظات), cazas or districts (أقضية), and municipalities (بلديات). There are eight governorates, 26 districts, and 1,029 municipalities in the country (as of the 2016 municipal elections).

#### 1.3 Report Objectives

Pursuant to the World Bank OP 4.01 (Environmental Assessment), this ESMP report seeks to satisfy the following objectives:

- Describe all components of the proposed project;
- Identify relevant environmental and social national, international and WB policies and regulations;
- Conduct public consultation to identify public concerns regarding the project and to feed into project design to the extent possible;
- Describe baseline environmental and socio-economic conditions within the study area;
- Identify the significant positive and negative environmental and social impacts associated with the implementation of the proposed project;
- Propose mitigation / enhancement measures for the identified impact whenever possible;
- Facilitate informed decision making, including setting the environmental terms and conditions for implementing the proposed project;
- Develop a plan to monitor the identified impacts and their associated mitigation measures;
- Develop an institutional setup along with capacity building requirements.
- Develop a Grievance Redress Mechanism (GRM)

#### 1.4 Methodology

This ESMP of the REP in Bekaa West Caza that is part of Lot 3 was prepared to cover all components of the proposed project during the rehabilitation and operation phases, to assess the likely environmental and social consequences of a project, and to determine the necessary measures to mitigate the negative ones and increase the positive impact on the environment. As such, the task was initiated by conducting site visits and a literature review in order to determine the current environmental and social conditions (such as hydrogeological and groundwater quality, air meteorological data, biological and socio-economic conditions, and cultural heritage sites), along with relevant local and WB legislations, guidelines, and standards. The review also included the identification and assessment of the suggested alternatives to the project.

In addition, the environmental team communicated closely with the technical team in order to obtain the necessary information on both the status of each road, as well as the proposed rehabilitation activities, thus describing the proposed project in a thorough manner. In terms of the assessment, negative and positive impacts were identified and mitigation measures were proposed to address the negative ones. As such, an ESMP was developed and included a monitoring plan, which is needed to ensure compliance of the project with environmental and social conditions and regulations.

Furthermore, the scope of work included also the development of an institutional setup to ensure that the project implementers have sufficient technical and human resources available to effectively undertake the environmental and social management and monitoring tasks. As for the participation of the public and concerned communities, this was done through conducting a public hearing in a central location and invited all stakeholders and local community to participate.

## 2. EXISTING, LEGAL, ADMINISTRATIVE AND POLICIES FRAMEWORK

#### 2.1 National Environmental and Social Legal Framework

The rehabilitation of roads involves a variety of activities that need to abide by national legislations that are enforced by various government institutions. Table 2-1 describes a legal framework governing the REP for Lot 3 in Bekaa West Caza, taking into consideration that no land acquisition or expropriation will be required during its implementation.

Table 2-1: National Legal Framework related to Project

Year	Law <sup>3</sup> / Decree <sup>4</sup> / Decision <sup>5</sup>	Title	Relevant Provisions
		Labor	
1946	Labor Law	The Lebanese Labor Code	The Labor Law covers the industrial accident prevention and compensation. It regulates the minimum wage, the minimum age of employment based on their ages and the workplaces, resting periods and vacations for adolescent workers. It also sets the working hours, and the penal code regulation of strikes and lock out in essential employments
2001	Law No. 335	Pursuant to International Labor Organization (ILO) Convention No 128	This ratified convention addresses the minimum age of employment
2002	Law No. 400	Pursuant to the ILO Convention No 138	Elimination of the worst form of child labor
2012	Decree 8987	Prohibition of employment of minors under the age of 18 in work that may harm their health, safety or morals	This Decree restrict the employment of minors under the age of 18 in activities and works that can be harmful to their health, morals and that can limit their education
2016	Decree 3791	Minimum Wage	Raises the minimum daily wage to 20\$/day
2018	Decision 29/1	Businesses, professions, trades, and jobs that should be restricted to Lebanese only	Restricts significant number of jobs to Lebanese only and allows Syrians to occupy jobs that are not restricted to Lebanese especially in the construction sector
Environment			

\_

<sup>&</sup>lt;sup>3</sup>Lebanon's legislative body is represented by the Lebanese Parliament that approves and issues Laws.

<sup>&</sup>lt;sup>4</sup>Lebanon's executive body is represented by the Council of Ministers (COM) and is headed by the Presidency of the Council of Ministers. The COM enacts regulations in the form of Decisions (denoted COM Decision Number) and Decrees.

<sup>&</sup>lt;sup>5</sup>Decisions are issued by a specific minister and are limited to the affairs of the ministry that promulgated it. Ministerial Decisions are subject specific.

Year	Law <sup>3</sup> / Decree <sup>4</sup> / Decision <sup>5</sup>	Title	Relevant Provisions
1933	Decree 2761	The prohibition of wastewater discharge into water streams	States the characteristics of channels and reservoirs where wastewater is discharged. In addition to the prohibition of its discharged into natural environment
1974	Decree 8735	Conservation of Public Hygiene	Solid waste management including collection and disposal is under the control of the municipality. It restricts dumping of wastes in public or private lands adjacent to roads and residential districts
1996	Law 558	Protection of forests	Classifies protected forests and defines the prohibited activities and works into the mentioned forests. It also contains offences and penalties.
1996	MOE Decision 52/1	Requirements to protect air, water, and soil pollution	Allowable noise level according to type of areas and the permissible duration of exposure
2001	MOE Decision 8/1	Revised standards for air emissions, liquid effluents and wastewater treatment plants	The decision sets limits for discharge of wastewater into water bodies
2002	Law 444	Framework Law for Environmental Protection	Protect the national environment against all forms of degradation, air and water and soil pollution, and the promotion of sustainable use of natural resources and conservation of biodiversity
2002	Decree 8803 and its amendments	Organizes the activity of quarries and crushers, licensing procedures, as well as the operation, management and rehabilitation of quarries.	Ensures the provision of construction material and the disposal of construction waste comply with the decree
2018	Law 77	Water Law	Tackles protection of water resources from pollution and management and monitoring of public wastewater treatment facilities
2018	Law 78	Air Quality Law	The investment in any facility or establishment that emanate foul or toxic odors should abide by the different environmental conditions issued by a decision from MOE
2018	Law 80	Integrated Solid Waste Management	Covers the management of non- hazardous and hazardous waste, and responsibilities and penalties related to violations of waste management laws
		Health and Safety	
2008	Decree 11802	Occupational prevention, safety, and	Provides the general regulations for the prevention of occupational hazards

Year	Law <sup>3</sup> / Decree <sup>4</sup> / Decision <sup>5</sup>	Title	Relevant Provisions
		health in all	and accidents, and the promotion of
		enterprises subject to	health and safety in all industrial
		the Code of Labor	establishments subject to the Labor
			Law. These cover prevention and
			safety, occupational health, the safe
			use of chemicals at work, as well as
			occupational noise standards
		Cultural and Municip	al
1933	Law 166 amended by law 37 of 2008	Antiquity Law	This law defines heritage and antiquity, identifies its ownership, states legislation for excavation and judicial procedures due to violation
1977	Decree-Law 118	Municipal Act	Defining the responsibilities of municipalities
2008	Law 37	Cultural Policy Law	Any archaeological artefact located in Lebanon and deemed to be of historical, artistic, architectural or anthropological significance by the Ministry of Culture must be protected
		Traffic	
2012	Law 243	New Traffic Law	Provide general driving rules and defines the penalties upon violation of the law
		General	
1943	Legislative Decree 340	Penal Code	The law defines the type of crimes such as rape; lewd acts by threat, violence, or against minors; and other similar crimes. It also states punishments and legality of penalties
1991	Law 58	Expropriation law	States general and specific provisions for land acquisition. Also is includes improvement tax resulting from the implementation of public works.  Despite that no expropriation activities will be done; this law is added because OP 4.12 was triggered by the project
2017	Law 53	Amendment of Penal Code	Under sexual violence Article 522 of the Penal Code exonerated a perpetrator of kidnapping and adultery who married his victim. This was repealed in this law

In terms of the national legal requirements for speed limits, Lebanon uses the American Association of State Highway and Transportation Officials (AASHTO) 7<sup>th</sup> edition "Policy on Geometric Design of Highways and Streets" of 2018, which leaves designers to select the design speed which is appropriate for the roadway and correlate the various features of the design. The selected design speed should realistically represent actual or anticipated operating speeds and conditions on the roadway being designed or studied.

It is worth mentioning here that Decree No. 8633/2012 about Fundamentals of Environmental Impact Assessment (EIA) is not relevant to the Project since this latter is not categorized under either Annex I or II of the EIA Decree.

#### 2.2 Institutional

Numerous governmental public institutions will be involved in the different stages of the ESMP of the REP. They are described in Table 2-2, along with their mandate and relevant responsibilities.

**Table 2-2: Relevant Institutions** 

Institution	Main Role	Relevant Role
Council for Development & Reconstruction (CDR)	Securing funding for projects, allocating funds to different government agencies, supervising the execution of plans and contributing to the rehabilitation of public institutions	Securing funds for rehabilitation of road networks, issuing invitations for tenders and awarding construction contracts
Ministry of Public Works and Transportation (MOPWT)	Management of all public roads, for developing a sustainable strategy for the transportation sector, road and street plans within cities and villages	Under the MOPWT, the Directorate General of Roads and Buildings is in charge of the design, execution and maintenance of roads, bridges, walls and water channels. It is responsible for land use planning and cleaning the sides of the roads from wastes
Ministry of Environment (MOE)	Safeguard natural and environmental resources in Lebanon	Setting regulations and standards, and approving implementation and the development of projects sustainably
Ministry of Agriculture (MOA)	The Forestry and Natural Resources Administration of MOA is responsible for constructing public parks and afforestation work in all state lands including communal and private lands. Providing assistance for the implementation of afforestation and reforestation and soil conservation, water conservation and the investment in public and forests	Under decision 476/1 dated 2012 gives permissions for cutting trees for rehabilitation purposes
Ministry of Labor (MOL)	Responsible for all labor issues. It prepares, coordinates and executes legislations in the labor, trade union and social fields	Responsible for ensuring that the labor law is applied for all workers present on the working sites
Ministry of Interior and Municipalities (MOIM) / Municipalities	The MOIM is responsible for internal policy affairs and maintenance of the system and security, supervises governorates affairs, villages, districts, electors, elective councils, municipalities and municipal federations, parties and associations. The municipalities and the Union of municipalities represent the level of local government with legal status, financial and administrative independence, which exercises powers and responsibilities over the territory it is granted by law	The MOIM is responsible for law enforcement and stopping infractions and violations and oversees the affairs and operations of local authorities. On the other hand, responsibilities of municipalities include general programs of works, cleanliness, health, water, lighting projects, the implementation, rectifying and enlarging of roads, transportation organizing. In addition, it includes preparation of general plans related to sanitary projects, maintenance of infrastructure including wastewater networks, as well as working for the protection of the environment
Ministry of Culture (MOC)	Responsible for the protection of heritage, antiquities, arts, literature,	Any artefacts of potential historical importance that can be found on a

Institution	Main Role	Relevant Role
	cultural industries and historical property in Lebanon.	rehabilitation site fall under the jurisdiction of the Directorate General of Antiquities at the MOC

# 2.3 Environmental Standards

# 2.3.1 Wastewater Discharge Targets

Table 2-3 represents the allowable contaminants concentration for wastewater when discharged into the surface water bodies, sea, or wastewater network according to the MOE decision 8/1 dated 30/1/2001.

Table 2-3: Limits for Wastewater Discharge into Receiving Water Bodies (MOE Decision 8/1 for 2001)

Parameter	Discharge into Public Sewer	Discharge into Surface Water Bodies	Discharge into the Sea
Color	non	non	non
рН	6-9	6-9	6-9
Temperature	350C	300C	350C
BOD (5 day 20°C)	125 mg/l	25 mg/l	25 mg/l
COD (dichromate)	500 mg/l	125 mg/l	125 mg/l
Total Phosphorus	10 mg/l	10 mg/l	10 mg/l
Total Nitrogen <sup>6</sup>	60 mg/l	30 mg/l	30 mg/l
Suspended solids	600 mg/l	60 mg/l	60 mg/l
AOX	5	5	5
Detergents	-	3 mg/l	3 mg/l
Coliform Bacteria 370 C in 100 ml <sup>7</sup>	-	2,000	2,000
Salmonellae	Absence	Absence	Absence
Hydrocarbons	20 mg/l	20 mg/l	20 mg/l
Phenol Index	5 mg/l	0.3 mg/l	0.3 mg/l
Oil and grease	50 mg/l	30 mg/l	30 mg/l
Total Organic Carbon (TOC)	750 mg/l	75 mg/l	75 mg/l
Ammonia (NH4+)	-	10 mg/l	10 mg/l
Silver (Ag)	0.1 mg/l	0.1 mg/l	0.1 mg/l
Aluminum (AI)	10 mg/l	10 mg/l	10 mg/l
Arsenic (As)	0.1 mg/l	0.1 mg/l	0.1 mg/l

<sup>&</sup>lt;sup>6</sup> Sum ot Kjeldohl-N (orgcnic N + NH3).NO3-N. NO2-N

\_

 $<sup>^{7}</sup>$  For discharges in close distance to bathing water stricter environmental limit value could be necessary

Parameter	Discharge into Public Sewer	Discharge into Surface Water Bodies	Discharge into the Sea
Barium (Ba)	2 mg/l	2 mg/l	2 mg/l
Cadmium (Cd)	0.2 mg/l	0.2 mg/l	0.2 mg/l
Cobalt (Co)	1 mg/l	0.5 mg/l	0.5 mg/l
Chromium total (Cr)	2 mg/l	2 mg/l	2 mg/l
Hexavalent Chromium (Cr vI+)	0.2 mg/l	0.2 mg/l	0.2 mg/l
Copper total(CU)	1 mg/l	0.5 mg/l	1.5 mg/l
Iron total (Fe)	5 mg/l	5 mg/l	5 mg/l
Mercury total (Hg)	0.05 mg/l	0.05 mg/l	0.05 mg/l
Manganese (Mn)	1 mg/l	1 mg/l	1 mg/l
Nickel total [Ni)	2 mg/l	0.5 mg/l	0.5 mg/l
Lead total (Pb)	1 mg/l	0.5 mg/l	0.5 mg/l
Antimony (Sb)	0.3 mg/l	0.3 mg/l	0.3 mg/l
Tin total (Sn)	2 mg/l	2 mg/l	2 mg/l
Zinc total (Zn)	10 mg/l	5 mg/l	5 mg/l
Active (Cl2)	-	1 mg/l	1 mg/l
Cyanides (CN+)	1 mg/l	0.1 mg/l	0.1 mg/l
Fluorides (F)	15 mg/l	25 mg/l	25 mg/l
Nitrate (NO3-)	-	90 mg/l	90 mg/l
Phosphate (POP43-)	-	5 mg/l	5 mg/l
Sulphate (SO42-)	1,000 mg/l	1,000 mg/l	1,000 mg/l
Sulphide (S2-)	1 mg/l	1 mg/l	1 mg/l

# 2.3.2 Air Emissions Targets

MOE Decision No. 52/1 of 1996 covers the National Ambient Air Quality Standards (NAAQS) for Lebanon and is presented in Table 2-4.

Table 2-4: NAAQS of MOE Decision 52/1-1996

Parameters	NAAQS Maximum Levels (μG/M3)
Nitrogen dioxide (NO <sub>2</sub> )	200 (1 hr)
	150 (24 hrs)
	100 (Annual)
Carbon Monoxide (CO)	30,000 (1 hr)
	10,000 (8 hrs)
Ground-level Ozone (O <sub>3</sub> )	150 (1 hr)
	100 (8 hrs)
Total Suspended Particles(TSP)	120 (24 hrs)
PM <sub>10</sub>	80 (24 hrs)
PM <sub>2.5</sub>	NA
Lead	1 (annual)

Parameters	NAAQS Maximum Levels (μG/M3)
Benzene	16.2 (annual)

# 2.3.3 Noise Emissions Targets

Article 46 of Law 444 recognizes that loud noises, particularly noises caused from machinery and vehicles, may be harmful to human health and the environment. According to MOE decision 52/1 for 1996, noise pollution levels should not exceed the following listed limits in different workplace locations (Table 2-5).

**Table 2-5: Permissible Noise Levels in Various Areas** 

	Noise Limit (dB)			
Type of Area	Day (7 am – 6 pm)	Evening (6 pm – 10 pm)	Night (10 pm – 7am)	
Administrative and commercial area in the City Center	55-65	50-60	45-50	
Residential Area with some commercial areas or along main road	50-60	45-55	40-50	
Residential Areas in the City	45-55	40-50	35-45	
City Suburbs	40-50	35-45	30-40	
Rural Areas, hospitals, and gardens	35-45	30-40	25-35	
Industrial Areas	60-70	55-65	50-60	

Table 2-6 contains the hours of work permitted under various noise levels over 90 dB.

Table 2-6: Hours of Work Permitted under Noise Level

Noise Level (dB)	95	100	105	110	115
Hours permitted to work	4	3	1	0.5	0.25

# 2.4 Word Bank Policies

### 2.4.1 Safeguards Policies

The Project activities should comply with two safeguards operational policies and procedures of the World Bank– specifically OP/BP 4.01 on Environmental Assessment and OP/BP 4.12 on Involuntary Resettlement.

The OP 4.01 is triggered as the project could have impacts on the environment due to the rehabilitation of roads infrastructures and associated civil works. Under this policy, this project falls under Category "B" according to the Project Appraisal Document (PAD) and the Environmental and Social Management Framework (ESMF) (CDR, 2018).

Although OP 4.12 was triggered by this project, involuntary resettlement or land acquisition will not take place in the proposed project in Bekaa West Caza since they did not occur during the design of any road under study.

#### 2.4.2 Access to Information

This Policy governs the public accessibility of information in the Bank's possession. The World Bank allows access to any information in its possession that is not on a list of exceptions. This Policy is based on five principles:

- Maximizing access to information;
- Setting out a clear list of exceptions;
- Safeguarding the deliberative process;
- Providing clear procedures for making information available; and
- Recognizing requesters' right to an appeals process.

# 2.4.3 Consultation and Disclosure Policy

According to OP/BP 4.01, a public consultation with project-affected people and local nongovernmental organizations (NGOs) must be conducted for all projects under Category A and Category B. The aim of the consultation is to present to the public the components of the project along with potential environmental and social impacts and takes their comments and concerns into consideration.

Accordingly, the Consultant organized a public consultation at the Husseiniyeh of Yohmour Village on Thursday, 9 January 2020 (see more details in section 8.1). In addition, this ESMP will be disclosed on the CDR website on the following link <a href="https://cdr-lebanon.com/en-US/Studies-and-reports/Roads-and-Employment.aspx">https://cdr-lebanon.com/en-US/Studies-and-reports/Roads-and-Employment.aspx</a>

#### 2.4.4 Guidelines and Manuals

The World Bank Group (WBG) Environmental, Health and Safety (EHS) Guidelines are mandatory and need to be adopted throughout the project duration. In addition, the WB has developed guidelines and manuals that need to be adopted during the ESMP implementation phase of the project. These guidelines and manuals include technical reference documents with general and sector-specific examples of good practices during all phases of the proposed project. Guidelines and manuals include:

- WBG Environmental, Health and Safety (EHS) Guidelines.
- Disclosure Handbook.
- The World Bank Participation Sourcebook.
- Roads and the Environment. A Handbook. World Bank Technical Paper.
- Doing Better Business through Effective Public Consultation and Disclosure A good Practice Manual, issued by IFC.
- Good Practice note addressing Gender Based Violence in Investment Project Financing involving Major Civil Works.

### 2.5 International Treaties and Conventions

Table 2-7 presents the international conventions that Lebanon is a signatory to whose provisions may be relevant to the project.

Convention 139 concerning Prevention and Control of Occupational Hazards caused by Carcinogenic Substances and Agents

Convention Ratification Description **United Nations Framework** Ratified through Law No. 359 Considers greenhouse gas emissions Convention on Climate Change (1994)from REP activities (UNFCCC) - 1992 Convention on Biological Diversity Ratified through Law No. 360 Considers terrestrial biodiversity in the (CBD) - 1992 (1/8/1994)vicinity of the project. Convention 120 concerning Hygiene Ratified by Lebanon in 1977 Protects workers health and ensures in Commerce and Offices proper sanitation and hygiene. Convention 136 concerning Ratified by Lebanon in 2000 Protection against Hazards of Poisoning Arising from Benzene

Table 2-7: Relevant International Treaties and Conventions

# 2.6 Environmental Health and Safety (EHS) Guidelines of the WB

Ratified by Lebanon in 2000

# 2.6.1 Wastewater and Ambient Water Quality

Table 2-8 shows the EHS guidelines for treated sanitary sewage discharges into surface water bodies that are adopted by the IFC of the World Bank Group in the Environmental, Health, and Safety Guidelines for environmental wastewater and ambient water quality (WBG-IFC, 2007) and the allowable contaminants concentration for wastewater when discharged into the surface water bodies according to the MOE decision 8/1 dated 30/1/2001. Note that the limits that will apply for Bekaa West Caza are those of WBG EHS guidelines for treated sanitary sewage discharges since they are more stringent.

Table 2-8: WBG EHS and National wastewater effluent quality for the discharge into surface water bodies

Pollutant	WBG EHS guidelines for treated sanitary sewage discharges	National discharge to surface water bodies MOE Decision 8/1
рН	6-9	5-9
BOD	30 mg/L	100 mg/L
COD	125 mg/L	250 mg/L
TN	10 mg/L	30 mg/L
TP	2 mg/L	10 mg/L
Oil and Grease	10 mg/L	30 mg/L
TSS	50 mg/L	200 mg/L
Total coliform bacteria	400	-

Source: EHS 2007 and MOE Decision 8/1 for 2001

### 2.6.2 Air Emissions and Ambient Air Quality

Table 2-9 shows the WHO Ambient Air Quality Guidelines (WHO, 2005) that are adopted by the IFC of the World Bank Group in the Environmental, Health, and Safety Guidelines of Air Emissions and Ambient Air Quality and the NAAQS of MOE Decision 52/1-1996. As can be noted from comparison of these levels, the NAAQS maximum levels of the ambient air quality are much higher for several pollutants comparing to the same pollutants of the WHO. These

elements are SO<sub>2</sub>, NO<sub>2</sub>, PM10, Lead and Benzene. However, the other pollutants have similar values. Therefore, for this project, the WHO standards apply.

Table 2-9: WHO Guidelines for Ambient Air Quality of 2005 and NAAQS of MOE Decision 52/1-1996

Parameters	WHO Guidelines (μG/M³)	NAAQS Maximum Levels (μG/M³)
Sulfur dioxide (SO <sub>2</sub> )	500 (10 minutes) 20 (24 hrs)	-
Nitrogen dioxide (NO <sub>2</sub> )	200(1 hr) 40(Annual)	200 (1 hr) 150 (24 hrs) 100 (Annual)
Carbon Monoxide (CO)	30,000 (1 hr) 10,000 (8 hrs)	30,000 (1 hr) 10,000 (8 hrs)
Ground-level Ozone (O <sub>3</sub> )	100 (8 hrs)	150 (1 hr) 100 (8 hrs)
Total Suspended Particles (TSP)	150 (24 hrs)	120 (24 hrs)
PM10	50 (24 hrs) 20 (Annual)	80 (24 hrs)
PM2.5	25 (24 hrs) 10 (Annual)	NA
Lead	0.5 (annual)	1 (annual)
Benzene	Unit Risk Life 6.10 <sup>-6</sup>	16.2 (annual)

Source: WHO 2005 and MOE Decision 52/1-1996

# 2.6.3 Noise Management

Table 2-10 shows the noise level guidelines according to the EHS Guidelines. Comparing these levels with the national one, although some characteristics differ for WHO in reference to the type of area and the day hours that extend to 10 pm instead of 6 pm for the national standards, the noise limits for, institutional, and educational areas by the WHO are more stringent and therefore apply. Noise limits for residential, industrial and commercial areas are more stringent in the national standards and therefore apply.

**Table 2-10: WHO Noise Level Guidelines Compared to National Levels** 

Type of Area	WHO Nois	e Level (dB)	Noise Standards as per MOE Decision 52/1-1996		
	Day (7 am – 10 pm)	Night (10 pm – 7 am)	Day (7 am- 6 pm)	Evening (6 pm – 10 pm)	Night (10 pm – 7 am)
Residential	55	45	45-55	40-50	35-45
Institutional	55	45	-	-	-
Educational	55	45	55-65	50-60	45-50
Industrial	70	70	60-70	55-65	50-60
Commercial	70	70	55-65	50-60	45-50

# 3. DESCRIPTION OF THE PROPOSED PROJECT

# 3.1 Location

The study area where the proposed roads are located, is in the Caza of Bekaa West of the Governorate of Bekaa. The total number of the proposed roads to be rehabilitated under this project is two roads with a total length of 10,840 m. All of the roads are already existing and need rehabilitation works. The land acquisition did not occur during the design of any road under study. The length of each road along with the municipalities that is passes through is presented in the table below (Table 3-1).

Table 3-1: Proposed Roads within the Caza of Bekaa West (Roads 1a and 6b)

a West	Road Code	Road Name	Alignment Name[1]	Classification	Municipalities	Length (m)	Average Width (m)
3A – Bekaa CAZA (L3-WB)	Road 1a	Kefraya intersection - Barouk Jib Janine road	L3-BW- RD01a	Secondary	Kefraya	2,300	7
ГОТ	Road 6b	Yohmor- Qellya	L3-BW- RD06b	Secondary	Yohmor Qellya	8,540	6.5
					Total Length (m)	10,840	=

[1] The code for the roads represents the road label for example for L3–WB–RD01a: L3=Lot No.3 (Lot Number as per Contract), BW= Bekaa West (Name of Caza as per Contract), RD01a=Road code (as per Contract).

An overview of the proposed road locations and pavement conditions plans is presented in Figure 3-1, Figure 3-2, Figure 3-3, Figure 3-4, Figure 3-5, and Figure 3-6.



Figure 3-1: Overview of Location of Road Kefraya intersection - Barouk Jib Janine (L3-BW-RD01a) in Bekaa West Caza

Source: Google Earth, 2019

Associated Consulting Engineers 44 | P a g e

ure Roserve AANA ROUTE MANEOUS Naute Ma L3-BW-RD01a **Kefraya intersection** TEL ZNOUB - Barouk Jib Janine Lebanon Mountain Kafi ajya LOT3-SOUTH AREA CAZA BEKAA WEST o Jannine Tal Zho ROAD 01a PAVEMENT CONDITION PLAN Kasr Bortos LEGEND: SEVERE CONDITION WARNING CONDITION MINOR CONDITION ACCEPTABLE CONDITION REQUIRED SAFETY BARRIER

Figure 3-2: Pavement Condition Plan of Road L3-BW-RD01a in Bekaa West Caza

Associated Consulting Engineers 45 | P a g e

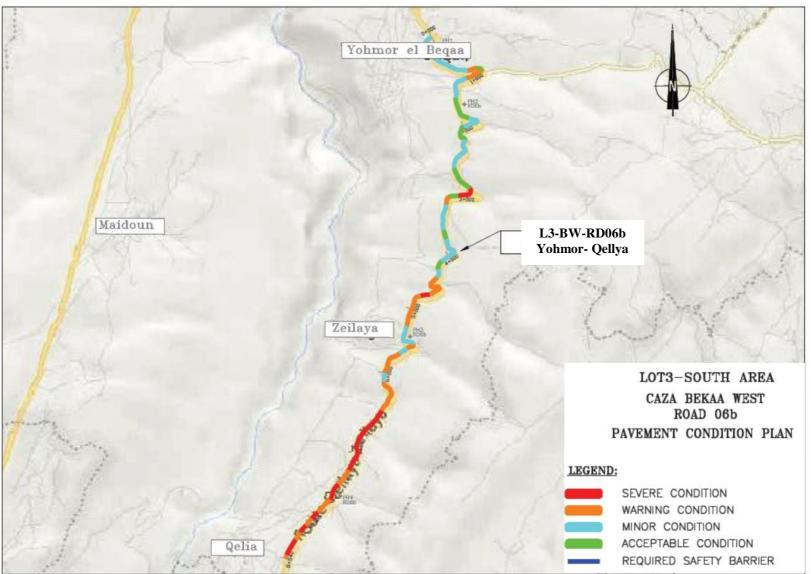
**LOT 3- South Area** Caza West Bekaa Road 6b Yohmor Yohmor- Qellya Road Length: 8,540 m Meidoun Zellaya Darayia Qotrani Google Earth 2019 CNES / Airbus

Figure 3-3: Overview of Location of Road Yohmor- Qellya (L3-BW-RD06b) in Bekaa West Caza

Source: Google Earth, 2019

Associated Consulting Engineers 46 | P a g e

Figure 3-4: Pavement Condition Plan of Road L3-BW-RD06b in Bekaa West Caza



Associated Consulting Engineers 47 | P a g e

Photo taken during the site visit can be found in Figure 3-5.

Figure 3-5: Road L3-BW-RD1a (Kefraya intersection - Barouk Jib Janine)



Source: AM, ACE - November, 2018

# 3.2 Project Activities

The proposed project consists of the rehabilitation of existing roads in the Caza of Bekaa West.

### 3.2.1 Road Selection

The road selection was determined by the cabinet of Ministers in their Meeting Number 32 dated 27/06/2019. The assessment of pavement condition follows several steps before identifying the type of repair activity needed for each stretch of road. The first step is the initial visual assessment of the engineering design team. The outcome of such step is reflected in the following Table 3-2.

Table 3-2: Percentage of Asphalt Conditions for Each of the Proposed Roads (Based on visual Assessment)

Road Code	Severe Conditions	Warning Conditions	Minor Conditions	Acceptable Conditions
L3-BW-RD01a	0.00%	8.70%	73.91%	17.39%
L3-BW-RD06b	19.91%	33.26%	32.79%	14.05%
Total	15.68%	28.04%	41.51%	14.76%

The next step is a thorough visual examination of the identified distresses. After carrying out further studies such as Geotechnical investigation, Automated Traffic Counts and Road geometry, the pavement structure calculation takes place leading to identifying the right type of activity needed for each stretch of road.

### 3.2.2 Rehabilitation Works

Determining the condition of the asphalt is important to assign the proper pavement rehabilitation activities. The pavement rehabilitation activities consist of three activities: (1) either pavement maintenance or (2) overlay on existing pavement or (3) complete removal of deteriorated pavement and constructing a new one.

An estimated 80% of the works to be executed within this project fall under the following pavement related types of activities:

- Patching
- Milling and Overlay
- Pavement Total Reconstruction.

The phases for the main three activities are as follows:

A- Phases of Construction for a stretch of road that needs: Pavement Patching

- A.1- Saw-cut existing pavement in a rectangular shaped area where pavement distresses are located as per tender drawings and specifications.
- A.2- Remove asphalt layer within the limits of the executed saw-cut using hammer drill breaker operated by air compressor.
- A.3- Examine the exposed pavement structure under the removed asphalt using proper testing for base course and sub-base course layers as well as the subgrade level & material.
- A.4- Remove and replace or repair under asphalt layers as per technical assessments and recommendations.
- A.5- Execute asphalt layer(s) similar to surrounding asphalt thicknesses and parameters by either applying binder course asphalt layer and a wearing course asphalt layer (with prime coat & tack coat where required) or by applying directly the final wearing course after spraying prime coat over the prepared base course surface.

B- Phases of Construction for a stretch of road that needs: Milling & Overlay

- B.1- Contractor to proceed with the milling activity as described in the tender document with regards to the thicknesses of existing asphalt to be milled.
- B.2- New surface of asphalt obtained after milling shall be cleaned from all debris and dust with the use of mechanical road sweepers and water jets.
- B.3- Tack coat will be sprayed on the newly prepared clean surface of existing asphalt.
- B.4- Asphalting activity will take place using the right thickness of the new asphalt layer as per the design/tender documents. Such activity includes spreading asphalt as well as compaction of the new layer.

C- Phases of Construction for a stretch of road that needs: Pavement Total Reconstruction (Figure 3-6)

- C.1- Scrape and remove asphalt layer(s) to reach base course level.
- C.2- Excavate and remove the sub-base and base course layers to reach subgrade level.
- C.3- Prepare sub-grade surface after making sure by soil tests that reached subgrade level is suitable to receive pavement structure. If not, unsuitable material to

be replaced by suitable borrow fill and compacted to reach required compaction percentage.

- C.4- Execute sub-base/base course layers as per specifications and thicknesses according to tender documents. Compact sub-base/base-course layers to reach required compaction level/percentage.
- C.5- Spray prime coat over the prepared and leveled surface of base course in order to receive asphalt binder course layer(s).
- C.6- Spread and compact asphalt binder course layer(s) as per the thicknesses and specifications specified in tender documents.
- C.7- Spray tack coat over the newly executed asphalt binder course in order to receive asphalt wearing course layer.
- C.8- Spread and compact asphalt wearing course layer as per the required specifications and thicknesses).

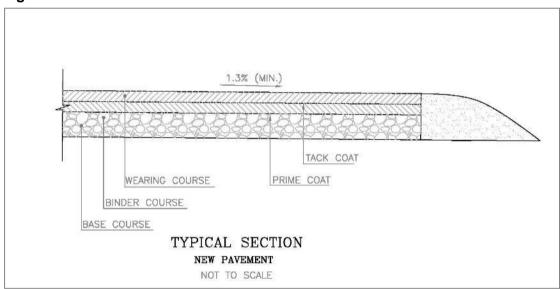


Figure 3-6: New Pavement Cross Section Scheme

The road sections in Bekaa West Caza that require new pavement are as follows:

From Station 4+700 to 4+900 and from Station 6+500 to 8+540 of road Yohmor- Qellya (L3-BW-RD06b).

The proposed project also consists of other activities beside the pavement rehabilitation works. These activities consist of:

- Installing concrete safety barriers
- Adding adequate traffic signs for stoppage give ways as warning signs, mirrors at sharp edges, and other regulatory and warning signs
- Marking lanes and stoppage line
- Rehabilitating sidewalks
- Construction or improvement of drainage systems
- Construction or improvement of retaining walls
- · Relocation of existing utilities as needed

#### · Repairing street lighting

During the execution of rehabilitation activities, activities, roads will not be closed or shutdown. Works will be executed on the road right of way/passageway only and will not use or undermine any existing adjacent facilities. In addition, the rehabilitation activities will maintain a passing corridor within the alignment to grant access to nearby properties.

In case the works imply any temporary closure of the road, traffic will be secured by the project Contractor via alternative routes to reach relevant destinations. Detours and diversions were not included in the design. Therefore, before the execution of rehabilitation works, the Contractor, based on the schedule of works and if needed, will secure the access and traffic movement via other alternative routes and means in coordination with the related Municipality. Accordingly, all detours will be on existing alternative roads (public domain properties) and there is no need to use or rent some land to create the detour.

With regards to electrical street lighting activities, existing networks along the selected roads shall be assessed, repaired and rehabilitated. Works shall be limited to:

- Replacing damaged light poles or brackets,
- Replacing lighting luminaires or bulbs,
- Repairing electrical wiring (directly buried or laid in pipes),
- · Adding light poles where needed,
- Removing light poles obstructing the road and placing them at proper locations in addition to executing of other miscellaneous electrical repairs to the existing street lighting network.

As this project is a road rehabilitation project, the speed limit will be assigned based on existing road curves. The designer thus defined the best fit center line for each road, in which the existing radius of each curve could be identified and posted the speed limit that complies with the minimum radius of curvature. The applicable speed limit for most of the roads were 60 kph based on road geometry in general cases and was reduced accordingly at stretches where sharp curves were encountered in which it was reduced as much as to reach 30pkh at very sharp curves. The depth of excavations for each proposed road is not more than 15cm in roads sections, and not more than 1.5m for walls and 3 to 4m for new culverts.

# 3.3 Materials and Equipment

The required main materials and equipment for the rehabilitation of the proposed roads and its associated works are presented in Table 3-3 and Table 3-4.

Table 3-3: Materials Used during the Rehabilitation Works

Materials	Quantity
Aggregates (fine and coarse)	3650 cu.m
Asphalt mix	4817 cu.m
Liquid Asphalt	72900 liters
Concrete mix	2156 cu.m
Water	The quantity cannot be estimated at this stage
Fuel	The quantity cannot be estimated at this stage
Thermoplastic Paint Material	7678 sq.m
Steel Guardrails	0
Stones (for stone pitching)	2730 m
Reinforcing Steels	200 tons

Materials	Quantity
Manhole Covers	42
Rubber Bitumen	1680 sq.m
Cat Eyes	1506
Delineators	162
Traffic Signals	280

Table 3-4: Equipment Used during the Rehabilitation Works

Equipment	Quantity
Steel-wheeled Rollers	2
Pneumatic-tyred Rollers	1
Asphalt Distributor	0
Concrete mixing trucks	2
Trucks	4
Excavators	1
Loaders	2
Asphalt Milling Machines	1
Steel Rollers	1
Motor Graders	1
Thermoplastic Road Marking Machines	1
Liquid Asphalt Spraying Tanks	1
Guardrail Post Driving Machines	0
Paver instead of Asphalt Distributors	1
Dumper Trucks instead of Trucks	4
Air Compressors	2
Asphalt Cutters	1

# 3.4 Site Construction Staffing

The total number of workers for the overall road/project shall be based on the total volume of each activity as per the bill of quantities of the tender documents, as well as the independent assessment of the awarded contractor subject to the project duration and the planner's effort to produce a relevant program of work to cover all project activities. Therefore, the total number will be deduced accordingly.

As a result, the total number of labor (including equipment operators and machinery drivers) shall be in correlation with:

- Volume of each type of work (quantities in Bill of Quantities BOQs)
- Division of work as per the program of works to be submitted for approval by the awarded contractor. Such program of works shall be resource loaded to cover all required activities as per the tender documents and shall reflect actual numbers of labor with regards to each activity and the time dedicated for it, as well as for the total of the Project.

Furthermore, some indicative numbers of workers and drivers are provided in Table 3-5 and Table 3-6 per task and per day. All rehabilitation activities need the involvement of a certain number of workers ranging from unskilled labors to equipment drivers to foremen/engineers.

As described in Table 3-5, the activities vary from pavement works to earthworks, piping, electrical, structural, and road safety. Each such activity requires specialized/skilled resources. As shown in tables below Table 3-5 and Table 3-6, the number of persons involved from engineers, technicians to workers as well as machinery drivers is variable as per the activity needed on each road. It is assumed that an estimate total number of workers shall

range between 150 and 250. In addition, efforts will be made by the contractor minimize labor influx and to equally hire local (from the same region as the project location) and foreign (refugees) workers and drivers with equal contractual benefits and working conditions. Since priority will be given to people living in the region, labor influx is not expected. If labor influx is needed, it will be as minimized as possible. It is worth to mention that the workers will sign code of conduct before starting the work and training sessions will be conducted to inform the workers about their responsibility to act ethically. The duration of the project is 18 months with a one-year liability period.

Table 3-5: Number of Workers for the Different Project Activities

#	ACTIVITIES	Site Engineer	Safety Officer	Foreman	Surveyor	Assistant Surveyor	Skilled Carpenter	Semi-skilled Carpenter	Bar Bender (Steel Fixer)	Skilled Electrician	Skilled Welder	Skilled Laborer	Semi-skilled Laborer	Laborer	Total
1	Pavement Patching	1	1	1	1	1						1	1	4	11
2	Milling & Overlay	1	1	1	1	1						1	1	6	13
3	Pavement Total Reconstruction	1	1	1	1	1						2	2	10	19
4	Concrete Retaining Walls	1	1	1			1	1	1					3	9
5	Concrete Safety Barriers	1	1	1			1	1	1					3	9
6	Electrical Street Lighting Work	1	1							1	1			2	6
7	Culverts & Channels	1	1	1	1	1	1	1				1	1	4	13
8	Traffic Marking	1	1		1	1		1	1		1		1	2	10
9	Guardrails Fixing	1	1	1	1	1								2	7
10	Sidewalk & Tiling	1	1	1	1	1						2		4	11
11	Structural Elements	1	1	1			1	4	2					4	14
12	Earthwork (Excavation & Backfill)	1	1	1	1	1						2	4	10	21
13	Piping or Pipe Repair	1	1	1								1		2	6

Associated Consulting Engineers 54 | P a g e

**Table 3-6: Numbers of the Machinery Drivers** 

									MACH	IINERY [	DRIVERS							
#	ACTIVITIES	Loader	Excavator	Motor Grader	Steel Roller	Milling Machine	Dump Truck	Water Tank Truck	Asphalt emulsion	Asphalt Paver	Pneumatic Asphalt Roller	Mobile Crane	Guardrail Post Driving	Concrete Mixer Truck	Mobile Concrete	Road Marking Machine	Pick-up Truck	Total
1	Pavement Patching	1	1		2		1	1	1	1	1						1	10
2	Milling & Overlay	1			1	1	3	1	1	1	1						1	11
3	Pavement Total Reconstruction	1	2	1	2	1	6	1	1	1	1						1	18
4	Concrete Retaining Walls							1				1		1	1		1	5
5	Concrete Safety Barriers							1						1	1		1	4
6	Electrical Street Lighting Work											1					1	2
7	Culverts & Channels	1						1						1			1	4
8	Traffic Marking							1				1				1	1	4
9	Guardrails Fixing						1						1				1	3
10	Sidewalk & Tiling							1									1	2
11	Structural Elements							1				1		1	1		1	5
12	Earthwork (Excavation & Backfill)		2		1		2	1									1	7
13	Piping or Pipe Repair																1	1

Associated Consulting Engineers 55 | P a g e

#### 3.5 Site Facilities

The Project site will not include any facilities on-site including site offices for Engineers and for the Contractor, laborers camps, lodging on site, containers, power generators and repair garages.

During the work implementation, the Contractor will have to rent a flat located in the Project area to serve as a Project Offices. These offices will be used by the Contractor Engineers, technical skilled workers and Supervising Consultants. The flat will be equipped with toilet, kitchen (including drinking water and appliances), lockers and other supplies needed for the daily administrative activities. It might also serve as a meeting point for all Project workers at the start and end of their shifts. However, this is a potential for sexual exploitation and abuse incidents. GRM for local communities and all relevant stakeholders should be available as well as training to workers on Sexual Exploitation and Abuse /Sexual Harassment (refer to 6.3.1.2)

The work implementation will also require unskilled workers (laborers) needed to perform earthworks on-site. The Contractor will be encouraged to hire laborers from the local community living in the Project area in order to prevent labor influx. Yet, if not all required labor skills are available locally in the project region, then the Contractor will be obliged to hire laborers from other regions. This may generate potential labor influx. This option should be kept to the minimum to the extent possible by the Contractor. During working hours, laborers will be entitled with a one-hour break on-site. Usually, every laborer brings from home his own food and drinking water. The on-site rest point will be decided by the Contractor at the time of works.

The Contractor will have to service the site with portable cabin toilet. The porta cabin will be mobile and its placement depends on the length of the work zone. Accordingly, the Contractor will have to move it based on the progress of rehabilitation works. The Contractor should link the porta cabin toilet to the existing wastewater network. In case the network is not available within the work zone, the Contractor will need to link it to a polyethylene storage tank and the Supervising Consultant shall inspect it on a regular basis and ensure the application of proper mitigation measures.

For vehicles and equipment, the Contractor will have to rent a land within the Project area. This land should be fenced and used for parking purpose only. The Contractor shall not perform any repair on site and is obliged to execute vehicles and equipment maintenance in a repair shop preferably located within the Project area.

# 4. BASELINE ENVIRONMENTAL & SOCIAL CONDITIONS

This section presents an overall description of the baseline environmental and social conditions in the study area, which is the Caza of Bekaa West. It is divided into three sections covering the physical, biological and socioeconomic environment. Additional details on environmental components occurring along each of the roads are presented in Annex 1.

# 4.1 Physical Environment

# 4.1.1 Topography

The Caza of Bekaa West is located in the Governorate of Bekaa and it is about 54.4 km away from the capital of Beirut (IDAL, 2020). The villages of the project area lie between 852 meters to 1036 meters above sea level (a.s.l).

# 4.1.2 Geology

The geological formation of the proposed roads that are located within the study area are presented is shown in the Table 4-1.

Table 4-1: Main geological formation within the study area

Road Code	Road Name	Geological Period	Formation	Description
		Cretaceous	Chouf Sandstone (C1)	It is an often ferruginous brown to white sandstone with associated clays, shales and lignites. Some of the darker layers contain woody or coaly fragments, often with pyrite, marcasite and amber. Locally, the Chouf Sandstone contains basaltic volcanics and reddish clayey beds which appear to be weathered volcanic tuffs. The Chouf Sandstone is very variable in thickness, ranging from a few metres to 300 m thick and in places showing rapid lateral changes.
Road 1a	intersection - Barouk Jib Janine road	Barouk Jib		This formation is a very variable unit of fossiliferous limestones, marls and sandstones with a general upwards trend of terrigenous clastics passing into carbonates. In northern Lebanon the Abeih Formation is a distinctive sequence of cross bedded ochre brown ferruginous sandy grainstones with green clays in which some of the limestones seem to represent storm redeposited material in shelf or lagoonal conditions.
		Tertiary	Eocene (E2)	This rock formation is widespread in South Lebanon. It is composed of marly and chalky limestone with a thickness in the range of 4500 m–550 m. With a thick succession, it has a good potential to store groundwater.
Road 6b	Yohmor- Qellya	Tertiary	Eocene (E2b)	This rock formation is widespread in South Lebanon. It is composed of marly and chalky limestone with a thickness in the range of 4500 m–550 m. With a thick succession, it has a good potential to store groundwater.

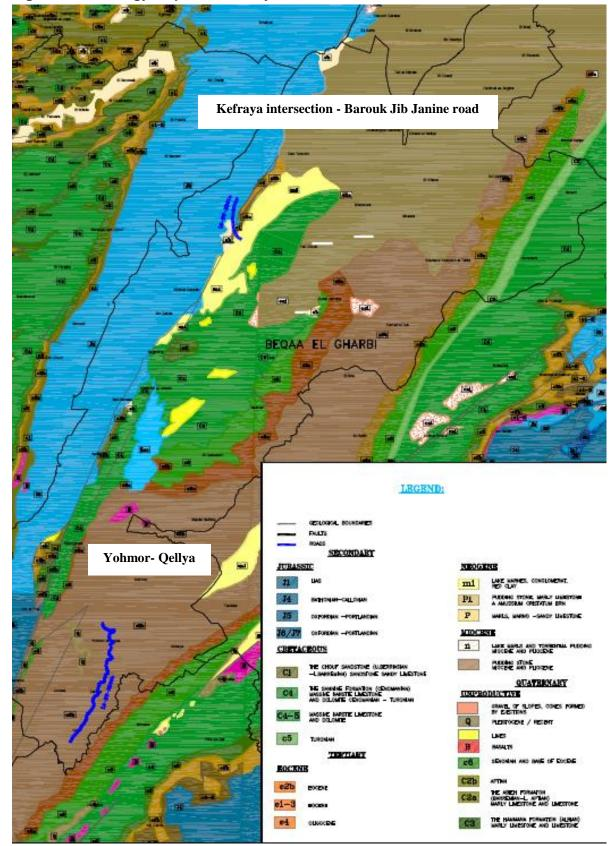


Figure 4-1: Geology Map of the Study Area

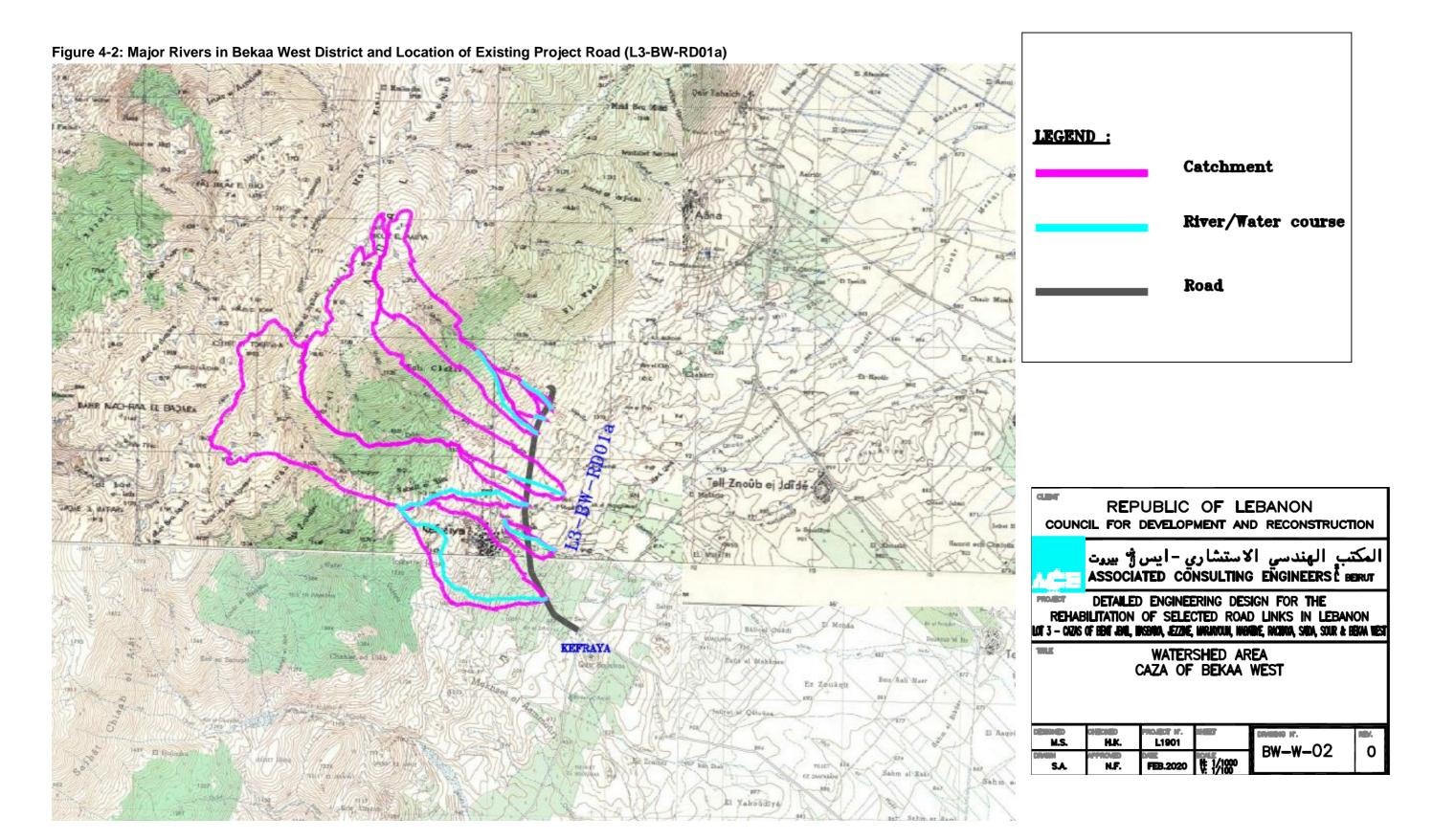
Source: Prepared by ACE based on the geological map of Dubertret scale 1/50000

# 4.1.3 Hydrogeology

The Caza of Bekaa West hosts the Litani River that is the longest and most abundant river in Lebanon. The banks of this river have been used for many hydraulic, agriculture, and electric projects and to provide potable water for several cazas (NNA, 2016). The Litani River originates from the Bekaa Plain and extends to the coastal zone to the outlet in the Mediterranean. The average annual discharge of the Litani River is 335 Mm³ per year (Shaban, 2017).

Along the proposed roads, there are several water streams in the project area. The streams span from 1 km to more than a few km from the proposed roads. Yet, the present water course are just seasonal streams that do not flow during the dry season. Figure 4-2 and Figure 4-3 represent the hydrological maps of the proposed area including the proposed road Kefraya intersection-Barouk Jib Janine road (L3-BW-RD01a) and road Yohmor- Qellya (L3-BW-RD06b).

Roads and Employment Project



Source: Armée Libanaise, Direction des Affaires Géographiques, échelle 1/20000

Associated Consulting Engineers

Roads and Employment Project Environmental and Social Management Plan Bekaa West Caza

Source: Armée Libanaise, Direction des Affaires Géographiques, échelle 1/20000

Figure 4-3: Major Rivers in Bekaa West District and Location of Existing Project Road Yohmor- Qellya (L3-BW-RD06b)

REHABILITATION OF SELECTED ROAD LINKS IN LEBANON
LOT 3 - CAZAS OF BENT ABID, INSENDA, AZZONE, MARANOUM, MONTHE, RACINVA, SUDA, SOUR & BENA WEST WATERSHED AREA

LEGEND:

Catchment

Road

River/Water course

DENOMED M.S.	CHIICHIED H.K.	PROJECT Nr. L1901		DW_W_O1	RB/.
DRVIINI S.A.	APPROVED N.F.	FEB.2020	# 1/1000 V: 1/100	BW-W-01	0

REPUBLIC OF LEBANON COUNCIL FOR DEVELOPMENT AND RECONSTRUCTION

المكتب الهندسي الاستشاري – ايس السيريت المكتب الهندسي الاستشاري – ايس السيريت ASSOCIATED CONSULTING ENGINEERS ألا بعروت

DETAILED ENGINEERING DESIGN FOR THE

CAZA OF BEKAA WEST

The state of the s	the state of the s		Such it Assists
	TORNOR		科技人
			R. A.
			子业经
	ENIANA STATE OF THE STATE OF TH		
		MAN AND AND AND AND AND AND AND AND AND A	Raidi
数17 下。 <b>对</b> 据			
		少二个 不	
		<b>公</b> 技员分为	
	ALL AND STA	THE RESERVE TO A STATE OF THE PARTY OF THE P	泛言学

**Associated Consulting Engineers 61**|Page

# 4.1.4 Climate and Meteorology

The village of Zellaya is located in the Caza of Bekaa West, near the road (L3-BW-RD06b). The average annual temperature in the village is 16.2 °C. The month of August is the warmest month with an average temperature of 23.5 °C, however, the average temperature occurring in the coldest month that is January is 7.9 °C. The driest month is June, July, August and September with 1 mm of precipitation. Most of the precipitation here falls in January, averaging 215 mm. However, the average annual precipitation is 879 mm (climate-data.org, 2020). The Climograph of Zellaya village is represented in Figure 4-4.

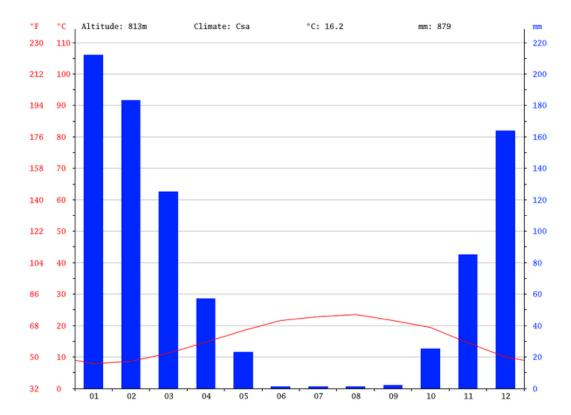


Figure 4-4: Climograph of Zellaya at 813 m (Historical Data between 1982-2012)

Source: climate-data.org, 2019

Additional data on climate in the area was obtained from the Lebanese Agriculture Research Institute (LARI) from its station in the village of Rachaya Al Fakhar located at the altitude 762 meters and at around 9.3 Km away from the road (L3-BW-RD06b). This data represents the average temperatures and average precipitation of the year 2019 (Figure 4-5).

350 30 300 25 (SC) Average Precipitation (mm) 250 Average Temperature 20 200 15 150 10 100 5 50 0 *kepuary* APrill March May line Month ■ Precipitation (mm) Average temperature(°C)

Figure 4-5: Climograph of Rachaya Al Fakhar at 564 m from LARI Station for the Year 2019

Source: LARI, 2019

As for the wind data, wind speed and direction data were also obtained from LARI's station in Hasbaiya which was the nearest station to the village of Qellya along the road Yohmor- Qellya (L3-BW-RD06b) at around 5 km away. The station in Hasbaiya is at an elevation of 730 m, while the elevation of the road road Yohmor- Qellya (L3-BW-RD06b) is around 723 m (Qellya). Yet, this station for the wind data was taken into consideration since it was the closest station to the proposed roads in Bekaa West and had an approximately similar elevation. Table 4-2 represents the average monthly and annual wind speed and direction for the year of 2019.

Table 4-2: Monthly and Yearly Averages of Wind Speed (m/s) and Direction (degrees) registered by Hasbaiya LARI Station in 2019

Month	Jan	Feb	Mar	Apr	May	June	July	Aug	Sep	Oct	Nov	Dec	Average per year 2019
Monthly Average Wind Speed (m/s)	1	1.1	0.7	1	1.3	0.81	0.8	0.75	0.07	0.93	1.19	0.81	0.87
Monthly Average Wind Direction (Degrees)	168.6	157	176	165	164	185	188.5	180	174.7	143.2	116	144.2	163.5

Source: Data provided by LARI on January 21, 2020

#### 4.1.5 **Air Quality and Noise**

Ambient air quality of the project area was requested from MOE. Data was available from the UNDP project "Air quality assessment in an East Mediterranean country: the case of Lebanon" which is based at the Ministry of Environment for the year 2010. The available data is for criteria pollutants: Particulate Matter (PM), Ozone (O<sub>3</sub>), Carbon monoxide (CO), Nitrogen dioxide (NO<sub>2</sub>), Sulfur dioxide (SO<sub>2</sub>). The project area was divided into different cells (Figure 4-6) and the data of the annual background average concentrations in  $\mu g/m^3$  was obtained. Table 4-3 shows the detected annual concentrations, the national limit values dictated in Decision 52/1 dated 1996 and WHO Guidelines. For some parameters, the obtained data on air quality is the annual concentrations while some of the standards are available only for intervals of 8 hours or 24 hours.

Figure 4-6: The Project Area Divided into Different Cells





Source: Data provided by the Ministry of Environment on January 3, 2020

Table 4-3: Annual Ambient Air Quality at the Project Site for the Year of 2010 (The Roads are Located on Cells 1, 2, 3 and 4)

Pollutant (μg.m <sup>-3</sup> )	NO <sub>2</sub>	O <sub>3</sub>	PM <sub>10</sub>	PM <sub>2.5</sub>	SO <sub>2</sub>	СО
Concentration in Cell 1	14.126	83.446	17.701	15.596	9.934	335.128
Concentration in Cell 2	11.643	83.696	17.406	15.200	8.834	284.507
Concentration in Cell 3	8.779	87.320	16.885	14.765	7.372	245.898
Concentration in Cell 4	11.901	86.744	17.373	15.232	8.135	280.817
Lebanese Standards	100 (Annual)	100 (8 hrs)	80 (24 hrs)	-	-	10,000 (8 hrs)
WHO Guidelines	40 (Annual)	100 (8 hrs)	20 (Annual)	10 (Annual)	20 (24 hrs)	10,000 (8 hrs)

Source: Data provided by the Ministry of Environment on January 3, 2020

The results have shown that the concentrations of  $NO_2$  in all the cells comply with the national standards and the WHO Guidelines. As for the concentrations of  $PM_{10}$ , the obtained values were in compliance with the national standards and WHO Guidelines while  $PM_{2.5}$  in all the cells were not in compliance with the WHO standards for air quality.

The noise levels in the Bekaa West Caza were measured by the team. The first site has been chosen in the village of Kefraya through which the road Kefraya intersection - Barouk Jib Janine (L3-BW-RD01a) passes, and the second site have been chosen in the area between Yohmor and Qellya through which the road Yohmor-Qellya (L3-BW-RD06b) passes. The team made sure to take different measurements, such as one near a residential area and another site near a calm area. The measurements were taken during day time in March 2020. The noise was measured during a period of 3 minutes. Generally, Site 1 was a calmer area, while Site two had more residential areas. Table

4-4 below shows the results of the noise measurements. From the results it is shown that the equivalent continuous sound level (Leq) at Site 1 and Site 2 were 47.8 dB and 59.5 dB respectively as the value of Site 1 is within the national standards for noise limits in residential areas (45-55 dB) however, the value of Site 2 is above the limit (68 dB).

Table 4-4: Noise Levels Measurements at Site 1 and Site 2 in Bekaa West Caza

Location	Noise Level in Decibels (dB)								
	Minimum	Average	Maximum						
Site 1 (Calm site): Kefraya	28.3	47.8	69.2						
Site 2 (Residential site): Yohmor to Qellya	30.3	59.5	86.4						

### 4.1.6 Land Use/Land Cover

In Bekaa West Caza, agricultural activities are seen in different villages as the Caza has arable lands. The Governorate of Bekaa is known for its fertile soil and vast agricultural lands. Not only the Caza of Bekaa West has one in qualities soil best soil qualities in the Lebanon, but it is also one of the major agricultural intensive regions in the country. It has important vine yards, vegetable fields and fruit orchards. More than 90% of the permanent agricultural land is used for the production of olives, raisins, seeds and stone fruits (IDAL, 2017). The project team has conducted site visits to all the project roads in the Caza of Bekaa West in order to collect information about the environmental features along the roads. During the site visits, different kind of trees and areas were observed such as the natural terrains with low vegetation along the roads, in addition to agriculture areas and planted trees.

Table 4-5: Visual Classification of Land Use based on Google Maps

Municipality	Land Use
Kefraya	Moderately populated with agriculture areas
Yohmor	At one end, the site is densely populated in some sites with vast agricultural areas. Gradually, the road becomes moderately to lightly populated, yet it is still surrounded with vegetation, trees, and agriculture areas
Qellya	Presence of scattered houses with scattered trees and vegetation

Source: Google Maps, 2020

A detailed list of the existing areas along the roads is presented in Annex 1.

# 4.2 Biological Environment

### 4.2.1 Flora

The Governorate of Bekaa is known for its fertile soil and vast agricultural lands. Due to the fact that the Caza of Bekaa West has one of the best soil qualities in the Lebanon, it is considered as one of the major agricultural intensive regions in the country (IDAL, 2017). It has important vine yards, vegetable fields and fruit orchards.

Various types of trees and cultivated areas can be found within the project area. These are as follows:

- Eucalyptus trees, pine trees, olive orchards and natural terrains with low or no vegetation cover were observed along road Kefraya intersection Barouk Jib Janine (L3-BW-RD01a).
- Along road Yohmor- Qellya (L3-BW-RD06b), there is a presence of Pine, Eucalyptus, Willow, olive trees and dried bushes.

During the site visits that was conducted in February 2020, there was no floral and tree species of an ecological importance along the roads of the project area. However, many trees were identified along road Kefraya intersection - Barouk Jib Janine (L3-BW-RD01a) and road Yohmor- Qellya (L3-BW-RD06b) mainly as Pine trees, Olive trees, and Eucalyptus trees (Figure 4-7). However, some of the mentioned tree species that were identified along the two roads are located outside the road delimitations or are private to residential buildings and areas.




Figure 4-7: Observed trees along the road L3-BW-RD6b (Yohmor- Qellya)

Source: AM, ACE - November, 2018

### 4.2.2 Fauna

Land in the Bekaa West is also used for farming activities and livestock production as it is an important concentration area of dairy factories. The Caza has over 753 animal farms that raise cows, goats and sheep. It is also a known area for beekeeping activities (IDAL, 2017). During the site visits, wild animals including mammals and birds were not observed along the proposed roads. Moreover, the presence of grazing livestock was not observed along the project roads.

### 4.2.3 Ecologically Sensitive Areas

The Caza Bekaa West includes the Hima Kfar Zabad (SOER, 2010). Yet, the Hima is at a distance of 26.3 km away from the road (L3-BW-01a) which passes through Kefraya. Moreover, the Barouk nature reserve is also an ecologically significant sight which extends to the Bekaa West region. This nature reserve is around 2km away from the nearest road (Kefraya intersection - Barouk Jib Janine (L3-BW-RD01a))

The district also hosts abundant water resources including the country's largest dam and wetland: the Litani River, Qaraoun Lake and Ammiq wetland. These areas strengthen the eco-tourism in the district (IDAL, 2017). Yet, none of these ecologically sensitive areas were observed during the site

visits to the proposed road projects. As per the Google Maps, the Qaraoun Lake is at a distance of 8.23 km from the road Kefraya intersection - Barouk Jib Janine (L3-BW-RD01a) and 6.5 km from the road Yohmor- Qellya (L3-BW-RD06b). The Ammiq wetland is at a distance of 7.73 km from the road Yohmor- Qellya (L3-BW-RD06b).

Moreover, the closest Important Bird Area (IBA) to the proposed roads is in the Ebel El Saqi area located in the governorate of Nabatiyeh which hosts an Important Bird Area (IBA) by BirdLife International where different bird species can be observed such as the Common Cranes, White Storks, Pallid Harrier, European Honey-buzzard, Egyptian Vulture, Black-headed Bunting and Masked Shrike. Moreover, the MOE has declared in 2006 Ebel Es Saqi a Hima that was among the list of sites of natural and/or ecological importance in need for protection and the word Hima refers to protected area (SPNL, 2020). As mentioned before the Hima of Ebel Es Saqi is away from the project area. The Hima is divided into six land use zones of a pine forest, scrubland, Hasbani River Ecotone, Hasbani River, crop fields and olive groves (State of Lebanon's Birds and IBAs, 2014). Moreover, the non-avian fauna of interest are bats, hyrax, wild cat, fox, jackal, river otter, wild boar, freshwater fish, terrestrial turtles, chameleon and lizards, three species of amphibians, and scorpions. This IBA is found in the Marjayoun region which is around 9.4 km away from the road Yohmor- Qellya (L3-B-RD06b) (Figure 4-8) (BirdLife International, 2020).

Sejoud المعادلة المع

Figure 4-8: Location of Ebel Es Saqi IBA in reference to the nearest road (L3-BW-RD06b)

Source: BirdLife International, 2020

# 4.3 Socio Economic Environment

# 4.3.1 Demographic Profile

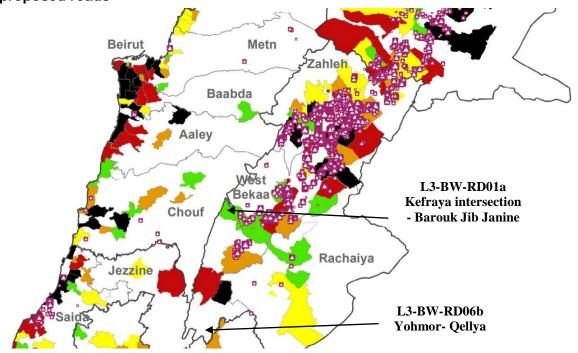
The Caza of Bekaa West has a population of 129,540 inhabitants (including Syrian and Palestinian refugees) which accounts for 25% of the Bekaa Governorate's population of 519,607 (IDAL, 2017). The average household size in the caza is 4.2 compared to the country's overall average household size of 3.8 individuals (CAS, 2019). The Caza of Bekaa West possesses a poverty rate of 20% lower than the national average 27% (IDAL, 2017). Moreover, the unemployment rate in Bekaa West Caza is estimated at 12.3%, more than the national average 11.4% (CAS, 2019). Concerning vulnerable groups, such as female headed households and people with disabilities, unfortunately there is no available information. As for the elderly (seniors above the age of 65), they comprise 9.4% of the total population in the caza compared with the country's national average of 11% (CAS, 2019).

The total number of Syrian refugees in the Caza is 60,876 (UNHCR, 2020). As for Informal Settlements, there are 406 Informal Settlements in the Caza of Bekaa West (Refworld, 2015), none of which were observed during the site visit conducted during February 2020 (Figure 4-9). These settlements are not in close proximity to the proposed roads, thus they will not to be affected by the project. Furthermore, one fifth of the 53,000 Palestine Refugees from Syria (PRS) are hosted in Bekaa, mostly living outside of the Palestinian camp (WAVEL refugee camp located the Bekaa Valley near Baalbeck) (OCHA, 2014). It is worth to mention that there is no Palestinian refugee camps within the area of the proposed roads as they are integrated within the community. Out of the total number of registered Syrian Refugees in the caza, only 486 are located in main villages through which the proposed roads pass Table 4-6 (UNHCR, 2019).

Table 4-6: Number of Syrian Refugees in the villages through which the proposed roads pass

Village	Number of Syrian Refugees
Kefraya	280
Yohmor	170
Qellya	36
Total	486

Figure 4-9: Informal Settlements in the Caza of Bekaa West with respect to the proposed roads



#### 4.3.2 Economic Activities and Infrastructure

The Governorate of Bekaa is known for its fertile soil and vast agricultural lands. Not only the Caza of Bekaa West has one in qualities soil best soil qualities in the Lebanon, but it is also one of the major agricultural intensive regions in the country (IDAL, 2017). It has important vine yards, vegetable fields and fruit orchards. Around 60% of agricultural workers perform farming activities in the district. More than 90% of the permanent agricultural land is used for the production of olives,

raisins, seeds and stone fruits (IDAL, 2017). Bekaa West also hosts 23 industrial companies. More than 55% of industrial employees work in the villages of Kefraya and Kherbit Anafar. Agro-food and furniture production are the most common economic activities in the district alongside a few of metal and chemical industries. The Caza has also witnesses an increase in the number of dairy and wine factories. Bekaa West hosts six well-known Lebanese wineries (IDAL, 2017).

During the site visits that was conducted in February 2020, different observations were recorded along the project roads. For example, along road Kefraya intersection - Barouk Jib Janine (L3-BWB-RD01a), very few minimarkets, a gas station, aluminum and steel shops, and a car repair shop were seen along. There were also residential buildings with 2 or 3 stories, in addition to an army point. As for the road Yohmor- Qellya (L3-BW-RD06b), there were very few shops and residential buildings. These observed features are located on the side of the road (at an approximate distance of three meters). In fact, there is a car parking space that separates these stations from the main road alignment. Moreover, road Yohmor- Qellya (L3-BW-RD06b) road passes through a quarry at S2900. This road also has an army point and a gas station. Figure 4-10 and Figure 4-11 represents some of these observed features. More details of these main economic activities can be found in Table 4-7.

Table 4-7: Main Socio-Economic Activities along the proposed roads

Pood Socio Formania (Share Bookdartis) areas traffic.		
Road	Socio-Economic (Shops, Residential areas, traffic,)	
L3-BW-RD01a (Kefraya intersection - Barouk Jib Janine road)	S1100: 1 residential house (2 stories) S1200: 3 residential houses next to each other on the left (2-3 stories), 1 half-built building, still in its concrete structure form (1 story) S1300: residential building on the left (2 stories) S1400: 1 small shop or a café on the left (1 story), 1 residential building on each side (2-3 stories) S1500: 1 residential building on the left (2 stories), 3 residential buildings on the right S1600: 1 residential building on the right (2 stories), 1 residential building on the left (2 stories) S1700: 1 residential building on the right (2 stories), 1 residential building on the left (2 stories) S1800: 2 residential buildings on the right (2 stories) S1900: 1 residential buildings on the right (2 stories), 1 residential building on the left (2 stories) S2100: a 4 story building still in its concrete structure, 1 residential building on the right (2 stories) S2200: few shops on both sides, mainly on the right side (aluminium and metal shops, shops for wheels, construction material related shops), 1 residential building on the left (3 stories) S2300: gas station on the left, 1 residential building on the right (2 stories),	
L3-BW-RD06b (Yohmor- Qellya)	Lebanese army point  S0: several shops along both sides (metal shops, construction material related, meat shops, markets), residential buildings (2-3 stories) on both	
	sides S100: several shops along both sides (metal shops, construction material related, meat shops, markets), residential buildings (2-3 stories) on both sides S200: small restaurant on the left and right side, residential buildings on both sides S700: 1 residential building on the left, metal shop on the left S900: 1 residential building on the left S1200: gas station on the right S1300: 1 car repair shop on the right S1400: 1 small market shop to the right	

Road	Socio-Economic (Shops, Residential areas, traffic,)
	1 residential building to the right, 1 residential building in the left
	S2400: 1 shop on the right (a shop for trading)
	S2900: a quarry site through which the road passes
	S5400: 1 building in the construction phase on the left
	S5600: 1 residential building on the right (3 stories)
	S6200: a building still being constructed on the left, 1 residential building on
	the right
	S6900: 2 residential buildings on the left (2-3 stories)
	S7000: Lebanese army point
	S7200: 1 residential building on the right (3 stories)
	S7300: 1 residential building (2 stories) and 1 shop on the left, 3 residential
	buildings (2-3 stories) and shop on the right
	S8000: 2 residential buildings on the left, 1 residential building on the right
	S8500: a minor construction site on the left since sand piles are seen

Figure 4-10: several shops along Road L3-WB-RD01A





Figure 4-11: Several Shops along Road L3-WB-RD06B

During the site visit electricity lines and street lights were observed all along the roads. The area also has water supply networks and wastewater collection system in the area. In fact, according to the CDR progress reports a project for the rehabilitation of potable water supply system was implemented in Bekaa West (CDR, 2018).

### 4.3.3 Education Services

The Caza of Bekaa West has two universities, one public university and one private university. Both universities mainly offer business and science majors with 50% of the students graduating in the fields of business or engineering. The total number of university students in the year 2015-2016 was 692. (IDAL, 2017). Moreover, the Bekaa Governorate also host several schools, including both public and private schools. In addition, the present schools in the Caza suffer from the lack of capabilities and from the lack of availability of new programs and curricula, especially in the field of informatics, technology and the arts (CDR, 2005). During the site visits, there were no educational institutions seen in proximity of the roads. Yet, the proposed roads can be used in order to reach educational establishments located in the caza but not along the proposed roads and thus the traffic movement might be affected.

#### 4.3.4 Health Services

The Caza of Bekaa West encompasses around 10 hospitals and medical centers. All the latter are not near the proposed roads. There is only the Kherbi hospital located at a distance of 3 km away from the road Kefraya intersection - Barouk Jib Janine (L3-BW-RD01a). Yet, no hospitals and medical centers were seen near the proximity of the proposed roads during the site visits. ). Yet, the proposed roads might be used to reach to other health center in the region and the rehabilitation works may impact the traffic movement and access to these sites.

### 4.3.5 Cultural Heritage

The Caza of Bekaa West is rich in eco-tourism. The Caza not only hosts historical sites, natural heritage and religious sites, but it also has vine yards, wineries, and famous cities such as Zahle and Ammiq which attract visitors all across the country and even international tourists. The dam of the Qaraoun Lake is also a major tourist attraction. The beautiful valley and the landscape in the area has transformed the Caza's villages into touristic hubs with several hotels which welcome visitors to spend a few days in the area.

According to the Ministry of Tourism (2011), there are several touristic attractions in the Caza, including:

- Ain Al-Jawzeh Ancient Monastery;
- Boutros Palace;
- Al-Aarja Citadel;
- Al Qabou Citadel;
- Mar Elias Church;
- Roman Cave;
- Mar Motanios Monastry.

As per Google Maps, for the sites near the proposed roads, the closest one is the Kefraya Church is at a distance of 0.3 km from the road Kefraya intersection - Barouk Jib Janine (L3-WB-01a). However, none of these sites of archeological or cultural importance were detected by the team along the roads. Yet the proposed roads might be used to reach heritage and religious sites located in the region but not along the proposed roads and the rehabilitation works may impact the traffic movement and access to these sites

### 4.3.6 Road Sensitive Receptors

Categories considered as sensitive receptors during road rehabilitation are schools, churches, hospitals, mosques, closest residential buildings and commercial shops, and other archeological features.

Based on the site visits that were conducted to identify sensitive receptors, neither educational institutions nor health centers were observed along the proposed roads. This was also confirmed by searching for such features on Google Maps. As for the residential buildings and commercial shops, these were relatively concentrated more along road Kefraya intersection - Barouk Jib Janine (L3-BWB-RD01a), whereby very few minimarkets, a gas station, aluminum and steel shops, and a car repair shop were observed. There were also residential buildings with 2 or 3 stories.

# 4.4 Summary of Baseline

The proposed roads lie within a range of 852 m to 1036 m above sea level. The average annual temperature in the village is 16.2 °C and the average annual precipitation is 879 mm. The main geological formation within the study area belongs to the following: Abeih Formation (C2a), Chouf Sandstone (C1), Eocene (E2), and Pleistocene (Q). As for the water sources, there are several seasonal water streams around the proposed road Kefraya intersection-Barouk Jib Janine road (L3-BW-RD01a) and road Yohmor- Qellya (L3-BW-RD06b).

Results of air quality data show that the concentrations of NO2 comply with the national standards and the WHO Guidelines. As for the concentrations of PM10, the obtained values were in compliance with the national standards and WHO Guidelines while PM2.5 were not in compliance with the WHO standards for air quality.

During the site visits that were conducted in February 2020, different kind of trees and areas were observed such as the natural terrains with low vegetation along the roads, in addition to agriculture areas and planted trees. It has important vine yards, vegetable fields and fruit orchards. The Caza Bekaa West includes the Hima Kfar Zabad (SOER, 2010) which. Yet, the Hima is at a distance of 26.3 km away from the road (L3-WB-01a). The closest Important Bird Area (IBA) is in the Ebel El Saqi area which is around 9.4 km away from the road Yohmor- Qellya (L3-B-RD06b).

Densely populated villages within the study area are Kefraya and Yohmor. Other villages are relatively moderately populated while others have mostly an agricultural land cover. Furthermore, no livestock farms were noticed along one of the roads.

The total resident population in the Bekaa West District is 129,540 inhabitants. The number of Syrian Refugees is 60,876. The number of Syrian Refugees along the main villages through which the proposed roads pass is 486.

The economic activities that exist along the proposed roads included shops in the field of metal and construction materials, minimarkets, small restaurants, two gas stations, and a car repair shop.

The Kherbi hospital located at a distance of 3 km away from the road Kefraya intersection - Barouk Jib Janine (L3-BW-RD01a).

Also, there are no sites of archaeological or cultural importance along the project road.

# 5. POTENTIAL ENVIRONMENTAL AND SOCIAL IMPACTS

This section describes the potential anticipated positive and negative environmental and social impacts associated with the rehabilitation of the selected roads and the required networks in Bekaa West Caza.

# 5.1 Assessment Methodology

The evaluation of potential environmental and social impacts was based on relevant scientific evidence, literature review and the professional judgment of the Consultant. The impact classification and ranking approach that was applied is as follows:

- Identification of project-related activities (during both rehabilitation/reconstruction and operation phases) and environmental aspects;
- Determination of potential impacts on the natural and man-made environment that might arise from these activities;
- Assessment and evaluation of potential impacts based on the criteria set out in the Environmental and Social Management Framework of the project.

As such, impacts were weighted on the scale of P, 2P, O, N, 2N to signify Positive, strongly Positive, Neutral, Negative, and Strongly Negative impacts respectively.

# 5.2 Potential Positive Impacts during Rehabilitation

The rehabilitation of the proposed roads in Bekaa West Caza is considered as an economic opportunity for the selected contractor and their subcontractors. Local businesses may benefit from rehabilitation activities through selling raw materials, equipment, machinery and goods and the project will create jobs and could hire labors from the local community (Lebanese and Syrian). For example, small shops that are located along the proposed roads (Section Error! Reference source not found.) may potentially benefit from the rehabilitation activities as workers will buy food and drinks from these small shops. In addition, local garages will benefit from increased business in vehicle and equipment maintenance and residents will benefit from the rent fees of the offices and residences as well as vehicle and equipment parking area. The potential influx of workers will also increase economic activity in the area as they will likely purchase their daily requirements from the surrounding shops. This will have a ripple effect within the communities where the roads will be rehabilitated. This impact is, however, temporary and jobs will be discontinued as soon as rehabilitation works are complete.

As such this impact on economic activity in the region is considered as a positive impact (P).

# 5.3 Potential Environmental Negative Impacts during Rehabilitation

Most impacts resulting from the project will occur during the road rehabilitation phase. However, most of these impacts are temporary for the duration of the works.

#### 5.3.1 Water and Soil Quality

Contamination of soil, underground and surface water from the rehabilitation of the proposed project might occur as a result of several activities. These include the improper disposal of solid waste and excavated material, inappropriate discharge of liquid waste, wastewater, accidental oil and chemical spillages, and diversion of contaminated rainwater runoff from the project site. Site visits

showed that there are no water resources alongside the proposed roads. As such, if the generated solid waste and liquid waste were not contained properly, surface water pollution might occur through the transport of pollutants such as debris and suspended solids into the river and water bodies through runoff especially that there are seasonal water streams around the proposed road Kefraya intersection-Barouk Jib Janine road (L3-BW-RD01a) and road Yohmor- Qellya (L3-BW-RD06b) as shown in Figure 4-2 and Figure 4-3.

A detailed description of the sources of pollution along with the associated activities is listed below:

## 5.3.1.1 Liquid Waste from Rehabilitation

Major rehabilitation activities that lead to the generation of liquid waste include:

- Concrete mixing for the retaining walls and sidewalks;
- Excavation road sections that are in severe conditions generating runoffs contaminated with suspended solids, especially during rainy days if the rehabilitation work will start in the fall season;
- Storm water runoff that contains high amounts of suspended solids.

This liquid waste might pollute nearby water courses, streams and soils if not discharged and managed properly.

#### 5.3.1.2 Wastewater

Workers will be needed during the rehabilitation of the proposed roads and its associated works. As such workers will generate wastewater during the entire rehabilitation phase. If the wastewater, generated from the workers' accommodation sites or porta cabins, was not managed to be discharged in specific tanks or connected to existing sewage network, nearby surface water bodies might be polluted with high organic loads especially where water was identified based on the hydrological map (4.1.3), there are seasonal water streams around the proposed road Kefraya intersection-Barouk Jib Janine road (L3-BW-RD01a) and road Yohmor- Qellya (L3-BW-RD06b).

#### 5.3.1.3 Accidental Spillage

Water and soil can be polluted as a result of accidental oil and lubricant spills from the equipment used for rehabilitation of the roads. The spills may occur from the transportation of oil and lubricant and during re-fueling of oil supplies for machinery generators. Accidental spill of oils may occur and contaminate the underground water resources especially in the case where soil layers are permeable to these materials that could be easily infiltrated. The spills may also affect water quality of the water bodies during the rehabilitation of the proposed roads affecting negatively the seasonal water streams along road Kefraya intersection-Barouk Jib Janine road (L3-BW-RD01a) and road Yohmor-Qellya (L3-BW-RD06b).

#### 5.3.1.4 Solid Waste Generation

The rehabilitation activities of the roads may generate solid waste from construction workers, construction materials such cement and their resulting empty bags, electrical wiring, rebar, wood and piles of sand, ruined asphalt and dirt due to excavation. Inappropriate waste handling and improper disposal practices of this type of waste may result in ground and surface water contamination due to leaching and runoffs, hence, reduction in overall water quality. In addition, these materials could be directly discharged into the nearby water courses of roads. Furthermore, in

the case of an accidental event of improper disposal of solid waste, inappropriate discharge of wastewater and accidental spills (fuel, oil) can have a negative impact on the soil quality.

As such, the impact on the water and soil quality in the area of the proposed project during rehabilitation is evaluated as negative (N).

## 5.3.2 Air Quality, Noise and Light

The machinery and vehicles used during the rehabilitation phase produce air emissions and gases that can temporarily affect local air quality. In general, air emissions generated from the combustion of diesel used by machinery and vehicles contain particulate matter, Benzene, Toluene, Xylenes, Ozone, Nitrogen Oxides, and Sulfur Oxides, Carbon Dioxide and Carbon Monoxide.

Rehabilitation activities, movement and transportations practiced by heavy machinery on surfaces generate particulate emissions such as dust that can affect the local air quality. Fugitive dust emissions could disturb many receptors including workers and the residents especially where the proposed road (L3-BWB-RD06b) passes through the densely populated residential areas in Yohmor. The proposed roads are also located near Pine, Eucalyptus and Olive trees that dominated the majority of the sides of the proposed roads. As such, this type of vegetation will be disturbed by the different rehabilitation activities and all the resulting emissions. The generated emissions include dust and particulate matter that accumulate at the surface of the leaves thus affecting the photosynthesis process. The significance of dust emissions is highly dependent on the wind conditions during the rehabilitation phase. In the case of an accidental event of open burning of solid waste or other material on site could release emissions accompanied by toxins. It is worth to mention that some of the road sections in Bekaa West Caza require new pavement. At these stations identified in Section 3.2, the impact on the air quality will be higher than at sections where only patching and overlay is required.

The only road sections in Bekaa West Caza that require new pavement are Station 4+700 to 4+900 and Station 6+500 to 8+540 of road Yohmor- Qellya (L3-BW-RD06b).

As such, during rehabilitation, the impact on the air quality in the area of the proposed project is evaluated as negative (N).

As for odor emissions during the rehabilitation phase, the improper storage and disposal of solid wastes and the accidental liquid waste leakages will lead to odor emissions. It is important to note that the improper disposal is not an adopted measure but rather an accidental one.

Thus the generation of odor emissions during rehabilitation is considered a negative impact (N).

Noise will be generated during the rehabilitation of the proposed roads and its associated works. These activities include transportation or delivery of raw materials, trucks movement, concrete mixing, excavation, and operation of heavy vehicle movement such as excavators, stabilizers, pneumatic drills and stone crushers. All these activities require heavy construction machineries and onsite equipment. A list of major machineries and equipment along with their noise levels decibels (dB) is shown in Table 5-1.

Table 5-1: Noise levels emitted from Construction Machinery and Equipment

Machinery/Equipment	Noise Level at 16 m (50 ft) from source in dB (A)
Loader	80

Machinery/Equipment	Noise Level at 16 m (50 ft) from source in dB (A)
Concrete Mixer Truck	85
Dump Truck	84
Pile Driver	95
Excavator	80
Pneumatic tyred roller	85

Source: Knauer et al., 2006

Therefore, noise from rehabilitation will likely temporarily disturb the workers and town residents of densely populated areas in Yohmor through which the proposed road Yohmor- Qellya (L3-BW-RD06b) passes. Noise from rehabilitation will also affect the animals and birds that use the area for foraging and breeding. However, noise levels are highly dependent on the extent and duration of the rehabilitation activities and are temporary and specific to the rehabilitation phase.

Moreover, during the rehabilitation phase of the project roads, the machinery lights and artificial lights might be used in the periods of insufficient natural lights. This might disturb the passers-by, people living in the residential areas as well as animals that might pass. However, this will likely be temporary as the rehabilitation works won't be extended to the night period.

Thus the generation of nuisances-noise and lights is considered a negative impact (N).

## 5.3.3 Use of Natural Resources

## 5.3.3.1 Energy and Water Consumption

During the rehabilitation phase high consumption rates of fossil fuel is required for the operation of heavy machinery, generators and other construction equipment, thus contributing to overconsumption and depletion of fuel. In addition, water is needed for different processes in the rehabilitation activities. It is needed for concrete mixing, cleaning of tools and the used machinery, dust suppression, and earth works activities. Energy and water consumption in the rehabilitation site may be overused causing overexploitation of energy and water resources. This impact is evaluated as negative (N).

#### 5.3.3.2 Natural Material Sourcing

The proposed project requires the use of borrow material such as aggregates and sand. As such, any potential excavation of lands for the extraction of borrow material may result in removal of land resource. This leads to the change in the morphology of the land. In some cases, the change might be severe whereby the soil losses its fertile top layer affecting the productivity of the area. However, illegal quarries will not be used by local contractors to provide the project with the required borrow material. Hence this impact is considered negative in nature (N).

#### 5.3.4 Land Cover

The rehabilitation of the proposed roads will not change the land use of the area since the roads already exist and the REP aim is to rehabilitate it. However, at certain sections some shrubs and trees cover may be removed to be replaced by the rehabilitated sidewalks or retaining walls thus losing some of the vegetation around the proposed roads. It is worth to mention that these shrubs or trees will not be removed before getting a permit from the MoA which is usually given conditional to the reforestation or a compensation paid by the contractor to the MoA in order to buy a number of new

plants. However, in this proposed project trees will not be removed. As for the shrubs, in case of removal, these are not of significant importance, thus the impact is evaluated as neutral (O).

## 5.3.5 Biological Environment (Flora and Fauna)

As mentioned in Section 4.2, during the site visits, many trees were observed such as the Pine trees, Eucalyptus and Olive trees that were present alongside the proposed roads. While some of these trees are not expected to be affected during project rehabilitation as they are located outside the road delimitations, others might be affected as they are located within the road delimitations. Yet, the period of rehabilitation is not permanent. In addition, most of the area is dominated by a natural low vegetation cover. Moreover, none of these trees species is considered as endangered.

However, trees will not be removed within the area of the proposed project. Shrubs might be removed when necessary to carry out the rehabilitation works of the proposed road. In addition, the main rehabilitation activities that may have a negative effect on the flora of the study area are the activities of heavy machinery movement on unpaved roads and removal of deteriorated asphalt layers. As such the dust generated from these activities will not have a significant impact on the flora in the project area. The rehabilitation phase is a short-term phase and the impacts of such activities will disappear as soon as the work is completed.

The impact of the rehabilitation activities is therefore assessed as slightly negative (N).

As for the fauna, the animals that are present in the area and may approach or cross the proposed roads have the tendency to be disturbed and escape due to the noise and vibrations emanating from the undertaken activities as well as from the sources of light and generated dust. Nevertheless, this phase is temporary and the disturbance impact will diminish as soon as this phase ends. This impact is considered negative (N).

#### 5.3.6 Visual Intrusion

As mentioned previously this project will not change the landscape of the area since the roads already exist. However, the project contractor will try to the extent possible to prevent visual intrusion for nearby people due to the presence of heavy equipment and machinery, as well as sources of light, during the rehabilitation works. This impact is temporary and will diminish as soon as the project is completed and is considered as a neutral impact (O).

## 5.3.7 Existing Infrastructure

The rehabilitation works may impact existing below ground infrastructure including utility cables (phone, electricity, internet), sewage, and water networks. Unplanned digging and milling of deteriorated road pavement may damage the existing infrastructure that is possibly serving nearby areas and residents. This damage will interrupt the functioning of utility cables and will cut-off the operation of water and sewage networks. Consequently, the supply of water to nearby areas will be affected and residents or passengers may smell bad odors from contaminated water accumulated within the broken sewage network. This impact is temporary and will diminish as soon as the project is completed and is considered as slightly negative impact (N).

# 5.4 Potential Socioeconomic Impacts during Rehabilitation

#### 5.4.1 Potential Labor Influx

Sexual exploitation and abuse (SEA) induced by the potential labor influx and sexual harassment (SH) in the workplace are potential gender-associated impacts that may arise during the project rehabilitation phase. These impacts will most likely occur due to labor mobilization and the unfamiliar cultural and social settings. Moreover, social interactions between workers living in the area (in rented apartments), surrounding communities, local vendors and sellers can cause culturally insensitive behavior and relationships leading to gender-based violence (GBV) and sexual exploitation and abuse incidents (GGITR & GTGDR, 2018). Yet, the contractor will maximize efforts to hire local workers in order to prevent labor influx. If the latter is needed, it will be minimized as much as possible. This impact is considered to be negative (N).

#### 5.4.2 Traffic

The REP rehabilitation works will not close or shutdown any road under study. The proposed rehabilitation activities and on-site traffic management may pose a challenge for the circulation proposed roads. As a result of rehabilitation works, the road width might become narrower and might experience a delay in traffic. Moreover, the movement of heavy machinery and rehabilitation activities may lead to temporary traffic jam or might result in accidents and cause inconvenience to the people using those roads especially at densely populated areas such as the village Yohmor along the road Yohmor- Qellya (L3-BW-RD06b)

Although there is no educational institution, health centers or cultural heritage sites along the proposed roads, these roads might be used to reach other such facilities and sites in the region. Thus, the rehabilitation works may indirectly impact the traffic movement and access to these sites.

In addition, traffic could be disrupted by the rehabilitation activities throughout traffic diversions, detours. This would be the case if the Contractor will be obliged to temporary close the road. As mentioned before, the location of these detours will be specified by the contractor during the rehabilitation phase. However, all detours (if needed) will be on existing alternative roads (public domain properties) and there is no need to use or rent land to create the detour. These impacts are temporary and will vanish as soon as the project is completed. As such, this impact is assessed as a negative impact (N).

#### 5.4.3 Social Tension

In case of potential labor influx, social tensions may arise between local and foreign workers should the former perceive that most of the job opportunities created are being offered to foreign workers. Social tensions between locals and foreign might also arise if they are not equally compensated as per the scale of market price rates. In addition, discrimination by the local community of foreign workers residing in residential buildings (in rented apartments) may have a negative impact on the wellbeing of these workers. There needs to be transparency, good communication and outreach, and robust GRM during project implementation to prevent, minimize or mitigate this perception. This impact is considered to be negative (N).

## 5.4.4 Child Labor

During rehabilitation works, it is possible that the contractor may recruit children who are under the legal age as workers on the site, especially in the case of the day laborers. Without proper mitigation and enforcement measures, this impact would be considered as a strongly negative impact (2N).

## 5.4.5 Cultural Heritage

The project is not expected to result in any impacts on cultural heritage and archaeological sites as the proposed roads are not located near these sites. Yet the proposed roads might be used to reach heritage and religious sites located in the region but not along the proposed roads (i.e Kefraya church) and the rehabilitation works may impact the traffic movement and accessibility to these sites. The impact is slightly negative due to the unlikeliness to occur (N)

## 5.4.6 Accessibility

During the rehabilitation activities, some of the trade and supply flows of goods will be disturbed in the project area and due to the possible detours and diversions. Moreover, women within the project area might be affected from the presence of rehabilitation activities and workers along the proposed roads. The mobility of women working in different fields such as agriculture and livestock may be affected. This impact is therefore considered negative (N).

#### 5.4.7 Economic Activities

As mentioned previously, different surroundings were observed during site visits. For example, along road (L3-BW-RD01a), very few minimarkets, a gas station, aluminum and steel shops, and a car repair shop were seen along. There were also residential buildings with 2 or 3 stories, in addition to an army point. As for the road Yohmor- Qellya (L3-BW-RD06b), there were very few shops and residential buildings (Table 4-7). However, this proposed road passes through a quarry at S2900. This road also has an army point and a gas station.

During the rehabilitation phase, the economic activity of these existing shops might be affected due to change of accessibility, the possible detours and diversions, presence of excavation activities and heavy machinery near those shops causing nuisance to the shops owners and visitors. Nevertheless, this impact will be limited for the duration of works on that section of the road. In addition, there are no expected physical impacts on houses or shops along the road, as the works are limited to the road corridor only and therefore there will be no encroachments on any private property. It is worth to mention that the shops are not located directly on the road alignment (usually there is a car parking space separating it from the main road alignment) and therefore access is not expected to be disrupted. This impact is therefore considered negative (N) and temporary as the livelihood will be enhanced once the road is rehabilitated.

On the other hand, as mentioned previously in Section 5.2, small shops are expected benefit from the rehabilitation activities as workers may potentially buy food and drinks from these small shops. Therefore, the community affected by the roads under study is not expected to experience neither an economic displacement (loss of assets or loss of access to assets that leads to loss of income sources or means of livelihood) nor any physical impacts or any potential damage to the existing facilities.

It is important to note that no land acquisition will take place for the proposed project in Bekaa West Caza and that the identified shops are not expected to close during the rehabilitation works.

However, proper mitigation measures mentioned in section 6.3.1.1 need to be implemented by the contractor to minimize any nuisances from the construction activities such as noise and dust emissions. These are only expected for a short duration.

# 5.5 Potential Health and Safety Impacts during Rehabilitation

## 5.5.1 Occupational Health and Safety

During summer, high temperatures could cause heat stress and dehydration to some of the workers. Accident and injuries to workers and the public may be caused by commuting accidents, falls, electric shock from street light repairing activities, mishandling of machinery and other rehabilitation related accidents. The high noise generated from the machinery could damage the hearing of the workers and dust generation from the different rehabilitation activities, movements and transportations may cause respiratory problems for workers on site if appropriate personal protection equipment are not being used. As such most of the health problems that might affect the workers results from the generated air pollutants at the construction site. The following are potential airborne health risks along with the associated rehabilitation activities:

- Acute respiratory disorders, lung and heart diseases due to the generation of particulates from vehicular emissions and constructional machinery that operates on fuel as well as silica in dust from the earth agitated by heavy machinery on unpaved roads.
- Acute irritation of the upper airways resulting in coughs and cold from large particulates.
- Acute manifestations including inflammatory conditions like bronchitis, bronchiolitis and pneumonia which may be rapidly fatal from the inhalation of small size particulates (2.5u to 10u).
- Pollutants such as SO<sub>2</sub>, NO<sub>2</sub> and CO emitted from vehicular emissions contribute to respiratory ill health.
- Long term exposure is associated with chronic lung diseases such as lung cancer and silicosis (GoG-MRH, 2017).

Other health related effects that are associated with the generation of dust includes irritation of mucous membranes or allergic reactions that might be harmful to the eyes and skin (GoG-MRH, 2017). Thus occupational health and safety impacts for the workers and nearby residents are evaluated as a strongly negative impact (2N).

Occupational health risks at construction sites also include:

- Over-exertion and ergonomic injuries from repetitive motion, lifting heavy objects, or working in an awkward position;
- Slips and falls on the same elevation due to the presence of loose construction materials, oil or liquid spills, and unorganized electrical cords and ropes on the ground;
- Falls from elevation associated with working with ladders (especially when rehabilitating street lights) causing of fatal or permanent disabling injury;
- Direct injuries due to the movement of trucks and lifting equipment in the movement of onsite (WB-IFC, 2007).

### 5.5.2 Public Safety

Residents of villages may be injured as a result of activities associated with the rehabilitation of the proposed roads in the nearby towns. In fact, these activities can lead to car accidents especially when safety and road rerouting signs are not installed properly. Accidents are also more likely to occur with the local residents who are not familiar with presence of heavy equipment and machinery. In

addition, the generated dust and noise from the rehabilitation activities can also cause health problems to nearby residents. Since this impact will vanish as soon as the project is complete, the impact of public safety is considered temporary and negative (N).

## 5.6 Potential Positive Impacts during Operation

#### 5.6.1 Socioeconomic Environment

#### 5.6.1.1 Economic Activities

Once the project is completed the improved infrastructure will encourage new business opportunities and marketing activities in project region. Moreover, during the public hearing the women mentioned that the bad conditions of the roads have limited their movement from village to another and have limited their shopping activities from neighboring villages. All woman mentioned that the lack of lightening on the project roads has regularly prevented them from driving along these roads especially in the sections that do not have any residential areas, hence, women are scared to drive along these obscure roads. Female participants believe that the rehabilitation of roads will improve the access to education and healthcare facilities especially for women and children and it will benefit from the new business opportunities.

Tourism is expected to increase in the region since the improvement of the road infrastructure conditions in the region will attract more visitors (WB/GoKP/IDA, 2019)..

As such, this impact on economic activities in the region is considered as a strongly positive impact (2P).

#### 5.6.1.2 Traffic and Road Safety

The rehabilitation of the roads including adding adequate traffic signs for stoppage give ways as warning signs, mirrors at sharp edges, and other regulatory and warning signs will improve road conditions resulting in a smoother vehicular movement providing safer conditions for locals and tourists to commute. Thus, this is evaluated as a positive impact (P). This issue is addressed further in Section 5.8.1.

## 5.6.2 Cultural Heritage

There is no evidence of any historical vestige in the location of the proposed roads. Thus the proposed project will not impact the cultural heritage of the region. However, the improvement of road conditions will enhance touristic activities to historical and archaeological landmarks and worship places in the Caza. Thus it is assessed as a positive impact (P).

# 5.7 Potential Negative Environmental Impacts during Operation

## 5.7.1 Soil & Water Quality

The rehabilitation of the already existing roads will not have major negative impacts on groundwater and surface water during the operational phase. However, some accidental oil spills might be released from vehicles, oil tankers and infrequent spills in the service areas. Such spills contain high oil and grease content and could be transported through runoff into nearby surface and groundwater bodies during heavy rain events. Although the project will include the rehabilitation of drainage system, these systems could be blocked by sediments and debris leading to storm water overflow. If

overflow occurs, this water might be transported into nearby water bodies and soils. This impact is occasional and restricted up to the road surface nature.

As such, the impact on the water quality in the area of the proposed project during operation is evaluated as negative (N).

## 5.7.2 Air Quality

The rehabilitation of the proposed roads will improve the road condition thus reducing traffic related emissions by inducing a smoother traffic flow in the project area. Nevertheless, in the long run, as business opportunities will increase and different establishments will be newly constructed along the rehabilitated roads traffic levels might increase leading to increased vehicular pollutant levels (CO, NOx, SOx, PM<sub>10</sub>) in the area. The increase of such pollutants in the atmosphere may cause public health risks and other impacts on the environment.

As such, during operation, the impact on the air quality in the area of the proposed project is evaluated as negative (N).

#### **5.7.3** Noise

During the operation, noise is expected to arise due to traffic related noise pollution; vibrations from engines and tires and use of pressure horns. Noise pollution might disturb wildlife and nearby residential areas. This impact is permanent and negative in nature (N).

#### 5.7.4 Use of Natural Resources

## 5.7.4.1 Energy and Water Consumption

Energy will be consumed during the operation phase for lighting purposes thus slightly contributing to the depletion of natural resources if the new lighting infrastructure was not based on renewable energy. In some cases, the cleaning of the roads include washing by water thus consuming a significant amount of water. However, this type of cleaning is infrequent and will not cause depletion in the water resources if properly used.

Thus the impact of energy and water consumption is evaluated as a negative impact (N).

#### 5.7.5 Biological Environment

Improving the conditions of the proposed roads will increase the traffic load in the area. As a consequence, if some animals cross the roads they might be exposed to direct mortality or avoidance behavior. The probability of crossing these roads is higher at night and the possible animal hitting accidents will be lower. However, this impact won't affect drastically the condition as the road and this impact already exist.

As for the terrestrial ecosystem, the increase in traffic will lead to increased exhaust emissions from the vehicles passing through the proposed roads thus affecting the life cycle of the trees and vegetation around the roads.

Thus the impact on the biological environment is evaluated as a negative impact (N).

#### 5.7.6 Visual intrusion

As the project is the rehabilitation of existing roads in Bekaa West Caza, the surrounding environment, vegetation, and the aesthetical value of the surrounding areas is not likely to be significantly affected. The impact is therefore evaluated as neutral (O).

# 5.8 Potential Health and Safety Impacts during Operation

## 5.8.1 Traffic and Road Safety

After the rehabilitation of the proposed roads an increase in traffic rates will occur as people will frequently use the rehabilitated roads. In addition, improving the conditions of the road will lead to enhanced vehicular movement and speed thus increasing the chances of road accidents. However, installing safety walls, safety signs, speed limit signs and speed bumps along the proposed roads will decrease the possibility of such accidents and protect pedestrians. In addition, the law enforcement in Lebanon is not always implemented in the country and limited law enforcement is anticipated in Bekaa West. As such, this impact is evaluated as negative (N).

# 5.9 Summary of Potential Impacts

After evaluating the potential negative and positive impacts that might arise from the proposed project during both phases (rehabilitation and operation), it was concluded that most of the negative impacts will occur during the rehabilitation phase. These impacts are mainly related to the disruption of nearby residents from the rehabilitation activities along with some impacts on the surrounding environment such as deterioration of soil and water quality if the generated wastewater and solid waste were not managed properly. In addition to the negative impact on the air quality that might arise as a result of heavy rehabilitation activities especially where new pavement is proposed for the roads. On the other hand, job opportunities will be created to the local community during the rehabilitation. It is worth to mention that these impacts are short in term and will disappear as soon as the project is completed. As for the operational phase, the assessed socioeconomic impacts were mostly positive in nature in terms of livelihood improvement within the project area. However, on the long term the proposed project will contribute to increasing vehicular pollutant levels (CO, NOx, SOx, PM<sub>10</sub>) in the area as well as traffic related noise causing public health problems and other impacts on the environment. Table 5-2 and Table 5-3 summarize the impacts during the rehabilitation and operations phases.

Table 5-2: Summary of Impacts during Rehabilitation Phase

Impact	Media	Nature					
	Environmental						
Air pollution from emissions of machinery, trucks or open burning activities	Air, nearby communities and workers	N					
Dust pollution from rehabilitation and excavation activities	Air, nearby communities	N					
Noise pollution a result of transportation or delivery of raw materials, trucks movement, concrete mixing, drilling, construction and operation of heavy vehicle movement such as excavators	Nearby communities and workers	N					
Disturbance of nearby areas and animal escape from noise and vibrations	Biodiversity and sensitive habitats	N					
	Water resources, soil, nearby communities	N					

Impact	Media	Nature
workers, water coming from cleaning of		
machines and equipment		
Reduction in overall surface water quality		
due to improper disposal of construction		
waste		
Water pollution due to accidental spill of		
oils and chemicals		
Contamination of soil from accidental	Soil, subsoil and land	N
spills of oils and chemicals on the soil		
from machines and trucks and from		
transportation of chemicals and oils		
Improper disposal of cut volume may	Water resources	N
cause contamination of water bodies in		
rainy weather		
Surface water and soil pollution from	Water resources, soil, subsoil and land	N
improper disposal of solid waste		
generated from workers and the used		
materials, construction waste from		
excavation and drilling activities		
High consumption rates of electricity,	Energy resources	N
fossil fuel, etc. contributing to		
overconsumption and depletion of fuel		
High consumption rates of water for	Water resources	N
construction related activities	Water resources	
Over extraction of borrowing material and	Soil, subsoil and land	N
depletion of natural resources (sand,	Son, subson and land	
aggregates,)		
Tree and floral species disturbance near	Biodiversity and sensitive habitats	N
the site during rehabilitation activities	blodiversity and sensitive habitats	
Disturbance of animals in the area	Biodiversity and sensitive habitats	N
Potential damage to existing	Existing infrastructure and nearby	N
infrastructure	communities	14
imiastructure	Socioeconomic	
Creation of job opportunities for local	Local workers, socio-economic activities	P
communities	Local Workers, socio economic activities	•
Local garages will benefit from the	Nearby communities, socio-economic	Р
equipment oil maintenance and residents	activities	r
will benefit from the rent fees of the	activities	
offices and the equipment parking area.		
Small snack shops and coffee stations are	Shop owners/renters	P
expected to benefit from workers buying	Shop owners/renters	r
food and drinks		
Potential labor influx	Foreign Workers	N
Potential social tensions due to	Foreign Workers	N
discrimination from the local community	Foreign Workers	IV
against the foreign workers in the event		
of potential labor influx.		
Social tensions in the event of potential	Local and foreign workers	N
labor influx as a result of perception that	Local and foreign workers	IN .
foreign workers being offered a major		
proportion of the jobs created by the		
proportion of the jobs created by the project		
Potential child labor for construction	Local and foreign children	2N
activities	Local and loreign children	ZIV
	Nearby communities, socia associa	N
Traffic congestion in the concerned towns due to transport of construction	Nearby communities, socio-economic activities	IN .
materials, the material that may fall or	activities	
due to temporal road closure		
and to temporal road closure		

Impact	Media	Nature
Potential occurrence of sexual	Nearby communities	N
exploitation and abuse and GBV incidents		
inducted by labor influx		
Disruption of local community to access	Nearby communities and socio-	N
services due to construction activities and	economic activities	
temporal road closure		
Disruption to access to shops as a result of	Shop's owners	N
rehabilitation activities and temporary		
road closure thus affecting livelihood of		
shop's owners and the recreational site		
visitors		
Material falling from vehicles during	Nearby communities	N
transport may cause traffic accidents or		
congestion		
Commi	unity and Workers Health and Saf	fety
Accident and injuries to workers because	Workers	2N
of construction activities risks and injuries		
include: respiratory health risks, over-		
exertion and ergonomic injuries, slips and		
falls		
Injuries from car accidents due to the	Nearby communities	N
presence of construction sites and closure		
of some roads		
Dust generation and noise may cause	Nearby communities	N
health related problems to nearby		
residents		

Table 5-3: Summary of Impacts during Operation Phase

Impact	Media	Nature			
Environmental					
Increased vehicular pollutant levels in the area causing public health risks and other impacts on the environment	Air, Nearby communities	N			
Noise pollution from traffic related noise pollution; vibrations from engines and tires and use of pressure horns disturbing wildlife and nearby residential areas	Nearby communities, biodiversity and sensitive habitats	N			
Depletion of natural resources (fuel) used for street lighting purposes	Energy resources	N			
Disruption of animals movement leading to direct mortality or avoidance behavior as a result of increased traffic load in the area	Biodiversity and sensitive habitats	N			
Possible oil spills events transported through runoff and storm water overflow polluting nearby surface and groundwater bodies	Water resources, soil, subsoil and land, nearby communities	N			
Accident occurrence due to the enhancement of vehicular movement resulted from the improvement of road conditions	Socio-economic activities, nearby communities	N			
	Socioeconomic				
Encouragement of new business opportunities, and marketing activities in project region, the increase in land	Socio-economic activities, nearby communities	2P			

values and facilitate the access to		
services and improve the living standards		
Improvement in road conditions due to	Socio-economic activities, nearby	P
installation of proper safety signs	communities	
Enhancement of tourism	Socio-economic activities, nearby	P
	communities	
Comm	unity and Workers Health and	Safety
Increased traffic, accidents rates and risk	Socio-economic activities, nearby	N
on pedestrians,	communities	

# 6. MITIGATION OF ENVIRONMENTAL AND SOCIAL IMPACTS

This section outlines the measures required in order to mitigate all impacts identified in Section 5 as well as ensure proper monitoring. These measures have been included in an Environmental and Social Management Plan (ESMP).

# 6.1 Environmental Mitigation Measures during Rehabilitation

## 6.1.1 Soils and Water Quality

The contractor should install temporary structures (i.e. barriers) to prevent runoff from reaching nearby water courses and avoid working in rainy weather. The contractor should also ensure that the volume of cut will be disposed properly during the rehabilitation phase in controlled dumpsites to be identified by the contractor in coordination with the relevant municipality. It is also recommended to reuse the excavated material whenever possible. In addition, the contactor should ensure that proper waste management practices are being implemented and train workers on waste reduction procedures including reuse or recycle the generated waste whenever possible.

As for the wastewater generated from the workers on site, it is important to ensure the installation of the porta cabin toilets. These toilets should be connected to the existing network or to the polyethylene tank if sewerage network is not available within the project site. The collected wastewater in the polyethylene tank should be discharged into nearby operational wastewater treatment plants if any. In addition, the discharge of wastewater into nearby water courses should be prohibited under any condition especially that there are seasonal water streams around the proposed road Kefraya intersection-Barouk Jib Janine road (L3-BW-RD01a) and road Yohmor-Qellya (L3-BW-RD06b).

In addition, the contractor should present and abide by a spill prevention and management plan that includes the following:

- Proper handling of chemical and oil on a paved ground;
- Used oil or chemical must be stored in an appropriate area until it's collected and disposed in licensed sites;
- A spill response plan including a spill clean-up procedure should be present at the
  construction site and all workers should be trained in order to implement it in case of
  accidental spillage;
- The reduction in use of chemicals and the regular maintenance of the used vehicles and machines:
- A spill collection tank must be installed under generators and specific equipment
- Used oil from occasional maintenance of machinery should be collected in specific containers and stored on concrete ground

#### 6.1.2 Air Quality

In order to reduce the project's impact on air quality, the following mitigation measures must be implemented:

- Vehicles, equipment and machinery used during rehabilitation should be regularly maintained;
- Mix material in an enclosed space;
- Open burning of solid waste must be prohibited;

- Vehicles must move at a low speed on unpaved (20-30km/h);
- Loading of raw material should be done under dust preventive measures (i.e. water sprinkling);
- Raw material storage areas should be covered;
- Water should be sprinkled in order to suppress dust. During windy weathers, dust generating activities should be stopped;
- Transported material should be covered.

#### 6.1.3 Noise

In order to reduce and control the noise generated during the rehabilitation phase especially in residential areas such as Yohmor village along road Yohmor – Qellya (L3-BW-RD06b), the following mitigation measures must be implemented:

- Regular maintenance of all noisy equipment and machinery. This includes changing lubricants, replacing damaged parts, and installing mufflers;
- Drilling and excavation activities should be executed only during working hours;
- Heavy machinery such as percussion hammers and pneumatic drills should not be used during the night without prior approval of the municipality or client.

## 6.1.4 Use of Natural Resources

Several mitigation measures can be implemented in an effort to reduce natural resource depletion and consumption. These measures include:

- Use water efficiently and reduce water wastage whenever possible;
- Regular site inspection to detect water leakages;
- Whenever possible, use dry-cleaning instead wet cleaning;
- Training and awareness should be raised to workers concerning water usage best practices and water conservation;
- Water use for rehabilitation activities should be obtained in such a way that doesn't disturb
  the water availability and supply to the existing communities;
- Regular maintenance of the generators and trucks;
- The light in the offices must be shut down during the night when offices are not in use;
- Construction workers must be trained and provided with awareness sheets on efficient energy use;
- Machinery and equipment must be turned off when not in use;
- Ensure that the borrow material are extracted from legal quarrying sites;
- Avoid agriculture land for borrow materials.

#### 6.1.5 Land Cover and Biological Environment

As mentioned earlier, the flora within the project site will not be significantly affected; however, it is important to suppress dust by sprinkling water during rehabilitation especially when rehabilitation activities generate significant amounts of dust. It is also recommended not to undertake dust emitting activities during windy weather. This can minimize the impact of dust accumulation on nearby trees.

Moreover, in case of any tree removal, ensure that the contractor will get a permit from the MoA prior to the removal on any tree which is usually given conditional to the reforestation or a compensation paid by the contractor to the MoA in order to buy a number of new plants.

As for the fauna, the following mitigation measures must be implemented:

- Maintenance of vehicles and machinery;
- Drilling, excavation and any other noisy activity only during working hours;
- Prohibit solid waste disposal into nearby areas.

#### 6.1.6 Visual Intrusion

Although visual intrusion during the rehabilitation phase is temporary and will diminish at project completion, some mitigation measures must be implemented during this phase to minimize the impact of visual intrusion on nearby residents. These measures include:

- All sources of light must be shut down during night time to avoid disturbance from light pollution at night;
- Green landscape areas must be preserved whenever possible.

## 6.1.7 Existing Infrastructure

The impacts on the existing infrastructure were assessed as temporary and were considered as neutral. Following are the mitigation measures:

- Regular coordination with relevant municipalities and authorities should be done in order not to affect existing infrastructures (water, wastewater networks, phone cables...).
- Splitting works into the road segments will be done to ensure quick progression through roads while causing minimal disruption to traffic.

# 6.2 Environmental Mitigation Measures during Operation

### 6.2.1 Water and Soil Quality

The rehabilitation of the already existing roads will have minimal negative impacts on groundwater and surface water during the operational phase. Although the project will include the rehabilitation of drainage system, however, local authorities are responsible for regularly maintaining these systems in order to prevent the storm water runoff carrying pollutants, deposits and residues from road surfaces and reaching at the end surface and groundwater water resources and soil and to prevent their blockage and storm water overflow. It is recommended to maintain this system especially before the start of the rainy season and continually collect solid waste in order to prevent the blockage of the drainage system.

## 6.2.2 Air Quality

The following mitigation measures must be implemented in order to reduce traffic related pollutant emissions:

- Ensure that the road is regularly maintained to ensure good surface conditions;
- Fixing speed limit along then roads;
- Frequent air quality monitoring must be done along the roads area to ensure that ambient air quality parameters are within the standards.

#### **6.2.3** Noise

Mitigation measures that should be implemented in order to minimize the traffic related noise sound signs should be placed near sensitive areas to prevent people from using the pressure horns.

## 6.2.4 Use of Natural Resources

The following mitigation measures must be implemented in order to reduce the impact on natural resources:

- If possible, use eco-friendly light bulbs as during the operation phase of the project this will reduce the consumption of energy;
- Cleaning activities that requires a lot of water must be replaced by dry cleaning techniques.

## 6.2.5 Biological Environment and Land Resources

In order to minimize the impact on the existing biological environment the following must be implemented:

- Install signs such as speed limit signs and animal crossing signs at areas where animals (i.e. cats, sheep, goats, dogs) cross from one side of the road to another;
- Prohibit solid waste disposal in undesignated locations areas;
- Ensure that the road is regularly maintained to ensure good surface conditions.

#### 6.2.6 Visual Intrusion

As the project is the rehabilitation of existing roads in Bekaa West Caza, the surrounding environment, vegetation, and the aesthetical value of the surrounding areas is not likely to be significantly affected. Hence no mitigation measures are proposed.

# 6.3 Social Mitigation Measures during Rehabilitation

#### 6.3.1 Socioeconomic

#### 6.3.1.1 Economic Activities

The following mitigation measures are proposed to prevent any disturbance to the local community:

- Warn the staff strictly not to involve in any unethical activities and to obey the local standards and cultural norms;
- Select specific timings for the rehabilitation activities especially near residential areas;
- Ensure that the generated solid waste and liquid waste is disposed or discharged of in an environmentally friendly way and in selected areas;
- Ensure GRM is accessible to local communities and workers to send their suggestions, concerns and complaints.

Moreover, as mentioned earlier, the owners of the identified shops mainly along both roads, road Kefraya intersection - Barouk Jib Janine (L3-BWB-RD01a) and road Yohmor- Qellya (L3-BW-RD06b), and the visitors within the project site will be affected during the rehabilitation phase. Note that there were no worship places, schools and medical centers in proximity of the proposed roads. Some mitigation measures must be implemented during this phase to minimize this impact such as:

- Install temporary structures (wooden boards) from the road to the shops and gas stations in case access to them was blocked;
- Maintain a passing corridor within the alignment to grant access to nearby properties
- Ensure that access to small snack and coffee stations is not blocked by installing wooden boards where necessary
- Inform the shops' owners ahead of time about rehabilitation date and coordinate with relevant municipalities
- Proper installation of sign boards;
- Timely completion of the rehabilitation phase;
- Proper communication and coordination with affected shop owners and robust GRM which should be widely disseminated before project implementation;
- Ensure that the GRM is fully functional and operational.

#### 6.3.1.2 Potential Labor Influx

The proposed project is not expected to cause labor influx. Yet, the contractor needs to implement measures to prevent SEA/SH prior to project rehabilitation as follows:

- Draft Codes of Conduct and the guidelines for a Gender Based Violence (GBV) and Violence Against Children (VAC) Action Plan;
- Ensure that workers at the rehabilitation site understand and sign the Code of Conduct, presented in annex 2 that targets GBV risks, specifically Sexual Exploitation and Abuse and/or Sexual Harassment induced by labor influx, and penalizes the perpetrators of GBV;
- Conduct training sessions for workers on Sexual Exploitation and Abuse and/or Sexual Harassment
- All workers including contractor, foreign workers and possibly international consultants should sign codes of conduct written in a language that is appropriate;
- All workers are committed to prevent and report sexual abuse and exploitation incidents within the work site and in its immediate surrounding communities;
- Respond to the reported incidents as a matter of priority. The contractor should coordinate with a service provider in this regard;
- Inform workers and the local communities that a GRM is available and coordinate with the
  relevant municipalities and all affected parties in order to ensure that they are informed of
  all the contractor activities including a potential labor influx. The GRM should be widely
  disseminated and include an anonymous channel for potential gender-based violence
  survivors to report incidents (see more details in Section 8.2.2).

## 6.3.1.3 Social Tensions

The following mitigation measures must be implemented in order to minimize the social tension during the rehabilitation works between local and the foreign workers as a result of potential labor influx:

- Conduct awareness campaigns for the local community regarding the potential foreign
  worker influx and how their engagement can affect the local economic sector in a positive
  way. These campaigns must also inform the local community that these workers will sign
  code of conduct before starting the work and thus their behavior will be controlled. There
  needs to be transparency, good communication and outreach, and robust GRM during
  project implementation to prevent, minimize or mitigate this perception
- Ensure that all workers (locals and foreign, skilled and unskilled) will be compensated
  equally as per the scale of market price rates and have equal contractual benefits and
  working opportunities;

• Ensure GRM is accessible to local communities and workers including all relevant stakeholders who can use this mechanism to send their suggestions, concerns and complaints. It is important to mention that although a large number of participants were present during the public hearing session, the majority of the attendees were from the Yohmor village and only one from the village of Kefraya. It is therefore important that additional measures are put in place before project implementation in order to ensure adequate communication related to the construction works and the GRM.

#### 6.3.1.4 Child Labor

The following mitigation measures must be implemented in order to ensure that the contractor will not recruit children who are under the legal age as workers on the site, especially in the case of the day laborers:

- Daily registrations of workers and verification of their age to prevent child labor;
- Abide by the Labor Law and ensure that workers below 18 years are not engaged in construction works;
- Ensure the contractor is aware of the penalties that Labor Law is imposing in the case of child labor;
- Oblige the contractor to strictly abide by the Labor Law through the CDR tender documents that should include prohibition of child labor;
- The contractor should follow a code of labor practice that details the policy for hiring individuals and that prevents child labor.

## 6.3.2 Traffic & Road Safety

As mentioned earlier, improving the conditions of the road will lead to enhanced vehicular movement and speed thus increasing the chances of road accidents. However, implementing the several mitigation measures can decrease the possibility of such accidents and protect pedestrians. Implementing the following measures can also minimize the traffic congestion and resident's inconvenience and ensure road safety during the rehabilitation of the roads:

- Install safety walls, safety signs, speed limit signs and speed bumps along the proposed roads;
- Ensure that the road is regularly maintained to ensure good surface conditions;
- Inform the local community about the location of detours, road blockages or diversions through public announcements and proper diversion signage;
- In case the works imply the temporary closure of some of the busy roads within the project site, traffic shall be secured via alternative routes to reach relevant destinations;
- Inform public about schedule of rehabilitation and place signs near the working areas;
- Take into consideration to restrict the period of rehabilitation works during summer as suggested by the women during the public hearing session;
- Prepare and abide by a Spill Prevention & Management Plan;
- Abide by traffic regulations;
- Install proper warning in culturally appropriate languages that are clear and easily understandable to the public;
- A flagman should be positioned on the proposed roads to warn the passing cars and ensure the traffic is not blocked;
- Coordinate with the municipality police to help in traffic management;
- Vehicles carrying construction materials will be restricted during the daytime;

- The contractor should also ensure that the transported material by the trucks is well covered;
- Ensure access to external GRM.

## 6.3.3 Cultural Heritage

The proposed project is located within an area that does not include cultural heritage and archaeological site. However, it is important to ensure that traffic movement on roads that are used to reach other worship and touristic sites in the region are not affecting the visitors, tourists, and worshippers from accessing these sites. However, unknown artefacts may be uncovered during rehabilitation activities. If any archaeological finding was therefore suspected during this phase, work should be halted immediately and the Directorate General of Antiquities must be informed.

## 6.3.4 Existing Infrastructure

Regular coordination with relevant municipalities and authorities should be undertaken in order to avoid any existing infrastructures along the road (water, wastewater networks, phone cables) and in case of accidental damage, coordination with the relevant authorities should be undertaken immediately to avoid interrupting any services from the local population.

# 6.4 Community and Worker Health and Safety Measures during Rehabilitation

## 6.4.1 Occupational Health Safety

## 6.4.1.1 Personal Protective Equipment and Worker Safety

The contractor should ensure workers safety from any possible accident. Workers should wear personal protective equipment (PPE) and the contractor should supplement the working site by a first aid kit:

- Workers should wear hard hats to avoid any potential objects fall or accidental head contact with electrical hazards;
- Safety glasses should be worn during rehabilitation phase in order to avoid the exposure to flying particles or harmful chemicals;
- Workers should wear the right gloves to protect their hands. Different type of gloves could be used according to the undertaken rehabilitation activity;
- Boots with slip-resistant and puncture-resistant soles should be worn by the workers on construction site;
- Contractors should submit an Occupational Health and Safety plan to be reviewed and approved by the Supervision Engineer;
- The contractor should abide by the assigned work schedule (OSHA, 2011).

Additional measures to minimize the occupational health risks including the following:

- Training of workers in lifting and materials handling techniques;
- Planning work site layout to minimize the need for manual transfer of heavy loads;
- Implementing administrative controls into work processes, such as job rotations and rest or stretch breaks;

- Sorting and placing loose construction materials or demolition debris in established areas away from foot paths;
- Cleaning up excessive waste debris and liquid spills regularly;
- Training and use of temporary fall prevention devices, such as rails or other barriers able to support a weight;
- Planning and segregating the location of vehicle traffic, machine operation, and walking areas, and controlling vehicle traffic through the use of one-way traffic routes, establishment of speed limits, and on-site trained flag-people wearing high-visibility vests or outer clothing covering to direct traffic;
- Ensuring moving equipment is outfitted with audible back-up alarms (WB-IFC, 2007).

An effective Occupational Health and Safety Plan for construction should include at least the following components:

- Proper signage in and around the site in local languages;
- Fire-fighting measures;
- Guard rails and toe boards on all openings and edges;
- Proper storage and signage of materials including Material Safety Data Sheets;
- Safety measures during demolition works;
- Safety measures according to type of equipment;
- Personal safety equipment;
- Medical services which includes medical examination for all workers, first aid kit and personnel, and keeping logs of all medical records;
- Fencing around the construction site at all times;
- Sanitary facilities;
- Sanitary facilities to be covered, easily accessible, ventilated, well lit, maintained, and sanitized;
- Safe drinking water in accordance with regulations.

## 6.4.1.2 Electrical Safety

The following mitigation measures must be implemented in order to minimize electrical hazards and accidents:

- The electrical activities and working on new and existing hot electrical circuits should be prohibited if all power is still turned on;
- All frayed, damaged or worn electrical cords or cables should be replaced and flexible cords and cables should be protected from damage;
- All electrical tools and equipment should be maintained and checked regularly for any defect.

#### 6.4.2 Community Health and Safety

Local residents' safety and passers-by should be ensured as well. For this purpose, the following mitigation measures must be implemented:

Proper safety and diversion signs must be installed at sensitive areas within the project area (shops, worship places, hospitals, schools, gas stations) as well as physical obstacles such as bumps and rumble strips;

Secure the site and restrict access to it;

- Access to hospitals (if there is a road that leads to a hospital) should not be impeded at no time;
- Training of heavy machinery drivers about road safety;
- Inform the local community about the rehabilitation schedule and abide by assigned timing;
- Install pedestrian and vehicular passages near residential areas Accidental oil spillage shall be well controlled;
- Develop a site-specific Public Health and Safety Plan and Occupational Health and Safety;
- Apply Best Applicable Practices on Road Safety;
- Ensure access to external GRM
- Encourage workers and communities to use the project GRM to report any health and safety issues.

# 6.5 Social Mitigation Measures during Operation

The socioeconomic conditions of the area where the proposed roads are rehabilitated will be improved positively. However, public health and safety should always be ensured through applying the best practices on road safety along the rehabilitated roads.

# 7. ENVIRONMENTAL AND SOCIAL MANAGEMENT AND MONITORING PLANS

# 7.1 Institutional Setup and Capacity Building

#### 7.1.1 National Institutions

The project works will be executed on the main road network which is under the jurisdiction of the MOPWT. In Lebanon, donor-funded road works projects are implemented by CDR upon the request of the Council of Ministers (COM). Therefore, in the context of REP project, CDR (Road and Transport Department) will execute the project on behalf of the Government/MOPWT.

In order to achieve proper environmental and social management and monitoring, a clear, functional institutional structure was defined (refer to Figure 7-1). During the rehabilitation phase, the contractor would be the primary actor; ensuring compliance of works with the different items specified in the environmental and social management plan. Accordingly, the contractor will be supervised by several entities appointed by CDR. CDR will be responsible for constant monitoring of the rehabilitation works through weekly and/or monthly reports (sent by the contractor) and site visits, ensuring and enforcing mitigation measures.

More specifically, the CDR will develop a Project Implementation Unit (PIU) dedicated to the project, which includes social and environmental specialists to monitor and evaluate the project. Moreover, it will engage a supervising consultant to directly monitor the contractor. In this context, planning, implementation and supervision of environmental and social safeguards will thus take place at different stages (a) PIU, (b) Supervising Consultant, and (c) Contractor.

PIU will be responsible for providing the overall plan direction, technical support, appraisal and validation of environmental and social management plans, and monitoring of environmental and social compliance and progress reporting to the World Bank. The responsibility of implementation and management of environmental/social safeguards by the PIU will be coupled with the assignment of supervising consultant (focal point(s) for environmental and social safeguards) who will be in charge of ensuring sound application of the ESMP. Finally, implementation of the ESMPs will mainly be the Supervising Engineer duty and consequently the Supervising Engineer will have to appoint qualified environmental, health and safety consultant and a social development consultant in order to ensure that the Contractor is compliant with the ESMPs during the rehabilitation phase of the project.

The main concerned municipalities will be involved in managing and communicating local community's potential complaints to the CDR (PIU) through a local Grievance Redress Mechanism (GRM) process based in each project site for local communities' accessibility.

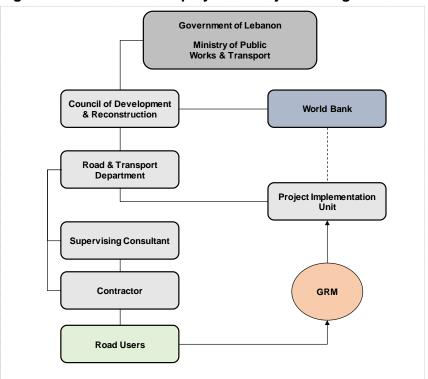


Figure 7-1: Roads and Employment Project Management Structure

## 7.1.2 Training

In the context of the proposed project, the supervising consultant will prepare environmental and social training course (environmental and social management, health and safety issues) prior to the handover of the road project for the contractors and field supervision staff.

The main objective of the training is to:

- Meet regulatory requirements in capacity development in support of road rehabilitation;
- Develop technical and administrative procedures for monitoring air quality, traffic scheme recording accidents number;
- Implement data collection for monitoring activities;
- Establish a continuous improvement process for safety;
- Ensure that staff knows and understands the potential risks associated with road safety;
- Enhance knowledge and skills of municipality employees, enabling them to perform their responsibilities in the areas of health and safety.

Training programs must be incorporated with a feedback loop to ensure their relevance and acceptance by staff and will be reviewed periodically and updated when necessary. The implementation of the training programs will raise awareness to the involved municipalities of the Caza in the following topics:

- Environmental and social laws, regulations, and standards;
- Traffic and Road Management System;
- Occupational hazard and personal protective equipment;
- Emergency response and chemical spills;
- Sampling techniques and environmental and social monitoring guidelines;

- Risks associated with road conditions, lack of safety measures and signage;
- Pollution health impacts and prevention measures;
- Operating procedures on the rehabilitated roads (Incident Reporting and Investigation);
- Grievance Redress Mechanism (GRM);
- Codes of Conduct.

# 7.2 Environmental and Social Mitigation Plan

Table 7-1 presents the Environmental and Social Mitigation Plan for road rehabilitation project during the rehabilitation and operation phases, respectively. The plan for the rehabilitation phase should be included in the contractor's tender documents to ensure that all requirements have been taken into consideration by them and will be implemented during the rehabilitation phase.

Table 7-1: Environmental and Social Mitigation Plan during Rehabilitation and Operation Phases

Project Activity	Potential Impact	Proposed Mitigation	Responsibility of Mitigation	Responsibility of Direct Supervision	Estimated Cost
Rehabilitation		Environme	ntal Impacts		
	Air pollution from emissions of machinery, trucks or open burning activities	Use properly maintained equipment Abide by a dust management plan Water the ground when extremely windy	Contractor	Curanician Engineer	4.000 ¢
	Dust pollution from rehabilitation and excavation activities	Mix material in an enclosed space Cover material when transporting	Contractor	Supervision Engineer	4,000 \$
	Noise pollution a result of transportation or delivery of raw materials, trucks movement, concrete mixing, drilling, construction and operation of heavy vehicle movement such as excavators	Maintenance of vehicles and machinery Excavation and any other noisy activity only during working hours Prohibit solid waste disposal into undesignated sites	Contractor	Supervision Engineer	3,000 \$
	Disturbance of nearby areas and animal escape through noise and vibrations				
	Contamination of surface water and pollution of ground water from improper disposal of wastewater from workers and of wash water coming from cleaning of machines and equipment	Install temporary structures to prevent runoff from reaching nearby water bodies Avoid working in rainy weather Connect the generated wastewater from workers to the sewage network or to polyethylene tank Discharge the pumped wastewater from the polyethylene tank into nearby operational wastewater treatment plants Prohibit the discharge of wastewater into nearby water bodies under any condition	Contractor	Supervision Engineer	5,000 \$
	Water pollution due to accidental spill of oils and chemicals from trucks and from	Prepare and abide by a Spill Prevention & Management Plan	Contractor	Supervision Engineer	5,000 \$

Associated Consulting Engineers 100 | P a g e

Project Activity	Potential Impact	Proposed Mitigation	Responsibility of Mitigation	Responsibility of Direct Supervision	Estimated Cost
	transportation of chemicals and oils  Improper disposal of cut volume may cause contamination of water bodies in rainy weather	Used oil from occasional maintenance of machinery or chemicals must be stored in an appropriate area until it's collected and disposed in a controlled disposal site Minimize soil exposure time Proper storage of raw material including chemicals and fuel and handling must be on a paved and sealed floor Regular maintenance of vehicles Minimize the use of chemicals Reuse of excavated material whenever possible Disposal of excavated material in controlled disposal site			
	Contamination of soil and surface water bodies from the improper disposal of solid waste generated from workers and the used materials, construction waste from excavation and drilling activities	Proper disposal of construction waste in controlled disposal site to be identified by the contractor in coordination with the relevant municipality Proper waste management practices Reuse or recycle the generated waste whenever possible Reuse of excavated material whenever possible Disposal of excavated material in controlled disposal site to be identified by the contractor in coordination with the relevant municipality Train workers on waste reduction procedures	Contractor	Supervision Engineer	1,500 \$
	High consumption rates of electricity, fossil fuel, etc. contributing to overconsumption and depletion of fuel	Maintenance of the generators and trucks Light in the site offices shut down during the night Construction workers must be trained and provided with awareness sheets on efficient energy use	Contractor	Supervision Engineer	5,000 \$

Associated Consulting Engineers 101 | P a g e

Project Activity	Potential Impact	Proposed Mitigation	Responsibility of Mitigation	Responsibility of Direct Supervision	Estimated Cost
		Machinery and equipment must be turned off when not in use			
	High consumption rates of water for construction related activities	Use water in the most efficient way and reduce wastage Regular site inspection to detect water			
	Reduction in overall ground and surface water quality due to improper disposal of construction waste	leakages Whenever possible, use dry-cleaning instead wet cleaning Training and awareness should be raised to workers concerning water usage best practices and water conservation Proper disposal of construction waste	Contractor	Supervision Engineer	5,000 \$
	Depletion of natural resources due to the unsustainable extraction of borrowing material (sand, ,aggregates,)	Ensure that the borrow material are extracted from legal sites Avoid agricultural lands to extract borrowing material	Contractor of the quarry site	Supervision Engineer	
	Potential disruption of existing flora	Suppress dust by sprinkling water during rehabilitation In case of any tree removal, ensure that the contractor will get a permit from the MoA	Contractor	Supervision Engineer	-
		Socioecono	mic Impacts		
	Temporary potential Labor Influx	Priority hiring to qualified local community GRM for local communities	Contractor	Supervision Engineer	-
	Economic Activities and its effect on the livelihood of the shop owners	Install overpass structures from the road to the shops Maintain a passing corridor within the alignment to grant access to nearby properties Ensure that access to small snack and coffee stations is not blocked by installing wooden boards where necessary	Contractor	Supervision Engineer	-

Associated Consulting Engineers 102 | P a g e

Project Activity	Potential Impact	Proposed Mitigation	Responsibility of Mitigation	Responsibility of Direct Supervision	Estimated Cost
		Inform the shops' owners ahead of time about rehabilitation date and coordinate with relevant municipalities Proper installation of sign boards in culturally appropriate languages that are clear and understandable to the public Timely completion of the rehabilitation phase Ensure access to external GRM			
	Discrimination from the local community against the potential influx of foreign workers	Conduct awareness campaigns for the local community regarding foreign workers influx Inform the local community that worker will sign code of conduct before starting the work GRM for local communities and all relevant stakeholders	Contractor	Supervision Engineer	
	Possible unequal wage benefits between local and foreign workers	Ensure that all workers (locals and foreign, skilled and unskilled) shall be compensated and are contracted equally as per the scale of market price rates, have equal contractual benefits and working conditions, and have access to internal GRM	Contractor	Supervision Engineer	-
	Possible recruitment of children who are under the legal age as workers on the site, especially in the case of the day laborers	Daily registrations of workers and verification of their age to prevent child labor Abide by the National Labor Law Ensure the contractor is aware of the penalties that Labor Law imposes in the case of child labor Oblige the contractor to strictly abide by the Labor Law through the CDR tender documents that should include prohibition of child labor	Contractor	Supervision Engineer	-

Associated Consulting Engineers 103 | P a g e

Project Activity	Potential Impact	Proposed Mitigation	Responsibility of Mitigation	Responsibility of Direct Supervision	Estimated Cost
	Disruption of local community to access services due to construction activities and temporal road closures	Traffic shall be secured via alternative routes to reach relevant destinations in case the works imply the temporary closure of this road Inform the local community about the location of detours, road blockages or diversions through public announcements and proper diversion signage Ensure access to external GRM	Contractor	Supervision Engineer	-
	Damage of existing infrastructure	Regular coordination with relevant municipalities Conducting trial pits	Contractor	Supervision Engineer	-
	Potential occurrence of gender- based violence and sexual exploitation and abuse incidents and all forms of GBV incidents	Draft Codes of Conduct and the guidelines for a GBV and VAC Action Plan Conduct training sessions for workers on Sexual Exploitation and Abuse and/or Sexual Harassment All workers should understand, and sign codes of conduct written in their native language Respond to the reported incidents of sexual abuse exploitation as a matter of priority Regular training on gender-based aspects, internal and external GRM that includes an anonymous channel for protection of complainants' identity and confidentiality Availability of a GRM with multiple channels to initiate a GBV complaint, which ensures confidential reporting with safe and ethical documenting of GBV cases, including Sexual Exploitation and Abuse (SEA) and Sexual Harassment (SH	Contractor	Supervision Engineer	-
	Slight increase in traffic due to the transport of construction	Ensure traffic is not blocked during transportation	Contractor	Supervision Engineer	1,500\$

Associated Consulting Engineers 104 | P a g e

Project Activity	Potential Impact	Proposed Mitigation	Responsibility of Mitigation	Responsibility of Direct Supervision	Estimated Cost		
	materials or due to the material that may fall	Inform residents and place signs near the working areas in culturally appropriate languages and written in clear and understandable manner Ensure communities have access to GRM Cover transported material Abide by traffic regulations Operate well maintained vehicles					
	Traffic congestion in the town due to temporal road closure						
	Material falling from vehicles during transport may cause traffic accidents or congestion						
	Accident and injuries to workers and public because of rehabilitation activities	Workers to wear proper safety gear (PPE) Presence of first aid kits (at least three) on the construction site Inform residents and place signs near the working areas Proper management of trucks and heavy machinery entering and exiting the construction site Develop a site-specific Public Health and Safety Plan and Occupational Health and Safety Apply Best Applicable Practices on Road Safety	Contractor	Supervision Engineer	3,000 \$		
	Dust generation and noise may cause health related problems for workers and disturbance to residents						
	Community and Worker Health and Safety						
	Accident and injuries to workers and public because of rehabilitation activities  Dust generation and noise may cause health related problems for workers and disturbance to residents	Develop and implement a site-specific Public Health and Safety Plan and Occupational Health and Safety Plan Workers to wear proper safety gear (PPE) Presence of first aid kits (at least three) on the construction site Inform residents and place signs near the working areas Proper management of trucks and heavy machinery entering and exiting the construction site	Contractor	Supervision Engineer	3,000 \$		

Associated Consulting Engineers 105 | P a g e

Project Activity	Potential Impact	Proposed Mitigation	Responsibility of Mitigation	Responsibility of Direct Supervision	Estimated Cost		
		Apply Best Applicable Practices on Road Safety					
Operation	Environmental Impacts						
	Increased vehicular pollutant levels (CO, NOx, SOx, PM <sub>10</sub> ) in the area causing public health risks and other impacts on the environment.	Ensure that the road is regularly maintained to ensure good surface conditions Frequent air quality monitoring must be done along the roads area to ensure that ambient air quality parameters are within the standards	Local authorities	-	3,000 \$		
	Blockage of drainage systems and overflow of storm water transporting residues and pollutants to nearby water bodies and soils	Ensure that the drainage system is regularly maintained especially before the start of the rainy season and that solid waste is continually collected	Local authorities	-	-		
	Noise pollution from traffic related noise pollution; vibrations from engines and tires and use of pressure horns disturbing wildlife and nearby residential areas	Installation of signs near sensitive areas to prevent people from using the pressure horns	Local authorities	-	4,500 \$		
	Depletion of natural resources (fuel) used for street lighting purposes	Install eco-friendly light fixtures for the street light infrastructure to reduce the consumption of non-renewable sources of energy	Local authorities	-	Quotation to be provided from local or international suppliers		
	Disruption of animal movement leading to direct mortality or avoidance behavior as a result of increased traffic load in the area	Install speed limit and animal crossing signs at areas were animals cross the roads	Local authorities	-	2,500		
	Community and Workers Health and Safety						

Associated Consulting Engineers 106 | P a g e

Project Activity	Potential Impact	Proposed Mitigation	Responsibility of Mitigation	Responsibility of Direct Supervision	Estimated Cost	
	Increased traffic, accidents rates and risk on pedestrians	Apply Best Applicable Practices on Road Safety	Local authorities	-	1,500	

Associated Consulting Engineers 107 | P a g e

## 7.3 Monitoring Plan

Continuous monitoring during both rehabilitation and operation of the project will be required to ensure the effectiveness of the proposed mitigation measures. Through sound environmental and social management and implementation of a monitoring plan, the rehabilitation of the roads in Bekaa West Caza will avoid incurring the major adverse impacts. The aims of the monitoring plan are:

- Verify the environmental and social impacts predicted in the ESMP study;
- Determine project compliance with national and international requirements and standards;
- Monitor the performance of the project and the effectiveness of mitigation measures;
- Take remedial action if unexpected problems and unanticipated impacts arise.

For additional information, refer to Section 7.3.2 for Reporting and Section 7.1 for Institutional setup and capacity building. Table 7-2 shows the Environmental and Social Monitoring Plan for the rehabilitation and operation phases.

## 7.3.1 Monitoring Plan Implementation

To ensure implementation of the plan during rehabilitation a Health, Safety and Environmental Officer and a Social Development Consultant should be appointed on site by the Supervision Engineer at all times and at all the locations.

In order to properly implement the monitoring plan during operation, suitable equipment and technical skills are required. These are necessary to ensure the proper implementation of all proposed mitigations activities that this report recommends. The monitoring plan should be implemented in collaboration with CDR and local authorities.

## 7.3.2 Documentation and Reporting

#### 7.3.2.1 During Rehabilitation

During the rehabilitation phase, regular monitoring results must be documented in order to track and analyze the frequency of potential impacts and accidents that might occur. The project supervision engineer is responsible for the reporting and establishing a comprehensive database for all monitoring activities. The report must include key indicators such as:

- Type of the activity monitored;
- Date of monitoring and weather conditions;
- Photographic documentation;
- Name of the person that is conducting the monitoring;
- Method of monitoring (sampling, visual inspection, ...);
- Number and type of samples;
- Results of the monitoring (concentrations, accidents, frequency, etc.);
- Number of internal and external grievances as per the log;
- Code of conduct trainings and number of signed forms, attendance sheets to GBV trainings, worker's age, GRM log, etc...

- Dates of trainings;
- Mitigation measures undertaken;
- Title and dates of training programs.

After documenting, the supervision engineer must submit the reports to the CDR and the WB on a quarterly basis. In addition, there should be immediate reporting of severe incidents (such as fatal accidents).

## 7.3.2.2 During Operation

Quarterly environmental and social monitoring reports should be prepared to analyze the collected data, assess monitoring activities and provide recommendations to ensure the effectiveness of the overall environmental and social monitoring and management plan during the project life span.

An independent monitoring and evaluation consultant will be responsible for submission of an annual report concerning the different updates of the project status during postcompletion phase.

Table 7-2 shows the Environmental and Social Monitoring Plan for the rehabilitation and operation phases.

Table 7-2: Environmental and Social Monitoring Plan during Rehabilitation and Operation Phases

Project Activity	Impact	Monitoring Indicators	Responsibility	Frequency / Duration	Location	Methods	Estimated Cost
Rehabilitation	Environmental Impacts						
	Air pollution (Dust /GHG Emissions)	<ul> <li>Volume of dust dispersion</li> <li>Plume color</li> </ul>	Supervision Engineer	Weekly and during activities that generates significant amount of air pollutants	Throughout the project area near sensitive receptors	Visual observation and photographic documentation of dust dispersion (scale and direction) and 1-hr and 24-hr measurements when significant amount of air pollutants are generated	\$1,500/event
	Noise and Light Pollution	● Leq, Lmin and Lmax	Supervision Engineer	Weekly and during activities generating significant noise levels or upon receiving a complain	Throughout the project area near sensitive receptors	Single sample per location (average 1hr reading-15minintervals) during morning (7-8am), evening (1-2pm) and night (4-5pm)	\$300 (cost of noise monitoring machine)
	Contamination of surface water bodies and soil from the generated domestic wastewater from workers and liquid waste from	<ul> <li>Check for leakages in the connections between the porta cabin toilets and the existing network or polyethylene tank</li> <li>Check the discharge endpoint of the pumped wastewater from the polyethylene tank</li> </ul>	Supervision Engineer	Weekly	Throughout the project area and at the porta cabin toilet sites	Visual inspection	-No Cost

Associated Consulting Engineers 110 | P a g e

Project Activity	Impact	Monitoring Indicators	Responsibility	Frequency / Duration	Location	Methods	Estimated Cost
	rehabilitation activities	<ul> <li>Effluent from construction activities (Concrete mixing, dust minimizing, washing of equipment)</li> </ul>					
	Contamination of surface water bodies and soil from the generated solid waste	<ul> <li>Ensure active solid waste management plan</li> <li>Construction and demolition waste</li> <li>Waste of the workers on site</li> </ul>	Supervision Engineer	Weekly	Collection points present on sites	Visual inspection	-
	Reduction in overall surface water and soil quality Accidental Releases	<ul> <li>Ensure active spill prevention and management plan</li> <li>Chemicals, oils and fuel spill incidents</li> </ul>	Supervision Engineer	Weekly	Active construction sites	Visual inspection	-
	Depletion of non-renewable energy resources	<ul> <li>Inspection of the quantities and types of the used fuel and oils</li> </ul>	Supervision Engineer	Weekly	Fuel and oils purchase bills	Visual inspection	-
	Depletion of water resources	<ul> <li>Inspection of water quantities</li> <li>Monitoring the different drilling and construction activities</li> <li>Ensure active spill and accident prevention plan</li> </ul>	Supervision Engineer	Weekly	Water purchase bills	Visual inspection	

Associated Consulting Engineers 111 | P a g e

Project Activity	Impact	Monitoring Indicators	Responsibility	Frequency / Duration	Location	Methods	Estimated Cost			
	Destruction of existing Land Resources	Check the infrastructure locations and that excavation works do not interfere with it	Supervision Engineer	Weekly	In location where excavation and drilling is planned (mainly where new pavement is assigned)	Visual inspection	-			
	Tree and floral species disturbance near the site during rehabilitation activities	● Site observation	Supervision Engineer	Weekly	Around proposed roads	-	-			
	Socioeconomic Impacts									
	Traffic congestion	<ul> <li>Check traffic conditions during transportation of materials</li> <li>Ensure traffic is not blocked</li> <li>Ensure traffic is relocated properly</li> <li>Ensure all safety precautions are abided by</li> </ul>	Supervision Engineer	Daily	Throughout the project area	Visual inspection	-			
	Labor conditions	<ul> <li>Proportion of Lebanese vs Syrian workers</li> <li>Worker's age</li> <li>GRM log</li> <li>Attendance sheets to GBV trainings</li> </ul>	Supervision Engineer	Monthly						

Associated Consulting Engineers 112 | P a g e

Project Activity	Impact	Monitoring Indicators	Responsibility	Frequency / Duration	Location	Methods	Estimated Cost
		<ul> <li>Number of workers trained to SEA</li> <li>Number of workers who signed Code of Conduct</li> </ul>					
	Labor Influx	<ul> <li>Number of reported</li> <li>Sexual exploitation and abuse (SEA) incidents</li> </ul>	Supervision Engineer	Monthly			
		<ul> <li>Number of reported inappropriate communication and language incidents among the workers</li> </ul>	Supervision Engineer	Monthly			
			Community and Wo	rkers Health and Safet	у		
	Accident and injuries to workers	<ul> <li>OHS plan approved by the Owner and implemented by Contractor.</li> <li>Worker training records</li> <li>Permit to Work for high risk activities</li> <li>OHS supervisor notes</li> <li>Ensure signs are in place before works begin</li> <li>Visual inspections to ensure that all workers are wearing their PPEs</li> </ul>	Supervision Engineer	Daily	Along the proposed roads	Visual inspection Accidents records	-

Associated Consulting Engineers 113 | P a g e

Project Activity	Impact	Monitoring Indicators	Responsibility	Frequency / Duration	Location	Methods	Estimated Cost
		<ul> <li>Accident log recording injuries and accidents within the workers</li> </ul>					
	Accident and injuries to the public	<ul> <li>Ensure the installation of pedestrian and vehicular passages near residential areas</li> <li>Ensure road diversion and construction attention signs are in place before works begin</li> <li>Record injuries and accidents within passersby</li> <li>Site-specific Public Health and Safety Plan approved by Engineer and implemented by contractor</li> <li>Best practices are applied</li> <li>Community complains</li> </ul>	Supervision Engineer	Daily	Along the proposed roads	Visual inspection Accidents records Complains	
Operation	Environmental Impacts						
	Water and soil pollution (Storm water overflow due to drainage systems blockage)	<ul> <li>Clean water drainage systems</li> <li>Visual inspection of water over flows on the roads</li> </ul>	Local authorities	Before the beginning of the winter season	Along the drainage systems and culverts	Visual inspection	-

Associated Consulting Engineers 114 | P a g e

Project Activity	Impact	Monitoring Indicators	Responsibility	Frequency / Duration	Location	Methods	Estimated Cost
	Air pollution (dust emissions)	<ul> <li>Total Suspended</li> <li>Particles (TSP), PM10,</li> <li>PM2.5 (wherever feasible), SOx, NOx and CO</li> </ul>	Ministry of Environment	As nationally or locally planned or upon community complain	At main receptors along the proposed roads	1-hr and 24- hrmeasurements,a nd visual observation of dust dispersion(scale and direction)	Within MoE budget
	Noise pollution	● Leq, Lmin and Lmax	Ministry of Environment	As nationally or locally planned or upon community complain	At main receptors along the proposed roads	Single sample per location (average1hr reading-15minintervals) during morning (7-8am), evening (1-2pm) and night (4-5pm)	Within MoE budget
			Community and Wo	rkers Health and Safety	/		
	Car accidents	<ul> <li>Number of car accidents</li> <li>Cause of accidents</li> <li>Location of accidents</li> </ul>	Traffic Authorities	Annually	Along the proposed roads	Records of car accidents, cause of accidents and location of accidents	-

Associated Consulting Engineers 115 | P a g e

## 7.3.3 Guidelines for Health and Safety Plan during Rehabilitation

An effective Occupational Health and Safety Plan for rehabilitation should include at least the following components:

- Proper signage in and around the site in local languages and access to an internal GRM;
- Fire-fighting measures;
- Guard rails and toe boards on all openings and edges;
- Proper storage and signage of materials including Material Safety Data Sheets;
- Safety measures during demolition works;
- Safety measures according to type of equipment;
- Personal safety equipment;
- Medical services which includes medical examination for all workers, first aid kit and personnel, and keeping logs of all medical records;
- Fencing around the construction site at all times;
- Sanitary facilities (washing basin, urinal);
- Sanitary facilities to be covered, easily accessible, ventilated, well lit, maintained, and sanitized;
- Safe drinking water in accordance with regulations;
- Access to an Internal GRM.

All construction staff should be trained on the Health & Safety Plan and the specific safety measures related to their own activities.

# 8. CONSULTATION, DISCLOSURE AND GRM

#### 8.1 Public Consultation

A public hearing was held at the Husseiniyeh of Yohmour Village on Thursday, 9 January 2020. The purpose of the hearing was to inform the stakeholders, including the municipality representatives, local residents, and the public about the proposed project that will rehabilitate two roads in Bekaa West Caza and their accompanying infrastructural works and to take into account their concerns and feedback. The hearing was organized in coordination with CDR and the concerned municipalities (Kefrya, Yohmor and Qellya) to ensure proper representation of various communities. However, the majority of the participants were from Yohmor and only one participant was from Kefraya. Moreover, different NGOs were invited to the public hearing. Table 8-1 represents the name of the invited NGOs and their work.

During the hearing, the Consultant presented the Project design and activities, preliminary findings of the ESMP study and obtained feedback of the participants in order to include in the report.

Fifty people participated in the meeting including 17 women, including over 10 women working in NGOs and organizations dedicated for women, two women who are teachers, in addition to housewives. Participants were informed that a GRM procedure will be developed for the project and were given contact information of the Project Consultant in order to inquire about it. They were also informed that a GRM website will be widely disseminate with all affected people communities and municipalities.

During the session, different concerns were raised by the attendees.

- One concern was about the width of the road that will be covered by the asphalt and if there is a possibility to reduce the acuteness of the sharp curves within the project area and what will be the thickness of the asphalt. The CDR representative and the consultant responded to the road widening comment by saying that the project will not cover the widening of the road except for special safety conditions. The consultant also ensured that land acquisition will not be considered in this project as it is a long procedure and require different documents and there is no available budget for this. As for the thickness of the asphalt, the consultant indicated that this will depend on different parameters including the condition of the base coarse and the volume of traffic.
- A mayor proposed and emphasized the importance of creating a main highway that connects the Bekaa West to the South Governorate, the Jezzine – Kfarhoune road. CDR responded this can be taken into consideration in the future.
- A participant mentioned to the CDR that they used to get funds that include the rehabilitation of roads with the construction of infrastructure. However, he claims that after the road rehabilitation project, new infrastructure works could be done by the municipalities and causing as a consequence the damage of the rehabilitated roads. CDR responded that this must be taken into consideration by coordinating with the municipalities to identify any new infrastructure works prior to the implementation of the road rehabilitation works.
- All participants were noting that CDR and the Consultant must stress on the contractor to hire local workers. CDR assured the participants that efforts will be maximized to hire local workers.
- The mayor of Sohmor village mentioned that other roads could have a priority such as the rehabilitation of the bridge that connects Machghara to Sohmor. Moreover, another attendee mentioned that Sohmor village has a water drainage issue as it does not include a storm water drainage system. Hence, he is certain that the rehabilitation of the road will be of no purpose if this network won't be implemented. CDR responded that the project designer is taking drainage issues into consideration for all selected roads. However, it is important to note that this particular section of the road (Machghara Sohmor bridge) is not part of the selected road.

• Concerns were expressed about the sharp curve at the quarry site on the road of Yohmour, Zelleya and Qellya. CDR assured the participants that the project will take this into consideration and that it will ensure all the required safety measures.

Employment opportunities were discussed for both Lebanese and Syrian workers. The latter contributes significantly in the construction sector throughout Lebanon including Bekaa West Caza. Besides private entities, the municipalities are resorting to Syrian labor in this sector in particular. There appears to be a clear split in job types between the two communities. The delineation line is between skilled jobs (mainly taken by the Lebanese workforce) and unskilled labor (filled primarily by Syrian workers). This split has resulted in a control of potential tensions or conflict between the communities.

Moreover, the women that participated in the women's session stated the following:

- All the women claimed that it is essential to do all the rehabilitation works during summer time as
  this period is safer for their children. Moreover, they insisted that this period should not take a
  long time. The consultant assured the participants that the project will take this into consideration
  and that it will ensure all the required measures.
- They mentioned that the road at the entrance of the village called Ain El Tineh is in a very bad condition and should be rehabilitated as soon as possible.
- A woman mentioned that the bad conditions of the roads have limited their movement from village to another and have limited their shopping activities from neighboring villages.
- All the woman agreed that the existing road bumps should be adequately implemented. They
  claimed that the distance between road bumps as well as their elevation is not reasonable at all.
  The Consultant mentioned that this issue will be relayed to the design team and will be
  incorporated whenever possible.
- A woman expressed her concern about the height of the side walls. She claimed that the road sides have various cliffs and that the walls should be of adequate height to prevent the fall of cars in the case of accidents and ensure safety. The consultant assured the participants that the project will take this into consideration and that it will ensure all the required safety measures.
- None of the women expressed any concerns about restriction of movement during the
  construction works due to the influx of workers to the area. However, the women claimed that
  they will definitely cooperate with them and sell them food so this will contribute positively to
  improve the economy.
- All woman mentioned that the main problem on the project roads is the lack of lightening. This
  has regularly prevented them from driving along these roads especially in the sections that do
  not have any residential areas, hence, women are scared to drive along these obscure roads. The
  consultant assured the participants that this issue will be relayed to the design team and
  incorporated whenever feasible.
- A women mentioned that the bad conditions of the roads are mainly due to the high and regular
  movement of heavy trucks entering and leaving the quarrying site on the road of Yohmour, Zelleya
  and Qellya. The consultant stated that proper signs mentioning the restriction if truck movement
  on specific roads will be installed whenever possible and according to the recommendations of
  the design team.

Moreover, GBV aspects and GRM were clearly communicated to women in these communities before project implementation and to be documented accordingly.

The list of attendees, in addition to the proceedings of the hearing, along with the presentation made to the public hearing participants can be found in Annex 3.

As for NGOs Consultation, this ESMP has targeted them according to their position in Lebanon. During the public consultation, only one local NGO attended (Women Development Association in Bekaa). They consist of two levels as follows:

Local NGOs: they are specific to each Caza. Their mission is to address different concerns and issues among the local society including social, economic, gender equality, environment, poverty, women empowerment, etc.

Local NGOs were invited to the public hearing that was held at the Husseiniyeh of Yohmour Village on Thursday, 9 January 2020. The local who were invited to the hearing are represented in Table 8-1 along with their names and their field of activity. Only the Women Development Association in Bekaa attended. Those local NGOs may serve as advocates to reduce projects' social and environmental risks and promote good practice. They believe this project can have a positive impact if the associated risks, during both the rehabilitation and mitigation phases, are minimized and good practices are put in place.

Table 8-1: Invited Local NGOs to the Public Hearing and their Activities

Name of the NGOs	Activity
Women Development Association in Bekaa	Promoting economic development by supporting livelihood and capacity building of women
Caritas Liban (Bekaa)	Provides curative and preventive health care. Social work is one of the organization's priorities, aimed at promoting the dignity of the most vulnerable people and the protection and promotion of underprivileged children, as well as for children with specific needs.
The Cultural Association in Jib Janine	Concerned with and works in the cultural and educational fields.
Sada NGO	Works on development work at the level of society and the individual
Bekaa Youth Club (Jib Janine)	A voluntary, non-political association whose goal is to prepare individuals with good citizenship values
Future Lebanon Scouts Association	Works towards building a better society and consolidating national unity
Our Heritage Society (Jib Janine)	Works on emphasizing the importance of historical sites and cultural monuments and preserving them

International NGOs: they are covering the whole country and their consultation will be applied to all the ESMPs of the REP. They provide relief and developmental aid to many developing countries. They support the society in responding to crises and helps people whose lives and livelihoods are shattered by conflict and disaster to survive, recover and gain control of their future. When the crisis in Syria erupted in early 2011, numerous International NGOs responded to the humanitarian crisis and worked directly with the Syrian in Lebanon by providing aid and responding to their critical situation. This ESMP consulted International NGOs (see Table 8-2) to inform them about the Project, disseminate it, ask them to circulate its impacts and activities among Syrian and tell them that they can inquire about additional information and/or submit a complaint (if any) by contacting the Grievance Redress Mechanism (GRM) Unit on 01980096 ext:317 or send an Email to rstephan@cdr.gov.lb or register by hand an official letter at the CDR.

Registered Syrian refugees in Bekaa West were also contacted through the International NGOs to seek their feedback about the Project. Accordingly, this ESMP did not receive any concern about the Project.

NGO Name	Contacts	Intervention Sector(s)	Comments
ANERA Lebanon	Mrs. Dima Zayat Deputy Country Director T: 01382590 (ext: 105) M: 70051813 E: dzayat@aneralebanon.org	<ul> <li>Children &amp; Youth</li> <li>Development</li> <li>Education</li> <li>Relief Services</li> <li>Water sanitation and hygiene</li> </ul>	Mrs. Zayat received the Project information sheet and explained that recently Anera operations in Lebanon have grown substantially to cope with the Syrian crisis. they have six offices throughout Lebanon. She welcomed the idea of the Project and will disseminate it across her organization.

Table 8-2: Consulted International NGOs and their Activities

# 8.2 Grievance Redress Mechanism (GRM)

The purpose of a grievance mechanism is to ensure that all feedback and complaints received from stakeholders, customers, employees, contractor staff and the public in general are documented, considered and addressed in an acceptable and timely manner. It is important to note that this mechanism was shared with the participants and that there are two mechanisms for filing a grievance, one for the surrounding communities and one for the workers. Moreover, GRM will be disseminated to the affected municipalities prior to rehabilitation works. Anonymous grievances will be addressed in both levels and the maximum anticipated time needed to close a GRM case is 45 days.

#### 8.2.1 GRM for Communities

The GRM will be accessible to all relevant stakeholders who can use this mechanism to send their suggestions, concerns and complaints related to the project. The complaints, suggestions and concerns can be sent by email, mail, phone (through a hotline), in person and other means such as a grievance complaint logging sheet where grievances are registered in writing and maintained as a database. The phone number, e-mail address, and address for receiving complaints will be disclosed among the population and will be posted at the rehabilitation sites in Bekaa West Caza, before commencement of project implementation. Moreover, the information on how to access the GRM should be available onCDR website (http://www.cdr.gov.lb/study/RoadsEmp/RoadsEmp.htm), etc.

The GRM levels of the project are the following (see Figure 8-1):

Level 1: If any person has any complaint, concern or suggestion regarding the project implementation, he or she can lodge an oral or written grievance through e-mail (GRM.REP@cdr.gov.lb), phone call or text message (01980096 ext:317), or website link (http://www.cdr.gov.lb/study/RoadsEmp/RoadsEmp.htm) to the site engineer or manager of the roads to be rehabilitated in Bekaa West Caza. In case an oral complaint is made, it

- should be written on paper by the receiving unit. The above issue will be resolved within a maximum duration of one week.
- Level 2: If the person is not satisfied with the action of the site manager's Office, he or she can bring the complaint to the attention of the Environmental and Social Specialist of the PIU for the project through e-mail (rstephan@cdr.gov.lb), phone call or text message (01980096 ext:317), or website link (http://www.cdr.gov.lb/study/RoadsEmp/RoadsEmp.htm). The issue shall be resolved within a maximum of two weeks.
- Level 3: If the person is not satisfied with the decision of the Environmental and Social Specialist of PIU, he or she can bring the complaint to the attention of the PIU Director's Office through e-mail (elieh@cdr.gov.lb), phone call or text message (01980096 ext:159), or website link (http://www.cdr.gov.lb/study/RoadsEmp/RoadsEmp.htm). Once the PIU Director receives the complaint, it needs to be resolved within a maximum of two weeks.

Meanwhile, it is recommended that the aggrieved party is consulted and be informed of the course of action being taken, and when a result may be expected there should be in place a feedback system as part of the GRM process for the aggrieved party.

Moreover, reporting of the complaints to the PIU should be done on a monthly basis except for urgent cases. The designated person at each level should report to the PIU on the number and subject of new complaints received, and the status of the already existing complaints, if any. The report should also inform the PIU of complaints that could not be resolved at the lower levels and are being elevated to the PIU Director's attention. The PIU aggregates information received into a status report each quarter, indicating the number and subject of complaints. The quarterly status report also provides up-to-date information on the number and subject of complaints that have been resolved, and the manner in which they have been resolved. This information will be shared with the Bank.

The Complaints Register form (refer to Annex 4) includes the following:

- i) Details and nature of the complaint;
- ii) The complainant name and their contact details (this entry is optional in case the complainant wishes to remain anonymous);
- iii) Date;
- iv) Length of time needed to close the complaint case;
- v) Corrective actions taken in response to the complaint.

The GRM does not exclude the formal legal process of the national law. If a grievance remains unresolved following application of the project GRM process, the affected person can initiate legal proceedings in accordance with national law and may have recourse to the Appeals Court as warranted.

Figure 8-1 (overleaf) presents a detailed flowchart describing the process of grievance starting form reception of grievance to implementation of corrective measures.

#### 8.2.2 GRM for Workers

A GRM for internal employees, namely the laborers onsite are also necessary. It aims to allow labors to report any wrongdoings in their favor or important concerns they might have. This internal GRM is similar in nature to the one previously discussed (in terms of accessibility, reporting means, etc...). The only main difference is the contact people for each level. In this context, the first level involves reporting to the health and safety officer of the contractor and has a duration of one week. The

second level involves reporting to the PIU Director and should be resolved within one weeks. It also follows the Complaints Register form (refer to Annex 4).

Level 1 A written complaint/ An oral complaint/ concern/suggestion is lodged to the Site concern/suggestion is lodged to the Site Manager/engineer of the concerned Manager/engineer of the concerned Site Manager/ engineer to carry out the necessary actions to resolve the issue within the maximum Must be written down by the receiving unit Was the complainant satisfied with the actions of the Site Manager/engineer? Level 2 The complainant brings the issue to the attention of the Committee Committee to carry out the necessary actions to resolve the issue within the maximum period of two weeks Was the complainant satisfied with the Mediation Committee ? Level 3 brings the issue to the attention of the Head of the concerned department at CDR department at CDR to carry out the necessary actions to

Figure 8-1: Grievance Mechanism Process

Source: CDR, 2018

# 9. CONCLUSION

After evaluating the potential negative and positive impacts that might arise from the proposed project during both phases (rehabilitation and operation), it was concluded that most of the negative impacts will occur during the rehabilitation phase. These impacts are mainly related to the disruption of nearby residents from the rehabilitation activities along with some impacts on the surrounding environment such as deterioration of soil and water quality if the generated liquid waste and solid waste were not managed properly. In addition to the negative impact on the air quality that might arise as a result of rehabilitation activities especially where new pavement is proposed for the roads.

On the other hand, job opportunities will be created to the local community during the rehabilitation phase. It is worth to mention that these impacts are short in term and will diminish as soon as the project is completed. As for the operational phase, the assessed socioeconomic impacts were mostly positive in nature in terms of traffic and road safety and livelihood improvement within the project area. However, on the long term the proposed project will contribute to increasing vehicular pollutant levels (CO,  $NO_x$ ,  $SO_x$ ,  $PM_{10}$ ) in the area as well as traffic related noise causing public health problems and other impacts on the environment.

However, the negative environmental impacts that might arise from the rehabilitation of the proposed roads in Bekaa West Caza can be minimized and even eliminated through proper management and mitigation practices. The proponents of the proposed project are committed to putting in place several measures to mitigate the negative environmental and social impacts associated with the rehabilitation and operation of the proposed project. It is recommended that in addition to this commitment, the proponents shall focus on implementing the measures stated in the ESMP as well as abiding with all relevant national and international policies, standards and regulations.

# 10. BIBLIOGRAPHY

BirdLife International (2020) Important Bird Areas factsheet: Hima Ebel es-Saqi. Available at http://datazone.birdlife.org/site/factsheet/hima-ebel-es-saqi-iba-lebanon. Accessed on 12/03/2020

CAS. (2019). Labour Force and Household Living Conditions Survey (LFHLCS), 2018-2020, Lebanon. Central Administration of Statistics. Lebanon.

Climate Data Website, 2020. Marjayoun Climate. Available at: <a href="https://en.climate-data.org/asia/lebanon/qada-baalbak/zellaya-418250/">https://en.climate-data.org/asia/lebanon/qada-baalbak/zellaya-418250/</a>. Accessed on 12/3/2020.

Council of Development and Reconstruction (CDR). (2018). Roads and Employment Project (REP). ENVIRONMENTAL AND SOCIAL MANAGEMENT FRAMEWORK (ESMF).

Council of Development and Reconstruction (CDR). (2018). Progress Report.

El Laithy, H., Abu-Ismail, K., & Hamdan, K. (2008). Poverty, growth and income distribution in Lebanon (No. 13). International Policy Centre for Inclusive Growth.

Government of Ghana (GoG) - Ministry of Roads and Highways (MRH). (2017). ENVIRONMENTAL AND SOCIAL ASSESSMENT FOR TRANSPORT SECTOR IMPROVEMENT PROJECT (P151026).

IDAL. (2020). Bekaa Governorate. Available at <a href="https://investinlebanon.gov.lb/en/lebanon.at-a-glance/invest\_in-regions/bekaa\_governorate">https://investinlebanon.gov.lb/en/lebanon\_at-a-glance/invest\_in-regions/bekaa\_governorate</a> Accessed on 12/3/2020.

IDAL. (2020). West Bekaa District. Available at <a href="https://investinlebanon.gov.lb/Content/uploads/SideBlock/170616110924892~INVESTMENT%200">https://investinlebanon.gov.lb/Content/uploads/SideBlock/170616110924892~INVESTMENT%200</a> <a href="https://investinlebanon.gov.lb/Content/uploads/SideBlock/170616110924892~INVESTMENT%200">https://investinlebanon.gov.lb/Content/uploads/SideBlock/170616110924892~INVESTMENT%200</a> <a href="https://investinlebanon.gov.lb/Content/uploads/SideBlock/170616110924892~INVESTMENT%200">https://investinlebanon.gov.lb/Content/uploads/SideBlock/170616110924892~INVESTMENT%200</a> <a href="https://investinlebanon.gov.lb/Content/uploads/SideBlock/170616110924892~INVESTMENT%200">https://investinlebanon.gov.lb/Content/uploads/SideBlock/170616110924892~INVESTMENT%200</a> <a href="https://investinlebanon.gov.lb/Content/uploads/SideBlock/170616110924892">https://investinlebanon.gov.lb/Content/uploads/SideBlock/170616110924892~INVESTMENT%200</a> <a href="https://investinlebanon.gov.lb/content/uploads/sideBlock/170616110924892">https://investinlebanon.gov.lb/content/uploads/sideBlock/170616110924892</a> <a href="https://investinlebanon.gov.lb/content/uploads/sideBlock/170616110924892">https://investinlebanon.gov.lb/content/uploads/sideBlock/170616110924892</a> <a href="https://investinlebanon.gov.lb/content/uploads/sideBlock/170616110924892">https://investinlebanon.gov.lb/content/uploads/sideBlock/170616110924892</a> <a href="https://investinlebanon.gov.lb/content/uploads/sideBlock/170616110924892">https://investinlebanon.gov.lb/content/uploads/sideBlock/170616110924892</a> <a href="https://investinlebanon.gov.lb/content/uploads/sideBlock/170616110924892">https://investinlebanon.gov.lb/content/uploads/sideBlock/170616110924892</a> <a href="https://investinlebanon.gov.lb/content/uploads/sideBlock/170616110924892">https://investinlebanon.gov.lb/content/uploads/sideBlock/170616110924892</a> <a href="https://investinlebanon.gov.lb/content/uploads/sideBlock/170616110924892">https://investinleba

IGSPS. (2012). National Health Statistics Report in Lebanon. Institute of Health Management and Social Protection (IGSPS) at Saint-Joseph University.

Knauer, H. S., Pedersen, S., Reherman, C. N., Rochat, J. L., Thalheimer, E. S., Lau, M. C., ... & Corbisier, C. (2006). FHWA highway construction noise handbook (No. DOT-VNTSC-FHWA-06-02). United States. Federal Highway Administration.

NNA. (2016). Litani River: Between Enemy's Ambitions and Chronic Neglect... Who Will Save It From Pollution And Benefit From Its Water? National News Agency Website. Available at http://nna-leb.gov.lb/en/show-report/884/nna-leb.gov.lb/en Accessed on 16/3/2020

MOT. (2011). South Lebanon. Qada' West Bekaa. Promenade. Ministry of Tourism

OCHA. (2014). Lebanon, Bekaa Governorates Profile. The United Nations Office for the Coordination of Humanitarian Affairs. Available at <a href="https://reliefweb.int/sites/reliefweb.int/files/resources/20140811-BekaaGovernorateProfile.pdf">https://reliefweb.int/sites/reliefweb.int/files/resources/20140811-BekaaGovernorateProfile.pdf</a>. Accessed on 12/3/2020.

OSHA. (2011). Occupational Safety and Health Administration. Workers Safety Series. Protecting Yourself from Noise in Construction.

ReliefWeb Website (2020). Syria Refugee Response: Informal Tented Settlements (ITS) - 15 March 2014. <a href="https://reliefweb.int/map/lebanon/syria-refugee-response-informal-tented-settlements-its-15-march-2014">https://reliefweb.int/map/lebanon/syria-refugee-response-informal-tented-settlements-its-15-march-2014</a> Accessed on 11/03/2020

SPNL Website. (2020). Hima. Society for the Protection of Nature in Lebanon. Available at <a href="https://www.spnl.org/hima/">https://www.spnl.org/hima/</a>. Accessed on 4/2/2020

Shaban, A. (2017). Shared Water Resources of Lebanon. Available at: <a href="https://www.researchgate.net/publication/319980038\_Shared\_Water\_Resources\_of\_Lebanon">https://www.researchgate.net/publication/319980038\_Shared\_Water\_Resources\_of\_Lebanon</a>. Accessed on 16/3/2020.

Taylor, K. C. (1984). Automobile catalytic converters. In Catalysis (pp. 119-170). Springer, Berlin, Heidelberg

Transport Global Practice (GGITR) and the Gender Group (GTGDR). (2018). Good Practice Note: Addressing Gender Based Violence in Investment Project Financing involving Major Civil Works. Retrieved from: http://documents.worldbank.org/curated/en/399881538336159607/Environment-and-Social-Framework-ESF-Good-Practice-Note-on-Gender-based-Violence-English.pdf

UNDP/CEDRO. (2012). The National Bioenergy Strategy for Lebanon. United Nations Development Programme.

Available at <a href="https://www.undp.org/content/dam/lebanon/docs/Energy%20and%20Environment/Publications/The-National-Bioenergy-Strategy-report.pdf">https://www.undp.org/content/dam/lebanon/docs/Energy%20and%20Environment/Publications/The-National-Bioenergy-Strategy-report.pdf</a>. Accessed on 11/2/2020.

UNHCR. (2019). Syria Refugee Response. Bekaa and Baalbek-El Hermel Governorate. Lebanon. Available at: https://data2.unhcr.org/en/documents/download/69594. Accessed on 21/3/2020

UNHCR. (2020). Syria Refugee Response. Lebanon. Available at: https://data2.unhcr.org/en/documents/download/74600. Accessed on 21/3/2020

World Bank (WB), Government of KP (GoKP), and International Development Association (IDA) (2019). KHYBER PAKHTUNKHWA INTEGRATED TOURISM DEVELOPMENT PROJECT. ENVIRONMENTAL & SOCIAL IMPACT ASSESSMENT (ESIA) AND ENVIRONMENTAL & SOCIAL MANAGEMENT PLAN (ESMP).

World Bank Group-International Finance Corporation. (2007). Environmental, Health, and Safety (EHS) Guidelines. GENERAL EHS GUIDELINES: ENVIRONMENTAL WASTEWATER AND AMBIENT WATER QUALITY.

WHO. (2005). Air Quality Guidelines Global Update. PM 24-hour value is the 99th percentile. World Health Organization.

World Food Programme (WFP). (2016). Lebanon Road Network.

# **ANNEX 1: ENVIRONMNETAL COMPONENTS ALONG THE ROAD**

Road Code	CAZA	Name	Natural Environment (Trees, land use, surface water)	Infrastructure (Lighting, Phone/Electricity lines, culverts, water canals,)	Socio-Economic (Shops, Residential areas, traffic,)
Road 1a	Bekaa West	Kefraya intersection - Barouk Jib Janine road	S0: valley on the left side of the road, dried bushes and vegetation on both sides, ailanthus trees on the right S300: small pine trees on both sides, dried vegetation on both sides S400: bushes on the right, small pine tree on the left S500: bushes and dried vegetation on the right, small pine trees on the left S700: dried vegetation on both sides, pine trees on both sides, bushes on both sides S800: dried vegetation and bushes on both sides, small pine trees on both sides S900: small and big pine trees on the left, bushes on the right, dried vegetation on both sides S1000: willow trees, eucalyptus and pine trees on both sides, dried vegetation on both sides S1100: pine trees on both sides, dried vegetation and bushes on the right S1200: pine trees on both sides, olive trees on the right S1300: olive trees and eucalyptus on the right, cypress trees and eucalyptus on the right, cypress trees and ailanthus on the right S1500: fig trees on both sides, pine trees on the left, ailanthus, fig and olive trees on the left (these trees are not within the road delimitation), olive, pine and eucalyptus trees	Starting from S1000, there are electricity lines and lightening networks all along the road S800: road sign on the right S1100: road sign S1300: waste bins on the left S1400: a sigh for a shop on the left S2300: a sigh for a shop on the left	S1100: 1 residential house (2 stories) S1200: 3 residential houses next to each other on the left (2-3 stories), 1 half-built building, still in its concrete structure form (1 story) S1300: residential building on the left (2 stories) S1400: 1 small shop or a café on the left (1 story), 1 residential building on each side (2-3 stories) S1500: 1 residential building on the left (2 stories), 3 residential buildings on the right S1600: 1 residential building on the right (2 stories), 1 residential building on the left (2 stories) S1700: 1 residential building on the right (2 stories), 1 residential building on the left (2 stories) S1800: 2 residential buildings on the right (2 stories) S1800: 2 residential buildings on the right (2 stories), 1 residential building on the right (2 stories) S1900: 1 residential building on the left (2 stories) S2100: a 4 story building still in its concrete structure, 1 residential building on the left (4 stories) S2200: few shops on both sides, mainly on the right side (aluminium and metal shops, shops for wheels, construction material related shops), 1 residential building on the

Associated Consulting Engineers 126 | P a g e

	proyment ridject		on the right (these trees are not within the road delimitation) \$1600: olive trees on the right \$1700: pine and olive trees on both sides, fig trees on the right, olive trees on the right (these olive trees are not within the road delimitation) dried vegetation on the left \$1800: bushes on both sides, pine trees on the left, dried vegetation on both sides, fig tree on the right \$1900: green vegetation on both sides (these trees are not within the road delimitation), eucalyptus on the right, ailanthus on both sides \$2000: ailanthus on both sides, olive trees on the left (these olive trees are not within the road delimitation) \$2100: ailanthus on the right, olive trees on the left (these olive trees are not within the road delimitation) \$2200: eucalyptus on the left, small pine trees on the right \$2300: pine trees, eucalyptus and cypress trees on both sides		right (2 stories), 1 residential building on the left (3 stories) S2300: gas station on the left, 1 residential building on the right (2 stories), Lebanese army point
Road 6b	Bekaa West	Yohmor- Qellya	S0: No trees seen S100: olive trees on both sides S200: ailanthus on both sides, small bushes different type of trees on the left (these trees are not within the road delimitation), pine trees on the right, bushes on the left S400: pine trees on the right, valley on the left S700: dried vegetation on the left, pine and olive trees on the right S800: pine trees on the left, olive trees on the right S900: valley on the right, pine trees on both sides	Many stations had signs and images along the roads electricity lines and lightening networks all along the road S6200: road sign S7300: waste bin	S0: several shops along both sides (metal shops, construction material related, meat shops, markets), residential buildings (2-3 stories) on both sides S100: several shops along both sides (metal shops, construction material related, meat shops, markets), residential buildings (2-3 stories) on both sides S200: small restaurant on the left and right side, residential buildings on both sides S700: 1 residential building on the left, metal shop on the left S900: 1 residential building on the left S1200: gas station on the right

Associated Consulting Engineers 127 | P a g e

	S1000: dried bushes, ailanthus, and pine	
	trees on the left, pine trees on the right	
	S1200: pine trees on the right, olive trees on	
	the left	
	S1300: pine trees on both sides, olive trees	
	and ailanthus on the left, planted green area	
	and flowery on the left (these are not within	
	the road delimitation)	
	S1400: pine trees on the left, olive trees on	
	the right	
	S1600: pine trees on both sides, scattered	
	bushes and dried vegetation on both sides	
	S1800: dried vegetation on both sides, pine	
	trees on both sides, valley on the right	
	S2000: dried vegetation and pine trees on the	
	right, olive trees and dried vegetation on the	
	left, valley on the right	
	S2200: pine trees on both sides, olive trees	
	and dried vegetation on the left, valley on the	
	right	
	S2400: olive trees and eucalyptus on both	
	sides, dried vegetation on the left	
	S2600: dried vegetation on both sides, pine	
	trees on the left, valley on the right	
	S2800: dried land alongside the road, pine	
	trees on the left and sand stockpiles since	
	there is a quarry site	
	S2900: sand alongside the road since the	
	road passes through the quarry site. Sandy	
	and dusty due to the quarry	
	S3200: dried vegetation on the left, pine trees	
	on both sides, valley on the right. Sandy and	
	dusty due to the quarry	
	S3600: olive trees on the right, pine trees on	
	both sides, dried vegetation on the left, valley	
	on the right	
	S5200: pine trees on both sides, eucalyptus	
	on the right, olive trees on the left	
	S5400: different trees on the right, pine trees	
	on the left	
	S5500: pine trees and eucalyptus on both	
	sides, different type of trees alongside the	
	road	
_		

S1300: 1 car repair shop on the right S1400: 1 small market shop to the right 1 residential building to the right, 1 residential building in the left S2400: 1 shop on the right (a shop for trading)

S2900: a quarry site through which the road passes

S5400: 1 building in the construction phase on the left

S5600: 1 residential building on the right (3 stories)

S6200: a building still being constructed on the left, 1 residential building on the right S6900: 2 residential buildings on the left (2-3 stories)

S7000: Lebanese army point

S7200: 1 residential building on the right (3 stories)

S7300: 1 residential building (2 stories) and 1 shop on the left, 3 residential buildings (2-3 stories) and shop on the right

S8000: 2 residential buildings on the left, 1 residential building on the right

S8500: a minor construction site on the left since sand piles are seen

Associated Consulting Engineers 128 | P a g e

Roads and Employment Project		Environr	mental and Social Management Plan Bekaa West Caza
	S5600: pine trees on both sides, dried vegetation on the left, valley on the right S6200: pine trees on both sides, few olive trees on the left, eucalyptus on the right, valley on the right S7200: dried vegetation and pine trees on the left S7300: pine trees on both sides S7400: pine trees on both sides, eucalyptus and willow on the right S7800: olive trees on both sides, pine trees on the left (these are not within the road delimitation) S8000: eucalyptus and willow on the right, pine trees on both sides, valley on the right S8500: pine trees on both sides, different trees on the right including eucalyptus and willow, sand stockpile on the left for a minor construction site		

Associated Consulting Engineers 129 | P a g e

# ANNEX 2: CODE OF CONDUCT

#### 1. Background

The purpose of these *Codes of Conduct and Action Plan to Prevent Gender-based Violence (GBV) and Child Abuse/Exploitation (CAE)* is to introduce a set of key definitions, core Codes of Conduct and guidelines that establish mechanisms for reporting, addressing, monitoring and sanctioning GBV and CAE within the work site and in its immediate surrounding communities.

The Codes of Conduct aim to prevent and/or mitigate the risks of GBV and CAE within the context of Roads and Employment Project for the Government of Lebanon to be funded under the World Bank financed Roads and Employment Project (REP). These Codes of Conduct are to be adopted by the civil works contractors, as well as supervision consultants.

Mutual respect and fair treatment by all parties, that include an understanding on the impact their presence has on the communities living in the areas targeted by the project, are deemed of utmost importance to create a respectful, pleasant and productive work environment. This will help prevent issues with GBV and CAE, thereby guaranteeing a safe environment to work in and around. The Codes also present clear guidelines for sanctions of staff should they be warranted. By ensuring that the project's staff respects the project environment and its communities, a successful attainment of the project objectives will be achieved.

#### 2. Definitions

The following definitions apply:

- Gender-Based Violence (GBV) is defined as any conduct, comment, gesture, or contact perpetrated by an individual (the perpetrator) on the work site or in its surroundings, or in any place that results in, or is likely to result in, physical, sexual or psychological harm or suffering to another individual (the survivor) without his/her consent, including threats of such acts, coercion, or arbitrary deprivations of liberty.
- Child Abuse and Exploitation (CAE)- is defined as physical, sexual or psychological harm of minor children (i.e. under the age of 18) including using for profit, labor, sexual gratification, or some other personal or financial advantage. This also includes other activities such as using computers, mobile phones, or video and digital cameras appropriately, and never to exploit or harass children or to access child pornography through any mediums
- Child Protection (CP) An activity or initiative designed to protect children from any form of harm, particularly arising from CAE.

- Child- is used interchangeably with the term 'minor' and, in accordance with the
  United Nations
  United Nations Glossary on Sexual Exploitation and Abuse, refers to a person under
  the age of 18
- Grooming is defined as behaviors that make it easier for a perpetrator to procure a child for sexual activity. For example, an offender might build a relationship of trust with the child, and then seek to sexualize that relationship (for example by encouraging romantic feelings or exposing the child to sexual concepts through pornography).
- Online Grooming-is the act of sending an electronic message with indecent content
  to a recipient who the sender believes to be a minor, with the intention of procuring
  the recipient to engage in or submit to sexual activity with another person,
  including but not necessarily the sender. For further details, refer to the
  Criminal Code Act 1995, Division 474 (telecommunications offences, subdivision
  C).
- **Survivor/Survivors** is defined as the person(s) adversely affected by GBV or CAE. Women, men and children can be survivors of GBV; children of CAE.
- **Perpetrator** is defined as the person(s) who commit(s) or threaten(s) to commit an act or acts of GBVorCAE.
- **Work site-** is defined its the area in which Roads Rehabilitation works are being conducted, as ·part of interventions planned under the World-Bank-funded Roads and Employment Project (REP).
- Work site surroundings- are defined as the 'Project Area of Influence' which are any area, urban or rural, directly affected by the project, or located within the distance of three kilometers radius from the work site and/or worker's camps, including all human settlements found on it.
- Consent is defined as the informed choice underlying an individual's free and voluntary intention, acceptance or agreement to do something. No consent can be found when such acceptance or agreement is obtained through the use of threats, force or other forms of coercion, abduction, fraud, deception, or misrepresentation. Any use of a threat to withhold a benefit, or of a promise to provide a benefit, or actual provision of that benefit (monetary and nonmonetary), aimed at obtaining an individual's agreement to do something, constitutes an abuse of power; any agreement obtained in presence of an abuse of power shall be considered non-consensual. In accordance with the United Nations, the World Bank considers that consent cannot be given by children under the age of 18, even in the event that national legislation of the country into which the code of conduct is introduced has a lower age Mistaken belief regarding the age of the child and consent from the child is not a defense.

- Contractor is defined as any fim1, company, organization or other institution that has been awarded a contract to conduct Roads Rehabilitation works in the context of the Roads and Employment Project (REP) and has hired managers and/or employees to conduct this work.
- Consultant is defined as .any firm, company, organization or other institution that has been awarded a contract to provide consulting services in the context of the REP, and has hired managers and/or employees to conduct this work.
- Manager- is defined as any individual offering labor to the contractor or consultant, on or off the work site, under a formal employment contract and in exchange for a salary, with responsibility to control or direct the activities of a contractor's team, unit, division or similar, and to supervise and manage a predefined number of employees.
- Employee- is defined as any individual offering labor to the contractor or consultant on or off the work site, under a formal or informal employment contract or arrangement, typically but not necessarily in exchange for a salary (e.g. including unpaid interns and volunteers), with no responsibility to manage or supervise other employees.
- Grievance Response Mechanism (GRM) the process established by the REP project to receive and address complaints.
- **Standard Reporting Procedure** is defined as the prescribed procedure to be followed when reporting cases of GBV or CAE.
- Accountability Measures- is defined as the measures put in place to ensure the
  confidentiality of survivors and to hold contractors, consultants and the client
  responsible for instituting a fair system of addressing cases of GBV and CAE.
- **Response Protocol** is defined as the mechanisms set in place to respond to cases of GBV and CAE.
- **GBV and CAE Compliance Team:** A team established by the Contractor and/or Consultant to address GBV and CAE issues with the work force.

#### 3. Codes of Conduct

This chapter presents three Codes of Conduct for use:

Company Code of Conduct: Commits the company to addressing GBV and CAE issues;

- Manager's Code of Conduct: Commits managers to implementing the Company Code of Conduct, as well as those signed by individuals; and,
- Individual Code of Conduct: Code of Conduct for each individual working on REP.

#### Company Gender Based Violence and Child Abuse/Exploitation Code of Conduct

Contractors and consultants are obliged to create and maintain an environment which prevents gender based violence (GBV) and child abuse/exploitation (CAE) issues, and where the unacceptability of GBV and actions against children are clearly communicated to all those engaged on the project. In order to prevent GBV and CAE, the following core principles and minimum standards of behavior will apply to all employees without exception:

- 1. GBV or CAE constitutes acts of gross misconduct and are therefore grounds for sanctions, penalties and/or termination of employment. All fonns of GBV and CAE including grooming are unacceptable be it on the work site, the work site surroundings, or at worker's camps. Prosecution of those who c01mnit GBV or CAE will be pursued.
- 2. Treat women and children (persons under the age of 1.8) with respect regardless of race, color, language, religion, political or other opinion, national, etlmic or social origin, property, disability, birth or other status.
- 3. Do not use language or behavior towards women or children that is inappropriate, harassing, abusive, sexually provocative, demeaning or culturally inappropriate.
- 4. Sexual activity with children under 18-including through digital media-is prohibited. Mistaken belief regarding the age of a child and consent from the child is not a defense.
- 5. Exchange of money, employment, goods, or services for sex, including sexual favors or other forms of humiliating, degrading or exploitative behavior is prohibited.
- 6. Sexual interactions between contractor's and consultant's employees at any level and member of the communities surrounding the work place that are not agreed to with full consent by all parties involved in the sexual act are prohibited (see definition of consent above). This includes relationships involving the withholding, promise of actual provision of benefit (monetary or nonmonetary) to community members in exchange for sex- such sexual activity is considered "nonconsensual" within the scope of this Code.
- 7. Where an employee develops concems or suspicions regarding acts of GBV or CAE by a fellow worker, whether in the same contracting finn or not, he or she must report such concerns in accordance with Standard Reporting Procedures.
- 8. All employees are required to attend an induction training course prior to commencing work on site to ensure they are familiar with the GBV and CAE Code of Conduct.
- 9. All employees must attend a mandatory training course once a month for the duration of the contract starting from the first induction training prior to commencement of work to reinforce the understanding of the institutional GBV and CAE Code of Conduct.
- I 0. All employees will be required to sign an individual Code of Conduct confirming their agreement to support GBV and CAE activities.

## Company Gender Based Violence and Child Abuse/Exploitation Code of Conduct

Contractors and consultants are obliged to create and maintain an environment which prevents gender based violence (GBV) and child abuse/exploitation (CAE) issues, and where the unacceptability of GBV and actions against children are clearly communicated to all those engaged on the project. In order to prevent GBV and CAE, the following core principles and minimum standards of behavior will apply to all employees without exception:

- GBV or CAE constitutes acts of gross misconduct and are therefore grounds for sanctions, penalties
  and/or termination of employment. All forms of GBV and CAE including grooming are
  unacceptable be it on the work site, the work site surroundings, or at worker's camps. Prosecution
  of those who commit GBV or CAE will be pursued.
- Treat women and children (persons under the age of 18) with respect regardless of race, color, language, religion, political or other opinion, national, ethnic or social origin, property, disability, birth or other status.
- Do not use language or behavior towards women or children that is inappropriate, harassing, abusive, sexually provocative, demeaning or culturally inappropriate.
- Sexual activity with children under 18—including through digital media—is prohibited. Mistaken belief regarding the age of a child and consent from the child is not a defense.
- Exchange of money, employment, goods, or services for sex, including sexual favors or other forms of humiliating, degrading or exploitative behavior is prohibited.
- 6. Sexual interactions between contractor's and consultant's employees at any level and member of the communities surrounding the work place that are not agreed to with full consent by all parties involved in the sexual act are prohibited (see definition of consent above). This includes relationships involving the withholding, promise of actual provision of benefit (monetary or nonmonetary) to community members in exchange for sex – such sexual activity is considered "nonconsensual" within the scope of this Code.
- Where an employee develops concerns or suspicions regarding acts of GBV or CAE by a fellow worker, whether in the same contracting firm or not, he or she must report such concerns in accordance with Standard Reporting Procedures.
- All employees are required to attend an induction training course prior to commencing work on site
  to ensure they are familiar with the GBV and CAE Code of Conduct.
- All employees must attend a mandatory training course once a month for the duration of the contract starting from the first induction training prior to commencement of work to reinforce the understanding of the institutional GBV and CAE Code of Conduct.
- All employees will be required to sign an individual Code of Conduct confirming their agreement to support GBV and CAE activities.

I do hereby acknowledge that I have read the foregoing Code of Conduct, do agree to comply with the standards contained therein and understand my roles and responsibilities to prevent and respond to GBV and CAE. I understand that any action inconsistent with this Code of Conduct or failure to take action mandated by this Code of Conduct may result in disciplinary action.

FOR THE COMPANY			
Signed by			
Title:	F6	14	
Date:			

# Manager's Gender Based Violence and Child Protection Code of Conduct

Managers at all levels play an important role in creating and maintaining an environment which prevents GBV and prevents CAE. They need to support and promote the implementation of the Company and Individual Codes of Conduct. To that end, they must adhere to the Manager's Codes of Conduct. This commits them to support and developing systems which maintain a GBV-free and child safe work environment. These responsibilities include but are not limited to:

#### 1. Mobilization

- Establish a GBV and CAE Compliance Team (GCCT) from the contractor's and consultant's staff
  to write an Action Plan that will implement the GBV and CAE Codes of Conduct.
- 2. The Action Plan shall, as a minimum, include the
  - Standard Reporting Procedure to report GBV and CAE issues through the project Grievance Response Mechanism (GRM);
  - b. Accountability Measures which will be taken against perpetrators; and,
  - Response Protocol applicable to GBV survivors/survivors and perpetrators.
- Coordinate and monitor the development of the Action Plan and submit for review to the CDR and the PIU safeguards specialist, as well as the World Bank prior to mobilization.
- 4. Update the Action Plan to reflect feedback and ensure the Action Plan is carried out in its entirety.
- Provide appropriate resources and training opportunities for capacity building so members of the GCCT feel confident in performing their duties. Participation in the GCCT will be recognized in employee's scope of work and performance evaluations.
- Ensure that contractor, consultant and client staff are familiar with the REP GRM and that they can use it to anonymously report concerns over GPV and CAE (See Section 4.2 in the Action Plan).
- Hold quarterly update meetings with the GCCT to discuss ways to strengthen resources and GBV and CAE support for employees and community members.

#### 2. Training

- All managers are required to attend an induction manager training course prior to commencing
  work on site to ensure that they are familiar with their roles and responsibilities in upholding the
  GBV and CAE Codes of Conduct. This training will be separate from the induction training course
  required of all employees and will provide managers with the necessary understanding and
  technical support needed to begin to develop the Action Plan for addressing GBV and CAE issues.
- Provide time during work hours to ensure that direct reports attend the mandatory REP facilitated induction GBV and CAE training required of all employees prior to commencing work on site.
- Ensure that direct reports attend the monthly mandatory training course required of all employees to combat increased risk of GBV and CAE during civil works.
- Managers are required to attend and assist with the REP facilitated monthly training courses for all
  employees. Managers will be required to introduce the trainings and announce the self- evaluations.
- Collect satisfaction surveys to evaluate training experiences and provide advice on improving the effectiveness of training.

#### 3. Prevention

All managers and employees shall receive a clear written statement of the company's requirements
with regards to preventing GBV and CAE in addition to the training.

- Managers must verbally and in writing explain the company and individual codes of conduct to all direct reports.
- All managers and employees are to sign the individual 'Code of Conduct for GBV and CAE', including acknowledgment that they have read and agree with the code of conduct.
- 4. To ensure maximum effectiveness of the Codes of Conduct, managers are required to prominently display the Company and Individual Codes of Conduct in clear view in public areas of the work space. Examples of areas include waiting, rest and lobby areas of sites, canteen areas, health clinics.
- All posted and distributed copies of the Company and Individual Codes of Conduct should be translated into the appropriate language of use in the work site areas (ex. Arabic, French, English).
- Managers will encourage employees to notify the GRM of any acts of threats or violence to women
  or children they have witnessed or received, or have been told that another person has witnessed or
  received, or any breaches of this code of conduct.
- Mangers should also promote internal sensitization initiatives (e.g. workshops, campaigns, on-site demonstrations etc.) throughout the entire duration of their appointment in collaboration with the GCCT and in accordance to the Action Plan.
- Managers must provide support and resources to the GCCT to create and disseminate the internal sensitization initiatives through the Awareness-raising strategy under the Action Plan.

#### 4. Response

- Managers will be required to provide input, final decisions and sign off on the Standard Reporting Procedures and Response Protocol developed by the GCCT as part of the Action Plan.
- Once signed off, managers will uphold the Accountability Measures set forth in the Action Plan
  to maintain the confidentiality of all employees who report or (allegedly) perpetrate incidences of
  GBV and CAE (unless a breach of confidentiality is required to protect persons or property from
  serious harm or where required by law).
- 3. If a manager develops concerns or suspicions regarding any form of GBV or CAE by one of his/her direct reports, or by an employee working for another contractor on the same work site, s/he shall immediately refer the case to the competent authorities (Police) and, at the same time, report the case to the GRM and the GCCT for internal processing according to the established reporting and accountability measures. Always respecting the survivor's choices if a survivor has been identified.
- 4. Once a sanction has been determined, the relevant manager(s) is/are expected to be personally responsible for ensuring that the measure is effectively enforced, within a maximum timeframe of 14 days from the date on which the decision was made.
- Managers failing to comply with such provision can be in turn subject to disciplinary measures, to be determined and enacted by the company's CEO, Managing Director or equivalent highestranking manager. Those measures may include:
  - a. Informal warning
  - b. Formal warning
  - Additional Training
  - d. Loss of up to one week's salary.
  - Suspension of employment (without payment of salary), for a minimum period of 1 month up to a maximum of 6 months.
  - f. Termination of employment.
- Ultimately, failure to effectively respond to GBV and CAE cases on the work site by the contractor's managers or CEO may provide grounds for legal actions by authorities.

I do hereby acknowledge that I have read the foregoing Code of Conduct, do agree to comply with the standards contained therein and understand my roles and responsibilities to prevent and respond to GBV and CAE. I understand that any action inconsistent with this Code of Conduct or failure to take action mandated by this Code of Conduct may result in disciplinary action.

mandated	by this Code of Conduct may result in disciplinary action.
	FOR THE EMPLOYER
	Signed by
	Title:
	Date:

# **ANNEX 3: PUBLIC DISCLOSURE HEARING**

# Roads and Employment Project Public Hearing Session ESMP for the rehabilitation of Selected Roads in Bekaa West Caza

Location: The Husseiniyeh of Yohmour Village

Date & Time: 09/01/2020 from 10:00 am to 11:30 am

Attendees: 50 attendees (List below)

#### **Proceedings:**

#### 1. Welcome Remarks

The public hearing opened with a word from ACE representative who introduced the overall project and its objectives and relevant organizations including CDR and the World Bank.

#### 2. Presentation

The Environmental Expert from ACE provided a detailed description of the roads and proposed rehabilitation works, purpose of the hearing, EIA process, World Bank requirements, and listed the potential environmental issues associated with construction and operation of the project.

#### 3. Discussion

The floor was then opened for discussion and questions. The main issues that were raised are as follows:

- One concern was about the width of the road that will be covered by the asphalt and if there is a possibility to reduce the acuteness of the sharp curves within the project area and what will be the thickness of the asphalt. The CDR representative and the consultant responded to the road widening comment by saying that the project will not cover the widening of the road except for special safety conditions. The consultant also ensured that land acquisition will not be considered in this project as it is a long procedure and require different documents and there is no available budget for this. As for the thickness of the asphalt, the consultant indicated that this will depend on different parameters including the condition of the base coarse and the volume of traffic.
- A mayor proposed and emphasized the importance of creating a main highway that connects the Bekaa West to the South Governorate, the Jezzine Kfarhoune road. CDR responded that said this can be taken into consideration in the future.
- A participant mentioned to the CDR that they used to get funds that include the rehabilitation of roads with the construction of infrastructure. However, he claims that after the road rehabilitation project, new infrastructure works could be done by the municipalities and causing as a consequence the damage of the rehabilitated roads. CDR said this must be taken into consideration by coordinating with the municipalities to identify any new infrastructure works prior to the implementation of the road rehabilitation works.
- All participants were noting that CDR and the Consultant must stress on the contractor to hire local workers. CDR assured the participants that efforts will be maximized to hire local workers.

- The mayor of Sohmor village mentioned that other roads could have a priority such as the rehabilitation of the bridge that connects Machghara to Sohmor. Moreover, another attendee mentioned that Sohmor village has a water drainage issue as it does not include a storm water drainage system. Hence, he insures that the rehabilitation of the road will be of no purpose if this network won't be implemented. CDR responded that the project designer is taking drainage issues into consideration for all selected roads. However, it is important to note that this particular section of the road (Machghara Sohmor bridge) is not part of the selected road.
- Concerns were expressed about the sharp curve at the quarry site on the road of Yohmour, Zelleya and Qellya. CDR assured the participants that the project will take this into consideration and that it will ensure all the required safety measures.

#### 4. Women's Session

Following the main discussion, a separate session was held with the female participants. The purpose of the session was to obtain women's feedback on the project and focus on their concerns and suggestions. The main issues raised during this session are as follows:

- All the women claimed that it is essential to do all the rehabilitation works during summer time as
  this period is safer for their children. Moreover, they insisted that this period should not take a
  long time.
- They mentioned that the road at the entrance of the village called Ain El Tineh is in a very bad condition and should be rehabilitated as soon as possible.
- A woman mentioned that the bad conditions of the roads have limited their movement from village to another and have limited their shopping activities from neighboring villages.
- All the woman agreed that the existing road bumps should be adequately implemented. They
  claimed that the distance between road bumps as well as their elevation is not reasonable at all.
- A woman expressed her concern about the height of the side walls. She claimed that the road sides have various cliffs and that the walls should be of adequate height to prevent the fall of cars in the case of accidents and ensure safety.
- None of the women expressed any concerns about restriction of movement during the
  construction works due to the influx of workers to the area. However, the women claimed that
  they will definitely cooperate with them and sell them food so this will contribute positively to
  improve the economy.
- All woman mentioned that the main problem on the project roads is the lack of lightening. This
  has regularly prevented them from driving along these roads especially in the sections that do not
  have any residential areas, hence, women are scared to drive along these obscure roads.
- A women mentioned that the bad conditions of the roads are mainly due to the high and regular movement of heavy trucks entering and leaving the quarrying site on the road of Yohmour, Zelleya and Qellya.

Photographic documentation of the public hearing can be found on the following pages.



















## **List of Attendees**

جلسة مشاركة عامة . الحضور PUBLIC HEARING - ATTENDANCE SHEET مشروع الطرق والعمالة في لبنان 3.6 - West Bekaa								
9-Jan-20 المؤسسة البلدة الصلة الهاتف الإمضاء الإمضاء								
Signature	Telephone	Position	Town	Institution	Name			
201	141,4511	موا على ً	800 18 Colors	からンソントラしゃト	W/1/20 1 = 05			
Atte	V1/ <99 291	موا طئ	المعالى المعال	ما مب تعلق نبرين	de 18 18 20			
Dis	VI/ IA7991	حوا على	محدالقاع الغرى	ماجب منتزه	Jul 25			
11/2	153 231 71	خانا المتاعى	J-81 8601 15- Altri	Celly o in cop	وسام في هواد			
		. 0		3. 2	معارضنك وم			
friffuens	71 763628	Engineer		1C €	فراس الخدي			
	1 060 574	Environmetal Researcher		ACE	جوانا زغریتی			
Do	03/207215	Protestal sta		ACE	علي العبر			
( Con	03/549631	3) cooldinator	1	CDR	ماني اورى			
5	11/2/11/	20.00	محر البقاع النزى	Told usig west	नी की वर्ति			
000	VIJOUGAR		لمحم النقيل العياك		حدي صير			
فروک	1/740970		بحمد النقا بالفك		cus gis			
4	VI/CARILY		ميمر البقاع العرب	1	ن کی اتباد			
	71/572850	asker/asker	المراليقاع اللابي	مدرمة لح الاحمة	an ilah elah			
The state of the s	N3 YOYEN	مد ا من	كمرالين واللجي	ربت منزل	فأجمه ومرور			
The second second	- 410,10C1	ودسية المركز	-730	مركد الحدما عالى عار	عيله عدل			
Ses	167450-73	22	ن يحمد البيق التوبي	مركز الخدعات بعملا المراع	نيب عبالا العمار			
- S			بات م	المواد الدرد	ا سان ۱ سان			
Asi .	76/975872		,F,	ما الما الما الما الما الما الما الما ا	زهداء عد			
ىدى تراف	76/051029		75	a Engl	ندی دوست			
a de	71-366930		ملياً	(abelatio)	ريان حاليا			

جلسة مشاركة عشد . الحضور PUBLIC HEARING - ATTENDANCE SHEET مشروع الطرق والعملة في لبنيان 3.6 - West Bekaa								
الإمضاء Signature	الهاتف Telephone	الصفة Position	Lowu (trire	المؤسسة Institution	الاسم Name			
Sk	50 PPP VYV	1412	بعد المقاء الغرب	2 12-6 W 2 631	reise de			
grice	- IKANO EVE	à l'es	SPELLE LEWIN	Mai pur lie	mi incire			
- Frank	1,4969910	فعتار	عد القالالقلا	عفتا ربلاة سحر	علال فغورز منع			
Alle	Vyvovo.	real comis	~~	and Cris	Winde ma			
-	NATANA	ر تيس ملائي	VV.	VIJa de Cuts	ses I site de			
215/00	SLAKUSIK	معتار	1 7	ملخنار لمدة كير	why & sole			
1 de la companya della companya della companya de la companya della companya dell	it, avaa.c	163	2Vi	N/15W13	Culis is at			
15-10/5	13,34N Y.	معاطن	- VI	'ale les	rainais			
1 4	, x a V a !	id 199	ياحي	it's	job ou id			
SE.	V (/ EE N . L M	فاعر	7.31	عداطن	والى أجبر ولت			
- g	V-/97. 119	وسُب ملاب	الما	لبَّةَ ربِيل	وُلِد على عبوالد			
- Class		P 12	Ny/	ables &	on pros 6 ( Aus			
Aff.	VI/IA9957	in you	- 7	in sign	vol & voi			
onf	V., 7 V. E E V	ود في	185	الجارة فوسليا -	che in Escher			
(Pal's	1 VOOVI	( o w )	N.S.	وارد	all serve			
des	VIYOON	مواطن		مواطن	v ls of comp			
Yar	V11VEVVY	ديدر	- 57	reto ting	ot welige			
Vefrigo .	YLYRZIIV	فعاليات	ما	معاسات	ع: يزسنا عبل			
flore	14,9VCC07	ر بنے باریخ	مددي ر	ميل دن	CAL Serve			
(4)	PFAOTZT	ر عب بلد ي	عيناليه	ر يس ملاية	o is is in			
2/3/3	V./71C7.	ائن بئى البرى	الغرية	بدي لزيا	عداله طرلا			

جلسة مشاركة عامة . الحضور PUBLIC HEARING - ATTENDANCE SHEET مشروع الطرق والعمالة في لبنان 3.6 - West Bekaa							
الامضاء		الصفة	البلدة	المؤسسة	الاسم		
Signature	76/052029.	Position منه و له الدحة ما عيد و من الدحة ما عيد و من الدفة ع الفريق	Town عين التينة	Institution	Name		
	11229568	ف النوع الفرين عار ترج يمزاي إلى الفري	-	الهيات النابية	امل أجمد سنعت وع		
001001	76686751	aslast de li		251-110	أسمى رضا		
الما المحة الخديد	70/075637	أجتها عبه		مینات سائیة میناح نائیة	عا محمد على الزم		
	XVIZENO	A.	ay NI	رشے ملہ کے	ail sy		
-	70/075537 X/VIRAO	عدا فرز	Vipo 9 ticos Jes		er is		
		04 5			, , , , ,		
					(¥		
					32		

#### **Presentation during Public Hearing**



## نقاط حوار الجلسة

- Sales
- come unal.
- · الحيات البعثية بالبث و ٤
- مراحل اعداد الغطة البينية والاه
- وصف المشروع وأبرز حكوناته
- الأثار البينية والاجتماعية الايجابية المعتملة المشروع
- الاتار البينية والاجتماعية السلبية المحتملة المشروع
  - ، أسئة ومنافشة عانية



#### 4 10

- · تتمتع شبكة الطرق في لبنان بنطاق وتغطية كافيين بشكل عام
- لكن نسبة كبيرة من تلك الطرق في حالة سينة وهو الأمر الذي يؤدي
   إلى إعاقة التنمية المحلية والاقتصادية، خاصة في المناطق الريفية التي
   تعتبر فيها حالة شبكة الطرق أدنى مستوئ من حالة الطرقات على
   المستوى الوطني ككل

#### مقتمة

- يخطط مجلس الانماء والاعمار لتتفيذ مشروع الطرق والعمالة في لبنان
   عبر تمويل من البنك الدولي
  - . يشمل المشروع أعمال تأهيل عدة طرق في بلدات من كافة الأقضية اللذندة
  - بهنف هذا المشروع إلى تحسين كفاءة قطاع الطرق من خلال تحديد أولويات أعمال الطرق وتحسين تفنيات إدارة شيكة الطرق والسلامة المدة





## 1. أهداف اللقاء

- · إعلام الرأي العام بالمشروع لإبداء ملاحظاتهم وفقاً لسياسة ضمانات البنك النولي (سياسة تشخيلية رقم 4.01)
- عرض لأهم الاثار البينية والاجتماعية والتتابير التخفيفية المرتبطة بتنفيذ المشروع
- مشاركة الحضور بمناقشة الفضايا المطروحة وطرحهم لقضايا جديدة أم تذكر
  - مناقشة خطة الإدارة البينية والاجتماعية للمشروع

## 2. الجهات المغية بالمشروع

بيهة	المقة
البنك الدولي	ممؤل المشروع
مجلس الانماء والاعمار	إدارة وتتغيذ
المكتب الهندسي الإستشاري ACE	استشاري هندسي و بيني















# 4.4 صور ثحة مواقع ضمن تعشروع في قضاء فيقاع ثغريي

# 4.4 مسور لحدة مواقع مشمن المشروع في فضاء البقاع الغريس



# 5. ماذا يتضمن المشروع خلال مرحلة التنفيذ؟

# يناه على الدراسات الهندسيّة، إن أعمال التأميل المقارحة خلال مرحلة التنفيذ تضمّ الثاني حسب المنطقيات القيم والسائمة العامة:

- تأمين إتاهيل الطيقات الإسفلتية و الاساس
- · تأمين/تأهيل إشارات سير و تخطيط الطرقات
  - تأمین/تأهیل جدر ان دعم استنادیة
  - ، تأمين/تأهيل حواجز سلامة جانبية

# 5. ماذا يتضمن المشروع خلال مرحلة التنفيذ؟

# يناءُ على الدراسات الهندسيّة، إن أعمال التأهيل المقترحة خلال مرحلة التنقيدُ تضمَ النّائي حسب المتطلبات الفتية والسلامة

- تأمين/تأهيل أقنية، عبارات لتصريف مياه الأمطار
  - ، تأهيل شبكات إنارة
    - ، تاهيل ارصفة



# 6. الآثار البينية والاجتماعية الإيجابية للمشروع

- تظيل الازدجام المروري وتسهيل التنقل في وإلى الغضاء
- خلق فر ص عمل الأبناء المنطقة والمساهمة في التنمية الاقتصادية المطية
- المحافظة على السلامة العامة في الطرقات من خلال تقلبل حوادث السير
  - . تشجيع الشركات المحلية من خلال بيع المواد الخام والالات والسلع
    - ازدهار التعنية الاقتصادية والاجتماعية في المداطق الريفية
      - التظليل من تلوث الهواء والغبار



# الأثار البينية والاجتماعية السلبية المحتملة للمشروع خلال مرحلة التنفيذ

243	الأثر المعتمل
أعدل بذاء أواصلاح مجاري مياه الأمطار	أسترار على الباية التمثية
فلع الأشجار والنبائات	مدرر على الثوع المواق
التظمن غير المليدمن الغايات المسلية	تثرث التزية والمياء
لخشال لحالة حرانث تدرب	اللوث الثوية والسياء
	مير صبية
<ul> <li>التشر البليم من التابات السلبة الثانية ع</li> </ul>	راصل لتنبذ
<ul> <li>مسيقة الله الإليات بشكل نوري لمنع حرانث</li> </ul>	شرب



# الآثار البينية والاجتماعية السلبية المحتملة للمشروع خلال مرحلة التشغيل

 أسئلة و مناقشة عامة يمكم إداء رابكر:

عدر الاراسش مع
عدر الاراسش الإستشاري المنك الهناس الإستشاري المنك الهناس الإستشاري مالمناز (1497250 مالمناز (1497550 مالمناز (1497550 مالمناز (1497550 مالمناز (1497550 مالمناز (1497550 مالمناز (140مال مع مياس الإساء و الأعاش و الاساء و الأساء و الاساء و الاساء

لُكــــراً لحضوركم ومشاركتكم

...

# ANNEX 4: GRIEVANCE REDRESS MECHANISM (GRM) FORM

Reference No:		
Contact Information		By Post: Please provide mailing address:
Please mark how you wish to		
be contacted (mail, telephone, e-mail).		
e-many.		
		By Telephone:
		By E-mail
Preferred Language for		Arabic
communication	П	English
Description of Incident or Grieva	nce:	What happened? Where did it happen? Who did it happen to?
		What is the result of the problem?
Date of Incident/Grievance		
		☐ One time incident/grievance (date)
		☐ Happened more than once (how many times?)
		☐ On-going (currently experiencing problem)
What would you like to see hap	pen to	p resolve the problem?
Signature:		
		<del></del>
Date:		

# **GRM Log Book**

Name/gro	Complaint	Descripti	Proposed	Date of	Status		
up of commente r/complain ant	Received date	on of Issues	Corrective Actions	Respons e	Solve d	Ongoin g	Pendi ng