

Consultancy Services For Roads Routine Maintenance For Lot 18 (Baabda Caza)

CDR Contract No. 20833

Final Tender Documents For Roads Routine Maintenance

Environmental and Social Management Plan (ESMP)

November 2023



DAR AL HANDASAH NAZIH TALEB & PARTNERS دار الهند ســـــة نزيــه طالب وشــركاه



Table of Contents

Table of	Contents	. i
List of T	Tables	iii
List of F	igures	iii
List of F	igures in Annexes	iii
Abbrevia	ations and Acronyms	. <i>v</i>
EXECU	TIVE SUMMARY	vi
1 Intr	oduction	.1
1.1	Project Background	. 1
1.2	Project Rationale	. 2
1.3	Report Objectives	. 2
1.4 1.4.1 1.4.2 1.4.3	2 Methodlogy for Stakeholders Engagement	3 3
2 Exis	sting Policies, Legal and Administrative Framework	4
2.1	Legal Framework	. 4
2.2	Institutional Framework	. 5
2.3	Environmental Standards	. 5
2.4 2.4.1 2.4.2	8	6
3 Des	cription of the Proposed Project	. 7
3.1	Project Scope and Location	. 7
3.2	Project Activities	10
3.3	Equipment and Materials/Items	11
3.4	Staffing and Site Facilities	12
4 Des	cription of the Environment and Social Context	12
4.1 4.1.1 4.1.2 4.1.3 4.1.4 4.1.5	 Subsurface and Surface Conditions Climate Ambient Air. 	12 13 13 14
4.2	Biological Environment	14
4.3 4.3.1 4.3.2	8	15

5	Pot	ential Impacts and Proposed Mitigation measures	. 17
	5.1	Positive Impacts	. 17
	5.2	Negative Impacts	. 17
	5.3	Management Plans	. 18
6	Mo	nitoring Plans	. 29
	6.1	Institutional Setup	. 29
	6.2	Capacity Building	. 30
	6.3	Monitoring Plans Implementation	. 30
	6.4	Documentation and Reporting	. 34
7	Cor	nsultation, Disclosure and GRM	34
	7.1 7.1.1	Public Consultation 1 GRM for Surrounding Communities	
	7.1.2		
8	Con	nclusion	. 36
9	Ref	ferences	. 37
10	A	nnex 1: Figures and Tables Related to Chapters 2 and Chapter 3	. 38
11	A	nnex 2: Figures and Tables Related to Chapter 4	45
12	A	nnex 3: Impact Methodology Assessment	57
13	A	nnex 4: Code of Conduct	. 59
14	A	nnex 5: Schematic illustration of the GRM	. 60
15	A	nnex 6: Complaint Register Form	61
16	A	nnex 7: Plans and Procedures during Maintenance Activities	62
17	' A	nnex 8: Public Consultation	. 67

List of Tables

Table 2-1 Allowable wastewater discharge levels (WB requirements)
Table 2-2 Reciprocating engine generator with capacity >=200 kW (or >=60 kVA)
Table 2-3 Sound pressure limits (MoE Decision 52/1, 1996)
Table 2-4 Noise exposure limits (MoE Decision 52/1, 1996)
Table 2-5 Lebanese noise guidelines for different zones (MoE 52/1, 1996)
Table 3-1 Representative roads from the total primary/highway network in Baabda Caza 7
Table 3-2 Envisaged routine maintenance activities for Baabda Caza 10
Table 4-1 Variation of surface elevation of representative roads in Baabda Caza 12
Table 5-1 Environmental Management Plan
Table 5-2 Social Management Plan 22
Table 5-3 H&S Management Plan (in accordance with IFC EHS/OHS guidelines) - see
more details in Annex 67
Table 6-1 Environmental, Social, and H&S Monitoring Plans

List of Figures

Figure 1 Baabda Caza primary roads7	
Figure 2 Representative roads from the total primary/highway network of Baabda Caza 9	
Figure 3 Institutional setup	

List of Figures in Annexes

Figure A Topographic map – Baabda Caza
Figure B Geology map of Baabda Caza showing exposed outcrops and % of exposure of
each class
Figure C Hydrogeology map of Baabda Caza (showing water potential of the subsurface)-
Refer to table I for description of hydrogeology classes
Figure D Distribution of air pollutant Nitrogen Dioxide (NO2) in the troposphere above the
Lebanese border average from year 2018 up to September 2023 (data retained from
Sentinel-5 precursor/TROPOMI Level 2 Product
Figure E Encountered habitats along assessed roads in Baabda Caza
Figure F LULC of Baabda Caza
Figure G Main sensitive receptors along B1P1 and B1P2
Figure H Main sensitive receptors along B1P3

List of tables in Annexes

Table A National Applicable Legal Framework	. 38
Table B Institutional framework	
Table C Labor Conventions	
Table D International treaties and conventions in relation to REP	. 43
Table E Raw material and items needed for routine maintenance work	. 43
Table F Summary of main geological outcrops exposed at the Baabda Caza	. 47
Table G Geological outcrop coverage per representative road within Baabda Caza	. 47
Table H Summary of hydrogeological classes exposed for all Baabda roads (legend	l of
hydrogeological map)	. 49
Table I Hydrogeological classes coverage (%) per each representative road in Baabda C	aza
	. 50

Table J Main LULC encountered along the roads in Baabda Caza	51
Table K Distribution of LULC over the length of Baabda primary roads with a 50	
buffer from the road centerline (% of LULC distribution per road)	53
Table L Classification of impacts	57
Table M Significance Impact Matrix	58
Table N Complaints Registration From	61
Table O Consulted Local NGOs and their Activities	67
Table P Consulted International NGOs and their Activities	67

Abbreviations and Acronyms

CAE	Child Abuse and Exploitation	
CDR	Council for Development and Reconstruction	
CoC	Code of Conduct	
CoM	Council of Ministers	
DGA	Directorate General of Antiquities	
	-	
EHS	Environment Health and Safety	
ESHS	Environmental, Social, Health and Safety	
ESMF	Environmental and Social Management Framework	
ESMP	Environmental and Social Management Plan	
FHH	Female Headed Households	
GER	Gross Enrolment Ratio	
GBV	Gender Based Violence	
GOL	Government of Lebanon	
GRM	Grievance Redress Mechanism	
H&S	Health and Safety	
IFC	International Finance Cooperation	
ILO	International Labour Organization	
LULC	Land Use Land Cover	
MoA	Ministry of Agriculture	
MoC	Ministry of Culture	
MoE	Ministry of Environment	
MoWE	Ministry of Water and Energy	
MoIM	Ministry of Interior and Municipalities	
MoL	Ministry of Labor	
MoPH	Ministry of Public Health	
MoPWT	Ministry of Public Works and Transportation	
MoSA	Ministry of Social Affairs	
NER	Net Enrolment Rate	
NGOs	Non-Governmental Organizations	
OP	Operational Plan	
OHS	Occupational Health and Safety	
OSHA	Occupational Safety and Health Administration	
PAPs	Project Affected Persons	
PHS	Public Health and Safety	
PIU	Project Implementation Unit	
PM	Particulate Matter	
KPI	Key Performance Indicator	
REP	Roads and Employment Project	
RPF	Resettlement Policy Framework	
SEA	Sexual Exploitation and Abuse	
SH	Sexual Harassment	
WB	World Bank	
WBG	World Bank Group	
	1	

EXECUTIVE SUMMARY

Introduction

The Lebanon Roads and Employment Project (REP) is a World Bank (WB) funded project that aims through its first component to improve transport connectivity along select paved road sections and create short-term jobs for the Lebanese and Syrians. The project is implemented by the Council for Development and Reconstruction (CDR) in coordination with the Ministry of Public Works and Transport (MoPWT), noting that all the roads under the REP are under the jurisdiction of the MoPWT.

More specifically, the first component of the REP "Roads Rehabilitation and Maintenance "consists of rehabilitating and maintaining of about 500 km of primary roads (including International roads/ Highways) throughout Lebanon.

Considering that the anticipated civil works will result in environmental and social impacts, an Environmental and Social Management Plan (ESMP) shall be prepared under the requirements of OP4.01, which classifies the project as Category B to reduce the footprint of REP's operations in Baabda. Accordingly, Dar Al Handasah Nazih Taleb & Partners, which was assigned by CDR to prepare all the tender documents needed for the rehabilitation and maintenance works of the roads located within Baabda Caza, developed in year 2020 an ESMP covering roads that were selected by the Lebanese Government for full rehabilitation works. The ESMP was consulted upon, cleared by the WB and disclosed on the CDR and the WB websites.

In this report a second/updated ESMP was developed for Baabda Caza to cover routine maintenance activities for primary roads/ Highways including repair of expansion joints on highway. More specifically, to manage the environmental and social risks associated with the new addition, relevant mitigation measures as well as necessary institutional arrangements were covered through this ESMP Report. Relevant stakeholders were consulted as well to prepare adequate management and monitoring plans. The objective is to ultimately achieve REP Environmental, Social, Health and Safety (ESHS) requirements.

Noting that the Project was signed before October 2018, date of effectiveness of the World Bank (WB) Environmental and Social Framework (ESF).

Project Description

The project consists of routine maintenance activities in Baabda Caza namely for primary roads/ Highways. These activities include incidental repair works, pavement repair works, concrete repair works, installation of traffic control and safety devices and repair the damaged expansion joints of highway bridges.

Accordingly, the assessment was conducted at the Caza level focusing on representative roads of Baabda total primary road network that are likely to be maintained (with a total length of 22.86 km):

- Road Baabda 1 (Road B1) Highway
 - Road B1 (Part1) B1P1: Elias El Hrawi Street- Hazmieh- Louaizeh- Jamhour (7.73km)

- Road B1 (Part2) B1P2: Jamhour Aaraya (5.1km)
- o Road B1 (Part3) B1P3: Mdayrej-Daher El Bayder (6.5 km)
- Road Baabda 2 (Road B2) Primary road: Haret Hreik (Imad Mghneih) (3.53 km)

Baseline assessment

The assessment recorded the existing physical, biological and socioeconomic conditions within the area of influence prior the project implementation. This data was then analyzed for impact prediction and assessment.

The analysis was conducted to depict the proportional distribution of hydrogeological classes within the Caza and along road alignments. The findings have revealed that approximately 45% of the Caza area is situated on a karstic formation characterized by high transmissivity, making it vulnerable to potential contamination. For instance, B1P1 is positioned over 72% of this karstic formation, while B1P2, B1P3, and B2 are located on formations with lower transmissivity.

Regarding natural habitats and biodiversity, the assessment showed that roads under study involve a path that is already under anthropogenic influences. The overall ecosystem is impacted with a resulted monotonous vegetation cover (involving resilient species). More specifically, the assessed roads involve highways and urbanized stretches that are namely flanked by human settlements, cultivate trees and degraded ecosystems. Nonetheless, certain segments of these same roads traverse through areas of low-density pine forests or mixed forests. The assessment has disclosed that approximately 20% of the Caza's Land Use and Land Cover (LULC) consists of these low-density pine forests. Furthermore, it was found that 9% of Road B1P1 and a significant 36% of Road B1P2 are bordered by these low-density pine forests. It's worth noting that these clear pine forests lack a substantial understory, but it remains vital to undertake measures for their enhancement and protection.

A set of social indicators were investigated including Baabda's demographic profile, employment and livelihood, the global level of education (educational attainment), access to public utility and community services, impacts of the Syrian crisis and impacts of Lebanese economic crisis on both Lebanese and Syrian refugees. The assessment allowed drawing conclusions regarding the project's potential impacts on the socioeconomic conditions of the study area. Impacts on socio economic conditions of vulnerable groups was assessed as part of the impacts on the surrounding inhabited areas. The aim is to guarantee the preservation of the well-being of the communities residing near the roads, including any vulnerable groups that may exist. Furthermore, the primary emphasis was on identifying immediate sensitive receptors, specifically hospitals, places of worship, schools, shops, adjacent agricultural lands and nearby residential structures and any type of settlements. Sensitive receptors could be highly affected, in case of improper implementation of the ESMP and lack of adequate application of the Traffic Management Plan (TMP). For instance, the assessment showed that assessed roads involve a highway (Road B1), a very urbanized road (Road B2) and bridges along highways bordered by human settlements (residential buildings, small fabrics, commercial shops...etc.). Therefore, initiating coordination with fabric and shop owners, as well as nearby residents, is essential prior to commencing work execution. This proactive approach helps prevent disruptions, access obstructions, and ensures safety compliance.

Impacts Evaluation

Impacts were assessed at the Caza level, focusing on the representative primary roads, for all activities under the scope of work, and worst-case scenario impacts were considered.

Environmental impacts are expected to be localized and moderate. Moreover, given that the project aims to upgrade existing roads, environmental impacts are mainly limited to dust emissions and degradation of soil and water quality, if activities were not managed properly. Despite the temporary and localized nature of routine maintenance works, dust and odor emissions are expected to be high during works execution. Potential impacts on water and soil quality along assessed roads due to potential accidental spillages and contaminated storm water runoff, are expected to be of low significance (very limited stretches of roads lie on karstic formation e.g. B1P1). For road sections where the subsurface has a high transmissivity and is sensitive in terms of contamination, care should be taken, and activities (including waste management) should be closely monitored to avoid groundwater contamination. In addition to the expected temporary disturbance of the natural ecosystems (dust accumulation on roadside vegetation, noise pollution, increase in traffic, and accidental spills with subsequent ecosystem impairment), direct destruction of vegetation and population might occur if wastes (e.g., excavated materials) were directly discharged into the roadside ecosystems. Special care is needed when the adjacent habitats to roads involve pine forests or pine-oak mixed stands.

Potential social risks related to the project include (a) labor influx (in case the Contractor didn't recruit labor from the surrounding community), (b) potential risk of labor induced Sexual Harassment (SH) towards female workers and Sexual Exploitation and Abuse (SEA) towards women in the surrounding community; (c) potential risk of child labor; (d) poor labor conditions, (e) dissatisfaction with job allocation; (f) risk of under-participation or underemployment of women; (g) nuisance, traffic disturbance and temporary obstruction of access routes to sensitive receptors (e.g., obstruction of access to residential units and shops and dust accumulation on nearby receptors/receiving environment). Specifically, the impact assessment indicates that GBV risk (SEA/SH) is high due to the close proximity of human settlements to Baabda primary roads and highway. Similarly, traffic disturbance is expected to be significant on the highway. Consequently, risk of traffic-related accidents and injuries to workers and local communities are expected to be significant, if adequate precautions, control measures, and a proper Traffic Management Plan (including a special TMP for highways) are not implemented. TMP shall be implemented, as first stage before starting works. For example, when executing works on highways including the repair of joints, the traffic shall be diverted to the edge lanes or to service lanes in a safe manner, ensuring the continuity of traffic circulation with an acceptable flow.

Potential positive environmental impacts of the routine maintenance activities, if activities were managed properly, are associated with enhanced road conditions. For instance, improved drainage will decrease blockages, improve surface storm water run-off, and control erosion, which in turn reduces the risk of water stagnation which can damage road pavement and is associated with several waterborne diseases. Additionally, the project will improve the safety conditions of the roads through repair of pavements, safety barriers, and retaining walls. Most importantly, the project will create short-term employment opportunities to local residents and Syrian refugees who will execute earthworks.

Development of the ESMP

This ESMP provides avoidance and mitigation measures to identified impacts. The aim is to assist the project Contractor to reduce the footprint of its operations in Baabda and to ultimately achieve REP expectations regarding environmental and social performance.

Measures to control exhaust emissions, dust and odor emissions, and soil manipulation activities during the execution of work are provided. Moreover, proper measures and guidelines on the control of accidental spills of construction materials are provided including specific/stricter measures to critical segments/stretches of roads (i.e. where roads fall on karstic formation or are crossed/in close proximity to particular biotopes, namely low density pine forests and oak-pine stands). Regarding biodiversity, provided recommendations to guide the project Contractor in reducing the negative impacts on natural habitats and biodiversity are related to activities and waste management. Contractors must be careful so that the direct impacts (direct destruction) on ecosystems and associated fauna would be minimal. In other words, waste should not be dumped into the adjacent natural habitats (remaining resilient habitats along roads). Soil and water contamination could have irreversible impacts on biodiversity.

The social risks of this project can be mitigated through periodic monitoring of labor conditions, specific required clauses within contracts that protect workers and the Code of Conduct (CoC) for Gender Based Violence (GBV) issues. This ESMP guides the contractor to preferably hire local workers, not to hire individuals below the legal working age in accordance with the labor law of Lebanon, and ensure proper implementation of the CoC. Further, close coordination with the concerned municipalities is recommended in relation to road obstruction issues and REP GRM must be clearly communicated to all stakeholders during and before project implementation. Similarly, Health & Safety (H&S) risks can be mitigated through precaution and control measures including the development of site-specific safety and traffic management plans. Further, the ESMP provides key/measurable project indicators to monitor the detected risks. Project monitoring will be undertaken CDR (i.e. Supervisor Consultant) to ensure compliance and performance. Project progress reports will be prepared by CDR and submitted to the WB for review. Finally, REP GRM levels are provided including the procedure for handling complaints.

Consultation

This ESMP was publicly consulted with the main stakeholders to ensure that they agree on sensitive issues and that the project will not be subject to last-minute dispute. More specifically, two public participation meetings were arranged for Baabda. The first public meeting took place on August 24, 2023 at Furn el Chebak municipality, followed by a second meeting on September 4, 2023 at Hadath municipality.

Attendees (citizens, municipalities, and relevant national and international NGOs) were informed about the project objectives, project design, the identified natural, economic, and social resources of importance in the area, the project's possible risks, and the planned mitigation measures. The total number of attendees was 18 of which 2 were women.

Further attendees were informed that a multi-channeled GRM was established for REP project in Baabda Caza to register and address grievances and complaints from all project stakeholders. REP GRM was disseminated, and it was clarified that, for each worksite, a QR code would be

attached to the project signboard. This QR code will contain the project GRM information and a link to the online feedback form, and it will be in place before the commencement of work. This will ensure addressing/responding to grievances and reporting to stakeholders as indicated in the ESMP (all complaints will be individually followed up).

The discussion primarily focused on the road selection process for routine maintenance activities. Accordingly, the Consultant explained in details the selection process and the collaboration between the Ministry of Public Works and Transportation (MoPWT) and CDR to select the roads for routine maintenance works— MoPWT provides a list of candidate roads to CDR, who will then assess their eligibility for routine maintenance activities, with the Consultant Engineer undertaking the eligibility assessment.

Municipalities have inquired about the project budget and have expressed their intention to submit letters requesting the inclusion of specific roads in the project's scope. These requests will be directed to the MoPWT. Notably, they have highlighted the importance of incorporating Jeser el Bacha road and the city center bridge into the scope of work. In response, the consultant clarified that the Consultant Engineer will study the requested roads for inclusion in the project.

Additionally, a concerned citizen has actively advocated for the inclusion of two roads in Salima to the project scope (the road leading to Baabdet and Lahoud Highway as well as the road leading to the Monte Verde Highway). She has provided by email photographic evidence depicting the current conditions of these roads, which has been attached as annexes to the present ESMP.

Moreover, during the meeting, attendees raised queries regarding rainwater management and drainage works within the project's scope of work. In response, the consultant clarified that cleaning of waterways and repair of pipes are indeed included, though no allocated funds are earmarked for new installations.

Finally, attendees were informed that all relevant municipalities will be informed beforehand, prior to the commencement of works, about the Project. Additionally, a public notice will be posted at each relevant municipality, including the GRM procedure, to ensure transparent implementation of the Project's activities.

<u>GRM</u>

The purpose of a grievance mechanism is to ensure that all feedback and complaints received from stakeholders, employees, contractor staff and the public in general are documented, considered and addressed in an acceptable and timely manner.

The REP GRM has been established and is already accessible to communities to send their concerns and complaints. Citizens will be informed about the GRM mechanism before commencement of work through municipalities. This multi-channeled GRM has three levels:

• <u>Level 1</u>: If any person has any complaint or concern regarding the project implementation, he/she can lodge an oral or written grievance to the site Manager. In case an oral complaint is made, it should be written by the Contractor Social expert. The issue must be resolved within a maximum duration of one week.

- <u>Level 2</u>: If the person is not satisfied with the action of the Contractor, he/ she can send the complaint to the PIU social specialist through Phone: 01980096 ext:317, Email: <u>GRM.REP@cdr.gov.lb</u> or official letter registered at the CDR. The issue shall be resolved within a maximum of two weeks.
- <u>Level 3</u>: If the person is not satisfied with the decision of the social specialist of PIU, he or she can bring the complaint to the attention of the PIU Director's Office through phone call (01980096 ext:159). Once the PIU Director receives the complaint, it needs to be resolved within a maximum of two weeks. Citizen can also register an official letter at the CDR (Address: Tallet al Serail Riad el Solh, Beirut Lebanon).

The GRM for internal employees follows a similar structure, but with different contact people for each level. Level 1 involves the health and safety officer and E&S expert, and Level 2 is reported to the PIU Director, with the same resolution timeframe

Conclusion

Assessments showed that the project risks can be mitigated if the Contractor succeeded in implementing this ESMP in an adequate manner, which documents the project's risks management strategy.

In order to achieve that, CDR has to oversee the implementation of this strategy by the Contractor.

Accordingly, if the Contractor succeeded in complying with the WB environmental and social standards and in ensuring a safe operation of activities, the project is expected to enhance the safety conditions of the select roads and most importantly create short-term jobs for the Lebanese and Syrians.

1 Introduction

1.1 **Project Background**

The Lebanon REP is a WB funded project that aims to improve transport connectivity along select paved road sections and create short-term jobs for the Lebanese and Syrians. The REP was approved by the WB Board of Executive Directors in February 2017 and ratified by the Lebanese Parliament in October 2018.

The REP originally had three components. Following its restructuring in March 2021, a fourth component was added to address the impact of the COVID-19 on the agriculture sector. REP components are as follows:

- Roads Rehabilitation and Maintenance (US\$178 million): to finance works and related consultancy services for the rehabilitation and maintenance of about 500 km of primary, secondary, and tertiary roads, including road safety and spot improvements and repair of damaged expansions joints on highways/primary roads;
- (ii) Improvement of the MoPWT' Road Emergency Response Capacity (US\$4.5 million), especially during climate extremes;
- (iii) Capacity Building and Implementation Support (US\$7.5 million): to build the capacity of Lebanese agencies in planning and managing the road sector; and
- (iv) Support to farmers engaged in crop and livestock production (US\$10 million): to support continued agricultural production and vaccination of animals.

Accordingly, the REP ESMF was updated using an Addendum that can be found here <u>https://www.cdr.gov.lb/getmedia/4254c2bd-3c63-4dfc-aeb7-dfb78eaada4f/REP-Component-4-ESMF_Vol-1_for-Disclosure_20210608.pdf.aspx.</u>

This ESMP only deals with the first component of REP that aims at (a) rehabilitating, upgrading, and maintaining selected primary (including International Roads/Highways), secondary and tertiary roads, (b) providing technical assistance for the design, procurement, and supervision of said sub-projects, and (c) preparing safeguards instruments for the Project. More specifically, this ESMP that was prepared by Dar Al Handasah Nazih Taleb & Partners, which was assigned by CDR to prepare all the tender documents needed for the rehabilitation and maintenance works of the roads located within Baabda Caza under CDR contract No.20833, covers the new envisaged routine maintenance activities for Baabda Caza. The aim is to manage the environmental and social risks associated with the new addition (i.e. routine maintenance activities in primarily targeting the maintenance of primary roads/Highways, including the repair of expansion joints of BR-2 (Souk el Ahad bridge); BR-6 Al Hkmeh Bridge; and BR-7 (Old Saida -Imad Meghnieh bridge). Therefore, relevant mitigation measures as well as necessary institutional arrangements were covered through this ESMP Report.

It is important to note that REP Environmental and Social Management Framework (ESMF) (<u>https://www.cdr.gov.lb/CDR/media/CDR/StudiesandReports/Roads%20and%20Employment/</u>ESMF.pdf), which was cleared by the WB and disclosed in April 2018 identified the potential

environmental and social aspects associated with the project as well as the recommended respective management and monitoring measures.

Furthermore, the project's Resettlement (RPF) cleared by the WB and disclosed in April 2018 (<u>https://www.cdr.gov.lb/CDR/media/CDR/StudiesandReports/Roads%20and%20Employment/RPF.pdf</u>) outlined the principles for resettlement impact mitigation as well as the organizational arrangements needed during project preparation and implementation; it also included the compensation measures that need to be implemented for any Project Affected Persons (PAPs) for any possible loss of land, properties or livelihoods.

Moreover, 25 site-specific ESMPs were prepared between 2019 and 2020, consulted upon, cleared by the WB and disclosed on the CDR and the WB websites. This includes Baabda - specific ESMP prepared by Dar Al Handasah Nazih Taleb & Partners covering roads that were selected by the Lebanese Government for full rehabilitation works (ESMP for Baabda Caza is available on CDR Website via the following link:

https://www.cdr.gov.lb/CDR/media/CDR/StudiesandReports/Roads%20and%20Employment/C aza/Baabda_Final-ESMP.pdf

1.2 Project Rationale

According to Schwab, 2017, in terms of road connectivity, Lebanon ranked 95 and achieved a poor connectivity score index of 48.7 out of 100. As for the road conditions, approximately 95% of the roads are paved but lack proper maintenance. In this context, to deal with increasing safety challenges, the Lebanese Government is implementing REP that aims to improve transport connectivity and safety along select roads throughout Lebanon.

However, infrastructure projects can exert a substantial strain on the environment and natural resources. Only with sustainable practices and proper waste management plans enforced, the burden on the environment can be reduced. Sustainable projects can generally be achieved by considering the environmental impact of the construction process (Hoeckman et al., 2012). Similarly, the socio-economic effects of infrastructure projects can be reduced through transparency and fair compensation processes (Morris, 2007). In this context, this ESMP that covers routine maintenance works in Baabda Caza was prepared by Dar Al Handasah Nazih Taleb & Partners for development decision to go hand in hand with environmental and social protection under the requirements of WB OP4.01, that classifies the project as Category B.

1.3 Report Objectives

The main aim of this ESMP for Baabda Caza, is to stipulate the control measures required to manage and monitor the project environmental, social, and H&S risks in accordance with environmental laws and regulations in Lebanon and the WB guidelines.

This ESMP will serve as a practical tool for the project Contractor who is supposed to implement the devised management strategy to (1) reduce the footprint of REP' operations in Baabda Caza and (2) ensure safe operation of activities and prevent injuries to workers or the public. To reach the above-mentioned objective, the ESMP will:

- 1. Describe all activities of the project
- 2. Establish environmental and socio-economic baseline within the study area
- 3. Identify relevant environmental and social National Legal and Institutional Standards & WB Policies and regulations
- 4. Conduct an inclusive public consultation session that takes into consideration the views of Project Affected Persons (PAPs) to feed the project design and management plan;
- 5. Identify potential social, environmental, and H&S impacts associated with the implementation of the proposed project;
- 6. Propose feasible and applicable mitigation measures for the identified impacts;
- 7. Develop a plan to monitor the identified impacts and their associated mitigation measures;
- 8. Guide on creating short term jobs for communities within a gender workforce equality environment;
- 9. Identify the responsible authorities and assign roles for different organizations in the efficient implementation of this ESMP;
- 10. Implement a robust GRM that is multi-channeled and fully functional and that is clearly communicated to all PAPs.

1.4 Methodology

This ESMP was prepared by **TIVÈL Consultancy** at the request of Dar Al Handasah Nazih Taleb & Partners, as a fulfillment of the environmental and social requirements stated in component 1 of REP. It documents the project's risk management strategy.

The methods used for setting the data collection, stakeholders' engagement, and impact assessment are elaborated in this section.

1.4.1 <u>Collection of Environmental and Social Baseline information</u>

Baseline data were collected from field surveys, previously conducted assessments in Baabda Caza under REP, and generated GIS maps. Meteorological data, which play a vital role in transport and dispersion of air pollutants, were investigated and collected in shape of a statistical distribution of weather conditions over a period of time. Also, the ambient air quality for the study area was examined to assess the social wellbeing and health status of Baabda community. A geospatial analysis was performed to indicate the percentages distribution of geological outcrops and hydrogeological classes at Baabda Caza and along concerned highways/primary road alignments. Similarly, a Land Use Land Cover (LULC) analysis was conducted to better understand the percentage distribution of LULC at the Caza level and along assessed roads. Results were then compiled with site visit observations. Regarding the social assessment, socio-economic information about Baabda Caza was obtained from several national and international sources, as well as from the Ministry of Social Affairs (MoSA). Finally, a list of main sensitive receptors was generated to better determine the PAPs.

1.4.2 <u>Methodlogy for Stakeholders Engagement</u>

The Stakeholder Circle methodology (Bourne, 2016) was used for defining the stakeholder community and recognizing the communication needed to influence each stakeholder's prospects

and actions. Stakeholders were first identified, prioritized, and then engaged through directed communication. Emails, letters, and direct phone calls were adopted to personalize the communication with main recognized stakeholders. Finally, a formal invitation letter was sent to all stakeholders in relation to the arranged formal public meetings at Furn el Chebek and Hadath municipalities on September 4, 2023.

1.4.3 <u>Methodology for Impact Assessment</u>

Impacts were assessed at the Caza level, concentrating on the representative primary roads of Baabda primary road network, for all activities under the scope of work following the grading methodology established by the Lebanese Ministry of Environment, detailed in Decision No 261/1 dated 2015 (refer to classification/grading method in Annex 3).

In this assessment, worst-case scenario impacts were considered, with a focus on the riskiest routine maintenance activities, such as drainage works, pavement repair works, and removal/installation of concrete structures, as highlighted in previous research (Huang et al., 2009). Moreover, recognizing that impacts are directly influenced by the environmental and social conditions of the surrounding areas adjacent to the target roads, stricter mitigation measures were provided for segments of roads that are critical in terms of factors such as transmissivity, proximity to rivers, sensitive receptors, and critical natural habitats. These considerations were taken into account to ensure a more comprehensive approach to environmental and social protection during the routine maintenance activities.

Based on the above, this ESMP was developed and included a monitoring plan, which is needed to ensure compliance of the project with environmental and social conditions and regulations. Based on the current institutional setup of the Roads and Employment Project, the institutional setup and the requirements for capacity development was described to ensure that project implementers have sufficient technical and human resources available to effectively undertake the environmental and social management and monitoring tasks.

2 Existing Policies, Legal and Administrative Framework

2.1 Legal Framework

Similarly, to all the developed ESMPs within the REP project, this ESMP is conducted in accordance with the WB Safeguards and national and international laws/regulations that are related to environmental and social impact assessments (namely law 444 for the protection of environment, Laws 77 and 78 in relation to water and air protection, Law 80 and Decree 5605 on solid waste management, and the decisions on environmental standards that are elaborated in section 2.3). REP works contracts must comply with the national law on labor and the ILO obligations, which have been ratified by Lebanon (Penal code decree 340/1943; Labor Law/1946: The Lebanese Labor Code, Law No. 335/2001: Pursuant to the International Labor Organization ILO Convention No 182; Law 400 - 2002: Ratification of ILO convention No. 138, Decree 8987 - 2012; Law 205 - 2020; Law 28/2017, Decree 6940/2020; Decree 8987/2012: Prohibition of employment of minors under the age of 18; and Decree 3791/2016: Minimum Wage).

Finally, Occupational Health and Safety (OHS) laws must be applied as well to avoid adverse impacts on workers. An overview of the main Lebanese environmental and occupational legislations is provided in Table A in Annex 1.

2.2 Institutional Framework

The project is implemented by the CDR in coordination with the MoPWT. The other main national institutions that are in relation to REP include (1) municipalities in Baabda Caza that were consulted at this stage of the project and they will supervise projects' implementation in their municipal territories; and (2) relevant ministries and governmental departments (e.g., Ministry of Environment (MoE), Ministry of Energy and Water (MoEW), Internal Security Forces/traffic department) that must be consulted when needed before and during project implementation in relation to hazardous waste management, water, electricity, and traffic matters (these institutions and their corresponding mandates are presented in Table B, in Annex 1).

2.3 Environmental Standards

Environmental standards that must be respected by the project Contractor are provided in this section. The Lebanese wastewater emission standards are less strict than the WB standards, but stricter for ambient air quality and similar for noise. In this context, during works execution, the stricter limits must be followed.

Allowable Wastewater Discharge

The allowable discharge requirement as specified by WB are presented in Table 2-1

Wastewater Effluent Pollutants Threshold		
Parameters/pollutant	WB requirements	
рН	6 – 9	
BOD mg/l	30	
COD mg/l	125	
temperature Co	-	
Total nitrogen mg/l	10	
Total phosphorus mg/l	2	
Oil and grease mg/l	10	
Mercury mg/l	0.01	
Total suspended solids mg/l	50	
Total coliform bacteria (Most Probable Number/100 ml)	400	

 Table 2-1 Allowable wastewater discharge levels (WB requirements)

Air Emissions Targets

According to Decision 16/1 dated 2022, the maximum allowable limits for generators with capacity \geq 200 kW (or \geq 60 kVA) are shown in the below table.

 Table 2-2 Reciprocating engine generator with capacity >= 200 kW (or >= 60 kVA)

Monitoring Parameter	Maximum Allowable Limits (mg/Nm ³)	Fuel type	Measurement Frequency	
Dust	50	-	Continuous	

СО	100	-	Mandatory	if	capacity
NO ₂	2,000	-	>=10MW		
50	10	Diesel	Optional	if	capacity
SO_2	750	Other	<10MW		

Noise Emissions Targets

The expected noise pollution levels should not exceed the values listed in the MoE Decision 52/1 dated 1996. The limited; values are presented in the table below.

Table 2-3 Sound pressure limits (MoE Decision 52/1, 1996)

Phase	Sound Pressure Level dB(A)
Working Location (less than 8 working hrs.)	90
Working Location (requires good speech hearing)	80

Therefore, the maximum national standard of 90 (dB) for occupational noise exposure limits should not exceed an average duration of 8 hours working days.

If the limits are higher than the acceptable limits, then the exposure duration should be reduced as mentioned in the table below.

Sound Pressure Level dB(A)	Exposure Duration (hrs.)
95	4
100	2
105	1
110	0.5
115	0.25

Table 2-4 Noise exposure limits (MoE Decision 52/1, 1996)

Moreover, the following table indicates the Lebanese noise guidelines in different zones and at different periods of the day.

Table 2-5 Lebanese noise guidelines for different zones (MoE 52/1, 1996)

Area classification	Maximum accepted noise level dB(A)			
Area classification	Day ¹	Evening ²	Night ³	
Residential area with few construction sites, activities or on a highway	50 - 60	45 – 55	40 - 50	
Urban residential area	45 – 55	40 - 50	35 - 45	
Residential suburb	40 - 50	35 - 45	30 - 40	
Rural residential, hospital, public garden	35-45	30 - 40	25 - 35	
Industrial zone	60 - 70	55 - 65	50 - 60	
⁽¹⁾ 7 a.m. to 6 p.m. ⁽²⁾ 6 p.m. to 10 p.m.	⁽³⁾ 10 p.m. to 7 a.	m.		

2.4 World Bank Policies and Guidelines

2.4.1 <u>Safeguard Policies</u>

The ESMP for Baabda Caza should comply with the safeguard policy of the WB, specifically, the OP/BP 4.01 regarding Environmental Assessment. The OP 4.01 is triggered as the project could have impacts on the environment due to the maintenance of road infrastructures and associated civil works. Under the requirements of OP4.01, the proposed project is classified as Category B. Impacts have no severe effects on the environment and can be mitigated via an environmental, safety, and social management plan.

Despite that OP 4.12 was triggered by this project and RPF was accordingly prepared (disclosed on the CDR website), in the context of Baabda and in accordance with site specific plans, no involuntary resettlement or land acquisition will take place. In other words, the project will be implemented primarily within the existing "right of way" and there will be no displaced persons by the project activities (this includes local and Syrian refugees).

2.4.2 Access to Information, Consultations and Disclosure Policy

The WB allows access to any information in its possession that is not on a list of exceptions. Moreover, transparency is essential to building and maintaining communal dialogue, and increasing public awareness about the WBG's development role and mission. In this context, a formal consultation process with the public took place during the preparation of this ESMP for Baabda Caza (refer to section 7.1). Moreover, this ESMP will be disclosed on CDR's and concerned municipalities' website.

3 Description of the Proposed Project

3.1 **Project Scope and Location**

The project comprises routine maintenance activities in Baabda Caza, mainly targeting primary roads, including International roads that range from one lane in each direction with low traffic volume to multiple lanes in each direction with high traffic density, known as Highways (this includes the repair of expansion joints of highway bridges). Secondary roads will be considered if there is sufficient budget.

To assess the roads' conditions, a comprehensive evaluation was conducted at the Caza level (Figure 1), focusing on two representative roads from the total Baabda primary network and bridges that are within the project scope - as detailed in separate technical reports prepared by Engineer Dar Al Handasah Nazih Taleb & Partners (refer to Table 3-1 and Figure 2 for representative roads of total primary road network). The total length of these roads is around 22.86 km.



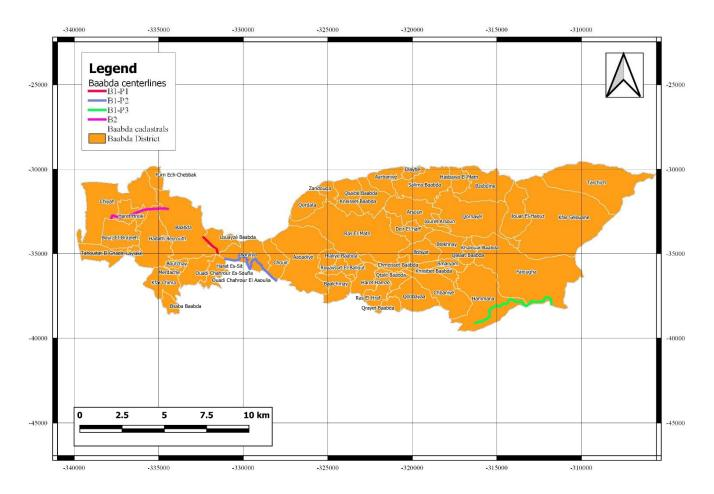
Figure 1 Baabda Caza primary roads

 Table 3-1 Representative roads from the total primary/highway network in Baabda Caza

 Road Name
 Description
 Classification
 length (Km)

B1 (Part1): B1P1	Elias El Hrawi Street- Hazmieh- Louaizeh- Jamhour	Highway	7.73
B1 (Part2): B1P2	Jamhour -Aaraya-	Highway	5.1
B1 (Part3): B1P3	Mdayrej-Daher El Bayder	Highway	6.5
B2	Haret Hreik (Imad Mghneih) Street	Primary	3.53
	Total Length of Representative roads		22.86

Figure 2 Representative roads from the total primary/highway network of Baabda Caza

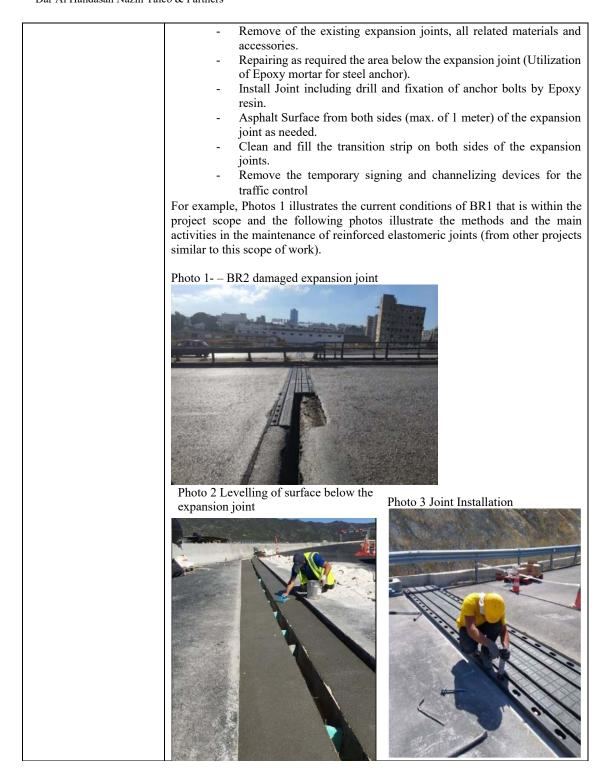


3.2 **Project Activities**

The envisaged general roadway repair works within Baabda Caza were grouped into incidental repair works, pavement repair works, concrete repair works, installation of channelizing devices and traffic control devices, and repair of existing highway expansion joints (Table 3-2).

	Maintenance Activity
Incidental	• Clearing and grubbing
repair	Repair of damaged manhole covers
works	Repair of Masonry wall
	• Cleaning of waterways, hydraulic structures, drainage pipes, and box culverts
Pavement repair works	 Pavement overlay, for a limited area, consists of paving over the existing roadway to cover cracks, fill potholes and increase the strength of the roadway Shallow patching works, for a limited section, includes removing the existing pavement (milling); generally, between 4 to 5 cm, and paving the area that was milled
	 Deep patching works, for a limited section, may be needed when the structural integrity of the road is compromised. Including excavation, base course (30 cm), prime coat, asphalt binder course, tack coat and asphalt wearing courses Crack sealing Milling & overlay for sunken but stable trench, width less than 1 m including
	 tack coat Removal and reinstatement of damaged trench width less than 1 m including excavation, base course (30cm), prime coat, asphalt binder course, tack coat and asphalt wearing courses
Concrete repair works	• Repair of box culverts, headwalls, concrete channel, concrete safety barrier, retaining walls, and cover channels
Installation of Traffic control devices	 Installation of thermoplastic reflectorized road paint lines including surface preparation and removal of existing paint lines (where needed) Installation of thermoplastic reflectorized special road marking including speed limit marking, cats eye, pavement studs, bituminous speed humps; rumble strips; delineators and makers posts; temporary traffic signs, barricade with flashers etc.
Temporary Channelizin g Devices	• Installation and reinstallation of concrete barrier, removable single face concrete safety barrier, or removable double face concrete safety barrier.
Repair of existing highway expansion joints	 Works will be subject to the state of defect which is described based on two folds: In case of slight defect: the repair of existing joints consists of replacing the damaged parts of joint and restoring/repairing the deteriorated parts of anchorage systems without full replacement of existing joints. In case of complete defect: the rehabilitation of deck expansion joints includes mainly replacing the existing one by a similar type of joint according to the method statement presented hereafter. The majority of highway joints under this scope of work are reinforced elastomeric joints and the required maintenance works consist mainly of fully/partially replacing the damaged joint with a new one having similar technical specifications. The execution of required works can be classified as a simple construction activity that will be carried out with a limited number of labourers (between 5 & 8 workers for each joint bridge), light construction machine (pick-up truck, bobcat), and in a quick time (not to exceed two weeks per bridge). It will include the following activities: Install as necessary the temporary signing and channelizing devices
	repair works Pavement repair works Concrete repair works Installation of Traffic control devices Temporary Channelizin g Devices Repair of existing highway expansion

Table 3-2 Envisaged routine maintenance activities for Baabda Caza



3.3 Equipment and Materials/Items

Typical equipment used for routine maintenance activities include shovel, grass cutter, wheel roller, crusher, grader, paver, compacting equipment (compactor/roller), milling machines,

cleaning machines, lifting devices etc. A typical tabular format, which shows the raw materials and items needed for the routine maintenance activities, is presented in Table E in Annex 1.

3.4 Staffing and Site Facilities

Routine maintenance activities are typically of small scale (i.e., activities will occur on a small section of the road), but widely dispersed, and most of them require skilled and unskilled manpower. The number of required unskilled workers (laborers) needed to perform repair works on-site will depend on each maintenance activity and on the timing of works. In this context, and as an indicative number only, the number of workers is estimated to be 20 workers for normal days and can increase to reach up to 30 workers during the peak maintenance period (e.g., before the rainy season). Accordingly, the Contractor will be encouraged to hire laborers from the local community living in the project area (with a balanced distribution between Lebanese and Syrian workers).

The Contractor's skilled labors include environmental, social, and OHS experts who will be responsible of the implementation of this ESMP in collaboration with project manager, site engineers, and site officers. They will also train non-skilled workers on how to follow the safeguards requirements.

The Project site will not include laborers camps, lodging on site, and repair garages. During the implementation phase, the Contractor will have to rent a flat located in the Project area to serve as a project office. The office will be fully used by the Contractor Engineers, technical skilled workers and the Supervising Consultant. The flat will be equipped with toilet, kitchen (including drinking water and appliances), lockers and other supplies needed for the daily administrative activities. If applicable, the on-site rest point will be decided by the Contractor at the time of works. Finally, the Contractor will have to service the on-site with a portable cabin toilet. The porta cabin will be mobile and its placement depends on the work zone (wastewater management in relation to the porta cabin are provided in Table 5-1).

4 Description of the Environment and Social Context

Existing conditions within the area of influence were recorded prior the project implementation. This data was then analyzed for impact prediction and assessment. Baseline data covers the status of the following receptors: air quality, water/soil quality, hydrogeological conditions, climate and meteorology, natural habitats, land-use/land-cover, and socio-economic conditions.

4.1 Physical Environment

4.1.1 <u>Topography</u>

The topographic map for Baabda is presented in Figure A in Annex 2. The project area ranges between 2 m and 1600 m above sea level. The variation of surface elevation of representative roads is presented in the table below:

Deed Alignment	Elevation (m)				
Road Alignment	Min	Mean	Max		
B1-P1	273	327	370		

Table 4-1 Variation of surface elevation of representative roads in Baabda Caza

B1-P2	373	559	758
B1-P3	1,373	1,484	1,540
B2	2	33	79

4.1.2 Subsurface and Surface Conditions

4.1.2.1 Geological Outcrops

In order to obtain a better understanding of the geology in the area, a geospatial analysis (Figure B in Annex 2) was performed to indicate the percentages of geological outcrops encountered at the Caza level. The outcropping lithological formations in and around the study area belong to multiple geological time periods namely, to the Jurassic (31%), Cretaceous (51%), and Quaternary (16%) geological time periods.

Statistics for the % of geological outcrop formation along the representative roads are presented in Table G Annex 2.

4.1.2.2 Hydrogeological Conditions:

Geological units can be defined as aquifer or aquiclude in term of storing and transmitting water, and these types depend on the geological environment in which they occur. In summary, in terms of hydro-stratigraphy, the project covers several classes:

- <u>Karstic limestone formation</u> represented as 1,2, and 3 in Figure C and described in Table H (in Annex 2): these types of formations **are highly susceptible to contamination** in the event of mismanagement of generated wastes due to the shallow water table and easy subsurface water flow which enhances spread of contamination when it occurs.
- <u>In-porous formation</u> represented as 10 and 11 these types of formations typically limit subsurface water flow and therefore any contamination that manages to infiltrate to the subsurface is highly unlikely to spread (refer to table I in Annex 2).
- <u>Areas generally without water table</u> represented as class 16 and 22 in Table H and Figure C.

Similar to the geological analysis, a hydrogeological analysis was done to determine the percentage distribution of hydrogeological classes at the Caza level. The analysis shows that 45 % consists of karstic and high transmissivity formations with wide and rich water table. Statistics for each individual road are presented in Table G (in Annex 2). For instance, B1P1 sits over 72 % of karstic formation that are highly susceptible to contamination, whereas B1P3 sits entirely (100%) on areas that are generally without water table (class 16).

4.1.2.3 Surface Water

No rivers were detected in close proximity to Baabda primary roads. Beirut river and wadi ghadir are significantly distant from assessed roads.

4.1.3 <u>Climate</u>

The climate and meteorological parameters play a vital role in transport and dispersion of pollutants in the atmosphere. One of the most significant meteorological parameters that influence project activities is precipitation due to its ability to enhance the infiltration of accidental spills and contaminated construction wastewater within the area depending on site operation procedures. The total precipitation ranges between 799 mm (lowest point) and 949 mm (highest point) whereas, the hottest month in the area is August (30 °C) and coldest month is January (1 °C) (CHIRPS and MODIS satellites).

4.1.4 <u>Ambient Air</u>

Air quality is an essential component in assessing social wellbeing and health status of a community. Atmospheric air quality data was collected from the Sentinel 5P Tropomi Satellite which provides daily near real time data for various gases in the atmosphere. The mean tropospheric NO2 column density was calculated using the Google earth engine code java script editor resulting in Figure D (in Annex 2) which revealed in the mean NO2 values across the border of Lebanon between year 2018 up to September 2023. It is clear that the NO2 pollution is concentrated above the Beirut area and decreases when moving east to reach its lowest value in the eastern Bekaa plain. The routine maintenance roads of Baabda Caza are overlain as white alignments over the below NO_2 map to have an idea of the ambient air quality in the surrounding area.

4.1.5 Land use/Land Cover

A Land Use and Land Cover (LULC) analysis was udertaken to determine the distribution of LULC over the whole Caza (% of LULC distribution throughout the Caza are presented Figure F in Annex 2). Further the analysis determined as well the % of LULC distribution along the representative road alignments with a fixed buffer of 50 m from roads centerlines (refer to Table K in Annex 2). The assessment has disclosed that approximately 20% of the Caza's LULC consists of low density pine forests. Furthermore, it was found that a significant 36% of Road B1P2 is bordered by these low-density pine forests. The rest of the Caza and assessed roads involve highways and urbanized stretches that are namely flanked by human settlements.

4.2 Biological Environment

A rapid biological assessment was carried out to draw the ecological profile of the adjacent areas to Baabda primary roads. The assessment was based on a the LULC analysis. Results were then compiled with site visit observations.

It was shown that the overall ecosystem is impacted with a resulted monotonous vegetation cover (involving resilient species). More specifically, the assessed roads involve highways and urbanized stretches that are namely flanked by human settlements, cultivated trees, and degraded ecosystems with low vegetation cover (namely grasslands and garrigue vegetation, refer to Figure F and Table J).

Nonetheless, certain segments of these same roads traverse through areas of low-density pine forests (umbrella pine – *Pinus pinea*) or remaining mixed patches (oak-pine stands: kermes oak (*Quercus calliprinos*) and umbrella pine). The assessment has disclosed that approximately 20% of the Caza's Land Use and Land Cover (LULC) consists of these low-density pine forests.

Furthermore, it was found that 9% of Road B1P1 and a significant 36% of Road B1P2 are bordered by these low-density pine forests. Enhancing and protecting these stands is vital.

4.3 Socio-Economic Condition

4.3.1 <u>General Background</u>

In 2018–19, the Baabda district had the largest population in Lebanon, with approximately 553,800 residents, making up 11.4% of the country's total population. Among these residents, 52.2% were female, and 47.8% were male (CAS, 2020).

Nearly half of the population fell within the 25–64 age group (49%), while those under 18 years old accounted for 26.3%, and those aged 18 to 24 constituted 13%. The remaining 11.7% were residents aged 65 or older (CAS, 2020). Males were more commonly the heads of households, with 80.1% of households in Baabda being headed by men, compared to 81.5% nationally.

Unfortunately, there is no updated information on Lebanese vulnerable group in Baabda.

In Baabda, the registered Syrian refugee population is 53,689 (UNHCR, 2023). On the household level, Syrian refugee households have stabilized at an average of five individuals. As of 2019, 18% of households are led by women, and 6% are headed by individuals aged 59 and above (VASyR, 2019). Additionally, the percentage of households with specific needs, such as disability or chronic medical conditions, rose from 64% in 2018 to 70% in 2019.

It's important to highlight that within this ESMP, evaluations of impacts on the socio-economic status of vulnerable groups (such as impoverished households, the elderly, and Syrian refugees) were conducted as an integral as part of the impacts on the surrounding inhabited areas.

In terms of education and schooling, and according to CAS (2020), both the Gross Enrolment Ratio (GER) and the Net Enrolment Rate (NER) decrease with educational levels. The GER was 95.7% at the elementary level and 73.6% at the secondary level, while the NER was 85% at the elementary level and 54.6% at the secondary level, all lower than the national average (CAS, 2020).

It's important to note that private educational institutions are more prevalent in Baabda, with 58.8% of students enrolled in such institutions, compared to the national average of 47.8% 9 (CAS, 2020). Baabda also stands out with its concentration of private schools and the presence of several colleges and universities. When it comes to literacy, it's worth mentioning that illiteracy rates are higher among older residents, particularly women. In fact, there is a noticeable gender gap of 15.2 percentage points for residents aged 65 and older (CAS, 2020).

Regarding environmental services, solid waste management practices in the area primarily involve the collection of domestic solid waste. Local municipalities are responsible for collecting, transporting, and disposing of solid waste within the region. Consequently, contractors must coordinate with these municipalities for waste management when conducting maintenance work.

Turning to healthcare infrastructure, Baabda boasts several prominent healthcare facilities, including Bellevue Medical Center, Sacre Coeur Hospital, Mount Lebanon Hospital, and

Hopital Gouvernemental de Baabda, among others, which significantly contribute to the region's healthcare infrastructure. Interestingly, no hospitals were identified along the assessed roads.

When examining socioeconomic aspects, household income in Baabda paints an interesting picture. Approximately 29.9% of households in Baabda reported earning between 1,200 and 2,400 thousand LBP (CAS, 2020). Furthermore, the overall labor force participation rate in Baabda stood at 51.8%, surpassing the national rate of 48.8% (CAS, 2020). However, there exists a gender gap in employment, with 28% of women and 65.9% of men being employed in Baabda, resulting in a gender disparity of 37.9 percentage points. Remarkably, unemployment rates in Baabda (11.6%) closely mirror those in Lebanon as a whole (11.4%).

Delving into employment sectors, the services sector emerged as the dominant employment sector for both men and women in Baabda, constituting 93.9% of women's employment and 75.9% of men's employment (CAS, 2020).

Finally, the tourism sector in the villages of Baabda is experiencing noteworthy growth, primarily driven by the increasing popularity of recreational and eco-touristic activities during specific seasons. The assessment has indicated the presence of a Hima in Hammana, as well as bird watching and eco-tourism sites (nevertheless significantly distant) along the evaluated roads, particularly on B1P3. Hima Hammana declared in 2018 is considered one of a kind in the world of ecotourism. In addition, this area is an attraction for scientific studies due to the presence of fossils and the interesting formation of amber. Hammana, being on the main bird migration flyway, on the upper limit of Beirut River Valley (SPNL).

4.3.2 <u>Sensitive Receptors</u>

Sensitive receptors were collected during the field visits and previous surveys for similar projects. The data was analyzed using ArcGIS. Categories considered as sensitive receptors during road maintenance are schools, places of worship, hospitals, closest residential buildings, and shops. Figure F, Figure G, and Figure Hin Annex 2 summarize the nearby sensitive receptors surrounding the main roads in Baabda Caza along with their respective distances from the nearest segment of the road. For instance, the roads are directly bordered by small fabrics, residential buildings, commercial shops, churches (e.g. st Antonine church is only 1 m away from B1P2). Also, Hima hammana is 30 m away from B1P3. In this context, initiating coordination with fabric and shop owners, as well as nearby residents, local and regional road users, through relevant municipalities, is essential prior to commencing work execution. This proactive approach helps prevent disruptions, access obstructions, and ensures safety compliance. Furthermore, concerning the Hima, it is important to note that the localized nature of routine maintenance activities is not expected to have any adverse impacts on this area. Yet coordination with Hamana municipality would be vital in case this stretch of the road will be maintained.

5 Potential Impacts and Proposed Mitigation measures

In this Chapter, the project positive impacts and the identified REP's potential negative impacts are elaborated along with their correspondent mitigation measures.

5.1 Positive Impacts

Potential positive environmental impacts of the routine maintenance activities are associated with enhanced road conditions. For instance, improved drainage will 1) decrease blockages and improve surface storm water run-off, 2) improve traffic safety, and 3) control erosion, which in turn reduces the risk of water stagnation which can damage road pavement and is associated with several waterborne diseases and contamination. Additionally, the project will improve the safety conditions of the roads through repair of pavements, safety barriers and retaining walls. Most importantly, the project will create short-term employment opportunities to local residents and Syrian refugees. Considerable additional jobs will also be created in the supply chain industries as well as the engineering and consultancy services.

5.2 Negative Impacts

Potential negative impacts on local environment, communities, and workers are presented in Table 5-1.

Impacts were assessed for the general routine maintenance activities under the project scope. The worst-case scenario impacts were considered for critical road segments (i.e. segment of roads that are in close proximity to rivers or critical natural habitats or that fall on karstic formation) where impacts are expected to be more significant and accordingly specific mitigation measures are provided.

Regarding the social impact assessment, impacts on socio economic conditions of vulnerable groups will be assessed as part of the impacts on the surrounding inhabited areas, as in Baabda displaced Syrians are not living in specific 'camps' or informal tented settlements, and thus are considered as part of the local communities. Moreover, it is important to mention that maintenance works in Baabda will not require land acquisition, therefore, vulnerable groups will not be relocated.

Impacts that are expected to be localized and moderate include fugitive dust emission during maintenance work, increase in noise pollution derived from construction machinery, degradation of water quality, potential damages to existing utilities, and disturbance of local biodiversity. Potential social risks related to the project include nuisance; traffic disturbance; potential labor influx; potential social tensions; increase in GBV risks (mainly SEA and SH); inappropriate labor conditions; obstruction of temporary access routes to sensitive receptors and road users, damages of public utilities, and others. Further, adverse HS and OHS impacts that are associated with project activities (exposure to physical, chemical, biological hazards and traffic-related accidents) are expected to be of high significance in the absence of an effective Environment Health and Safety (EHS)/OHS management system and TMP or in case of safety gaps (e.g., incomplete risk assessment and lack of safety procedures, training, engineering and administrative controls, emergency preparedness and response plan).

5.3 Management Plans

All identified impacts must be controlled and mitigated as early as possible. Thus, the aim of the management plans is to ensure effective and fast action responses to achieving good environmental, social, and safety performances.

Measures to control exhaust emissions, dust and odor emissions, accidental spills of construction materials and damage to biodiversity are provided with specific/stricter measures for roads that crosses with rivers or are in close proximity to springs and thus involving riparian habitats. Further, to ensure that damage to biodiversity is avoided, the creation of a buffer zone and enforcing strict waste management plan are suggested for roads that are close certain particular biotopes such as clear/low density pine forests and riparian habitats (if any). Whereas, addressing potential GBV, SEA/SH concerns could be achieved by ensuring that CoC targeting GBV/SEA is signed and understood by workers; training on GBV/SEA are regularly delivered, and REP GRM and the referral pathways are functioning. Further, the Contractor is recommended to ensure continuous engagement of stakeholders (namely concerned municipalities, identified PAPs/sensitive receptors) in order to avoid impacting/disturbing the local community (where roads are in close proximity to shops, residential buildings, churches and schools).

In addition to the environmental management plan (Table 5-1) and the social management plan (Table 5-2), a separate OHS management plan was provided in Table 5-3. Both the ESMP and the OHS management plan must be implemented to fulfill REP safeguard requirements. In other words, the Contractor is obliged to implement reasonable precautions to provide a safe environment for the work force and public. Measures to prevent and control occupational and community hazards are provided at this stage of the project. However, an OHS plan, in line with CDR (2007), IFC, EHS/OHS, and OSHA guidelines for construction sites (including site-specific risk assessments), should be submitted by the Contractor before initiating works. The OHS manual plan should at least include the developed measures in Table 5-3 and a comprehensive Job Hazard Analysis (JHA). The results of these analyses should be prioritized as part of an action plan based on the likelihood and severity of the consequence of exposure to the identified hazard. Finally, measures in relation to traffic management and guidance in relation to the Traffic Management Plan (TMP) that should be prepared as well by the Contractor with special considerations for Highways (to be approved by consultant before commencement of work) are provided along with H&S control measures in Table 5-3.

Table 5-1 Environmental Management Plan

Parameter	Activities	Impacts	Significance of Impacts Before Mitigation	Mitigation Measures
Water and soil Quality	 Works with Potential to Cause Impacts in case of <u>mismanagement_of_generated_waste</u>, <u>improper handling of construction materials</u>, and <u>uncontrolled spills and littering</u>: Pavement repair works Excavations and milling can produce substantial amounts of dust and scattered pavement materials. Pavement repair works will result in the generation of solid and hazardous wastes; mainly old asphalt layers, crushed sub-base aggregates, solvent and oil products etc. Accidental spills of bituminous materials with construction runoff and storm water might result in water and soil quality deterioration. Drainage Maintenance Improper disposal of waste of removed obstructions, debris and waste; from cleaning hydraulic structures Improper disposal of excess waste during replacement of drainage appliances Installation/removing of road markings and paintings Improper storage and disposal of chemical compounds (e.g., paint). Spillage of chemical paint substances Installation of concrete barriers and concrete repair works Spills from on-site concrete pouring 	 Pollution of surface water where road cross rivers. Pollution of underground aquifers specially that mainly all studied road alignments fall on karst limestone aquifers. Increased water turbidity due to the generated dust that can either enter water courses when it is mixed and directed by rain or it can be deposited naturally. Pollution of water resources and soil quality due to improper management of toxic substances (e.g., asphalt layer), inadequate disposal of solid waste, debris Pollution of water and soil quality due to accidental spills of bituminous materials, chemicals/paint and leachate of concrete pouring. Pollution of water and soil quality due to improper management of the generated domestic solid waste and wastewater from the porta cabin. Deterioration of water and soil quality due to contaminated stormwater runoff with bituminous materials, fuel/oil. 		 Dust Control During excavation, water should be sprinkled to hamper fuwater quality. Construction Solid Waste and Wastewater Management Excavated soil should be stored and transported offsite to the metal contamination. During pavement repair works Cleared subgrade or reclaimed asphalt must not be rivers. Cleared subgrade or reclaimed asphalt must not be materials should be sent to facilities to be reused in materials should be sent to facilities to be reused in materials should be sent to facilities to be reused in streams and rivers. Cleared materials should be properly co

ugitive dust emissions that could pollute surrounding the nearest licensed dumpsite "due to possible heavy be disposed into the road adjacent ecosystems and be disposed in a licensed landfill and suitable in construction. ld not be neither stored nor disposed into the nearby collected away from drainage waterways ed from cleaning activities of the drainage system in nner that prevents discharge to the storm drain. All nust be disposed of to a safe place. mediately cleaned, collected in an impermeable bag oute. All workers should be trained on its implementation. uld be stopped with an available obstacle. Spill should ted absorbent and/or soil should be collected in an pal waste collection route, in the absence of a national <u>aste</u> construction materials. substances in bulk quantities. should be fueled up before arriving to the road bus materials (chemicals, sealants, patching materials) proximity to roads that are in close proximity to critical way from the nearest stream or river. cals, paints...etc.) from any near watercourse or sensitive habitats. face and avoid over spraying near water courses and vatercourses and sensitive habitats. y in areas close to water bodies (when roads are in ir works, on-site concrete pouring must be done in a . Concrete works should be performed at least 40 dental contamination or spills of the removed soil unoff and in turn the surrounding streams.

Parameter	Activities	Impacts	Significance of Impacts Before Mitigation	Mitigation Measures
				 Any stockpiled construction material should be covered wisstormwater runoff. <u>Domestic Solid Waste and Wastewater Management</u> Domestic-like waste shall be removed daily from the routin The generated waste onsite should be properly segregated a appropriately labelled waste bins. The Contractor should link the porta cabin toilet to the exis In case of linking the porta cabin toilet to a polyethylene stoon A specialized contractor and licensed by the relevant periodically collect the wastewater from the polyeth on the tank should be inspected regularly to check for wastewater is properly collected before it's full. <u>Timing of Works</u> Clean drain structures and repair slopes and road shoulders deleterious materials and runoff. If intervention in rainy sea water away from the road and avoid erosion. If the schedule requires working in the rain, the work area as be installed to prevent the release of sediment-laden water and sensitive habitats particularly for surface maintenance as sealing component, tar, asphalt, and dust control materials
Soil erosion	 Earth works Cleaning and grubbing Repair works resulting in disturbed areas which aren't properly revegetated. 	 Excavation of soil may result in disturbance of soil structure and thus may cause an increase in soil erosion and release of sediments. This will permanently change the structure of the soil and surface geology. Cleaning and grubbing grass and weeds may result-in erosion of the slopes and removal of vegetation. 	Medium	 After repairing shoulders, it is important that the side slope When trimming of grass and weeds from roadway it is important trimmed to avoid erosion of the slopes.
Air quality	 Excavation and milling works Movement of raw materials transporting vehicles on unpaved surfaces Unloading of raw materials Open storage of raw materials Disturbances to material stockpiles by local winds and material handling, which is of great significance depending on the road location. Wind blow during transportation of materials by vehicles and specifically when transporting on unpaved roads 	 Exhaust emissions from vehicles transporting workers to/from site (i.e., buses, mini-vans, cars). Exhaust emissions from power generators. Exhaust and dust emissions from excavators, paving vehicles (graders, sweepers, dump trucks, asphalt pavers, compactors/rollers, steel wheel rollers, bitumen tanks with spreaders). Dust emissions from disturbances to material stockpiles by local winds, material handling and traffic using unpaved roads. The generated fugitive dust will highly affect the nearby agricultural lands. 	High	 <u>Control of Exhaust Emissions</u> Ensure the maintenance of all construction equipment and a Machinery and equipment should be equipped with air poll regularly to ensure its effective operation. Power generators should be equipped air pollution control of Avoid idling time of machinery. <u>Control of Dust Emissions</u> During excavation and dust generating activities, water should be sprayed on exposed su agricultural lands surrounding the roads (refer to LULA) Ensure that trucks hauling raw materials are properly cover Ensure that all trucks carrying removed materials/waste fro Additionally, when the maintenance works are conducted in close p habitat), the following should be implemented: Loading and off-loading of raw materials should be perform rivers. Stockpiles of raw materials should be placed at least 50 m approximation.
Odor	 Pavement repair works Installation of road marking and painting 	Odors from asphalt fumes and paint can cause unpleasant smells to the surrounding.	High	• Transport trucks, specifically trucks transporting asphalt, as as much as possible release of unpleasant odors.

with an impermeable layer to avoid contamination of tine maintenance sites. at source into recyclables and organic waste in kisting wastewater network. storage tank, the following should be done: vant authority (e.g. municipality) should be selected to ethylene tank. For any leakages and to ensure that the generated ers prior to the wet season for easier control of season is needed, special care is required to allow a shall be isolated and appropriate erosion plan must r and other deleterious substances into watercourses e activities requiring the application of patching and pe is immediately covered with grass turfing. nportant to ensure that the grass is not grubbed but d vehicles regularly, at least once a month. ollution control equipment that should be monitored ol equipment. should be sprinkled to hamper fugitive dust emissions. surfaces during dry periods near churches and LC map in Annex 2). vered. from construction sites are covered. proximity to critical segments (e.g. near river, natural ormed away from sensitive ecosystems and/or nearby n away from sensitive habitats. are to be tightly covered at all hauling times to reduce

Parameter	Activities	Impacts	Significance of Impacts Before Mitigation	Mitigation Measures
		• Odor emissions might be generated from mismanagement of solid waste and wastewater and disrupt the local environment.		 When maintenance activities will be performed in close proceed receptor map in Annex 2), the community should be inform emissions. Ensure daily collection of solid waste from the site and ade
Noise	 Elevated noise levels will mainly result from excavation, pavement and milling, and concrete placement, etc. Noise and vibration might be caused by the operation of earth moving and excavation equipment, concrete mixers, cranes and the transportation of equipment, materials and workers. 	• Heavy and noisy machinery such as, excavators, bob cat, steel roller, compressors, pick- up, dump trucks that generate unpleasant noise levels and disrupt nearby settlements and natural habitats.	High	 Regular maintenance of the machinery, equipment and veh Appropriate work schedule should be applied to avoid nuise Vehicles and equipment that meet national standards for no Avoid noise generating activities near roads surrounded by surrounded by forests)
Biodiversity	 Routine maintenance debris, excavated materials and other used construction materials if discharged directly into the adjacent rivers and valleys. Wastewater discharge into the roadside woodlots and riparian habitats can severely affect the local fauna and flora and eventually lead to population destruction. Contamination of terrestrial habitat due to accidental spill The generation of emissions and disturbances such as noise, dust, and pollutants in adjacent areas' soil and vegetation. Clearing and grubbing (i.e., removal within the limits of working area all vegetation, surface debris and scattered stones and rocks etc.) could include accidental removal of sensitive and protected species. Fauna injuries due to collision with machine and vehicles due to increase in traffic movement 	 Temporary disturbance of nearby ecosystems Direct destruction of population Habitat Alteration Road kills (i.e., mortality due to vehicular collisions). Contamination of terrestrial habitat due to accidental spills Fauna injuries due to collision with machine 	Medium	 General Mitigation Measures During drainage maintenance, culverts should be surveyed Culverts where wildlife have been determined to be absent Prior to grubbing or excavation, the contractor should inspector animal species, Any findings shall be reported immediate Whenever any vegetation is scheduled to remain in-place, swegetation listed to remain should be marked Contractor's personnel should not damage remaining shrubs clearing A waste management plan must be taken to avoid contamin of wildlife Strict Measures Near Critical Habitats: In case works will take place near riparian habitats (i.e., wh streams) provide a filter strip between the road and the river roads to be maintained). Prevent spillage of construction materials and do not dischamaintenance activities into adjacent natural habitats (name) Restricting the use of noisy machines and/or adopting noise machines, especially near sensitive areas Washing of vehicles and machinery should be done offsite and riparian ecosystems); Road cross-section must be fixed during works to reduce th side slopes. This makes crossing easier for animals that find major maintenance activities will take place at roads involv assessed roads (including the Hima).
Resources Consumption	 Water will be used for domestic purposes, for construction activities (curing of concrete, moisturizing temporary stockpilesetc.) and for cleaning and dust suppression. Energy will be consumed for the operation of vehicles and equipment. 	• During the routine maintenance works, overconsumption of water and energy will lead to exploitation of natural resources.	Medium	 Control of Freshwater Demand Dry clean-up methods should replace wet cleaning methods vacuum, wipingetc.). Appropriate plastic sheeting or waterproof paper should be preserve moisture and reduce the evaporation that leads to or Signs near water-using appliances should be installed to encember of Energy Demand Turning off non-used equipment should be done. Machinery and generators shall be regularly maintained and Vehicles should not be allowed to remain idle for long period

roximity to sensitive receptors (refer to sensitive
med beforehand regarding the expected odor

lequate management of the generated wastewater.

- ehicle should be performed to prevent excessive noise. iisance to the surrounding receptors. noise and vibration should be used.
- by sensitive receptors (mainly road segments that are

ed for the presence of nesting communities

- nt do not require buffers or exclusion practices spect the working zones for areas of endangered plant iately
- , selective clearing techniques shall be employed. All
- ibs, trees or their root systems during selective
- ninating adjacent natural habitats and direct destruction
- when roads cross or are in close proximity to rivers and ver/stream (e.g. Beirut river if it happens to be close to
- charge unused or removed materials during nely pine forests and oak-pine stands). ise-reducing means (silencers) for construction
- te and away from particular biotopes (wooded lands
- the impact on biodiversity, for example, by flattening ind roads a physical barrier (WB)- If feasible (in case olving critical natural habitats e.g. pine forests along

ods whenever practical (sweeping, dust collection

- be used to cover the concrete after water curing to to decrease water quantities used. encourage water conservation.
- nd operated in an efficient manner. priods.

Table 5-2 Social Management Plan

able 5-2 500	ial Management Plan		Ciarrift			
Parameter	Activities	Impacts	Significance of Impacts before mitigation measures	Mitigation measures	Significance of Impacts After Mitigation	Responsibility
Social Risks	All project activities	 Socio-Economic Conditions Community Potential Labor influx Labor-induced SH and SEA Traffic disturbance and obstruction of access routes to sensitive receptors Disturbance of sensitive receptors Disturbance of public utilities and interference with private properties/lands 	High	 Protential Labor influx and labor induced SEASH Providing workers with the necessary training and awareness raising session on issues regarding SEA/SH, GBV prior to signing the CoC. Ensuring that workers sign the Code of Conduct (CoC) (refer to Annex 4) that targets GBV risks, specifically SEA induced by labor influx, and penalizes the perpetrators of SEA/SH. Ensuring that REP established GRM is well disseminated to affected communities (before commencement of works) through municipalities public bands, project sign boards, and mobile GRM signs. Ensuring that REP GRM (including the QR code along active roads) is properly functioning to record complaints from the surrounding communities. This will ensure the management of complaints and the implementation of corrective actions. Ensuring that training on GBV/SEA are regularly delivered, and REP GRM and the referral pathways are functioning. REP GRM specific procedures for SLA/SH, including confidential reporting with safe and ethical documenting of SEA/SH cases must be communicated to all workers. The Contractor should employ a social/environmental specialist to supervise the GBV issues related to SEA/SH such as supervise signing of CoCs, verify adequate operation of the GRM for SLA/SH etc. Obstruction of access routes to sensitive receptors as shown in the sensitive receptor ang in Annex 2). Routine maintenance works should no be performed during peak traffic hours (e.g., works can take place when students are already at school and in a way not to disturb people where roads are in close proximity to schools, churches, mosques, and other sensitive receptor as shown in the sensitive receptor as in the provided in the project-related work school and other sensitive receptor as in Annex 2) and for farmers when road segment are in close proximity to schools, churches, mosques, and other sensitive receptor aschoon in the sensitive receptore	Low	Project Contractor
	All Project activities	Labor Conditions	Medium	Child Labor	Low	Project

Parameter	Activities	Impacts	Significance of Impacts before mitigation measures	Mitigation measures	Significance of Impacts After Mitigation	Responsibility
	and the recruitment process	 Inadequate labor conditions Workers tension (Syrian/Lebanese ratio) Child labor Under-participation of women 		 The project should have measures in contracts to ensure that those below the working age are not hired and ensure that labor law of Lebanon is followed. Labor registry and age verification must be maintained during the whole project through an age verification mechanism to be implemented by the Contractor with documentation and records to be checked by the supervising engineer (including the continuous ID control). Penalty provisions should be available for hiring child labor. During the employment procedure, the contractor or subcontractor should abide by the Lebanese Law No.0 dated 1946. Inadequate Labor Conditions Safety and protection of workers should be ensured within the contracts provided by the contractor. Appropriate rules and regulations should be implemented in order to ensure the protection of laborers. Contractors must comply with Decision 29/1 dated 2018 which restricts significant number of jobs to Lebanese only and allows Syrians to occupy jobs that are not restricted to Lebanese. Continuous monitoring is required to maintain adequate labor conditions. Ensure that all workers (locals and foreign, skilled and unskilled) shall be compensated and are contracted equally as per the scale of market price rates, have equal contractual benefits and working conditions, and have access to internal GRM Social tensions and conflict over job-sharing and dissatisfaction with allocation of project-generated jobs. Clear criteria for job selection and allocation should be adopted accounting for the ratio of Syrian and Lebanese community workers in Baabda and types of positions available. It is important to avoid competition between Syrian workforce willing to accept lower wages and skilled Lebanese labor. The Contractor should ensure a fair allocation of job opportunities, and most importantly non-discrimination and fair treatment should be ensure damong workers (such as equal contractua		Contractor
Physical Cultural Resources	• Excavation, milling and grubbing.	• During excavation (shallow and deep) and other geotechnical works, there is a potential to unexpectedly find and impact archaeological materials in an area not previously known for its archaeological interest.	Medium	 Prior to grubbing or excavation, the contractor should inspect the working zones for areas of archaeological remains. Chance-find procedure: All maintenance activities in place of the discovery must cease immediately once discovery of an archaeological artefact or complex is discovered. The site must be fenced (protected) and authorities (Ministry of Culture / Directorate General of Antiquities (MoC/DGA)) must be informed within 24 hours following the national procedures (law 166/LR of 1933 that regulates antiquities and law 37 of 2008 on Cultural properties The area should be secured in order to prevent any destruction or disappearance of the archaeological complexes. Work should not be commenced without the DGAs' written decision on how to handle the findings and recommence the work. 	Low	Project Contractor

Table 5-3 H&S Management Plan (in accordance with IFC EHS/OHS guidelines) - see more details in Annex 67

Health and Safety Hazards	Activities	accordance with IFC EHS/OHS guidelines) Impact	Significance of Impacts before mitigation measures	Mitigation Measures	Significance of Impacts after mitigation measures	Responsibility
Community Health and Safety	• All activities within the project scope	 General site hazards Disease Occurrence Traffic accidents 	High	 Communication of risk with local community Placing of warning signs to warn the passing citizens about the potential hazards. Signage should be in accordance with international standards (e.g., OSHA 29 CFR 1910.145) and be well known to, and easily understood by the general public as appropriate. Restricting access to working sites, through directorial controls and dangerous spots in the working sites such as pits, trenches, etc. must be clearly marked and fenced. Disease prevention When repairing rain cuts and minor slips, if material was borrowed along the sides of the embankment, it is important to ensure that it does not become a pond of stagnant water where mosquitos can breed, particularly when it is situated nearby human settlements Developing a TMP A TMP must be prepared by the Contractor and approved by the Consultant and PIU before commencement of work to ensure traffic safety (refer to traffic safety section of this table) The TMP should address the partial closure requirements to limit interference to the traveling public and minimize project-related traffic delay and accidents by applying effective traffic mitigation plans and timely diffusion of information to the community and motorists concerning construction operations. These plans must cover alternative routes when needed and must focus on preventing, minimizing and managing traffic incidents. The TMP shall be approved by the Consultant prior the execution of work. A special TMP for highways must be prepared as well and approved by the Consultant, where it is advised to favor non-peak hours. In case of accidents In case of accidents, the CDR needs to be made aware of the incident within 24 hours of its occurrence, and the Bank within 48 hours 	Low	Project Contractor
Occupational Health and Safety	• All activities within the project scope	 Job Hazards Workplace/Site Hazards Injuries Physical hazards (covering all planned routine maintenance activities) Noise Lifting, slipping, electrical, equipment and working at height hazards Vibration and excavation hazards Vehicle driving & site traffic hazard Environmental hazards Culvert-specific hazards Confined space Hazardous atmosphere Culvert collapse Water: High flow rates can create dangerous footing conditions Animals, particularly snakes, in the culvert can be dangerous, especially if trapped Entrapment: Deep mud can entrap personnel walking through it 	High	 Hazard Identification and Risk Assessment A JHA must be conducted before commencement of work. The results of the analysis should be prioritized as part of an action plan based on the likelihood and severity of the consequence of exposure to the identified hazards. Permit to Work (PTW) should be used for Higher Risk activities. Workplace Clean cating area, potable water supply, lavatories and showers, first aid kits, lighting, fire detectors and fire-fighting equipment must be provided by the Contractor Baabda site office. Equipment should be adequate for the dimension of the office and the maximum number of people present. Fire and emergency alarm systems must be installed. A person must be appointed to be responsible for the fire protection. Workstations must be equipped with first-aid stations, rest areas, and eye-wash stations Fire extinguishers must be available in foremen cars. First Aid and Injuries The Contractor should nesure that qualified first-aid can be provided at all times. First aid kits must be available at project site office and at foremen cars. One laborer onsite should be appointed to respond to emergency cases. All workers onsite should know where the first aid facilities are located and how to adequately use first aid kits. A complete list of nearby hospitals, medical centers and emergency contact numbers should be provided to workers at project site offices and to foremen. In case of any severe incidents/accident, immediate reporting to CDR within 24 hours of their occurrence, and the bank with 48 hours must be done Special care must be taken: If manual methods for removing brush, and other vegetation are labor-intensive and require close supervision to ensure good production and worker safety. In order to avoid serious physical injury or equipment damage when debris being cu	Low	Project Contractor

Republic of Lebanon - Council for Development and Reconstruction

Health and Safety Hazards	Activities	Impact	Significance of Impacts before mitigation measures	Mitigation Measures	Significance of Impacts after mitigation measures	Responsibility
		 Working with precast concrete elements -specific hazards Incorrect loading and unloading methods: High-risk activity (serious injuries) Uncontrolled collapse of elements Incorrect lifting and/or unsafe lifting equipment Poorly secured loads Inappropriate or unstable work areas for cranes Chemical hazards Exposure to toxic, corrosive, sensitizing or oxidative substances. Exposure to asphalt fumes is linked to breathing problems, and skin irritation (Norseth et al, 1991). Biological hazards Covid-19 spread/ labor- intensive project 		 Area signage and labelling of equipment Hizardous areas (e.g., storage and excavation areas), installations, materials, and emergency exit, etc. must be marked appropriately. All containsen that may contain substances that are hazardous must be labeled as to the contents and hazard (i.e., based on MSDS), or suitably color coded. Copies of the hazard coding system must be posted outside the storage area where they are likely to come to the attention of safety personnel. All energized electrical devices and lines should be marked with warning signs. Machines with moving parts must be turned off, all electrical devices must be marked with warning signs. Warning signs (danger/caution signs, general safety information signs, emergency and direction signs) must be installed at sites, offices, parking/storage areas as needed. Site security Coommunication of risks to workers must be implemented. Signage should be easily understood by workers. Good house-keeping practices (e.g., plasing loose construction materials in established areas and properly managing generated wates) Training Ensure that all workers are given proper site-specific instructions on OHS prior to commencing work. The OHS training should consist of hazard wareness and control measures. Provide specialized trainings for supervisors of High-Risk activities to enhance personal safety (e.g., for people working at height, supervisor must be basingend and trained on risk assessment, inspection of scaffolds according to CFR 29 OSHA Part 1926 standards (SCF) and for basic fall arrest and basic rescue). Frist Aid Training must be delivered to workers by a certified trainer from Red Cross to help them learn to be more conscious of safety on site and how to deal with accidents occurrence in a proper way. Physical hazards Noise Workers sho		

Health and Safety Hazards	Activities	Impact	Significance of Impacts before mitigation measures	Mitigation Measures	Significance of Impacts after mitigation measures	Responsibility
				 Assess thoroughly the work area in order to identify areas at high risk for slip, trip, and fall injuries and control it; conduct regular inspections on general cleanliness, spill response, and the effectiveness of cleanings; Turning off or disconnecting machinery with exposed moving parts. Working with precast concrete – specific hazards (OSHA standards) The lifting hardware must be capable of supporting at least 5 times the maximum intended load No employee shall be permitted under precast concrete elements being lifted Use of tag lines to eliminate potentially hazardous situation Exposure to vibration Installation of vibration dampening pads or devices. Limiting the duration of exposure. Exposure levels should be checked on the basis of daily exposure time and data provided by equipment manufacturers. Excavation hazards (IFC OHS guidelines): Controlling site-specific features which may contribute to excavation slope instability (e.g., use of excavation dewatering, side-walls support, and slope gradient adjustments that minimize the risk of collapse and entrapment). Providing safe means of access and egress from exeavations, such as graded slopes, or ladders. Vehicle driving and site traffic hazards (IFC OHS guidelines): Training and licensing vehicle operators in the safe operation of specific vehicles Ensuring drivers undergo medical surveillance (regular request of medical checkup reports including drug test for truck and heavy machinery drivers). Establishing rights-of-way, site speed limits, vehicle inspection requirements, operating rules and procedures, and control furfic control procedures (e.g., application of traffic control devices and assigned traffic control people). Traffic control procedures must be communicated to workers prior to starting work and used for toolbox safety meet		
				 Chemical hazard All workers should be responsible for understanding the MSDS for any chemical that they may be exposed at the construction site (toxic, corrosive, sensitizing or oxidative substances). All workers should handle hazardous materials properly, clean up any spills that occur. All workers must wear proper PPE at all times. Hazard associated with working with Asphalt The application temperature of heated asphalt must be kept as low as possible. 		

Health and Safety Hazards	Activities	Impact	Significance of Impacts before mitigation measures	Mitigation Measures	Significance of Impacts after mitigation measures	Responsibility
				 Worker exposure to asphalt fumes and asphalt-based paint aerosols must be minimized. Recommended PPE when working with asphalt are respiratory protection/ chemical goggles, loose clothing with closed collars and buttoned cuffs, thermally insulated gloves with gauntlets that extend up the arm, safety shoes at least 150 mm high and laced. Long handled sprayers with flexible hoses should be used when emulsified asphalts are applied by hand for tack coats. Hazardous materials plan The containers of hazardous substances shall be placed in a leak-proof container to prevent spillage and leaking (e.g., banded-container). Secondary containment system must be free of cracks and able to contain the spill. Any leaking containers must be removed immediately from the site and appropriate remediation measures must be undertaken on resulting contaminated areas. Chemicals should be managed, used and disposed, and precautionary measures taken as required MSDS. Workers who may be in contact with such products must be trained on their handling and toxicity. Hazardous material containers must be kept in designated storage areas. Biological Hazards Covid-19 must be available at offices and working zones. All workers should wash their hands often and clean them with an alcohol-based hand sanitizer that contains 60 to 95% alcohol All workers should wash their mouth and nose with a tissue when they cough or sneeze. All workers should avoid sharing personal items. PPE Selection of PPE should be based on the hazard and risk ranking. Correct use of PPE should be based on the hazard and risk ranking. Correct use of PPE should be part of the OHS		
Traffic Safety: Community and Workers (in accordance with CDR/WB guidelines on TMP)	 All activities that will affect traffic movement Transportation of raw materials 	• Increase in movement of heavy vehicles for the transport of construction materials and equipment may increase the risk of traffic-related accidents and injuries to workers and local communities.	High	 Ensure proper maintenance of PPE, including replacement when damaged. Community Signs, barriers and traffic diversions signs (vertical signalization and signs at the beginning of work zone) should be placed prior the working zone to inform the public that routine maintenance activities are taking place. Protection screens should be mounted on the concrete barriers delineating the work zone boundaries to avoid the drivers' distraction with the routine maintenance activities, to reduce the dust and noise resulting from these activities and prevent anyone from entering the work site. Advanced warning and regulatory signs should be installed prior and along the work zone. The signs should be placed at decision-making points on routes approaching the construction site and detour to inform motorists about alternate routes to avoid the constructions works. Advisory speed limit signs should be placed in advance or the reduced speed zone to inform the drivers about any driving speed changes. Installation of signs to ensure access to nearby facilities. Pedestrian safety must be ensured namely children if the school is in the vicinity. Traffic should be allowed only in the lane not being sealed. Car must go in a direction opposite of the seal coat operation. This prevents cars being turned on freshly placed seal coat. Some emulsions may require up to 24 hours of traffic control or until the first sweeping occurs. Temporary traffic control schemes must be removed after completion of the construction activities that can mislead the drivers. 	Low	Project Contractor

Health and Safety Hazards	Activities	Impact	Significance of Impacts before mitigation measures	Mitigation Measures
				 Workers Regular traffic safety training sessions must be delivered to workers. Safe movement and working environment for workers must be provided (e.g. temporary traffic barr delimitate the work zones to protect the workers from any errant vehicle). The concrete barriers sho the clear zone outer edge to avoid any vehicle head-on collision with the upstream barrier. Entrance and exit gates should be provided to allow the access of workers, trucks and other constructions.
Road users and Nearby communities	• All routine maintenance activities on highway	• Routine Maintenance on highway and the repair of expansion joints at bridges that are within the scope of the project (i.e. BR-2; BR-6 and BR- 7).		 The traffic management plan shall be implemented, as first stage before starting works. Works are preferably to be executed when traffic flow is low to limit impacts on local/regional communities. During the execution of maintenance works including the repair of joints, the traffic shall be diverted to to service lanes in a safe manner, ensuring the continuity of traffic circulation with an acceptable flow. N If joints will be repaired during daytime, the implementation of traffic management plan will d the edge lanes or to a service lane since traffic flow is low. If joints will be repaired during night time, although traffic volume is low at night, the TM measures to alert road users of any detours or diversions in a clear visible manner. The TMP shall include the implementation of all necessary temporary traffic signs and safety devices su Barricade with flashers type k5c. Warning Rectangular sign type KCI Warning Sign, size greater than or equal to one square meter including posts, supports, foundatio works, type K2. Plastic and concrete Barrier, 145 cm long and 40 cm wide, type K16. Cones and flash lights.

	Significance of Impacts after mitigation measures	Responsibility
barriers should should be flared to struction equipment.		
nunities- road users d to the edge lanes or w. More specifically: ill divert the traffic to TMP should include s such as: dations and all related	Low	Project Contractor

6 Monitoring Plans

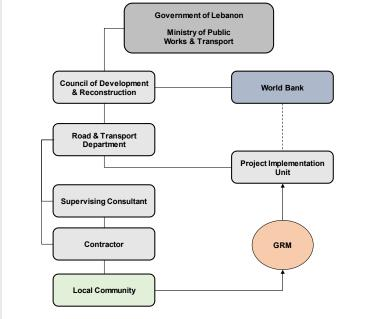
Monitoring aims to ensure that all project activities undertaken are environmentally and socially sound, while considering the mitigation measures provided in this ESMP. It does so by defining a clear set of measurable indicators in an attempt to properly evaluate the project's performance and compliance with WB safeguards. These indicators can then be used to assist in the early detection of non-compliances. This allows the involved parties to take corrective measures and limit any unsatisfactory performance if such a case arises. It also allows them to accurately communicate the performance and compliance of the project with REP proponents.

6.1 Institutional Setup

During the routine maintenance work, the Contractor would be the primary actor; ensuring compliance of works with the different items specified in the management plans. Accordingly, the Contractor will be supervised by several entities appointed by CDR (executor of REP on behalf of MoWPT) through weekly and/or monthly reports (sent by the Contractor) and site visits, ensuring and enforcing mitigation measures. In order to achieve proper management and monitoring, a clear, functional institutional structure was defined (refer to Figure 3).

More specifically, the project will undergo monitoring by the CDR Project Implementation Unit (PIU) exclusively dedicated to the REP. This unit comprises specialists in social, environmental, and health and safety (H&S) aspects. Oversight of the Contractor will be directly handled by the assigned Supervising Consultant, who will, in turn, report to the PIU. This setup ensures the effective implementation of the ESMP, with the Supervising Consultant responsible for overseeing the Contractor team and ensuring project compliance. The PIU, reporting to the World Bank (WB), adds an additional layer of oversight. Finally, the main concerned municipalities will be involved in managing and communicating citizen's potential complaints to the CDR (PIU)





6.2 Capacity Building

In order to ensure safeguard procedures, instruments and monitoring needs of REP are well understood by the Contractor staff, CDR (i.e. Supervising Consultant) will ensure that skilled and unskilled workers receive trainings covering environmental; social (including SEA, CAE, GBV, GRM, CoC), and OHS/First aid issues/requirements before initiation of works. These trainings aim to familiarize the Contractor's staff on REP safeguards management and monitoring requirements as specified in this ESMP. Further, refreshers and specialized training sessions must be conducted at all times during the implementation of the project.

In practice, before commencement of work, the Contractor must develop a tailored training / capacity-building plan, covering OHS and E&S issues, that aligns with the planned specific maintenance works and road location. Accordingly, the plan, agenda and training materials need to be submitted to the Supervisor engineer for review and approval.

6.3 Monitoring Plans Implementation

Contractors' experts and officers and the Supervising Consultant's safeguard expert will monitor the developed key indicators to ensure the implementation of this ESMP. Compliance monitoring involves visual observation/inspection, interviews with employees and external stakeholders, measurements and inspection of equipment, document review, and assessment of activities and parameters (Table 6-1). This will allow detecting, reporting, and correcting the non-compliances. More specifically, the Supervisor Consultant must ensure that (1) Contractor staff are receiving safeguard trainings and signing CoC, (2) Contractor is filling out (a) workers' registration and muster roll sheets; (b) complaints, and (c) environmental & OHS forms (e.g., incident forms, waste log, traffic inspection checklists, training records, equipment inspection checklists etc.) which shall be reported in the monthly progress report (3) Contractor is not hiring underage labors (age verification mechanism-regular inspection of workers IDs). The Supervising Consultant must also inform CDR/WB on any severe accident on-site. Finally, ministries (e.g., MoE, MoA, MoC/DGA etc.) would also be expected to follow up, if deemed necessary, on the proper implementation and abidance by the relevant laws and regulations.

Table 6-1 Environment	al, Social, and H&S Monitoring	g Plans			Standard/Guidelines	Monitoring	Institutional	Approximate Cost
Impact	Parameters to Monitor	Frequency	Monitoring Location	Monitoring Method	National/International	Responsibility	Follow-up	(USD/year)
Environmental Mon	itoring Plan				- -		-	
Air Emissions/GHG/ Dust	PM2.5-10, SO _x , NOx, O ₃ , CO,Total Suspended Particles (TSP)	Measurement (upon complains Visual (weekly)	 Construction vehicles exhaust Working sites for dust 	 Single point sampling (at one quarter the diameter across the stack/source) Visual opacity Smoke inspection 	Decision 16/1 dated 2022 Particulate Matter $(PM_{<10})$ 50 mg/Nm ³ Sulfur dioxide (SO ₂) 10 mg/Nm ³ Nitrogen dioxide (NO ₂) 2,000 mg/Nm ³	Supervising Consultant	CDR (PIU)	(1,500 per test)
Noise	Noise Levels (Lmin, Lmax, and Leq)	Continuous during the execution of noisy operation (measurements to be conducted upon complains)	 At the working site, especially near loud machinery and excavation sites Near sensitive receptors 	• One sample per location (near sensitive receptors)	Decision 52/1 dated 1996 and international standards when more stringent (refer to section 2.3)	Supervising Consultant	CDR (PIU)	Included in Routine maintenance Cost
WW Generation	Domestic-like wastewater	Monthly	• Polyethylene storage tank (in case porta cabin toilet is not linked to WW network)	• Visual inspection ensuring no leaks from tank	Lebanese and International standards (refer to section 2.3)	Supervising Consultant	CDR (PIU)	Included in Routine maintenance Cost
Accidental Releases	Number of spills/leaks (of lubricants, oil, fuel, or other chemicals)	Continuously-during the execution of maintenance activities	• Around the Routine maintenance site, especially near equipment, material, and storage tanks	• Visual inspection	N.A.	Supervising Consultant	CDR (PIU)	Included in Routine maintenance Cost
Solid Waste storage, transport, and disposal	Collection and transport of the generated waste to the designated site.	Continuously-during the execution of maintenance activities	 Solid Waste Collection Point Storage areas Transport trucks 	Visual inspectionReview of solid waste log	N.A.	Supervising Consultant	CDR (PIU)	Included in Routine maintenance Cost
Biodiversity Monitor	ing					-		
Biological Resources	Ecological audit for particular biotopes	When maintenance activities will occur near critical natural habitats	• Near critical natural habitats	• Samples and photos per location and GPS point	N.A.	Supervising Consultant	CDR (PIU)	Included in Routine maintenance Cost
Social Monitoring Pl	an	ſ			1	1		
SEA/SH	 CoC signed by new workers Delivery of induction training (including GBV) 	Before commencement of works or every time a new worker is recruited	• At site office	 Signed CoC Number of workers trained Training attendance sheet Interview with workers Review of received GBV-related grievance 	N.A.	Supervising Consultant	CDR (PIU)	Included in Routine maintenance Cost
	GBV-related internal grievances	Upon grievance occurrence	• At routine maintenance site	Received complaints and GRM records	N.A.	Supervising Consultant	CDR (PIU)	Included in Routine maintenance Cost
Social Tensions and Conflicts over Job- Sharing	 Number of related grievances Percentage of workers (based on gender, nationality) 	Continuously-during the execution of maintenance activities	• At routine maintenance site	 Received complaints and records Check workers 'sheets 	N.A.	Supervising Consultant	CDR (PIU)	-
Obstructing Access to Amenities	Type, location, and duration of amenity to which access was obstructed	Before and during the execution of maintenance activities	• At routine maintenance site	Visual inspectionComplaint records	N.A.	Supervising Consultant	CDR (PIU)	Included in Routine maintenance Cost
Working conditions	 Labor's wages and working hours GRM in place Grievances recorded 	Monthly	Laborers' contracts	 Review workers' complaints records Interview with workers Labor law verification 	Lebanese Labor Law dated 1946	Supervising Consultant	CDR (PIU)	-

Impact	Parameters to Monitor	Frequency	Monitoring Location	Monitoring Method	Standard/Guidelines National/International	Monitoring Responsibility	Institutional Follow-up	Approximate Cost (USD/year)
Child labor	• Labor's age	Continuously-during the execution of maintenance activities	• At routine maintenance site	 Labor registry Government-issued IDs and Badges (age verification) 	Lebanese Labor Law dated 1946	Supervising Consultant	CDR (PIU)	-
Underemployment of Women	• Percentage of female employees in workforce	Monthly	• At site office	Labor registry	N.A.	Supervising Consultant	CDR (PIU)	-
Other Grievances	• Internal and external grievance reports	Upon grievance occurrence	• At each routine maintenance site	Complaints records	N.A.	Supervising Consultant	CDR (PIU)	Included in Routine maintenance Cost
Safety monitoring P								
	 Regular OHS- training- OHS – verifying training logs (covering all OHS matters) Total number of work injuries 	Continuously-during the execution of maintenance activities	• At routine maintenance site	Attendance sheetEmployee recordsOHS incident form	N.A.	Supervising Consultant	CDR (PIU)	Included in Routine maintenance Cost
OHS	 Recorded incidents including near misses Availability of safety barriers along the concerned road segment Availability of OHS procedures onsite (JHA, work permitsetc.) Presence of qualified OHS officer and foremen onsite Ensure use of PPE Availability of fire extinguishers onsite Good housekeeping onsite OHS-related internal grievances recorded Covid-19 precaution measures in place Traffic violations and accidents recorded (number of accidents) 	Continuously-during the execution of maintenance activities	• At routine maintenance site office	 Review of OHS records (inspection reports, follow-up reports, incidents, and training records) Review of covid-19 checklist (reported cases) Inspection of driving license, drivers' medical checkup reports, and drug tests Review of traffic inspection checklists 	WBG OHS guidelines for construction sites CDR OHS guidelines OHS national laws/decree Lebanese Traffic Law 243 dated 2012 (licenses requirements) MoPH guidelines/measures in relation covid-19	Supervising Consultant	CDR (PIU)	Included in Routine maintenance Cost
Traffic Hazards	 Safe traffic flow on roads under maintenance in accordance with TMP Availability of adequate safety and warning signs and restricted access measures Availability of Flagmen Availability of appropriate safety barriers Availability of TMP onsite, where (fully implemented) Availability of qualified Traffic Safety officer onsite, 	Continuously-during the execution of maintenance activities	• At routine maintenance site	• Visual inspection	N.A.	Supervising Consultant	CDR (PIU0	Included in Routine maintenance Cost

Impact	Parameters to Monitor	Frequency	Monitoring Location	M	onitoring Method	Standard/Guidelines National/International	Monitoring Responsibility	Institutional Follow-up	Approximate Cost (USD/year)
	• Availability of logs and records of traffic incidentsetc.								
Other Impacts – Mo	nitoring								
Damage to existing infrastructure	• Type, size, and number of damaged infrastructure entities	Continuously-during the execution of maintenance activities	• At routine maintenance site	•	Visual inspection	N.A.	Supervising Consultant	CDR (PIU)	-
Risk on cultural resources	 Possible archaeological features found during the works Adequate implementation of the archeological chance find procedure. 	Upon discovery	• At routine maintenance site	•	ID and photographic records of all archaeological features found during the works	Lebanese Antiquity Law No. 166	Supervising Consultant	DGA	-

6.4 Documentation and Reporting

Monitoring yields lots of data regarding project performance. As a result, proper documentation is necessary for two reasons: first to prepare and send performance reports to the concerned parties and second to analyze the acquired data and implement changes when necessary. In this context, monitoring reports will take place as described below.

- Contractor's experts submit compliance reports to the Supervising Consultant <u>on a monthly</u> <u>basis</u> (including completed workers' sheets, GRM log, and environmental and OHS forms)
- The Supervision Consultant experts review and approve contractor reports and submit them to PIU <u>on a monthly basis</u>.
- PIU submits environmental/social progress as part of their quarterly project progress reports to the WB <u>on a quarterly basis</u>.

All incidents must be recorded and reports in the regular monthly progress reports. Whereas, in case of severe incidents (e.g. fatality on site) immediate reporting within 24 hours to CDR and within 48 hours to the WB must be done.

7 Consultation, Disclosure and GRM

7.1 Public Consultation

PAPs, mainly municipalities and local authorities (Makhatir (مخاتير)), in addition to local residents represented by local NGOs, and International NGOs were consulted on the project's environmental and social aspects (list of attendees is attached in Annex 8).

Two public participation meetings were arranged for Baabda. The first public meeting took place on August 24, 2023 at Furn el Chebak municipality, followed by a second meeting on September 4, 2003 at Hadath municipality. Invitations were sent by the consultant on behalf of CDR to concerned municipalities and NGOs through official letters. A sample of the invitation letter is attached in Annex 8. Invitations were sent to the concerned parties at least one week in advance from the meeting date. The number of attendees was 18 of which 2 were women.

Invited local NGOs include Yasa, Mountada Sayidet el Metn el Aala and Rotary Club Baabda. As for international NGOs, ACTED, ANERA, and DRC were invited. Details in relation to invited NGOs are presented in Annex 7. Only Yasa attended the meeting.

During the meeting, attendees were informed about the project objectives, the identified natural, economic, and social resources of importance in the area, the project's possible environmental and social risks and the planned mitigation measures.

The consultant explained as well that a multi-channeled GRM was established for REP project in Baabda Caza to register and address grievances and complaints from all project stakeholders. REP GRM was disseminated, and it was clarified that, for each worksite, a QR code would be affixed to the project signboard. This QR code will contain the project GRM information and a link to the online feedback form, and it will be in place before the commencement of work. This will ensure addressing/responding to grievances and reporting to stakeholders as indicated in the ESMP (all complaints will be individually followed up). The discussion primarily focused on the road selection process for routine maintenance activities. Accordingly, the Consultant explained in details the selection process and the collaboration between the Ministry of Public Works and Transportation (MoPWT) and CDR to select the roads for routine maintenance works— MoPWT provides a list of candidate roads to CDR, who will then assess their eligibility for routine maintenance activities, with the Consultant Engineer undertaking the eligibility assessment.

Municipalities have inquired about the project budget and have expressed their intention to submit letters requesting the inclusion of specific roads in the project's scope. These requests will be directed to the MoPWT. Notably, they have highlighted the importance of incorporating Jeser el Bacha road and the city center bridge into the scope of work.

Additionally, a concerned citizen (who couldn't join the meeting) has actively advocated for the inclusion of two roads in Salima to the project scope (the road leading to Baabdet and Lahoud Highway as well as the road leading to the Monte Verde Highway). She has provided by email photographic evidence depicting the current conditions of these roads, which has been attached as annexes to the present ESMP.

Moreover, during the meeting, attendees raised queries regarding rainwater management and drainage works within the project's scope of work. In response, the consultant clarified that cleaning of waterways and repair of pipes are indeed included, though no allocated funds are earmarked for new installations.

Finally, attendees were informed that all relevant municipalities will be informed beforehand, prior to the commencement of works, about the Project. Additionally, a public notice will be posted at each relevant municipality, including the GRM procedure, to ensure transparent implementation of the Project's activities.

7.1.1 <u>GRM for Surrounding Communities</u>

The REP GRM has been established and is already accessible to communities to send their concerns and complaints. Citizens will be informed about the GRM mechanism before commencement of work through municipalities (i.e. through public announcement letters that will posted at the public board of concerned municipalities including the number of Contractor's site engineer to be contacted and also through project sign boards). REP GRM levels are as follows and the schematic illustration is shown in Annex 5:

- <u>Level 1</u>: If any person has any complaint or concern regarding the project implementation, he/she can lodge an oral or written grievance to the site engineer. In case an oral complaint is made, it should be written by the Contractor Social expert. The issue must be resolved within a maximum duration of one week.
- <u>Level 2</u>: If the person is not satisfied with the action of the Contractor, he/ she can send the complaint to the PIU social specialist through Phone: 01980096 ext:317, Email: <u>GRM.REP@cdr.gov.lb</u> or official letter registered at the CDR. The issue shall be resolved within a maximum of two weeks.
- <u>Level 3</u>: If the person is not satisfied with the decision of the social specialist of PIU, he or she can bring the complaint to the attention of the PIU Director's Office through phone call (01980096 ext:159). Once the PIU Director receives the complaint, it needs

to be resolved within a maximum of two weeks. Citizen can also register an official letter at the CDR (Address: Tallet al Serail - Riad el Solh, Beirut – Lebanon).

All complaints will be individually followed up on and documented accordingly in a GRM log. The designated person at each level should report to the PIU on the number and subject of new complaints received, and the status of the already existing complaints, if any (i.e. the Contractor social expert will report to the Supervising Consultant expert who will report monthly to the PIU (CDR) who will, in turn, submit the consultants' monthly reports to the WB). The Complaints Register form or GRM log (refer to Annex 5) includes details/ nature of the complaint, the complainant's name and their contact details, date, corrective actions taken in response to the complaint.

Finally, an online form has been designed using the IMPACT platform to allow citizens to share their feedback (<u>https://cdr.impact.gov.lb/worldbankmobile/home/main?lang=en</u>). The link was shared with concerned municipalities and NGOs during the public participation meeting. It was also clarified that for each worksite in Baabda a link to the form will be shared with the local communities via location-based SMS, email and social media. At each worksite, a QR code will also be added on the project sign board (which already includes the project GRM) to automatically direct participants to the online form.

7.1.2 **GRM for Workers**

Similar to the GRM for surrounding communities, a GRM for internal employees, namely the labors onsite are also necessary. It aims to allow labors to report any wrongdoings in their favor or important concerns they might have. Workers must be informed about this GRM before commencement of works through induction training (refer to section 6.2). This internal GRM is similar in nature to the one previously discussed (in terms of accessibility, reporting means, etc...). The only main difference is the contact people for each level. In this context, the first level involves reporting to the health and safety officer and the social expert and has a duration of one week. The second level involves reporting to the PIU Director and should be resolved within one weeks. It also follows the Complaints Register form (refer to Annex 6).

8 Conclusion

Assessments showed that the project risks are localized, moderate, and can be mitigated if the Contractor succeeded to implement this ESMP, which documents the project's risks management strategy. In order to achieve that, CDR (i.e. the Supervising Consultant) plays a major role in assisting and supervising him during project implementation. Most importantly, this ESMP guides the Contractor on critical road segments that need special care if they are to be maintained. Noting that local communities were engaged at this phase of the project. However, engaging stakeholders including local and regional communities is a continuous process that needs to be effectively adopted by the Contractor.

Finally, if the Contractor succeeded in complying with standards and in ensuring a safe operation of activities, the project is expected to enhance the safety conditions of the concerned roads and most importantly create short-term employment opportunities to local residents and Syrian refugees.

9 References

- Bourne, L. (2016). Targeted communication: The key to effective stakeholder engagement. Procedia-Social and Behavioral Sciences, 226, 431-438.
- CAS (2020) Labour Force and Houshold Living Condition Survey 2018-2019 Baabda Caza
- Council for Development and Reconstruction (CDR). (2007). Safety, Health and Environmental Regulations. Beirut, Lebanon.
- Huang, Y., Bird, R., & Bell, M. (2009). A comparative study of the emissions by road maintenance works and the disrupted traffic using life cycle assessment and microsimulation. Transportation Research Part D: Transport and Environment, 14(3), 197-204.
- International Finance Corporation (IFC). (2007). Environmental, Health, and Safety (EHS) Guidelines GENERAL EHS GUIDELINES: OCCUPATIONAL HEALTH AND SAFETY.
- International Labour Office (ILO). (1999). Safety, health and welfare on construction sites: A training manual. Geneva: ILO.
- Morris, S. (2007), Towards reform of the land acquisition framework in India. Indian Institute of Management: Working Paper no. 2007–05–04
- National Institute for Occupational Safety and Health (NIOSH). (2003). Asphalt Fume Exposures During the Application of Hot Asphalt to Roofs: Current Practices for Reducing Exposures.
- Norseth T, Waage J, and Dale I. (1991). Acute Effects and Exposure to Organic Compounds in Road Maintenance Workers Exposed to Asphalt. Am J Ind Med.
- Schwab, K. (2017). The Global Competitiveness Report 2017 World Economic Forum.
- Tohmé G, Tohmé H. (2014). Illustrated Flora of Lebanon, CNRS publications
- UNHCR. (2017). "Vulnerability Assessment of Syrian Refugees in Lebanon 2017"
- UNHCR. (2022). "Lebanon Fact Sheet 2022"
- VASyr (2019). Vulnerability assessment of Syrian Refugees in Lebanon.
- World Bank (2018). Good Practice Note Addressing Gender Based Violence in Investment Project Financing involving Major Civil Works

10 Annex 1: Figures and Tables Related to Chapters 2 and Chapter 3 Table A National Applicable Legal Framework

Relevant Sector	Legislation	Date	Brief Description	Relevance to The Project	
	MoE Decision 52/1	29/06/1996	Environment quality standards and criteria for air, water and soil pollution. Revised standards for water, air and soil pollution (partly updated in Decision 8/1 dated 30/1/2001).	Decision 52/1 was referenced in the study to specify the National Standards for Environmental Quality and the Environmental Limit Values for Air and Water. The described decision (Annex 12 in decision 52/1) was used for monitoring air emissions.	
	Decision 8/1	30/01/2001	Amendment to part of MoE Decision 52/1 dated 29/6/1996. National Standards for Environmental Quality (NSEQ) that covered air and liquid emissions for all sectors.	This decision will be used to monitor air and water quality during implementation of project activities.	
Environment	Law 444 29/07/2002 Law 77 13/04/2018		system and participation in the management and protection	It is essential for the proposed project as the protection o the environment is a must throughout all of the steps of the project.	
			Water Resources Law	Penalizes unauthorized discharges or disposal of any kind of waste in water resources	
	Law 78	13/04/2018	Law for the protection of air quality	The requirements of the law shall be adhered to for the management of air emissions from the project	
	Law 80	10/10/2018	Integrated Solid Waste Management which sets integrated solid waste management principles and provides guidelines for the management of waste.	Solid waste generated during the project should be managed in accordance with Law 80, which includes limiting quantities generated, when possible, as well as properly disposing of any generated waste.	
	Decree 5605	11/09/2019	Decree 5605 focuses on the importance of source sorting, reducing and reusing, the sorting method according depending on the type in order to protect the environment and reduce the damages.	The generated domestic solid waste are to be properly sorted as per decree 5605	
	Decision 16/1	2022	Updated ELVs for air quality stated in Decision 8/1 and stated additional parameters for various industries.	Exhaust emissions from mobile onsite generators and heavy machinery should abide by the standards set in this decision	

Health and	Law 64	12/8/1988	Protection against hazardous wastes that could harm air, water, biodiversity, soil, and people.	Precautionary measures should be taken to limit any potential damage from generated hazardous wastes (if any)	
safety	Decree 11802	30/01/2004	Occupational health and safety decree	The occupation health and safety conditions during maintenance works should comply with this decree.	
	Labor Law	23/09/1946	Labor Law that sets basic labor rights in Lebanon including minimum working age, working and resting hours etc	It protects employees from any sort of violations dictated in this law.	
Labor Laws	Law 335 2/8/2001		This law is the ratification of ILO convention No. 182: The agreement required the ratifying country to take immediate and effective measures to prohibit the worst forms of labor and eliminate it and specify the types of work that harm the health, safety or ethical behavior of children and their location.	Does not allow the employment of children and protects or them from engaging in any work activities that could here their basis basis	
	Law 400 5/6/2002		This law is the ratification of ILO convention No. 138: This agreement aims to develop a general instrument on the subject of minimum age for employment to gradually replace the instruments applied in specific economic sectors, aiming to completely eliminate child labor	Minimum age of employment on tasks and works that	
	Decree 8987	29/09/2012	Prohibition of employment of minors under the age of 18 in work that may harm their health, safety or morals	Adhere to the requirements of this decree with regards to employment for this project.	
	Decree 3791	30/06/2016	Sets minimum wage for employees and workers	Adhere to the requirements of this decree with regards to wages of employees on this project.	
Traffic Law 243 22/10/2012 driving		22/10/2012	Aims at the elimination of any kind of traffic violations such as: exceeding the speed limit, driving without a license or driving under any substance alternating the normal mental and physical state.	implementation chould abide by the general rules	
	Decree law 166	7/11/1933	Antiquity law (166/LR) regulates antiquities and Directorate General of Antiquities (DGA) has the authority to halt any development that is damaging archeological deposits.		
General	Decree 340	01/03/1943	The text of Article 522 of the Lebanese Penal Code, applies to cases of assault of women, by force, violence, and manipulations which are acts that affect a woman's dignity,	This law was mentioned as the project may hold risks on	

physical health, psychological state, and moral integrity.

Law 118	30/06/1977	Municipalities and Municipalities councils.	Defines the roles of municipalities in the provision of environmental services such as solid waste management, wastewater management, etc.	
Law 58	29/05/1991	Law of properties and expropriation	Despite that no expropriation activities will be done; th law is added because OP 4.12 was triggered by the project.	
Law 53		Abolishment of article 522 of the penal code that exempts a	This law was mentioned as the project may hold risks on women during maintenance works (influx of workers (men) to the concerned area).	
Law 28	16/02/2017	Right to access information.	This law should be followed throughout the implementation of the project.	
Decree 6940	24/09/2020		This decree should be followed throughout the implementation of the project.	
Law 205	30/12/2020	$C_{riminalizing}$ sexual narassment and naphilitating its victims.	This law should be implemented, in case of sexual harassment.	

Lebanon's legislative body is represented by the Lebanese Parliament that approves and issues Laws. Lebanon's executive body is represented by the Council of Ministers (COM) and is headed by the Presidency of the Council of Ministers. The COM enacts regulations in the form of Decisions (denoted COM Decision Number) and Decrees. Decisions are issued by a specific minister and are limited to the affairs of the ministry that promulgated it. Ministerial Decisions are subject specific

Table B	Institutional	framework

Table B Institutional	
Institution	Roles and Responsibilities MoPWT is responsible for the management of public roads, and for developing a
МоРWT	 MoPWT is responsible for the management of public roads, and for developing a sustainable strategy for the transportation sector within the urban and rural areas. MoPWT will work closely with CDR during project implementation to ensure that important decisions on road (selection priorities, road designs, equipment specifications, and road asset management) are well coordinated.
CDR	 CDR is a public institution established through Decree No. 5 dated 31st January 1977. CDR's main responsibilities is to: Coordinate with relevant government agencies and with the relevant government agencies, particularly MoPWT, regarding roads priorities, technical aspects, and project's requirements. Monitor the project. In particular, every six months CDR must submit to the Bank project progress reports summarizing all project aspects and progress achieved in project implementation.
Municipalities	• Municipalities in Baabda Caza are responsible for their municipal area. According to Decree 118/1977, municipalities are responsible for supervising projects' implementation in their municipal territories. In this context they were consulted for this project.
Ministry of Environment (MoE)	 MoE is responsible for planning and monitoring of environmental issues. MoE is in charge of protecting the environment in general, setting regulations and standards, and advising on implementing projects and programs in a sustainable manner. Accordingly, this ESMP must comply with the Lebanese environmental standards and regulations issued by MoE.
Ministry of Agriculture (MoA)	 MoA is responsible for monitoring all activities related to forestry and agriculture. It regulates the introduction of new species in agriculture and livestock, protects, supervises and manages natural resources and provide technical assistance whenever necessary. The REP will not involve the construction of new roads or widening of existing ones (i.e., no tree cutting will occur). However, in the context of maintenance works, if the contractor had to cut native trees for traffic safety issues, the MoA must be consulted. Tree cutting permits are provided by MoA.
Ministry of Energy and Water (MoEW)	 Monitoring the quality and determination of surface and groundwater. Design, study, and implement major water infrastructure installations. Protecting water resources from waste and pollution by taking the necessary measures to prevent pollution.
Traffic Department at the Internal Security Forces	Ensuring public safetyMaintaining regular traffic control

Ministry of Labour (MoL)	 MoL is responsible for all labour and employment issues. Labour inspection is the responsibility of the Department of Labour Inspection, Prevention and Safety (DLIPS) under the Labour Relations Authority of the MoL. DLIPS supervises the implementation of all laws, regulations, decrees and rules pertaining to the terms and conditions of employment, and the protection of workers in the workplace, including the provisions of international labour Conventions ratified. Labour inspectors ensure the supervision of compliance with regulations regarding conditions of employment and protection of workers including occupational safety and health. The works contracts must comply with the national law on labour and the ILO obligations, which have been ratified by Lebanon
-----------------------------	---

Table C Labor Conventions

ILO Convention	Name	Entry into	Ratification	Description	Relevance to Project
Convention		force	Date	Its object and	
ILO no. 29	Convention Concerning Forced or Compulsory Labor	01/05/1932	25/06/1977	purpose are to suppress the use of forced labor in all its forms irrespective of the nature of the work or the sector of activity in which it may be performed. With some exceptions such as military service.	This project should abide by this convention to protect employees from being forced into any type of work activity that they do not want to engage in.
ILO no. 105	Abolition of Forced Labor Convention	17/01/1959	25/06/1977	Aims at the elimination of forced labor and cancels certain forms of forced labor still allowed under the Forced Labor Convention of 1930	This project should comply with the guidelines of this convention in order to protect employees from being forced into any type of work activity without their will.
ILO no. 111	Discrimination (Employment and Occupation) Convention	15/06/1960	25/06/1977	Enable legislation which prohibits all discrimination and exclusion on any basis including of race/color, sex, religion, political opinion, national or social origin in employment.	This project should abide by this convention to ensure a healthy environment between the employees and between the employer and employees in the work place by enforcing equality and respect between them.
ILO no. 122	Employment Policy Convention	09/07/1965	25/06/1977	Aim at ensuring that there is freedom of choice of employment and the fullest possible opportunity for each	This project should comply with the guidelines of this convention to ensure that employees are given the right

				worker to qualify for, and to use his skills and endowments in, a job for which he is well suited, irrespective of race, color, sex, religion, political opinion, national extraction or social origin.	opportunities, based on their qualifications, irrespective of their origin, affiliations.
ILO no. 138	Minimum Age Convention for Admission to Employment and Work	19/06/1976	25/06/1977	It stipulates that States should progressively raise the minimum age to a level consistent with the fullest physical and mental development of young people. It establishes 15 as the minimum age for work in general and 18 as the minimum age for hazardous work.	This project should abide by this convention in order to abolish the employment of children below the specified minimum age.

Table D International treaties and conventions in relation to REP

Date	Convention/Agreement	Status	Relevance to Project
1992	United Nations Framework Convention on Climate Change.	Covered by Law No. 359 dated 11th August 1994.	This project must control activities that release green-house gases such as emissions from machineries used (most of which rely on fuel).
1992	Rio de Janeiro Convention on Biological Diversity.	Covered by Law No. 360 dated 11th August 1994.	This project should abide by this convention to avoid or control activities that may pose a threat on biodiversity at all levels, since improvement of roads sometimes leads, directly or indirectly, to the loss and degradation of natural habitats and biodiversity.

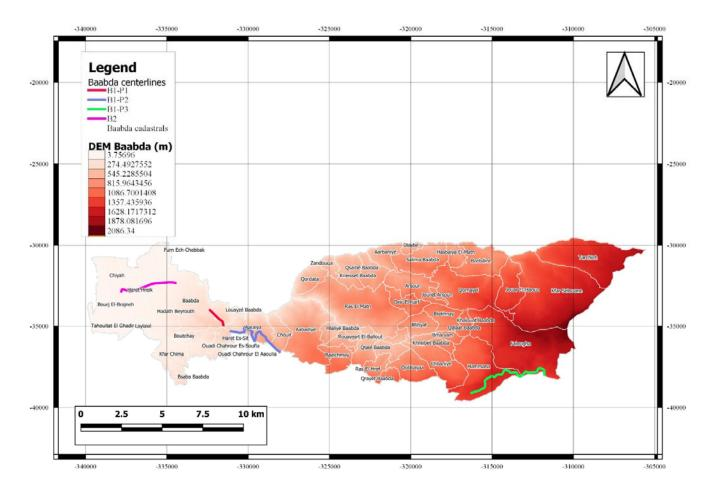
Table E Raw material and items needed for routine maintenance work

Item	Description	Unit
В	Incidental Repair Works	
B1	Clearing and Grubbing	m ²
B2	Repair and adjustment of manholes (replace damaged ones)	Nr
B3	Cleaning of waterways hydraulic structures, drainage pipes and box culverts	m ³
B4	Galvanized Steel Guardrail	lm
B5	Repairing Mortared Masonry wall	m ²
С	Pavement Repair Works	
C1	Shallow Patching works	m ²
C2	Deep Patching works	m ²
C3	Crack sealing	lm
C4	Trench Shallow Patching	lm
C5	Trench Deep Patching	lm

D	Concrete Repair Works	
D1	Cast-in-situ Reinforced concrete, Class 250/20 (B25) for repair of box culverts, headwalls and wing walls, concrete channels and retaining walls (all types and shapes)	m ³
D2	Plain concrete for patching for deteriorated concrete in culverts, channels, walls and safety barriers	m ²
D3	Cast-in-situ Reinforced concrete, Class 250/20 (B25) for channel's cover	lm
Е	Traffic Control Devices and Safety Barriers	
E1	Road Paint Lines width	m ²
E2	Special Road Marking	m ²
E3	Cats eye	Nr
E4	Bituminous speed humps	m ²
E5	Rumble strips	lm
E6	Delineators J4	Nr
E7	Small Signs	m ³
E8	Concrete Single Face New Jersey Barrier free standing. Concrete class 360/20	lm

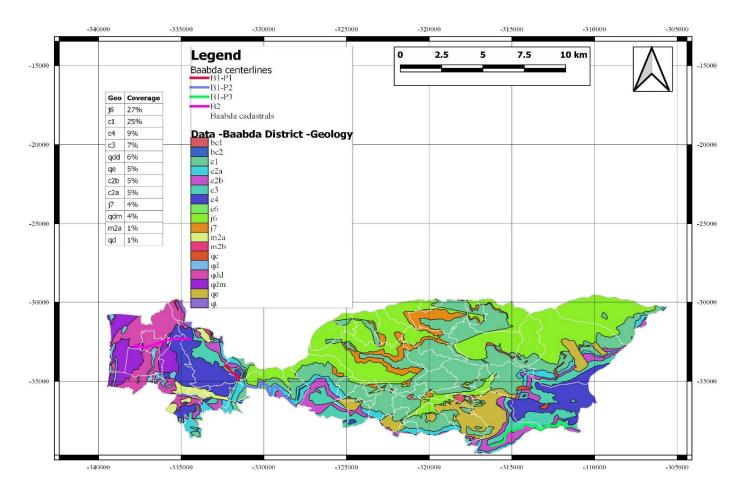
11 Annex 2: Figures and Tables Related to Chapter 4

Figure A Topographic map – Baabda Caza



ESMP Report Baabda Caza

Figure B Geology map of Baabda Caza showing exposed outcrops and % of exposure of each class



ESMP Report Baabda Caza

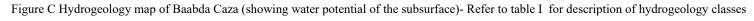
Geology	Name	Description
C1	Chouf Sandstone (Grés de Base), Neocomian- Barremian	Varicolored, cross bedded Sandstone with inter-beds of shale; contains heavy minerals; color depends upon percentage of hematite and presence of volcanic giving purplish color; Sand is sometimes white; contains coal seams and traces of brittle amber. This formation can reach 300 meter in thickness.
	C2a1: Abey Formation, Lower Aptian	Clastic: mixture of clay, sand and calcareous material in varying proportions forming clay, sandy clay, marl, marly limestone etc. The calcareous material may be slightly to moderately indurated. Where marl prevails, its fresh color is bluish, weathering to creamish brown. This formation can reach 125 meter in thickness.
C2a	C2a2: Mdeirej Limestone, Lower Aptian	Karstic, massive marine depositional environment Limestone forming a prominent cliff, which often used as a marker bed. Transition with the Abey Formation consists of three layers of green clay intercalating limestone. This formation is outcropping to the East of the site and it can reach 45 meter in thickness.
C2b	Hammana Formation, Upper Aptian	Marl intercalated with marly Limestone with thick layers of Sand on top; layers of ferro-oolitic limestone sometimes overlie the sand. This formation can reach 20 meter in thickness
C3	Hammana Formation, Albian	Green Marl (containing glauconite) intercalated with thick layers of marly Limestone forming cliffs 3 - 4 m in height; may contain some thin sand layers in the lower part of the formation. This formation can reach 150 meter in thickness.
C4	Sannine Limestone, of Cenemonain age	 (C4); this unit is divided into three subunits: C4a: Dolomitic Limestone, within this formation, geodes of different sizes filled or voided can be recorded. Thickness of this unit is about 300 meters. C4b: Bluish marl and shale containing crystals of quartz, chert nodules and bands form. Thickness of this unit is about 100 meters. C4c: Limestone and dolomitic limestone white to brown in color. Limestone is highly karstified. Thickness of this unit is about 300 meters.
J6	Bikfaya Limestone, Portlandian epoch	Finely crystalline, massive, cliffy Limestone that includes trace to abundant brown chert nodules. This formation is chemically deposited with smooth fresh fracture. The thickness of this unit is ranging from 60 to 65 m and Type section is Bikfaya.
J7	Salima limestone	Composed of Chocolate brown Shale and bluish Marl, in many parts it's intercalated with thick oolitic Limestone bed. The marl weathers to a creamish, ochre color and Crinoids fossil can be recorded in this formation. Thickness varies from zero-few meters to 150 m. Type section is Salima.
Q	Quaternary formation	Quaternary formation belonging to the Quaternary age. This formation can reach a thickness of 100 m and typically consists of sandy beaches, detrital LS, conglomerates, volcanic coastal or alluvial deposits
		Source: Dubertret, (1945

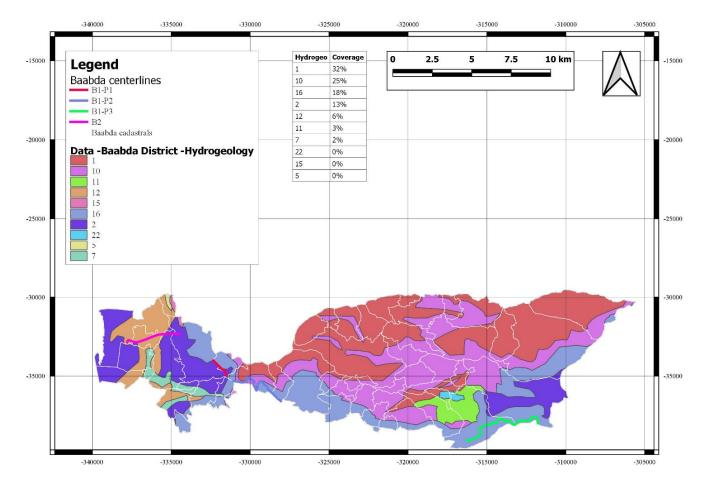
Table F Summary of main geological outcrops exposed at the Baabda Caza

Table G Geological outcrop coverage per representative road within Baabda Caza

Geological outcrop - Road B1-P1	% of geology coverage	
c3	64%	
c4	30%	
c2a	5%	
Geological outcrop - Road B1- P2	% of geology coverage	
c1	46%	
c2a	39%	
c2b	15%	
Geological outcrop - Road B1-P3	% of geology coverage	
c2b	38%	
c3	62%	
Geological outcrop - Road B2	% of geology coverage	
c4	34%	
m2a	6%	
qdd	39%	
qdm	21%	

ESMP Report Baabda Caza





Geology Class	Gro	undwater sheets	Lithology	Age	Flows of the Sources L/sec.	Probable Instantaneous Flows of the Works L/sec.	Transmissivity m²/Sec
1			Massive limestone and dolomitic limestone with interval marls Thickness: >1000 m.	Jurassic Bathonien- Portlandien	<100 100-1000 >1000	>100	Generally, high
2		arstic Formations e And Rich Water Table	Limestone regularly bedding Thickness: 800 à 1000 m.	Cretaceous Cénomanien- Turonien	<100 100-1000 >1000	>100	$10^{-2} \le T \le 1$
5			Reef limestone thickness: 200 to 250 m.	Neogene Miocene	100-1000	<100	Often High
7	TIONS		Coarse conglomerate torrential - marly conglomerates Thickness: 500 to 600 m.	NEOGENE Miocène et Pliocène (faciès continental)	<100 OR DISCHARGES DIFFUSE DISPERSEE	<30	<10-3 Poor or changing
10	FORMATIONS	Local or Discontinuous Water Table	Sandstone Thickness : 150 à 250 m.	Cretaceous Grès De Base	<10	<10	$10^{-5} \le T \le 10^{-4}$ Poor with weak
11	POROUS		Detachments gravel slopes and mud flows. Thickness: variable	Quaternary	_	<10	Poor with weak
12	IN Pe		Red soils Thickness: variable	Quaternary	Diffuse Discharge	<10	Poor with weak
16	Areas Generally Without Water Table or		Alternations of clay-sandy, limestone beds and marl Thickness: 300 to 400 m.	Cretaceous Aptien_Albien	<5 (Sources intermittent)	<5	Weak with very weak
22		ery Local Water Table	Basalt of variable thickness	Cretaceous Inf. Miocene Pliocene Quaternary	_	Very weak	Very weak

Table H Summary of hydrogeological classes exposed for all Baabda roads (legend of hydrogeological map)

Table I Hydrogeologica	l classes coverage (%)	per each representative roa	d in Baabda Caza
ruore r rigarogeorogiea	1 elabbeb ee (70)	per each representative roa	a m Daaoaa cala

Hydrogeology classes - Road B1-P1	coverage (%)
2	72%
16	28%
Hydrogeology classes-Road B1-P2	coverage (%)
1	7%
10	51%
16	42%
Hydrogeology classes – Road B1-P3	coverage (%)
16	100%
Hydrogeology classes – Road B2	coverage (%)
2	28%
12	72%

Figure D Distribution of air pollutant Nitrogen Dioxide (NO2) in the troposphere above the Lebanese border average from year 2018 up to September 2023 (data retained from Sentinel-5 precursor/TROPOMI Level 2 Product

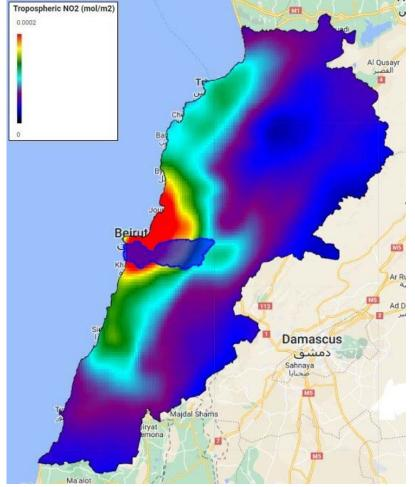


Table J Main LULC	encountered along	the roads in	Baabda Caza
Table J Main LULC	cheountereu along	z inc roads m	Daabua Caza

LULC analysis	Field observations
Low density pine forests	Umbrella pine stands on sandstone
	Clear umbrella pine forests with poor understory
Outcrops	Bare rocks in garrigue
Low density oak forests	Kermes oak low-density patches
Shrubland with scattered trees	Open garrigue vegetation
Grassland of medium density	Degraded grasslands
	Grasslands used for agriculture and forage (croplands)
Mixed low density forests	Oak-pine stands
	Umbrella pine intermixing with oak trees and
	residential buildings
Medium density urban fabrics	Urbanized areas along the roads

Figure E Encountered habitats along assessed roads in Baabda Caza Human settlements bordering Road B1 Low-d



Umbrella Pine trees and olive groves along Road B1



Residential buildings along Road B2



Low-density mixed forests along Road B1



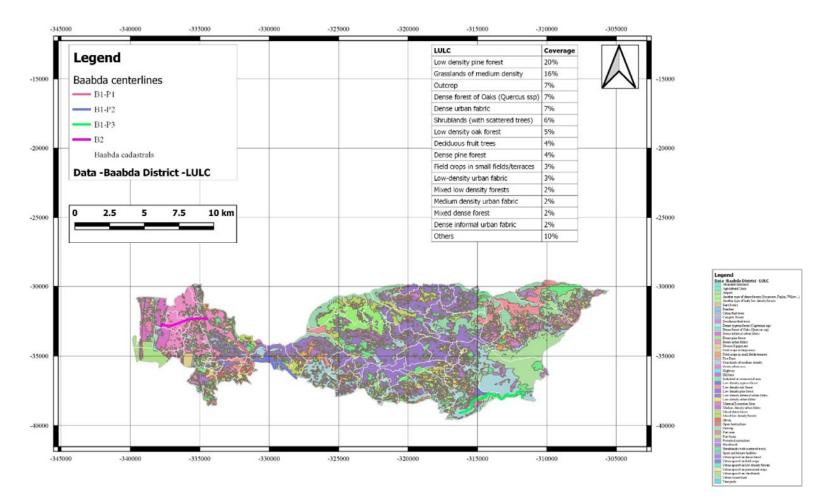
Umbrella pine trees along Road B1



Residential buildings along Road B2



Figure F LULC of Baabda Caza

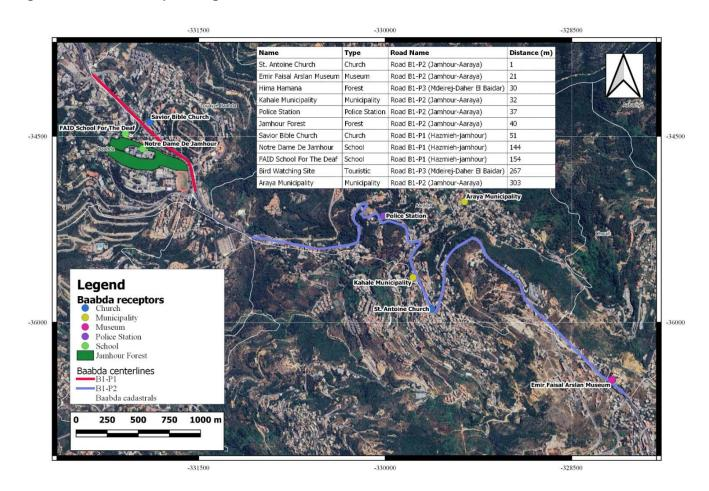


LULC of B1P1	% LULC
Highway	22%
Medium density urban fabric	21%
Shrublands (with scattered trees)	21%
Low density pine forest	9%
Sport and leisure facilities	6%
Grasslands of medium density	5%
Diverse Equipment	4%
Industrial or commercial area	4%
Urban vacant land	4%
Urban sprawl on low density forests	2%
Low-density urban fabric	2%
Low density oak forest	2%
LULC for B1P2	% LULC
Low density pine forest	36%
Low-density urban fabric	19%
Mixed low density forests	11%
Low density oak forest	10%
Grasslands of medium density	8%
Shrublands (with scattered trees)	4%
Medium density urban fabric	4%
Diverse Equipment	4%
Urban vacant land	1%
Another type of leafy low density forests	1%
Olives	1%
LULC for B1P3	% LULC
Grasslands of medium density	87%
Outcrop	5%
Shrublands (with scattered trees)	3%
Dense cypress forest (Cupressus ssp)	2%
Low-density urban fabric	2%
Shrublands	1%
Field crops in small fields/terraces	1%
LULC for B2	%LULC
Dense urban fabric	69%

Table K Distribution of LULC over the length of	Baabda primary roads with a 50	m fixed buffer from the road centerline ((% of LULC distribution per road)

Grasslands of medium density	16%
Dense informal urban fabric	3%
Medium density urban fabric	3%
Field crops in small fields/terraces	2%
Urban vacant land	2%
Shrublands (with scattered trees)	2%
Sport and leisure facilities	1%
Highway	1%
Industrial or commercial area	1%

Figure G Main sensitive receptors along B1P1 and B1P2



ESMP Report Baabda Caza

Figure H Main sensitive receptors along B1P3



12 Annex 3: Impact Methodology Assessment

The assessment followed the Lebanese MoE grading methodology stated in Decision No 261/1, dated 2015. The impact grading methodology is explained in this section.

This approach was adopted in order to address the several sources of impacts from the project's activities. The stages of the evaluation process are the following:

- Identification of project-related activities (sources) and environmental aspects.
- Identification of potential impacts to the environment (physical, biological, human, cultural).
- Evaluation and assessment of the related unmitigated impact significance.

Impacts are first classified as shown in the table below:

Matrix	Classification	Criteria
	P (Positive)	The proposed activity offers benefits for the overall project
Ν	N (Negative)	Impacts having minimal to major negative influence
(Nature)	D (Direct)	Impact arising directly from the project activities
	I (Indirect)	Impacts arising from activities not directly related to the project development
	L (Low)	High potential to mitigate negative impacts on the physical, biological or human environment to the level of insignificant effects. Disturbance of degraded areas with little conservation value. Minor changes in species occurrence or variety. Simple mitigation measures may be needed to minimize impacts
M (Magnitude)	M (Moderate)	Medium range (beyond site boundary but restricted to local area). Medium-term (reversible over time, duration of operational phase). Potential to mitigate negative impacts on physical, biological or human environment. However, the implementation of mitigation measures may still not prevent some negative effects. Destruction/Disturbance of areas with potential conservation value. Complete changes in species occurrence or variety. Mitigation measures will help minimize impacts
	H (High)	Disturbance to areas of high conservation value. Destruction of rare or endangered species. Mitigation is required. Largely irreversible impacts on the physical, biological or human environment. Has a massive impact on the surrounding livelihood. Potentially irreparable damage to a site of social and/or cultural importance
E	L (Local)	Limited to the project area Locally occurring impact within the locality of the proposed project
(Extent)	G (Global)	Extend beyond the local area National impact affecting resources on a national scale
Т	S (Short-term)	Activities and their related impacts are characterized by a short duration of effect
(Timing) M Activities and their related impacts are characterized duration of effect		Activities and their related impacts are characterized by a medium duration of effect

Table L Classification of impacts

Matrix	Classification	Criteria
	L (Long-term)	Activities and their related impacts are characterized by a long duration of effect
D	C (Construction)	Impacts arise during the construction phase of the proposed project
(Duration)	O (Operation)	Impacts arise during the operational phase of the project
R	R (Reversible)	Impacts may be reversible, or able to be rehabilitated upon the decommissioning of the proposed project
(Reversibility)	I (Irreversible)	Impacts may not be reversible, or able to be rehabilitated upon the decommissioning of the proposed project
L	L (Low)	The classified impact is unlikely to occur under normal operating conditions
(Likelihood of	M (Medium)	The classified impact may possibly occur
occurrence)	H (High)	The classified impact is unlikely to occur under normal operating conditions
	L (Low)	Results in no substantial adverse change to existing environmental conditions
S (Significance)	M (Medium)	Substantial adverse change to existing environmental conditions Can be mitigated to less-than-significant levels by implementation of proposed potentially feasible mitigation measures or by the selection of an environmentally superior project alternative
	H (High)	Substantial adverse change to existing environmental conditions Cannot be fully mitigated by implementation of all feasible mitigation measures

The environmental significance matrix adopted is based on the well-known "weighted scoring" or "weighing and scoring" method used as a tool in various decision analysis applications. In this method, the following steps takes place:

Attributes relevant to the project are chosen

Weights or numerical values are assigned to each attribute depending on its importance (values should be based on objective data or expert opinion to exclude subjectivity during the process).

Scores are allocated to each option to reflect its status with respect to each attribute

The final result is a single weighted score for each option, which is used to quantify its overall performance/significance. As such, the adopted matrix is designed to allow subjective conclusions to be numerically recorded or quantified, therefore providing at the same time an impact evaluation and quantitative record to revert to in the future:

1001010101	Magnitude x Extent x Duration								
	1	2	3	4	5	6	7	8	9
	2	4	6	8	10	12	14	16	18
	3	6	9	12	15	18	21	24	27
hood	4	8	12	16	20	24	28	32	36
kelih eque	5	10	15	20	25	30	35	40	45
Lik x Fre	6	12	18	24	30	36	42	48	54

Table M Significance Impact Matrix

Yellow: Negligible / Green: Low significance / Blue: Medium significance / Red: High significance

13 Annex 4: Code of Conduct

Individual CoC in Arabic

مدونة سلوك - Code of Conduct

مشروع الطرقات والعمالة – Roads & Employment Project المعوّل من قبل البنك الدولي (القرض رقم ٢٠٥٥ – لبنان)، بإدارة وتنفيذ مجلس الانماء والإعمار لمسالح وزارة الأشغال العامة والنقل

تعتبر مدونة السلوك هذه وثيقة ضرورية لحماية جميع العاملين في مشروع الطرقات والعمالة من جميع مظاهر العنف القائم على أسس اجتماعية، التثمر، سوء المعاملة، التحرش والاعتداء والاستغلال الجنسي وأي سلوك اجتماعي أخر يخلّ بحقوق الانسان، المجتمع المحلي والآداب العامة، بما في ذلك المعايير التالية:

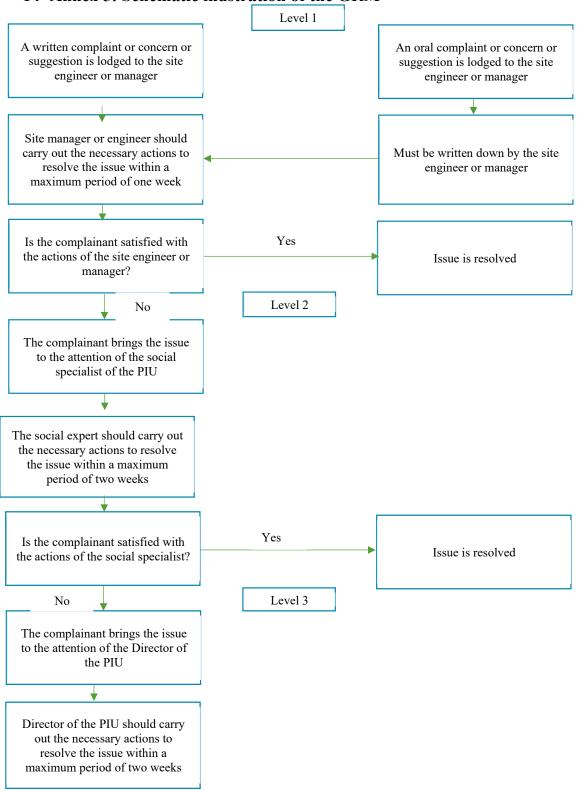
 ١- التزام الاحترام ١- التزام الاحترام موة 	 الالتزام بمعاملة النساء والرجال والثباب باحترام بغض النظر عن انتمائهم الديني، العرقي، الطائفي، اللغوي، التوجه السياسي، الاعاقة، الجنسية، الجندرة، الخ. احترام موقع العمل وادوات العمل المشتركة: نظافة المكان، عدم التعدي على الممتلكات العامة المجاورة للأعمال، الخ.
مبنيَّ على • العنف الجن • العنف الجن • العنف العاد • العنف الاقت • العنف الاقت	 العنف القائم على الذوع الاجتماعي: أيّ فعل مؤذٍ يُرتكب ضدَّ إرادة الشخص. و هو مبنيٌّ على الفروق بين الذكور والإنك التي يُعزى وجودها لأسباب اجتماعية. العنف الجنسي: الاغتصاب، الاعتداء الجنسي، التحرش الجنس، الخ. العنف الجسدي: الضرب، الصفع، الضرب المتكرر أو باستعمال أداة، الخ. العنف العاطفي: الاستغلال النفسي، والابتزاز، الخ. العنف الاقتصادي: الحرمان من الموارد، الحصول على أدوات العمل، عدم الانتزام بالأجر المتفق عليه، الخ.
۲- التحرش الاعتداء الجنس عبارات ذات د والاعتداء الجنب القيام بحركات	الالتزام بالتصدي لأي شكل من أشكال التحرش أو التمييز أو التخويف أو الاستغلال أو الاعتداء الجنسى بما في ذلك التعليقات المهينة المتعلقة بالميل الجنسي، القدح بالقاب أو عبارات ذات دلالات جنسية، التحديق بطريقة ذات إيحاء جنسي، اللمس غير مرغوب فيه، القيام بحركات جنسية غير لائقة، تبادل الحكايات أو النكات الجنسية، توجيه رسائل ذات إيحاء جنسي بأي شكل من الأشكال، محاولة الاعتداء الجنسي أو ارتكابه، بما في ذلك الاغتصاب.

أنا الموقع أدناه، أقر بأني قرأت وتُلِيَ عَلَيَّ وفهمت وتلقيت الشرح والتدريب والمعلومات الكافية عن مدونة السلوك التابعة لمشروع الطرقات والعمالة. وأوافق على الامتثال للمعايير الواردة فيها وأعرف أن أي إجراء يتعارض مع مدونة السلوك هذه قد يؤدي إلى اتخاذ إجراء تأديبي وقد يؤثر على استمرارية عملي ضمن مشروع الطرقات والعمالة.

أسم وامضاء المشرف على الاعمال (من قبل الاستشاري)	أسم وامضاء مسؤول الموقع (من قبل المتعهد)	أسم وامضاء العامل
التاريخ:	التاريخ:	التاريخ:

العامل يجبد القراءة، وقد دوّن اسمه وإمضاءه

العامل لا يجدد القراءة، وقد تُلَيْت عليه مدونة السلوك وتمّ الامضاء نيابةً عنه من قبل الأخصاني الاجتماعي



14 Annex 5: Schematic illustration of the GRM

15 Annex 6: Complaint Register Form

Table N ComplaintName(optional),phone andaddress ofComplainant	Date of the complaint	Complaint issue and action taken	Corrective Action	Name of employer/ representative notified of complaint	Type of Complaint	Date of close out
						[

Table N Complaints Registration From

16 Annex 7: Plans and Procedures during Maintenance Activities

Pollution Prevention Plan

The Contractor shall prepare and abide by a Pollution Prevention Plan to ensure that pollution to air, water or land is prevented or, where this is not possible, reduced and mitigated as far as practicable during the construction phase. The Pollution Prevention Plan will be developed for managing:

- liquid effluents
- air emissions
- noise and vibration
- fuel, oil, and chemical storage and handling
- hazardous, non-hazardous, and household waste handling, storage and final disposal
- vehicle and equipment selection and maintenance

Effluent Management Provisions

- No effluent shall be discharged under any condition neither into water courses or bodies including surface water bodies nor to ground surface or infiltrated into subsoils
- Install mobile porta-cabins and connect the generated wastewater from workers to the existing sewage network or to polyethylene tank
- Empty the tank in the sewer network or into nearby operational wastewater treatment plants either by municipality-owned or contracted wastewater tankers

Rainwater run-off Management Provisions

- Install temporary structures to prevent runoff from reaching nearby water bodies
- Remove base coarse and sand from active maintenance sites to prevent the transfer of suspended solids in rainwater
- All platforms where generators or hydrocarbon storage tanks are installed have an impervious layer
- Restrict excavation activities during periods of intense rainfall

Atmospheric Emissions and Dust Management Provisions

- Exercise care to minimize emissions of dust from its activities, including traffic, at work sites, in residential areas and on access roads.
- Stop dust generating activities during windy weather especially in residential areas
- Where it is deemed that dust is impacting or may have an impact on human, plant or animal receptors or where dust may cause sedimentation of watercourses/water bodies or unacceptable levels of soil loss, water shall be applied to the area creating the dust
- Control vehicle speeds to reduce traffic-induced dust dispersion and resuspension by setting and enforcing speed limits
- Post speed limit signs in sensitive areas
- Ensuring trucks hauling sand, dirt or other loose materials are covered (sheeting trucks)
- Cover dusty stockpiles
- Suspending topsoil stripping and replacement during strong winds
- Using a dust collection system for bulk materials unloading
- Ensure proper handling and storage of materials thus minimizing the areas of stockpiled materials
- When storage, transport and handling of bulk materials is made in the open air and exposed to the wind, necessary dust abatement measures shall be implemented
- Regular maintenance of construction machinery, equipment and vehicles **Spill Prevention and Management**

- Spill clean-up procedure to reduce the risks of accidental leakages
- Carry out all re-fuelling in designated areas with impervious surfaces and guarantee no fuel spills
- A spill collection tank must be installed under generators and specific equipment
- All chemicals shall be stored in dedicated areas on a paved or sealed floor and in tightly closed containers and be protected from adverse weather conditions
- Used oil or chemical must be stored in an appropriate area until it is collected and disposed in licensed sites
- Use of secondary containment basins for long term storage of lubricants and fuels
- Ensure that the plan is present at the construction site and that oil spill response kits are available
- Ensure proper housekeeping conditions are maintained at the oil/chemical storage areas
- Train all workers to implement this plan in case of accidental spillage

Waste Management Plan

This plan shall be developed and implemented by the Contractor to manage the generated waste effectively. The plan shall include the following components:

- •Establish and maintain a waste register which is at the disposal of the Engineer. This register will record all waste management operations: production, collection, transport and disposal. Waste shall be categorized according to the following definitions:
- •Non-hazardous solid waste generated at maintenance sites and offices includes excess fill materials from grading and excavation activities, scrap wood and metals, and small concrete spills. Other non-hazardous solid wastes include office and kitchen wastes.
- •Hazardous solid waste includes contaminated soils, oily rags, used oil filters, used oil, as well as spill cleanup materials from oil and fuel spills
- •Waste shall be collected from each maintenance sites and from offices at the same rate that it is produced
- •All the waste materials generated at work sites and offices shall be segregated into domestic (organic/ paper and cardboard/ metals, glass and plastics) and hazardous waste and disposed into the color-coded containers (one for the disposal of organic waste, one for paper and cardboard and one for aluminium, glass and plastics)
- •The domestic waste containers shall be emptied 2 to 3 times per week by the municipality to maintain maintenance sites sanitation
- Segregated recyclables shall be sent to recycling facilities in the area where possible
- •Reuse of excavation materials generated during cutting and filling activities whenever possible and disposal of remaining material in controlled disposal site to be identified by the contractor in coordination with the relevant municipality
- Approval letters shall be obtained from the concerned municipalities for domestic and construction waste disposal
- Reuse or recycle the generated waste whenever possible
- Train workers on waste reduction procedures
- Provide workers with nearby sanitation facilities and inform them about their location
- •The work zone shall be cleaned on a daily basis. Construction leftovers that are external to the working zone shall be removed regularly. Site housekeeping must be maintained

Hazardous Materials Management Plan

A Hazardous Materials Management Plan will be developed for hazardous materials that pose a potential risk to human health or the environment and include cleaning chemicals, solvents and fuels. The plan shall include the following:

• Fuel and hazardous chemicals/materials shall be stored in designated areas, except for quantities generated or required for the daily construction activities.

- All fuel and hazardous chemical storage facilities shall be located on flat or gently sloping ground and shall be contained within a bund designed to contain at least 110% of the total capacity of the storage containers plus 10% of the aggregate tank volume within the containment area or as otherwise specified by regulatory requirements. The bund walls and floor shall be constructed of concrete or other suitably impermeable material. The filling connection must be within the bund. No drain valves or other connections through the bund walls shall be permitted. Tanks shall be fitted with a gauge to allow the fill level to be monitored during refilling and preferably with a high-level alarm.
- Hydrocarbons, lubricants, paints, solvents and batteries are transported in drums to suitable waste management facilities, if available

Emergency Preparedness and Response Plan

An Emergency Preparedness and Response Plan (EPRP) will be developed so that the Contractor is prepared to respond to accidental and emergency situations in a manner that prevents and mitigates harm to people and the environment. The EPRP needs to be discussed and disclosed to service providers and local affected communities prior to construction. The EPRP shall cover the following emergency situations as a minimum/;

- Medical emergency
- Fire or explosion;
- Hazardous Material Spill or Release;
- The EPRP will identify
- Accidents and emergency situations and the communities and individuals that may potentially be impacted
- Response procedures, provision of equipment and resources, designation of responsibilities, communication systems and channels and periodic response training The Project will need to ensure that the Contractor shall
- Maintain fit-for-purpose Emergency Response Capability, which shall be clearly documented
- Make contingency arrangements for calling a Doctor and transporting injured persons to hospital. The telephone numbers of the emergency services and the name, address and telephone number of the Doctor and the nearest hospital shall be prominently displayed in the Contractor's office.
- Ensure that all personnel are informed and aware of how to react in an emergency situation, and responsibilities are defined. Information and awareness training shall be documented, and available on all Project Areas
- Organize and document emergency simulation exercises within 3 months of the physical start of the works, and subsequently once every 12 months

Traffic Management Plan

A Traffic Management Plan (TMP) will need to be developed by the main contractor. The TMP shall be a starting point for further discussion between the main contractor, local authorities and road agencies. The plan will include preventative measures to manage the risks from potential increases in traffic from construction activities including transportation of material and workers to and from the maintenance activity sites. In addition, it will include measures to protect workers and manage the risks from civilian traffic within close proximity to maintenance activities especially within residential areas. The TMP will be refined and updated as access routes are confirmed and the timing and type of abnormal loads become known. The TMP shall include the following:

- Proposed program of works;
- Details of key stakeholders;
- Details regarding the proposed method of construction;
- Proposed Temporary Traffic Control/ Management Plans (TTCP/ TMP);
- Various traffic diversion plan layouts for various type of activities;
- Diversion signs;
- Regulatory signs;

- Informative signs;
- Analysis of impacted roads;
- Risk Assessment;
- Proposed working hours; and
- Protection of Work Zones and road users including pedestrians;

The TMP shall be approved by the Consultant prior the execution of work.

A special TMP shall be prepared regarding works on Highways. Noting that Works on Highways shall be minimized during Peak- Hours and maximized during off-peak hours, 7 days a week.

Public Health and Safety Plan

An effective Public Health and Safety Plan for construction shall include at least the following components:

- Secure the site and restrict access to it
- Prohibit unattended/unauthorized public access
- No children are allowed to be present on the work site, reminding workers and community members of this in all related communications
- Install barriers with warning lights at night around excavations, material dumps or other obstructions at the maintenance sites
- Install warning signs for drilling and maintenance at the external part of the site and at a distance of 100 meters
- Inform residents and place proper safety and diversion signs at sensitive areas within the project area (i.e. near schools, shops hospitals and agriculture areas)
- Install pedestrian and vehicular passages near residential areas
- Accidental oil spillage shall be well controlled
- Make sure at least three sets of first aid kits are present on the construction site.
- Access to hospitals should not be impeded at any time
- Properly manage trucks and heavy machinery entering and exiting the construction site.
- Training of heavy machinery drivers about road safety
- Equip Project drivers with telephones for contacting the emergency services to enact the EPRP if necessary in case of emergency.
- Keep stakeholders informed of maintenance schedule and abide by assigned timing
- Manage the grievance mechanism through which community members can make complaints about project activities
- The community health and safety plan shall cross reference with other relevant management plans such as the TMP and EPRP. Local health care and emergency services shall be consulted in the development of the plan.

Occupational Health and Safety (OHS) Plan

In addition, the Contractor shall ensure the workers' health and safety against possible accidents and injuries from the various maintenance activities. The plan shall include the following:

- Hazard Identification and assessment including (Physical injuries from: Traffic accidents, Falling from moving vehicles, Loss of stability and overturning of equipment, Falling from height, Hit by construction materials, Slips, trips and falls, Electrical incidents, Burns from hot works, Health problems due to: Fumes and dust, Noise and vibration, Excessive manual handling, Disease outbreaks, Asphyxiation in confined spaces and Fire)
- OHS protection measures for the identified hazards
- OHS protection measures for Unexploded Explosive Ordnance
- Prevention and precaution measures for COVID-19
- Identify the mandatory personal protective equipment (PPE) to be used including hard hats, safety boots, reflective vest as well as specific PPEs

- Identify and manage dangerous substances planned to be used on the project area
- Work Permit System for Confined Space Entry, Hot Works, Excavation, Lifting, Working at Height, Handling of Hazardous Materials, and Electrical works
- Safe Work Method Statements
- Hazard communication
- Emergency and Evacuation procedures
- Accident and incident reporting and investigation

The Contractor shall implement mitigation measures as per the Occupational Health and Safety Plan. Measures include but not limited to:

- Personnel and visitors to maintenance activity areas shall be equipped with a safety helmet, safety shoes and a reflective jacket as a minimum.
- Adequate quantities of PPE shall be available on the project areas and stored properly
- Personnel shall be trained on how to use and care for PPE
- Conduct training and awareness meetings including correct use of PPE, health and safety procedures, and handling hazardous material containers and related wastes
- Ensure refreshing training session on occupational health and safety measures is conducted on a monthly basis
- Ensure that supervision, directly in charge of construction activities, fully brief and discuss with Personnel HS Tool Box Talks at the start of each work day and prior to commencing new activities. These talks shall be conducted in a language understood by the workforce. A checklist shall be utilised for this purpose. At a minimum it shall include the following: Nature of the job, associated hazards, safe working methods to be adopted and requirements of the Permit to Work
- Ensure a minimum of first-aid provisions on any work site, including: suitably stocked first-aid kits; a person, respectively an adequate number of staff appointed and trained to take charge of first-aid arrangements and ensure that staff and workers are informed about first-aid arrangements
- Equip the project area with a communication system exclusively for the purposes of communication with the first aid services. Information on how to communicate with the first aid services shall be clearly indicated near the communications equipment
- Collaborate with local health authorities and make arrangement with an appropriate number of local doctors, and/or nurses, hospitals and ambulance services to ensure that medical staff, first aid facilities, and ambulance service are available within the project area
- Measures as per national guidelines published by WHO and Ministry of Public Health regarding COVID-19 prevention and quarantine procedures
- Workplace inspections

Chance Finds Procedure

The chance find procedure is a project-specific procedure that identify actions necessary if previously unknown heritage resources, particularly archaeological resources, are unexpectedly encountered during project construction phase. A Chance Find Procedure will set out how chance finds associated with the project will be managed and will include the following requirements:

- Notify relevant authorities (Directorate of General of Antiquities) of found objects or sites
- Fence the area of finds or sites to avoid further disturbance
- Conduct an assessment of found objects or sites by cultural heritage experts in order to identify and implement actions consistent with the requirements of ESS8 and national legislation
- Train project personnel and project workers on chance find procedures

17 Annex 8: Public Consultation

Consulted NGOs

Municipalities and NGOs were consulted at this phase of the project.

Consulted NGOs were targeted according to their position in Lebanon. They consist of two levels as follows:

- a) Local NGOs: they are specific to each Caza. Their mission is to address different concerns and issues among the local society including social, economic, gender equality, environment, poverty, women empowerment, etc. The name of the invited NGOs and their field of activity are presented in the table below. Those local NGOs may play a role of advocates to reduce projects' social and environmental risks. Out of the invited local NGOs, only YASA attended the meeting.
- b) International NGOs: they are covering the whole country and their consultation will be applied to all the ESMPs of the REP. They provide relief and developmental aid to many developing countries. They support the society in responding to crises and helps people whose lives and livelihoods are shattered by conflict and disaster to survive, recover and gain control of their future. When the crisis in Syria erupted in early 2011, numerous International NGOs responded to the humanitarian crisis and worked directly with the Syrian in Lebanon by providing aid and responding to their critical situation.

This ESMP consulted International NGOs (Anera, Acted, and DRC) to inform them about the Project, disseminate it, ask them to circulate its impacts and activities among Syrian and tell them that they can inquire about additional information and/or submit a complaint (if any) by contacting the Grievance Redress Mechanism (GRM) Unit on 01980096 ext:317 or send an Email to rep.grm@cdr.gov.lb or register by hand an official letter at the CDR.

Syrian individuals in Baabda Caza were contacted through the International NGOs to seek their feedback about the Project. Accordingly, this ESMP did not receive any concern about the Project.

Organization	Activities
Mountada Sayidet el Metn el Aala	Women Empowerment and Livelihoods
YASA	YASA a Non-Governmental Organization that seeks through its efforts to create a greater level of safety awareness and commitment from all people in order to reduce the global burden of unintentional injuries. It supports strategies to improve international cooperation for safety promotion and injury prevention. The organization launched from Lebanon in 2002 the Middle East Campaign for Accident Prevention (MECAP) which was successful in building effective partnerships with many public and private agencies in the region, especially with media and educational institutions.
Rotary Club-Baabda	Rotaract club of Baabda is part of the Rotary international, which serves their community through professional, community, and international services. Rotaract is a Rotary-sponsored service club for young men and women ages 18 to 30. Through the Rotaract program, young adults not only augment their knowledge and skills, but they also address the physical and social needs of their communities while promoting international understanding and peace through a framework of friendship and service.

Table O Consulted Local NGOs and their Activities

Table P Consulted International NGOs and their Activities

NGO Name	Intervention Sector(s)
ANERA Lebanon	Children & Youth
	• Development
	• Education
	Relief Services
	Water sanitation and hygiene

ACTED	 Development Infrastructure & Services Rehabilitation Labor & Livelihoods Shelter Water sanitation and hygiene
Danish Refugee Council (DRC)	 Direct Assistance Protection Shelter Community Empowerment and Livelihoods

Photos: Baabda Caza- Public participation meeting

Public Participation meeting (August 24 2023)



Public participation meeting (September 4)



Invitation letters:

TIVÈL Consultancy Cell. : +961-76 788843 1ª floor-Ghaleb Center-Slayeb Zgharta, Lebanon Registry No. 3017068



الموضوع: دعوة لحضور إجتماع مشاركة عامة حول مشروع "الطرق والعمالة"

تحية طيبة وبعد،

بما أن مجلس الإنماء والإعمار يقوم بتمويل من البنك الدولي بتنفيذ مشروع "الطرق والعمالة" لتأهيل وصيانة طرق في جميع المحافظات اللبنانية، بإستثناء محافظة بيروت؛

ولما كانت شركة دار الهندسة نزيه طالب وشركاه قد تكلفت من قبل مجلس الإنماء والإعمار للقيام بالدر اسات الهندسية والبيئية المتعلقة بالمشروع والتي بدور ها كلفت شركة TIVÈL للإستشار ات البيئية بإعداد خطة إدارة بينية وإجتماعية للمشروع المذكور ؟

وحيث أنه من الضروري عقد اجتماعات تشاورية مع الجهات المعنية والعامة بشؤون البيئة والأمور الإجتماعية ذات الصلة بمشاريع الطرق والإستماع إلى آرائهم؛

وبما أن المشروع يهدف للقيام بأعمال صيانة دورية لطرق دولية ورئيسية وثانوية في قضاء بعبدا؛

اذلك،

ندعوكم لحضور إجتماع مشاركة للعامة في تمام الساعة الحادية عشر صباحاً من يوم الخميس الواقع في ٢٤ آب في مبنى بلدية فرن الشباك ؛ ونتمنى على المواطنين الكرام، إبداء الملاحظات الخطيّة، في حال وجودها، حول المشروع المذكور ، وإرسالها إلى شركة دار الهندسة نزيه طالب وشركاه بواسطة البريد الإلكتروني التالي elie.imad@daralhandasha.com.

وتفضلوا بقبول فانق الاحترام

مديرة شركة TIVÈL نسرين غزال معوض



TIVĚL Consultancy Cell.: +961-76 788843 1ª floor-Ghaleb Center-Slayeb Zgharta, Lebanon Registry No. 3017068



الموضوع: دعوة لحضور إجتماع مشاركة عامة حول مشروع "الطرق والعمالة"

تحية طيبة وبعد،

يما أن مجلس الإنماء و الإعمار يقوم بتمويل من البنك الدولي بتنفيذ مشروع "الطرق والعمالة" لتأهيل وصيانة طرق في جميع المحافظات اللبناتية، بإستثناء محافظة بيروت؛

ولما كانت شركة دار الهندسة نزيه طالب وشركاه قد نكلفت من قبل مجلس الإنماء والإعمار للقيام بالدر اسات الهندسية والبيئية المتعلقة بالمشروع والتي بدور ها كلَّفت شركة TIVÈL للإستشار ات البيئية بإعداد خطة إدارة بيئية وإجتماعية للمشروع المذكور؛

وحيث أنه من الضروري عقد اجتماعات تساورية مع الجهات المعنية والعامة بسّؤون البيئة والأمور الإجتماعية ذات الصلة بمشاريع الطرق والإستماع إلى آرائهم؛

وبما أن المسروع يهدف للقيام بأعمال صدانة لطرق دولية ورئيسية وتانوية في قضاء بعبدا ؛

ELB.

ندعوكم لحضور إجتماع مشاركة للعامة في تمام الساعة التانية عشرة ظهراً من يوم الإنتين الواقع في ٤ أيلول في ميني بلدية الحدث – سبنيه – حارة البطم؛ ونتمنى على المواطنين الكرام، إبداء الملاحظات الخطيّة، في حال وجودها، حول المشروع المذكور، وإرسالها إلى شركة دار الهندسة نزيه طالب وشركاه بواسطة البريد الإلكتروني التالي <u>Elie.Imad@daralhandasah.com</u>.

وتفضلوا بقبول فائق الاحترام

مديرة شركة TIVEL نسرين غزال معوض TIVEL

Attendance sheets:

	REP Pro	ject – Routine Maintenan
		Baabda Caza
	ES	MP-Public Participation
رقم الهاتف	البريد الإلكتروني	المتصب
03/057222	and the second	م الراب الم الرك
03 279842	1	ن ملرية بزيرين / وفا و معيد
71/33585Y		i lesking wind for a
031463000		as Varte
03-638436	+	Liliphon
21/689 400	and and the second	TO IN INU
03172792F	11 11 11 11 11	المستالا المالية الازمة
05/427444	The said	COR
03/569644	and the second s	(siba i i i i i
02/10/022	ziado yasa. org	YASA
	unsal yasa. on	1 YASA
07/627916 824	Inter ENTER	ndtigast of
0) 6 27.916 22	ANHA & DIMA.	10,002.01

	REP Proj	ject – Routine Maintenance
		Baabda Caza
	ESI	MP-Public Participation قائمة حضور
رقم الهاتف	البريد الإلكتروني	المنصب
KAZANNA		0.1
VALOORY	The state is	شرط لجد في المرت
KATINEN	A STATE AND AND AND	april nd Cu-
	obamad daghom @ gmai	تع الماد المالي العامة الخراب ع مع على -لمرة المربي
3-528536	· cohr .	Ell Fut alen
3 3-19-50		
	A State of the second	
n ng King ang K	The second second	
		and the second

1. المقدة

الجهات السخية بالسائر وع
 أهداف اللذه

4. الجهات المعنية بالمثاروع

الية مراجعة الشكارىGRM.

منصة مثباركة المواطن
 منطقة مشة

مز احل إعداد خطة الإدارة البينية والاجتماعية
 وصف المشروع

الاثار البينية والاجتماعية السلبية المحتملة المشروع
 .0 خطة الإدارة البينية والإجتماعية

دراسة المحيط البيني (الوضع الحالي)
 الأثار البينية والاجتماعية الإلجابية للمقروع

Road and Employment Project (REP) Republic of Lebanon - Council for Development and Reconstruction Dar Al Handasah Nazih Taleb & Partners

PowerPoint Presentation:



•••	معنية بالمشروع
الجهة	الصفة
البنك الدولي	ممؤل المشروع
مجلس الانماء والاعمار	إدارة وتتفيذ
دار الهندسة نزيه طالب وشركاه	استثناري هندسي
TIVÈL	استشارى بينى

نقاط حوار الجلسة

1. مقدمة

تتمتع شبكة الطرق في لبنان بنطاق وتغطية كقنين بشكل عام لكن نسبة كبيرة من تلك الطرق في حالة سينة و هو الأمرالذي يؤدي إلى إعاقة التنمية المحلية والاقتصادية

مشروع الطرق والعمالة

- ينفذ ممضل الإنساء والإصبار مشروع الطرق والممالة في لينان وذلك بالتنسيق مع وزارة الأنتغال العلية. والنفل هير تشويل من البلك العرلي - يشمل المشروع أصبل مسيقة عدة طرق في بلات من كافة الإقصيلية التبنقية.
- يتَسَّلُ المُثَروع أصل منيقة عدة طرق في بلدات من كافة الأنْصَدِية الْبَنْقَدِية يهدف المُثررع في تحسين شيكات الفتل البري حلى امكناد أجزاء مُحِدَّة مختارة من الطرق المصنفة في لَبْنَانِ و لِلى تَطَيَّز الالاصاد من خلال حَدَق فرص العمل.

4. مراحل إعداد خطة الإدارة البينية والإجتماعية

 تحديد الأطر السياسية والأطر القانونية للمشروع
 در اسة مكونات المشروع
 در اسة البيئة المحيطة تقييم الأثار المحتملة للمشروع • مشاركة العامة » تحديد الإجراءت التخفيفية لهذه الاثاروسبل لمراقبتها

2. أهداف اللقاء

تحقيق الشفافية عبر إعلام الرأي المعام بالمشروع لإبداء ملاحظاتهم وذلك وفقاً لسياسة ضمانات البنك الدولي (سياسة تشغيلية رقم 4.01)

عرض لأهم الاثار البينية والاجتماعية والتدابير التخفيفية المرتبطة بتنفيذ المشروع

مناقشة خطة الإدارة البيئية والإجتماعية للمشروع التي تهدف لحماية الصحة البشرية، انسلامة العامة والموارد البينية

ماذا يتضمن المشروع خلال مرحلة التنفيذ؟

1. الصيته العاديه

• تنظيف الطريق .

- تعبنة التشققات وإصلاح العيوب البسيطة الموجودة على سطح الطريق.
 - إصلاح الأكتاف والميول الجانبيه للطريق.
- تنظيف منشك تصريف مياه الأمطار والقيام بالإصلاحات البسيطة اللازمة للمنشات الغرسانية.
 - فحص وصنائة وإصلاح حواجز السلامة.
 - إصلاح أو إستبدال إشارات الطرق ودهان الطريق.
 - الإهتمام بنظافة وتشكيل حدود حرم الطريق.







ماذا يتضمن المشروع خلال مرحلة التنفيذ؟

- الصياته الوقائية والتي تعمل على إطلة العمر الإفتراضي للطريق وتتم به الاعمال التلية تغطية سطح الطريق بطبقات جديدة.
- استبدال الطبقات الأسقلتيه سواة بإعادة رصفها أو باز التها تماماً وإعادة إنشائها تبعاً لمائة الرصف.
 - إعادة إنشاء بعض أجزاء الطريق التي إنهارت طبقة القاعدة تحتها. تركيب عبارات إضافية للصرف.
- إصلاح العبارات الصندوقية (Culvert box) لإزالة الأضرار الناتجه عن السيول.

التدابير التخليلية	لأثار المحتملة على البينة
 إستخدام الإت ذات البعائات منغضة ترجيه مصادر الإنبقات بعيداً عن المسائن المعيطة رش الطرق ويتقادم بلدوله لكافتة الغبار تعطية مركيات نقل المواد الأولية والمخلفات من وإلى موقع المشروع تعطية بدر مع المراجع المواد الأولية والمخلفات من وإلى 	تلوث الهواء
 استخدام حواجز لمنع وصول الترميات الرملية الى قنوات المياد تغطية مواد البناه 	تلوث المياه

7. الآثار البينية والاجتماعية الإيجابية للمشروع

مشاريع الطرق:

- تقلل أو تمنع الغبار، وتحمن التصريف، وتقل العقبات المرورية تحمن مستوياتٌ الملامة على الطرقات وتحد من الحوادث المرورية
 - تحفز الاقتصاد من خلال خلق فرص العمل

وظائف قصيرة للأشغال المدنية

و يبعرد المشروع بلائف أيضاً على الصناعات السطية التي تساند قطاع الإنشاءات (المحلور والنقل والإسسنت) والإقتصادات المحلية بفضل تح شبكت الطرق وزيادة الطلب على السلع والخدمات المطية.

اجتماعية السلبية المحتملة للمشروع خلال مرحلة التنفيذ	
التدايير التخفيفية	الأثار المحتملة على المجتمع
التعليط والتشايل السليبين للتحويلات الىرورية إحمادة تلطن الطريق بشكل تدريجي وضيح علامك سير وانظنة إضاءة في الأماكن الحساسة تشـــان سلامة. النقل Traffic Management Plan	تغير في حركة السير
تطوير خطة للتأكد من إلتز ام المقارلين بالمبادئ التوجيهية للصحة والسلابة المينية (OHS) توفير التحريب على الصحة والسلامة المينية للحال Hazard Communication	(في حال حصول اي . حادث)

التدابير التخفيفية	الأثار المحتملة على البينة
 التلكد من مسيقة المركبة والمحات ومن عدم وجود أي تسرب للوكود توفر المقم في المولى فسطية أي انسكب عرضي على القور تعيين مسؤولين عن السارسات الجيدة في الموقع بما في تلك الملاج السري لأي انسكب عرضي 	تلوث الترية
 تدريب الموظفين على إدارة النفايات إزالة المخلفات الصلبة من الموقع خلال 24 ساعة، والتخلص منها في مكيات قاتونية محددة. 	إنشاء المخلفات الصلبة

 الآثار البينية والاجتماعية السلبية المحتملة للمشروع خلال مرحلة التنفيذ 		9. خطة الإدارة البينية والإجتماعية
التدايير التخفيفية	الأثار المحتملة على المجتمع	الدف الخطة الادارة البينية والاجتماعية : مراقبة المشروع والتلكَّد من مطابقته مع
 تسريع العمل من خلال الوضع والالتزام بأهداف ومقاييس واضحة تقييم الأداه ومتابعة سير العمل إعادة تأميل الطريق بشكل تدريجي 	تلار الحركة التجارية للمؤسسات والمحال القائمة على جانبي الطريق	مين المعايير البيتية والاجتماعية. بعد در اسة الاللي المحتملة للمشروع ،تقوم الدر اسة باقتراح اسليب تخفيفية لهذه الاللي وسهل لمراقبتها.
• Awareness/Training, CoC, Sanctions • آلية مراجعة الشكاوىGRM	Labor induced Sexual Exploitation and Abuse الاستغلال الجنسي والاعتداء الجنسي	خطة الادار 5 البينية و الاجتماعية تتضمن: - مراقبة نوعية المواه - مراقبة نوعية التربة
 حصر الأصل في ساعة محدة ومصرح عنها سائةا الحدين إستخدام الأجهزة والمعاك التي تسبب الضوضاء خصوصاً بالقرب من المنشأت الصلية 	الضوضاء	- مراقبة لن صوة القبواء - مراقبة تصوية التقرع البيرلوجي - مراقبة المصدقة والسلامة العامية - مراقبة المصدقة والسلامة العامية - خطة طواروع في حال محرث اي حائث مقاجي.




10. ألية مراجعة الشكاوىGRM

يمكن للاشخاص المعنيين الاستفسار عن معلومات اضافية أولو تقديم أية شكرى (في حال وجودها) بالتواصل مع وحدة آلية مراجعة الشكارى من الاثنين حتى الوممة بين 90:00 صباحاً (15:00 بعد الظهر، عبر :

- الهاتف: 01980096 مقسم 317
- 2. البريد الالكتروني: GRM.REP@cdr.gov.lb
 3. تسجيل كتاب رسمي لدى مجلس الانماء والاعمار
- د. تشجيل كتب رئسمي تدى مجلس الالماء والاعمار
 د. العنوان: تلة السراي رياض الصلح، بيروت لبنان)

(العلوان: لله السرامي - رياض الصلح، بيروت -




12. أسئلة ومناقشة عامة

يمكنكم إبداء رأيكم عبر التواصل مع شركة TIVÈL مشت:88 838 1961 1964 أوابداء الملاحظات الخطيَّة، في حال وجودها، وإرسائها إلى شركة دار الهندسة تزيه طالب وشركاه بواسطة البريد الإلكتروني التالي elie.imad@daralhandasha.com.

Email sent by a citizen (Rima Masri) from Salima to the Consultant

The citizen has attached photos of two roads in Salima and has requested their inclusion in the project scope: the road leading to Baabdet and Lahoud Highway, as well as the road leading to the Monte Verde Highway.



Road and Employment Project (REP) Republic of Lebanon - Council for Development and Reconstruction Dar Al Handasah Nazih Taleb & Partners

