





THE COUNCIL FOR DEVELOPMENT AND RECONSTRUCTION (CDR)

ENVIRONMENTAL AND SOCIAL SAFEGUARD STUDIES FOR LAKE QARAOUN POLLUTION PREVENTION PROJECT

EXPANSION OF ZAHLE SEWAGE NETWORKS

INITIAL ENVIRONMENTAL EXAMINATION & ENVIRONMENTAL MANAGEMENT PLAN

January 29, 2015

PROJECT INFORMATION

CDR		Document Type: Contract Ref:	Technical Report	
Environmental and Soci Lake Qaraoun Pollution	•	No. of Pages:	159	
Initial Environmental Management Plan, Finc	Examination & Environmo	Version no.:	С	
Document Control				
Revision / Date	Issued by:	Rev	iewed by:	Approved by:
A-for Client Review October 15, 2014	Nayla Abi Habib Anthony Harb Shafic Ghreizi Tarek Mashtoub Marc Beiruty	Mal	nmoud Taleb	Ricardo Khoury
B-for Client Approval December 16, 2014	Nayla Abi Habib Anthony Harb Shafic Ghreizi Tarek Mashtoub Marc Beiruty	Mal	nmoud Taleb	Ricardo Khoury
C-for Distribution January 29, 2015	Nayla Abi Habib Anthony Harb Shafic Ghreizi Tarek Mashtoub Marc Beiruty	Mal	nmoud Taleb	Ricardo Khoury

Disclaimer

This report has been prepared by ELARD, with all reasonable skill, care and diligence within the terms of the contract with the CDR, incorporating our General Terms and Conditions of Business and taking account of the resources devoted to it by agreement with the CDR. The information contained in this report is, to the best of our knowledge, correct at the time of printing. The interpretations and recommendations are based on our experience, using reasonable professional skill and judgment, and based upon the information that was available to us. CDR is the authority to have the ownership of the document.

ELARD Lebanon

Amaret Chalhoub – Zalka Highway 2614 1407 - Fallas Building – 3rd Floor, T : +961 1 888 305 T : +961 1 896 793 F : ext. 146 M: +961 3 910 032



TABLE OF CONTENTS

Table of Contents	ii
List of Tables	v
List of Figures	vi
List of Acronyms	vii
ملخص تتفيذي	viii
Executive Summary	xxvii
1 Introduction	1-1
1.1 General Overview	
1.2 EA Report Objectives	1-1
1.3 The Project Proponents	
1.3.1 The World Bank	
1.3.2 The Council for Development and Reconstruction (CDR)	
1.3.3 The Ministry of Energy and Water (MoEW) and Bekaa Water Establis3	shment (BWE) 1-
1.3.4 The Ministry of Environment (MoE)	
1.3.5 Engineering Consultant	
1.3.6 EA Practitioner	
1.4 Background Information	
1.4.1 Project Location	
1.4.2 Project Need and Objectives	
1.5 EA Report Structure	
2 Legal and Institutional Framework	
2.1 Introduction	
2.2 Institutional Framework Relevant to the Protection of the Environment	ł2-1
2.3 Relevant Lebanese Regulations and Standards	
2.3.1 Overview of the Legal Framework in Lebanon	
2.3.2 Synopsis of the Legislative Framework for Environmental Protection	2-3
2.3.3 EIA Decree and Project Relevance to Environmental Protection Law	w 2-5
2.3.4 Relevant National Environmental Standards	
2.4 International Agreements, Treaties, Guidelines, and Standards	
2.4.1 International Agreements and Treaties	
2.4.2 International Guidelines and Standards	
3 Project Description	
3.1 Project Site	
3.2 Project Components	
3.3 Construction Phase	
3.3.1 Construction Schedule and Main Activities	
3.3.2 Construction Material	

Lake Qar <i>a</i>	oun Pollution Prevention Project - Expansion of Zahle Sewage Networks	CDR
Environm	ental Assessment Report	Contents
3.3.3	Construction Equipment	
3.3.4	Power Supply and Energy Consumption	
3.3.5	Water Supply	
3.3.6	Wastewater Generation during Construction	
3.3.7	Solid Waste Management during Construction	
3.3.8	Manpower, Transportation, and Security	
3.4	Operation Phase	
3.4.1	Power Supply and Energy Efficiency Measures	
3.4.2	Water Supply	3-5
3.4.3	Wastewater Management	3-5
3.4.4	Solid Waste Management	
4 Desc	cription of the Environment	
4.1	Project Boundaries / Definition of the Study Area	
4.2	Physical Environment	
4.2.1	Climate and Meteorology	
4.2.2	Ambient Air Quality	4-5
4.2.3	Noise	
4.2.4	Biological Environment	
4.2.5	Geological Setting	4-10
4.2.6		
5 Envir	onmental Impact Assessment	5-1
5.1	Impact Identification and Assessment Methodology	5-1
5.1.1	Impact Identification	5-1
5.1.2	Environmental Impact Screening and Assessment	5-3
5.1.3	Impact Assessment Criteria	5-3
5.2	Pre-Screening of Potential Environmental Impact and Pathways	5-6
5.3	Sources of Cumulative Impacts	5-8
5.4	Impacts on Ambient Air Quality	5-8
5.4.1	Sources of Potential Impact	5-8
5.4.2	Impacts during the Construction Phase	5-8
5.4.3	Impacts during the Operation Phase	5-11
5.5	Impacts on Ambient Noise Quality	5-11
5.5.1	Sources of Potential Impact	5-11
5.5.2	Impacts during the Construction Phase	5-12
5.5.3	Impacts during the Operation Phase	5-14
5.6	Impacts on Ecology	5-14
5.6.1	Sources of Potential Impacts	5-14
5.6.2	Impacts during the Construction Phase	5-15
5.6.3	Impacts during the Operation phase	5-15
5.7	Impacts on Soil and Groundwater	5-17

Environmental Assessment Report	Contents
5.7.1 Sources of Potential Impact	5-17
5.7.2 Impacts during the Construction Phase	5-18
5.7.3 Impacts during the Operation Phase	
5.8 Impacts on Surface Water	5-22
5.8.1 Impacts during the Construction Phase	5-22
5.8.2 Impacts during the Operation phase	5-23
5.9 Impacts on Socio-Economy	5-25
5.9.1 Sources of Potential Impact	5-25
5.9.2 Impacts during the Construction Phase	5-25
5.9.3 Impacts during the Operation Phase	5-27
5.10 Impacts on Traffic	5-27
5.10.1 Sources of Potential Impact	5-27
5.10.2 Impacts during the Construction Phase	5-27
5.10.3 Impacts during the Operation Phase	5-28
5.11 Impacts on Occupational and Public Health and Safety	5-29
5.11.1 Sources of Potential Impact	5-29
5.11.2 Impacts during the Construction Phase	5-29
5.11.3 Impacts during the Operation Phase	5-30
5.12 Summary of Environmental Impacts before and after Implement Measures	0
6 Environmental management Plan	6-1
6.1 Environmental Mitigation and Monitoring Plan	6-1
6.2 Implementation of the EMP	6-12
6.2.1 Roles and Responsibilities	6-12
6.2.2 Capacity Building Needs	6-13
6.2.3 Environmental Monitoring Plan	6-13
7 Consultation on the EMP/IEE	
8 References	8-1
9 Appendices	1
Appendix A: List of IEE Sturdy Preparers	2
Appendix B: National and International Standards Relevant to the Projec	t 1
Appendix B1: Relevant National Environmental Standards	2
Appendix B2: International Environmental Standards Relevant to the Proje	əct7
Appendix C: Participants List	1

LIST OF TABLES

	Public Administrations Concerned with the Protection of the Environment	
	Summary of Relevant Environmental Legislations	
Table 2-3	Relevant National Environmental Standards	2-7
Table 2-4	Ratified or Signed International Agreements Relevant to the Project	2-7
	Construction Schedule for Sewage Networks	
Table 3-2	List of Equipment and Machinery to be used during Construction	
	Estimated Fuel Quantities	
Table 4-1	Pollution Sources Surrounding the Project Site	4-2
	Description of the Noise Monitoring Locations	
Table 4-3	Summary of Measured Baseline Sound Level	4-9
Table 4-4	Table showing the major hydrogeological units in the study area	4-14
Table 4-5	Project Area Description	4-19
Table 4-6	Project Area Water Supply and Wastewater	4-19
Table 4-7	Project Area Waste Management	4-20
Table 5-1	Impact Identification Matrix for the Construction and Operation Phases	5-2
Table 5-2	Impact Classification	5-3
Table 5-3	Consequence Rating Criteria	5-4
Table 5-4	Likelihood Evaluation Criteria	5-5
Table 5-5	Environmental Impact Assessment Management Matrix	5-5
Table 5-6	Summary of Pre-Screened Potential Environmental & Socio-Economic Impa	cts5-6
Table 5-7	Potential Air Quality Impacts	5-8
Table 5-8	Environmental Impacts of Major Air pollutants from Combustion Sources	5-9
Table 5-9	Potential Impacts on Ambient Noise Level	5-12
Table 5-10	0 Typical Sound Pressure Levels Reported from Construction (BS 5228-1 2009)	5-12
Table 5-1	1 Potential Impacts on Soil and Groundwater	5-17
Table 5-12	2 Potential Impacts on Surface Water	5-22
Table 5-13	3 Potential sources of socio-economy impacts	5-25
Table 5-14	4 Primary sources of traffic	5-27
Table 5-1	5 Potential Impacts on Occupational and Public Health and Safety	5-29
Table 5-1	6 Impact Summary table with No Mitigation Measures in Place	5-31
Table 5-12	7 Impact Summary table after Mitigation Measures were Put in Place	5-33
Table 6-1	Construction Phase Environmental Management Plan	6-2
Table 6-2	Operation Phase Environmental Management Plan	6-10
	EMP Implementation Plan	
Table 6-4	Environmental Monitoring Plan during Construction and Operation	6-14
Table 7-1	Concerns Raised during the Public Consultation Meeting	21

LIST OF FIGURES

Figure 1-1 Project Location General Overview
Figure 2-1 Hierarchy of Legislation in Lebanon
Figure 2-2 Schematic Diagram of the EA Licensing Procedure
Figure 3-1 Project Components
Figure 4-1 Land Use Map in the Project's Area (Source: LNCSR-LMoA, 2002)
Figure 4-2 Minimum and Maximum Temperatures in Houch el Omara Weather Station (Jan
2009- Jan 2012)
Figure 4-3 Average and maximum wind speeds in Tal Amara Weather Station (Jan 2009 -
Jan 2012)
Atlas of Lebanon)4-4
Figure 4-5 Rainfall Map of the Study Area (Source: Plassard, J., 1972)
Figure 4-6 Noise Measurement Locations
Figure 4-7 Ecological Survey General Sites Overview
Figure 4-8 General Geological and Tectonic Map of Lebanon Showing the Study Area
(Adapted from Dubertret 1/200,000 Map. 1945)
Figure 4-10 Map Showing the Most Recent Earthquake in Lebanon (source:
http://earthquake.usgs.gov)4-15 Figure 4-11 Map Showing the Most Recent Earthquake in Lebanon (source:
http://earthquake.usgs.gov)
Figure 4-12 Historical Seismicity of the Region (1990 to Present) (Source:
http://earthquake.usgs.gov)
Figure 4-13 Seismic Hazard Map (Source: http://earthquake.usgs.gov)
Figure 7-1 Photos from the Public Consultation Meeting 19

LIST OF ACRONYMS

BWF	Bekaa Water Establishment
CDR	
• - · ·	Council for Development and Reconstruction
CEMP	Construction Environmental Management Plan
dB	Decibel
EDL	Electricité du liban
EIA	Environmental Impact Assessments
ELARD	Earth Link and Advanced Resources Development
EMP	Environmental Management Plan
EU	European Union
GoL	Government of Lebanon
HSE	Health, Safety and Environment
IEE	Initial Environmental Examination
IFC	International Finance Corporation
LRA	Litani River Authority
MoE	Ministry of Environment
MoEW	Ministry of Energy and Water
MolM	Ministry of Interior and Municipalities
MoPH	Ministry of Public health
MoPWT	Ministry of Public Works and Transport
PM	Particulate Matter
PPE	Personal Protective Equipment
RAP	Resettlement Action Plan
WB	World Bank
WWTP	Wastewater Treatment Plant

ملخص تنفيذي

I. مقدّمة

أعدّت شركة الأرض للتنمية المتطورة للموارد فحصاً بيئيّاً مبدئيا وخطة إدارة بيئية للمكوّن 1 –المجموعة 1 من مشروع الوقاية من تلوّث بحيرة قرعون الذي يهدف لتوسيع شبكة جمع الصرف الصحي في زحلة، من أجل توصيلها بمحطة معالجة المياه المبتذلة في زحلة ("المشروع").

يهدف هذا المشروع لتطبيق بعض مكوّنات خطة العمل التي أعدّتها وزارة البيئة من أجل محاربة التلوّث في بحيرة قرعون. نتيجة لهذه الخطة، قامت الحكومة بتعيين لجنة متابعة تترأّسها المصلحة الوطنية لنهر الليطاني من أجل متابعة تطبيق الخطة. طلبت الحكومة دعماً ماليّاً من البنك الدولي الذي يدعم تطبيق المكوّنات التالية:

- المكوّن 1 تحسين جمع الصرف الصحي المحلّي
- 2. المكوّن 2 زيادة نسبة اعتماد ممارسات المكافحة المتكاملة للأفات
- 3. المكوّن 3 إجراء دراسات تقنية في مجال إدارة النفايات الصلبة وبناء القدرات وإدارة المشاريع

تتناول هذه الدراسة تأثيرات المكون 1 (توسيع شبكة جمع الصرف الصحي لتوصيلها بمحطة معالجة المياه المبتذلة في زحلة والتي كان من المتوقّع أن تبدأ بالعمل في شهر شباط 2015).

يتطلّب هذا المشروع تقديم خطة إدارة بيئية إلى البنك الدولي، وفقاً لسياسته التنفيذية رقم 4.01 حول التقييم البيئي، وتقديم فحص بيئي مبدئي إلى وزارة البيئة، وفقاً للمرسوم رقم 2012/8633. تم إعداد تقرير واحد يشمل خطة إدارة بيئية وفحصاً بيئياً مبدئيا، حيث يتضمّن هذا التقرير أكثر متطلّباتهما صرامةً، وذلك امتثالاً لإطار الإدارة البيئية والاجتماعية المعدّ لهذا المشروع وأيضاً وفقاً للاتفاق مع البنك الدولي ووزارة البيئة. تمّ اعتماد هيكل الفحص البيئي المبدئي والذي يشملهيكل خطة الإدارة البيئية، وتشمل الدراسة متطلبات خطة الإدارة البيئية (مثل الحاجة لمشاورة العامة والإفصاح عن المعلومات لهم).

يهدف الفحص البيئي المبدئي/خطة الإدارة البيئية لتعيين وتقييم التأثيرات التي قد تنتج عن المشروع، إضافة إلى اقتراح إجراءات من أجل التخفيف من حجم التأثيرات السلبية والاستفادة من فوائد التأثيرات الإيجابية بأكبر شكل ممكن.

II. الإطار القانوني والمؤسساتي

يخضع الفحص البيئي المبدئي للقانون اللبناني الأساسي لتحديد الإطار البيئي (قانون حماية البيئة رقم 2002/444) وللمرسوم اللبناني لتقييم الأثر البيئي رقم 8633 الذي نُشِر مؤخراً في الجريدة الرسمية في تاريخ 16 آب 2012.

أجرى التحليل البيئي للبنان ¹تقييماً لنظام تقييم الأثر البيئي المتّبع في لبنان وقارنه مع السياسة التشغيلية للبنك الدولي 4.01 OP حول التقييم البيئي ومع القواعد التنظيمية رقم 11/97 الصادرة عن المفوضية الأوروبية. تبيّن من التقييم أن خاصّيّات نظام تقييم الأثر البيئي اللبناني يتطابق مع معظم سياسات البنك الدولي في مجال التقييم البيئي (السياسة OP 4.01) والقواعد التنظيمية الصادرة عن المفوضية الأوروبية.

تضمّ لائحة أبرز المؤسسات الحكومية التي تلعب دوراً في ترخيص بناء وتشغيل شبكات الصرف الصحي والإشراف عليها: مجلس الإنماء والإعمار، وزارة الطاقة والمياه، مؤسسة مياه البقاع، وزارة الأشغال العامة والنقل، وزارة البيئة. على المستوى االمحلي، تلعب بلديّات زحلة، سعدنايل، قاع الريم، تعلبايا، الفرزل، وحزرتا أيضاً دوراً في ذلك. كما وأنّ المصلحة الوطنية لنهر الليطاني هي الهيئة الحكوميّة المعيّنة لإدارة نهر الليطاني وتترأس لجنة القرعون.

التحليل البيئي للبنان، البنك الدولي، نيسان 2011

تتضمن المعايير والتنظيمات البيئية الأساسية المحدّدة محلّيّاً والتي ترتبط بالمشروع، على سبيل المثال لا الحصر، ما يلي:

- القرار الوزاري رقم 1/52 لسنة 1996، وزارة البيئة، يحدد المعايير الوطنية للجودة البيئية ويحدد القِيَم البيئية الحديّة للهواء والمياه؛
- القرار الوزاري رقم 1/8 لسنة2001، وزارة البيئة، تحديث القرار رقم 1/52؛ وضع "المواصفات والمعايير المتعلقة بملوثات الهواء والنفايات السائلة المتولدة عن المؤسسات المصنفة ومحطات معالجة المياه المبتذلة"؛
- المرسوم رقم 64 لسنة1988، حول الحماية البيئية من النفايات الضارة التي من شأنها أن تُحدِث تلوثاً في الهواء أو المياه أو تلحق ضرراً بالحيوانات أو بالنباتات أو بالتربة أو بالإنسان؛ يحدد المرسوم غرامات على الأنشطة التي تؤدي إلى تلوّث وإلى أضرار تطال البيئة والصحة العامة؛
 - القرار رقم 320 لسنة 1926، حول المحافظة على مياه الاملاك العامة واستعمالها.

III. وصف المشروع

يهدف المشروع المقترَح لبناء شبكات للصرف الصحي بطول 109 كلم في زحلة (تشمل الكرك وكسارة) ،سعدنايل، قاع الريم ،تعلبايا، الفرزل، وحزرتا على الطرقات العامة من أجل توصيل هذه البلدات بمحطة معالجة المياه المبتذلة في زحلة التي يتم بناؤها حالياً (من المتوقع ان تنتهي الأعمال في شباط 2015). كما يشمل المشروع إعادة تأهيل جزء من الشبكة القديمة وتوصيل أكثر من 6000 منزل بالشبكة. يتضمن المشروع أيضاً إنشاء الخط الرئيسي الذي يصل قب الياس بمحطة معالجة المياه المبتذلة المزمع إنشائها في المرج.

IV. وصف البيئة

سيتم بناء شبكات الصرف الصحي في زحلة (تشمل كرك وكسارا) ،سعدنايل ،قاع الريم ،تعلبايا ،فرزل وحزرتا يقع هذه البلدات في قضاء زحلة، محافظة البقاع اللبنانية. يستعرض الشكل 1 خريطة استخدام الأراضي حول المشروع.

البيئة المادية

المناخ والأر صاد الجوية

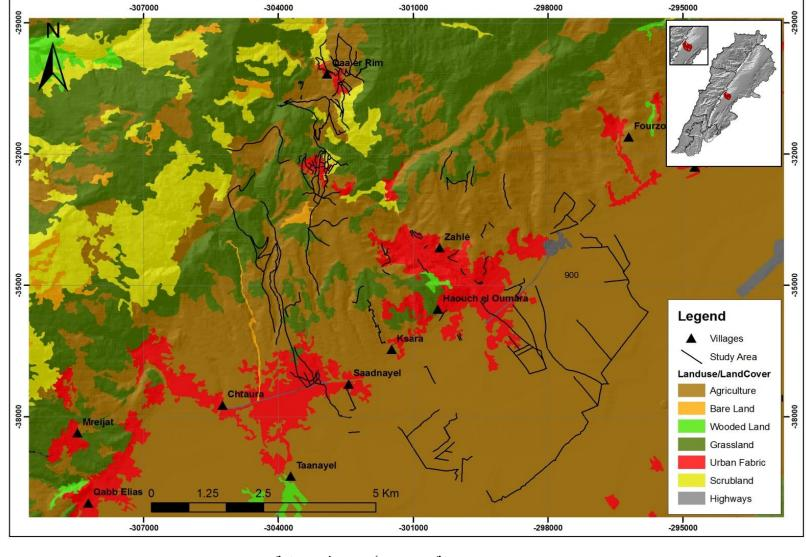
نتمتِّع زحلة، كغير ها من البلدات اللبنانية، بمناخ متوسّطيّ نمطيّ، حيث يكون الصيف جافاً وحاراً والشتاء معتدلاً أو بارداً مع تساقط أمطار محصور بشكل أساسي في فصل الشتاء. غير أنّ مناخ زحلة يتميّز أيضاً ببعض الخاصّيّات القارّيّة نتيجة لارتفاع البلدة عن سطح البحر ولموقِعِها المحلّي في ظلّ سلسلةالجبال اللبنانية.

جودة الهواء المحيط

تبيَّن لدى مراجعة المطبوعات والوثائق وجود نقص في البيانات حول جودة الهواء المحيط بمنطقة المشروع. نظراً لأن منطقة زحلة الكبرى هي منطقة قرويّة، فإنّ المصدرَين الرئيسَبين المُمكِنَين للتلوّث هما حركة السير (عِلماً أنّ المنطقة المدروسة لا تشهد احتقان سير) ومولّدات الكهرباء الخاصّة؛ ويتوقع أن تكون نِسَب تلوّث الهواء ضِمن المعايير المطبقة.

الضوضاء

اقتضَت الدراسة الأساسية للضوضاء على تعريف وتحديد كميات مصادر الضوضاء وبيئتها الأساسية. تمّ قياس مستويات ضغط الصوت المحيط في 15 موقعاً على طول مسلك الشبكة وفي أماكن المستقبِلين القريبين منه والذين قد يتأثرون بمرحلتيّ البناء والتشغيل. تضمّنت فترات القياس النهار فقط، وهي تمثّل ساعات العمل في البناء أثناء تنفيذ المشروع. تخطى مستوى الصوت المكافئ المسجَّل المعابير المطبقة في المناطق السكنيّة القرويّة والمناطق الصناعية.



خريطة استخدام أراضي في منطقة المشروع الشكل 1

xi

مجلس الإنماء والإعمار ملخص تنفيذي

البيئة البيولوجية

تم إجراء الاستطلاع البيئي السريع في 29 آب 2014 من أجل توثيق الأوضاع الأساسية. لم يتمّ تحديد أيّ أنواع من النباتات ذات الأهمية أو المعرّضة للخطر (مثل الأعشاب أو الخشب أو النبات) على طول المسلك المخطِّط للشبكة.

جيولوجيا المنطقة

تقع المنطقة المدروسة في البقاع، على بعد حوالي 40 كلم نحو الداخل من البحر المتوسط، ضمن الحدود العقارية لقضاء زحلة. تمّ دراسة جيولوجيا منطقة المشروع على مساحة تبلغ حوالي 286 كلم².

الهيدر وجيولوجيا

تختلف كلّ من الطبقات الموجودة في المنطقة المدروسة من حيث خصائصها الهيدروجيولوجية. إنّ الطبقات الصخرية الرئيسية التي تحتضن المياه الجوفية في المنطقة المدروسة هي الطبقات الجوراسية (J4) والطبقات الكريتاسية (C4-C5) وطبقات الإيوسين(e 2 b) العصر الجيولوجي الأوسط (mL) ورواسب العصر الرابع الجيولوجي (cg-Q). تتميز هذه الطبقات بوجود تشققات تسمح للمياه الجوفية بالعبور.

تضمّ المنطقة المدروسة حوالي نهرَين (2) و167 نبعاً يشكّلون المصدر الرئيسي للمياه العذبة في المنطقة.

الصفائح التكتونية والنشاط الزلزالي

تقع المنطقة المدروسة شرق فالق اليمّونة وغرب فالق راشيا، وهما الفالقان الأقرب لمنطقة الدراسة.

البيئة الاجتماعية والاقتصادية

تخضع المنطقة المدروسة لصلاحية بلديات زحلة ،قاع الريم ،حزرتا ،الفرزل ،تعلبايا، قب الياس، وسعدنايل في قضاء زحلة.

يعرض الجدول 1 وصفاً لمنطقة الدراسة

الجدول 1 وصف منطقة المشروع

الإعدادات الإدارية ووصف منطقة الدراسة	اسم البلدة
الوعادات أودارية ووصف منطعة أشراشة	اسم البندة
تغطِّي حزرتا مساحة تبلغ 6,778,335 م ² (تتألف بنسبة 60% من مناطق زراعية وبنسبة 40% من مناطق سكنية) وتقع على ارتفاع 1380 م عن سطح البحر . يبلغ عدد السكان 8980 فرداً، منهم 4500 من السكان الدائمين و4480 من السكان الموسميين.	حزرتا
نقع منطقة قاع الريم على ارتفاع يتراوح بين 1200 و1900 م عن سطح البحر وفقاً للتوقعات وتغطي مساحة 30,000,000 م2. يبلغ عدد السكان 2600 فرداً، منهم 2000 من السكان الدائمين و600 من السكان الموسميين.	قاع الريم
تقع تعلبايا على ارتفاع 900 م عن سطح البحر وتغطي مساحة 5,000,000 م ² ، وهي تنتمي إلى اتحاد بلديات قضاء زحلة. يبلغ عدد السكان حوالي 45,000 فرداً، منهم 44,000 من السكان الدائمين و1000 من السكان الموسميين.	تعلبايا
تقع الفرزل على ارتفاع 900-1000 م عن سطح البحر وتغطي مساحة 18,000,000 م ² ، وهي تنتمي إلى اتحاد بلديات قضاء زحلة. يبلغ عدد السكان ما بين 6000 و7000 فرداً.	الفرزل
تغطي سعدنايل مساحة 5,000,000 م ² وتقع على ارتفاع 950 م عن سطح البحر، وهي تنتمي إلى اتحاد بلديات قضاء زحلة. يبلغ عدد السكان 20,000 فرداً، منهم حوالي 15,000 من السكان الدائمين و5000 من السكان الموسميين.	سعدنايل
تقع زحلة على ارتفاع 1010 م عن سطح البحر وتغطي مساحة 700,000,000 م ² . يبلغ عدد السكان 220,000 فرداً، منهم 180,000 من	زحلة

اسم البلدة	الإعدادات الإدارية ووصف منطقة الدراسة
	السكان الدائمين و 40,000 من السكان الموسميين.
	تقع قب الياس على ارتفاع 950 م عن سطح البحر وتغطي مساحة 32,000,000 م ² . يبلغ عدد السكان 55,000 فرداً، منهم 40,000 من السكان الدائمين و15,000 من السكان الموسميين.

V. تقييم الأثر البيئي

يعرض الجدول 2 والجدول 3 ملخصاً للتأثرات البيئية قبل وبعد تطبيق تدابير التخفيف.

			ين	المستقبل				
الصحة والسلامة العامة والمهنية	حركة السير	الأوضاع الاجتماعية والاقتصادية	المياه السطحية	التربة والمياه الجوفية	البيئة	جودة الصوت	جودة الهواء المحيط	النشاط / مصدر التأثير
								مرحلة البناء
							C2	أنشطة البناء العامة
							C2	الانبعاثات الصادرة عن عوادم المركبات والغبار
	B3	B4		C2	A2	C3	C2	أنشطة تسوية أرض الموقع والحَفر وضغط التربة
			C3					إعداد طرقات مؤدية إلى الوديان
			C3	C3	A2			حوادث انسكاب الوقود والزيوت والمواد الكيميائية
			C3	C3	A2			التخزين غير الملائم للمياه المبتذلة والنفايات الصلبة
		B4						استملاك الأراضي من أجل بناء خطوط أنابيب
	В3							حركة مركبات نقل الأفراد و مواد خطوط الأنابيب التي تعبر مختلف بلدات المشروع
		C6						خلق فر ص عمل
		A2						ازدياد الضبغط على البنى التحتية الحالية
B3								إصابات العامة والعمّال
					1			مرحلة التشغيل
								حركة السير
		A4				A3		أنشطة تسوية أرض الموقع والحَفر ونقل المواد والضغط
				C2				تغيّر في طوبو غرافيا التربة
			B2	В3				حوادث انسكاب الوقود والزيوت والمواد الكيميائية
			B2	B3	B3			تسرّب من خطوط الأنابيب

الجدول 2 جدول ملخص التأثيرات من دون تطبيق تدابير التخفيف

توقّف التلوّث بالمياه المبتذلة من البلدات المتّصلة بالشبكة

B6

			ون	المستقبِل				
الصحة والسلامة العامة والمهنية	حركة السير	الأوضاع الاجتماعية والاقتصادية	المياه السطحية	التربة والمياه الجوفية	البيئة	جودة الصوت	جودة الهواء المحيط	النشاط / مصدر التأثير
		В6						أثر إيجابي يتمثّل في توفير شبكات صرف صحي جديدة وإعادة تأهيل أجزاء من الشبكة القديمة
	A2					A3		حَفر طرقات معبَّدة
							A2	انبعاثات ناجمة عن استهلاك الطاقة والوقود
В3								ازدياد مخاطر الصحة والسلامة نتيجة للحوادث الناجمة عن حركة السير والخنادق المفتوحة أثناء عمليات تصليح الأنابيب

		المفتاح		
	درجة القبول	الاحتمال		التأثير
مفيد		أ - منخفض	4۔ کبیر	1 - طفيف
طفيف في حال تدابير تخفيف بسيطة		ب - متوسط	5- کارڻيّ	2- منخفض
مقبول في حال وجود نظام إدارة بيئية		ج - مرتفع	6- مفيد	3- معتدل
غير مقبول				

جدول ملخص التأثيرات مع تطبيق تدابير التخفيف الجدول 3

			بِلون	المستق				
الصحة والسلامة العامة والمهنية	حركة السير	الأوضاع الاجتماعية والاقتصادية	المياه السطحية	التربة والمياه الجوفية	البيئة	جودة الصوت	جودة الهواء المحيط	النشاط / مصدر التأثير
								مرحلة البناء
							C1	أنشطة البناء العامة
							C1	الانبعاثات الصادرة عن عوادم المركبات والغبار
	A2			B2	A1	B2	C1	أنشطة تسوية أرض الموقع والكفر ونقل المواد والضغط
			B2					إعداد طرقات مؤدية إلى الوديان
			B2	A2	A1			حوادث انسكاب الوقود والزيوت والمواد الكيميائية
			B2	A2	A1			التخزين غير الملائم للمياه المبتذلة والنفايات الصلبة
		B3						استملاك الأر اضي من أجل بناء خطوط أنابيب
	A2							حركة مركبات نقل الأفراد و مواد خطوط الأنابيب التي تعبر مختلف بلدات المشروع
A2								إصاباتالعامة والعمّال
				1				مرحلة التشغيل
								حركة السير
						2 <u>ا</u> ص		أنشطة تسوية أرض الموقع والحَفر وضغط التربة من أجل الصيانة
				B2				تغيّر في طوبو غرافيا التربة
			A2	B2				حوادث انسكاب الوقود والزيوت والمواد الكيميائية
			A2	B2	A3			تسرّب من خطوط الأنابيب
							A1	انبعاثات ناجمة عن استهلاك الطاقة والوقود
A2								ازدياد مخاطر الصحة والسلامة نتيجة للحوادث الناجمة عن حركة السير والخنادق المفتوحة أثناء عمليات تصليح الأنابيب

		المفتاح		
	درجة القبول	الاحتمال		التأثير
مفيد		أ - منخفض	4۔ کبیر	1 - طفيف
طفيف في حال تدابير تخفيف بسيطة		ب - متوسط	5۔ کارٹیّ	2- منخفض
مقبول في حال وجود نظام إدارة بيئية		ج - مرتفع	6- مفيد "	3- معتدل
غير مقبول				

يعرض الجدول 4 والجدول 5 التدابير المقترَحة لتخفيف تأثيرات البناء والتشغيل، على التوالي. تُقَدَّر كلفة تطبيق خطة الإدارة البيئية بمبلغ 100,000 دولار أمريكي.

خطة الإدارة البيئية في مرحلة البناء الجدول 4

المكوّن	الأثر/المصدر	تدابير التخا	فيف	الكلفة الإرشادية	المسؤولية
	الانبعاثات الناجمة عن عوادم مركبات النقل و عن معدات البناء	•	فحص كافة المعدات والمركبات المعدّة للاستخدام في المشروع قبل إرسالها إلى الموقع وأيضاً فحصها بشكل منتظم خلال فترة البناء من أجل رصد أيّ حوادث تسرّب في بدايتها أثناء البناء؛ استخدام متعهّد البناء معدات/مركبات مصممة ومُصانة ومشعّلة بالشكل المناسب، إضافة إلى استخدام أمزجة وقود مناسبة وصيانة أنظمة انبعاثات غازات العوادم وضبط المحركات بالشكل الصحيح. تُساهِم هذه التدابير الوقائية بشكل كبير في تخفيض الانبعاثات المرصودة في ملوثات الهواء؛ دراسة الفوائد البيئية لاستخدام المتعهّد لمعدات صديقة للبيئة، كالآلات ذات كفاءة وقود عالية أو الآلات المروّدة بأجهزة تحكم في تلوّث الهواء من أجل تخفيض انبعاثات الغازات الناجمة عن العوادم؛ الغازات الناجمة عن العوادم؛ متادي ترك محرّكات المركبات والمعدّات شعّالة حين لا يكون من حاجة لذلك؛ توين سجلات الاستهلاك الشهري للوقود وتقديم تقارير بها، من أجل ضمان حسن عمل	لا كلفة إضافية	 المهندس الميكانيكي ومسؤول البيئة لدى المتعقد مستشار إشراف، مُعَيَّن مِن قِبَل مجلس الإنماء والإعمار مهندس البلدية
ب ودة الهواء	توليد غبار ناجم عن اضطراب التربة نتيجة لأعمال الحفر وإعداد الموقِع	• • •	المركبات وإصدار ها لكمّيات فائضة من الانبعاثات في الهواء. وضع أكياس رمل أو غيرها من تدابير تسمح في التحكم بالانجراف من أجل تفادي انجراف التربة نحو الطرقات العامة، عند الاقتضاء؛ تحفيف العمل بمواد مسبّبة للغبار الحفاظ على الطرقات رطّبة أو مسوّاة بشكل منتظم، من أجل تخفيف انبعاثات الغبار الناجمة عن استخدام المركبات؛ تطبيق الإجراءات المعتمدة لرشّ المياه وفقاً للحاجة؛ تحديد السر عة القصوى بـ20 كلم/ساعة في كافة مواقع العمل؛ تأخير أنشطة الحدل، حين يكون ذلك ممكناً، إلى بعد بداية الأمطار أو حين يتوفّر المزيد من المياه؛ يمن المياه؛ عن الميواء؛	تبلغ كلفة الأغطية ومياه الرش 5000 دولار أمريكي	 المهندس المدني ومسؤول البيئة لدى المتعهد مستشار إشراف، مُعَيَّن مِن قِبَل مخلس الإنماء والإعمار مهندس البلديّة

المكوّن	الأثر/المصدر	تدابير الت	خفيف	الكلفة الإرشادية	المسبؤولية
			استخدام المعدّات المسبّبة لأقلّ نسبة ممكنة من الضوضاء، حيثما يكون ذلك ممكناً؛ تجهيز كافة المعدات ذات المحركات المجهّزة بعوادم داخلية بكواتم إدخال وإخراج تكون		
		•	بحالة جيّدة ومناسبة للمعدات؛ تشغيل وصيانة كافة المعدات المعدّة للاستخدام وفقاً لتعليمات المصنّع من أجل تشغيلها بمستوى منخفض من الضوضاء. استخدام أغطية للمحركات في كافة الأوقات؛	تبلغ كلفة	 مسؤول الصحة والسلامة والبيئة
		•	إطفاء المحركات حين لا يكون هناك حاجة إليها؛	الكواتم الكواتم	لدى المتعهد
الضوضاء	ازدياد مستوى الضوضاء الناجم عن أنشطة البناء	•	وضع المعدات المسببة للضوضاء بعيداً عن الأماكن الحسّاسة للضوضاء وخلف المخزونات أو غيرها من الحواجز التي تشكّل شاشة للحد من الضجيج؛	لو با دو لار	 مستشار إشراف، مُعَيَّن مِن قِبَل
		•	التخطيط للتسليمات من وإلى المواقع بشكل فعَّال و سليم من أجل تخفيف التأثير ات؛	أمريكي	مجلس الإنماء والإعمار
		•	تبليغ السكان حول الخطط وفترة الأعمال المتوقّعة، وذلك قبل بدء الأعمال بالقرب من المناطق الحساسة للضوضاء؛		 مهندس البلديّة
		•	إبلاغ الموظفين والعمّال في الموقع حول أثر الضوضاء وحول الشروط التنظيمية؛		
		•	مراقبة سرعة حركة المركبات في الموقع وفي المنطقة المحيطة به.		
		•	تصميم خطة للمنظر الطبيعي من شأنها أن تعزّز القيمة التجميلية للمنظر، باستخدام نباتات محلية؛ يجب الحفاظ على الفصائل الحسّاسة عند رصدِها؛	تبلغ کلفة خدمات خبير	 مسؤول البيئة لدى المتعهد
البيئة	التأثيرات على التنوع البيولوجي	•	يجب الحفاط على العصائل الحلمانية على رصوفة: يجب جمع أيّ نفايات ناجمة عن أعمال البناء أو استصلاح الأراضي أو أيّ نشاط آخر والتخلص منها بشكل صحيح في موقع خاصّ بالتخلص من النفايات. يجب تفادي رمي النفايات في منطقة المشروع والمناطق المجاورة؛	في البيئة بدوام نصفي أثناء مرحلة البناء	 مستثنار إشراف، مُعَيَّن مِن قِبَل مجلس الإنماء
		•	يجب إعادةً زراعة أنواع النباتات الأصليَّة في أماكنها المناسبة في مواقع العمل، بالاتفاق مع الخبراء في البيئة.	1000 دولار أمريكي	والإعمار مهندس البلديّة
		•	التخلص من المواد الفائضية في مواقع محددة للتخلص من النفايات؛		. 11 . 11
		•	فرز النفايات التي يمكن الإبقاء عليها وتخزينها بشكل مؤقت لاستخدامها في وقت لاحق؛		 المهندس المدني ورئيس العمّال
1 11 5 -11	تغيير مؤقت أو دائم في	•	إرسال المواد التّي لا يمكن إصلاحها أو إعادة استخدامها مباشرةً إلى المواقع المحددة للتخلص من النفايات؛		ورییس (معنان لدی المتعهد • مستشار إشراف،
التربة والمياه الجوفية	الطوبوغرافيا، تأكل التربة وانهيارها بسبب تسوية الأرض أو حفر الخنادق أو الحفر	•	وضع إشارات واضحة تدل على حدود خنادق البناء ومنطقة تخزين المواد المستخرجة من أجل الحد من حركة المعدات والموظفين للتحكم بنسبة اضطراب حالة الأرض والتربة في المناطق المجاورة؛		 مستسار إسراف، مُعَيَّن مِن قِبَل مجلس الإنماء والإعمار
		•	تثبيت التربة في الخنادق مباشرة بعد إتمام كل مرحلة من الأعمال حيث يجب أن تتفادى التعبئة جيوب المواد المفروزة، ويجب استخدام مواد ذات تصنيف جيد وضنغطها وفقاً		 مهندس البلدية

المسؤولية	الكلفة الإرشادية	ففيف	تدابير الت	الأثر/المصدر	مكوّن							
		للمعابير المحددة؛										
		تفادي القيام بأعمال حفر في حالات المناخ الصعبة؛	•									
		تشييد حواجز للسيطرة على التأكل حول موقع العمل أثناء تحضير الموقع وأعمال البناء.	•									
		تخزين النفايات الخطرة ومعالجتها في مرافق التخزين (خزّانات/حاويات) والمواقع المناسبة؛	•									
		إعداد إجراءات من أجل تخزين ومعالجة النفايات الخطرة والمواد الخام (أي البطاريات والمواد الكيميانية والوقود) في إطار خطة المتعهد لإدارة النفايات؛	•									
		توفير أوعية ومواد ممتصّة في الموقع تحسّباً لحوادث الانسكاب؛	•									
		صيانة وتعبئة وقود وتنظيف المركبات والمعدات في المواقع المحددة مع إجراءات مناسبة للوقاية من التسرب (مثل الأسطح العازلة للماء)؛	•									
		في حال أيّ تلوّث،يتم إز الةُ التربة الملوثة ومعالجتها أو التخلص منها بشكل يتناسب مع نوع التلوث؛	•									
 المهندس المدني 	تبلغ كلفة نقل النفايات إلى المواقع المحددة	تحظير ترك المواد مخزّنة في الموقع أثناء فصل الشتاء من دون تغطيتها؛	•									
ومسؤول البيئ لدى المتعهّد		النفايات إلى المواقع المحددة	النفايات إلى المواقع المحددة	تحديد موقع خلط الإسمنت، إن اقتضت الحاجة، في أماكن محددة، حيث يتم تخزين النفايات ونقلها إلى المواقع المناسبة للتخلص من النفايات؛	•	تغيير في التربة وفي جودة المياه						
 مستشار إشراف مُعَيَّن مِن قِبَا 				المواقع المحددة	المواقع المحددة	المواقع المحددة	المواقع المحددة	المواقع المحددة	المواقع المحددة	المواقع المحددة	المواقع المحددة	
مجلس الإنما والإعمار	حوالي 5000 دولار أمريكي		•	الوقود الزيوتوالزيوت								
 مهندس البلديّة 		إعداد خطة إدارة اختبارات هيدروستاتية والحصول على موافقة عليها قبل بدء الاختبارات الهيدروستاتية؛	•									
			•									
			•									
			•									
		تخزين ومعالجة الوقود والزيوت ضمن مرافق لاحتوائها (مثل مواقع ذات حواجز وحاويات مقاومة للتسرب، الخ) تكون مصممة للوقاية من انسكاب المواد في التربة والمياه الجوفية، ويجب صيانة هذه المرافق وتصريف المياه منها بشكل مستمر؛	•									

المسؤولية	الكلفة الإرشادية	نفيف	تدابير التذ	الأثر/المصدر	المكوّن
		ضمان وجود موظفين مدرّبين قادرين على معالجة حوادث الانسكاب الصغيرة؛	•		
		ضمان تحويل دفق الصرف الصحي بشكل كامل قبل إز الة خطوط الأنابيب القديمة.	•		

ملخص تتغيذي				بيئي	تقرير التقييم ال
المسؤولية	الكلفة الإرشادية	فيف	تدابير التخ	الأثر/المصدر	مكوّن
 المهندس المودس المودس المودس ومسؤول المتعهد لدى المتعهد مئين من مئين من مغين من والإعمار والإعمار مهندس البلدية 		الوقاية من الانسكابات من مناطق الأعمال المكتملة أو الجارية في الأنهر أو الجداول أو المياه السطحية عبر استخدام وسائل تحكم بالرواسب، مثل حواجز التربة وأكياس الرمل وأكوام القش والبنى التي تتلقى الصرف الساقط عبر غربال وأحواض التجميع والحجارة، الخ. يجب فحص وصيانة كافة بنى مكافحة التأكل والرواسب بشكل منتظم، حيث يتم إز الله الغربلة والتخلص منها في موقع محدد؟ وضع الوحل الناجم عن تقاطع المياه في مسلك البناء على بعد 3 أمتار على الأقل عن المياه أو في مواقع عمل إضافية. استخدام حواجز رواسب للوقاية من تدفق الوحل أو المياه الموحلة إلى المياه؟ ساعة عند وقت التقاطع؟ يفضل تركيب خطوط الأنابيب في الجداول الموسمية في الفصل الجاف؟ يفضل تركيب خطوط الأنابيب في الجداول الموسمية في الفصل الجاف؟ يناعة عند وقت التقاطع؟ ينا القتحنت الحاجة ذلك؟ إذا اقتصنت الحاجة ذلك؟ في حال إطلاق مياه اختبارات هيدر وستاتية في المياه، إلى مجر اها؟ في حال إطلاق مياه اختبارات هيدروستاتية في المياه، يجب ضمان امتال جودة المياه في حال إطلاق مياه اختبارات هيدروستاتية في المياه، يجب ضمان امتال جودة المياه لمواصفات قرار وزارة البيئة رقم 1020 (المعايير الوطنية للجودة البيئية).	• • • •	تغيير في جودة المياه السطحية و الرواسب نتيجة لأي تسرّب ممكن للوقود/الزيوت/المواد الكيميائية ولسوء تخزين والتخلص من المياه المبتذلة والنفايات الصلبة (النفايات المنزلية ونفايات البناء) والنفايات الخطرة التي سيتم توليدها نتيجة لأعمال البناء.	ياه السطحية

المسؤولية	الكلفة الإرشادية	تخفيف	تدابير الن	الأثر/المصدر	المكوّن
 المهندس المدني ومسؤول البيئة لدى المتعهد مستشار إشراف، مُعَيَّن مِن قِبَل مجلس الإنماء والإعمار مهندس البلديّة 		يجب اجراء حُفَر تجريبية على طول مسار الشبكة من أجل تحديد المكونات الحالية للبنى التحتية؛ يجب تركيب خطوط الصرف الصحي على بعد 3 أمتار على الأقل أفقياً من خطوط المياه الرئيسية الحالية وأدنى منها بمسافة 0.3 متر؛ حين يتعذّر الالتزام بمتطلبات الفصل بسبب الطوبو غرافيا أو المشاكل في حقوق استعمال الأراضي ، يكون الفصل بنسبة أقل مقبو لأ في الحالات التالية: - إبعاد شبكة المياه عن الصرف الصحي بأكبر شكل ممكن، مع احترام الشروط المحددة أعلاه؛ - لا تكون شبكة المياه موجودة في خندق واحد مع الصرف الصحي؛ - يكون خط الصرف الصحي مبنياً بحيث يقي من تلوث شبكة المياه نتيجة لتسرب في شبكة الصرف الصحي.	•	إلحاق أضرار بالبنية التحتية وتلويث محتمل للمياه	
	20,000 دولار	لا يجب أن تعبر أيّ من خطوط شبكة المياه فتحة صيانة الصرف الصحي أو أن تتلامس معها.	•		الأوضاع الاجتماعية والاقتصادية
 مجلس الإنماء والإعمار 	أمريكي 10,000 دولار أمريكي لكل خطة أعمال إسكان	وضع إطار لسياسة الإسكان يكون: - يحدد معايير التأهل للحصول على تعويض وللفئات المختلفة للخسائر والأفراد المتضررين، - يصف الوسائل المستخدمة من أجل تقييم الأصول المؤهلة، - يصف التدابير المؤسسية وأدوار مختلف المؤسسات المشاركة في تخطيط وتنفيذ والإشراف على الإسكان، - يصف منهج استشارة الأشخاص المتأثرين بالمشروع إعداد خطة أعمال الإسكان ليتم الموافقة عليها من قبل مجلس الإنماء والإعمار والبنك الدولي.	•	استملاك الأراضي من أجل بناء خطوط أنابيب	
 مسؤول الصحة والسلامة والبيئة لدى المتعهد 		حصر حركة السير بالطرقات المحددة ووضع إشارات التحويل المناسبة وجدولة نقل سال والمواد بحيث يتم تفادي الزحمة		زيادة حركة السير نتيجة لما يلي	حركة السير

مشروع الوقاية من تلوّث بحيرة قر عون - توسيع شبكات الصرف الصحي في زحلة تقرير التقييم البيئي

مجلس الإنماء والإعمار ملخص تنفيذي

ما

	المسؤولية	الكلفة الإرشادية	يف	تدابير التخف	الأثر/المصدر	مكوّن
ستشار إشراف، عَيَّن مِن قِبَل جلس الإنماء الإعمار هندس البلديّة	مُ م					
			إعداد إجراء للصحة والسلامة والبيئة يتوافق مع المعايير المنطبقة؛	•		
			تحظير الإبقاء على الخنادق مفتوحة حتى يوم العمل التاليو تشييد حواجز لتفادي الوقوع في الخنادق، إذا اقتضى الأمر ذلك؛	•		
			تشييد أسوار حول كافة مواقع البناء من أجل تفادي أيّ دخول غير مسموح به إلى المناطق الخطرة؛	•		
			إعلام أعضاء الفريق حول المخاطر المستبانة أثناء التوجيه الخاص بالموقع عند بدء الأعمال وتدريبهم على الاستجابة في حالات الطوارئ؛	•		
سؤول الصحة السلامة والبيئة ي المتعهد	و	3,000 دولار أمريكي/شهر (مسؤول الصحة	وضع إشارات مناسبة في كافة أنحاء منطقة المشروعو في مواقع واضحة، تشير إلى نوع الأعمال بالإضافة إلى معلومات أخرى وإلى الاستجابة الصحيحة في الحالات الطبية وحالات الطوارئ. يجب أن تكون الإشارات باللغة العربية؛	•		
ستشار إشرا ف،		وُالسلامة والبيئة)	الحفاظ على الموقع نظيفاً ومرتباً طيلة اليوم؛	•		سحة وال
عَيَّن مِن قِبَل جلس الإنماء		15,000 دولار	اتخاذ الإجراءات المناسبة من أجل تخزين ومعالجة ونقل والتخلص من كافة النفايات؛	•		امة والمهنية
الإعمار هندس البلديّة	-	15,000 دو در أمريكي (تدريب فريق البناء)	توفير تدريب أساسي في مجال البناء والصحة والسلامة والإسعافات الأولية والبيئة لفريق البناء؛	•		
			أثناء أعمال البناء، اتخاذ كل الإجراءات المناسبة لتفادي الحوادث بفضل التوعية وتحديد إجراءات واضحة وإلزام استخدام معدات الوقاية الشخصيةالتي تتضمن حماية للأعين وأقنعة للغبار وخوذات وقفافيز وسترات حماية ومعدات لحماية الأذنين وملابس مناسبة وأحذية سلامة وسلالم آمنة، الخ؛			
			إعادة تشغيل كافة الخدمات والمر افق المعطلة في وقت يسبب أقل إز عاج ممكن للمجتمع؛			
			بعداد إرشادات للسلامة في موقع العمل، حيث يجب تسبيج أيّ موقع حفر أو رمي للمواد أو رمي للتربة أو غير ها من العوائق التي يمكنها إلحاق ضرر بأي شخص، ويجب			

المسؤولية	الكلفة الإرشادية	فيف	تدابير التخ	الأثر/المصدر	المكوّن
		حمايتها ليلاً بواسطة أضواء حمراء؛			
		إعداد إرشادات من أجل النقل والاستخدام والتخزين الأمن لمركبات ومعدات البناء؛	•		
		معالجة وتخزين واستخدام المواد المميزة بعلامات تجارية وفقاً لتعليمات وتوصيات المصنّح؛	•		
		صيانة معدات الوقاية الشخصية بشكل مناسب، ويشمل ذلك تنظيفها عند اتساخها واستبدالها في حال التضرر أو الاهتراء. يجب أن يشكل الاستخدام الصحيح لمعدات الوقاية الشخصية جزءاً من برامج التدريب ا للموظفين والعمال؛	•		
		ضمان توفير إسعافات أولية في أي وقت كان. يجب أن يسهل الوصول إلى محطات الإسعافات الأولية المجهزة بشكل مناسب في كافة أنحاء مواقع العمل.	•		

مجلس الإنماء والإعمار ملخص تنفيذي

		خطه الإدارة البينية في مرحلة السنعين	الجدون 5			
المكوّن	الأثر/المصدر		تدابير التخفيف	الكلفة الإرشادية		المسؤولية
		لسكان حول الخطط وفترة الأعمال المتوقّعة، وذلك قبل بدء ل بالقرب من المستقبلات الحساسة للضوضاء؛	-		ممثل وزارة الطاقة	•
الضوضاء	ازدياد مستوى الضوضاء الناجم عن أنشطة الصيانة	المعدات والمولدات حين لا يتم استخدامها؛	• إطفاء	لاكلفة إضافية	والمياه/مؤسسة مياه	
		كافة المعدات ذات المحركات المجهّزة بعوادم داخلية بكواتم وإخراج تكون بحالة جيّدة ومناسبة للمعدات.			البقاع	
البيئة	التأثير على التنوع البيولوجي الناجم عن التسربات الممكنة في خطوط الأنابيب الموضوعة في الوديان	اف المستمر للتسربات الواضحة على طول مسار خطوط ب في الوديان؛ الدفق فوراً ومعالجة الانسكاب في حال أي تلوث.	الأنابيد	2000 دو لار أمريكي/شهر	ممثل وزارة الطاقة والمياه/مؤسسة مياه البقاع	1
	تغيير مؤقت أو دائم في الطوبوغرافيا، تآكل التربة وانهيارها بسبب التسوية أو حفر الخنادق أو الحفر	التربة في الخنادق مباشرة بعد إتمام كل مرحلة من الأعمال يجب أن تتفادى التعبئة جيوب المواد المفروزة، ويجب ام مواد ذات تصنيف جيد ويجب ضغطها وفقاً للمعايير ة؛ القيام بأعمال حفر في حالات المناخ الصعبة؛	حيث استخد المحدد	لا كلفة إضافية	ممثّل وزارة الطاقة والمياه/مؤسسة مياه البقاع	1
التربة والمياه الجوفية	تغيير في التربة وفي جودة المياه الجوفية نتيجة لسوء التخلص من النفايات وحوادث الانسكاب وتسرب الوقود والزيوت وانسكابات المياه المبتنلة الخام	اف المستمر للتسربات الواضحة على طول مسار خطوط ب في الوديان؛ ل أيَّ تلوَث، إز الة التربة الملوثة ومعالجتها أو التخلص منها يتناسب مع نوع التلوث؛	الأنابير • في حا	2000 دو لار أمريكي/شهر	ممثل وزارة الطاقة والمياه/مؤسسة مياه البقاع	I
	من خطوط الأنابيب	ِ ترك المواد مخزّنة في الموقع أثناء فصل الشنّاء من دون ها.	 تحظير تغطيت 			

خطة الإدارة السئية في مرحلة التشغيل الجدول 5

الصحي في زحلة	بيرة قرعون - توسيع شبكات الصرف	مشروع الوقاية من تلوّث بح
		تقرير التقييم البيئي
	atu tunu aateu	ž dože odl

المكوّن	الأثر/المصدر	خفيف	تدابير الت	الكلفة الإرشاديّة		المسؤولية
مياه السطح	تغير في جودة المياه السطحية والرواسب نتيجة للتسرّب الممكن للوقود/الزيوت/المياه المبتنلة.	الوقاية من الانسكابات من مناطق الأعمال المكتملة أو الجارية في الأنهار أو الجداول أو المياه السطحية عبر استخدام وسائل تحكم بالرواسب، مثل حواجز التربة وأكياس الرمل وأكوام القش والبنى التي تتلقى الصرف الساقط عبر غربال وأحواض التجميع والحجارة، الخ. يجب فحص وصيانة كافة بنى مكافحة التآكل والرواسب بشكل منتظم، حيث يتم إزالة الغربلة والتخلص منها في موقع محدد.	•	1000 دولار أمريكي/شهر	ممثل وزارة الطاقة والمياه/مؤسسة مياه البقاع	•

VI. استشارات حول خطة الإدارة البيئية/الفحص البيئي الأوّل

تم عقد اجتماع استشاري في تاريخ 13 أيلول 2014 في شتورة من أجل مناقشة نتائج خطة الإدارة البيئية/الفحص البيئي الأوّل. يلخّص الجدول 6 محضّر الاجتماع. ملخص تنفيذي

الجدول 6 المخاوف المطروحة أثناء اجتماع مشاورة العامة

دمج الملاحظات في الدراسة	أجوبة	ملاحظات/أسنلة	الفريق	الاسم
	إنّ التأثير العام للمشروع على المياه الجوفية إيجابيّ، غير أنّ التأثيرات المذكورة في العرض كانت مرتبطة بأعمال البناء وبتسربات ممكنة في المياه المبتذلة أثناء الأعمال	تكون بعض التأثير ات على المياه الجوفية سلبية، في حين أنه من المعروف أن لمشاريع المياه المبتذلة تأثير ات إيجابية	بلدية الخيارة واتحاد بلديات سهل عكار	قاسم مظلوم
	يتم تنفيذ المشاريع تبعاً للتمويل المتوفر ، مما يصعّب عملية التنسيق	يتم حالياً تنفيذ شبكات المياه وتركيبها على طول الطرقات العامة. سيتم تنفيذ شبكات المياه المبتذلة في المرحلة اللاحقة وسيتم إجراء عمليات حفر عن جديد على طول الطرقات العامة. يجب وضع آلية تنسيق من أجل تفادي إعادة حفر الطرقات	غرفة التجارة والصناعة والزراعة في زحلة والبقاع	الأستاذ توفيق الهندي
يصف التقرير دور البلديات في تنفيذ خطة الإدارة والإشراف البيئي والاجتماعي، وذلك خاصة في خلال مرحلة بناء المشروع	 تهدف ورشة العمل هذه بشكل رئيسي للتنسيق مع البلديات والاتحادات والمنظمات من أجل جمع ملاحظاتهم وآرائهم ودمجها في الدراسة. 	 لا تتناول الدراسة آلية للتنسيق مع البلديات. 	بلدية عنجر	الأستاذ نثرت أندوكيان
سيتم تغطية المنطقة في خطة	سيقوم مستشار التصميم بزيارة المنطقة وسيحقق في إمكانية	 توجد منطقة في الفرزل لا يمكن توصيلها بمحطة معالجة المياه المبتذلة في الفرزل وذلك لأسباب طوبو غرافية، ويمكن توصيلها بمحطة معالجة المياه المبتذلة في زحلة. 	اتحاد بلدیات قضاء زحلة	ابراهیم نصر الله
الإدارة البيئية	توصيلها بشبكة زحلة	 توجد منطقة في الفرزل ليست موصلة بمحطة معالجة المياه المبتذلة في فرزل ويجب توصيلها بمحطة معالجة المياه المبتذلة في زحلة. 	بلدية الفرزل	ملحم فايز غصن
	يحتاج المشروع لدعم المنظمات غير الحكومية المحلية أثناء تنفيذ المشروع، وتهدف ورشة العمل لإشراك هذه المنظمات. إلا أن الآلية القانونية التي تحدد طرق إشراكها في تنفيذ المشروع غير متوفرة حالياً.	 قامت منظمة السلام بعدد كبير من الأنشطة خلال العام الماضي، وهي تعمل حالياً على ملفات بيئية عبر 18 لجنة بيئية من المجتمع المدني تتوزع في البلدات (صندوق وكالة التنمية الدولية التابعة للولايات المتحدة). لذلك تريد المنظمة أن تشارك في هذا المشروع لتعزيز التوعية 	منظمة السلام	أسامة ابراهيم

EXECUTIVE SUMMARY

VII. INTRODUCTION

Earth Link and Advanced Resources Development s.a.l. (ELARD) has prepared an Initial Environmental Examination (IEE) and Environmental Management Plan (EMP) for component 1 – package 1 of the Lake Qaraoun Pollution Prevention Project that aims at expanding the sewage collection in Zahle to connect to Zahle Wastewater Treatment Plant (WWTP) (the "Project").

This project aims at implementing certain components of the Business Plan to Combat Pollution at the Qaraoun Lake that was prepared by the Ministry of Environment. As a result of this plan, a follow-up Committee led by the Litani River Authority (LRA) was assigned by the government to follow-up implementation of the plan. The government has requested financial assistance from the World Bank, which is supporting the implementation of the following components:

- 4. Component 1- Improve the collection of municipal sewage
- 5. Component 2- Increase the adoption of Integrated Pest Management (IPM) practices
- 6. Component 3- Technical Studies in Solid Waste Management and Capacity Building and Project Management

This study addresses the impacts of Package 1 (expansion of sewage collection to connect to Zahle WWTP, which is expected to become operational in February 2015) under Component 1.

This project requires an EMP to be submitted to the World Bank as per its Operational Policy 4.01 on environmental assessment and an IEE to be submitted to the Ministry of Environment (MoE) as per decree 8633/2012. In compliance with the Environmental and Social Management Framework (ESMF) prepared for this project, and as agreed with the WB and the MoE, one report that combines the EMP and IEE including the most stringent requirements of both has been prepared. The IEE structure, which is inclusive of EMP outline, has been adopted and the study includes the EMP requirements such as the need for public consultation and disclosure.

The EMP/IEE aims to identify and assess possible impacts resulting from the Project and to propose measures to minimize the significance of negative impacts and maximize the benefits of positive ones.

VIII. LEGAL AND INSTITUTIONAL FRAMEWORK

The IEE is governed by Lebanon's main Environmental Framework Law (Law 444/2002 on Environmental Protection) and the Lebanese EIA decree which has been recently published in the official Gazette as Decree No. 8633 published in the official gazette on August 16, 2012.

The Country Environmental Analysis of Lebanon (CEA)² conducted an assessment of the Lebanese national EIA system and determined the similarities and difference between the national EIA system and the World Bank operational policy OP 4.01 on environmental assessment and the European Commission (EC) EIA Regulations no. 97/11. The assessment showed that the features of the Lebanese EIA system are compatible with most of the World Bank EA Policy (OP 4.01) and the EC EIA regulations.

The main governmental institutions which play a role in the permitting and supervision of the sewer networks construction and operation include the Council for Development and Reconstruction (CDR), Ministry of Energy and Water (MoEW), Bekaa Water Establishment (BWE), Ministry of Public Works and Transport (MoPWT), and Ministry of Environment (MoE). At a regional level, the Municipality of Zahle, Saadnayel, Qaa El Reem, Taalabaya, Ferzol, and Hazzerta municipalities also play a role. The Litani River Authority (LRA) is also the government body mandated to manage the Litani River and is also the head of the Qaraoun Committee.

Main identified national environmental standards and regulations relevant to the Project include, inter alia, the following:

- Ministerial Decision No. 52/1 (1996), MoE, specifying the National Standards for Environmental Quality and the Environmental Limit Values for Air and Water;
- Ministerial Decision No. 8/1 (2001), MoE, updating Decision No. 52/1; setting "Emission Standards for Air Pollutants And Wastewater Discharges from Classified Establishments and Wastewater Treatment Plants";
- Decree 64 (1988), environmental protection against hazardous waste that could harm air, water, biodiversity, soil, and people; states fines for activities that result in pollution and hazards to the environment and public health;
- Decision 320 (1926), related to the protection and use of water bodies belonging to the public domain.

IX. PROJECT DESCRIPTION

The proposed project is aiming at constructing 109 Km of sewer networks in Zahle (including Karak and Ksara), Saadnayel; Quaa El Rim; Taalabaya, Ferzol, and Hezzerta, along the public roads to connect these villages to Zahle's WWTP which is currently under construction (expected to be completed in February 2015). The project includes also the rehabilitation of part of the old network, and the establishment of 6,000 house connections. The project will construct also about 10 km of the main collector that connects the village of Qabb Elias to the planned WWTP in El Marej.

X. DESCRIPTION OF THE ENVIRONMENT

The sewer networks are going to be constructed in Zahle (including Karak and Ksara), Saadnayel, Quaa El Rim, Taalabaya, Ferzol, Hezzerta, and Qabb Elias. These villages are located

² The Country Environment Analysis (CEA) of Lebanon, the World Bank, April 2011

EXECUTIVE SUMMARY

in the caza of Zahle, Bekaa Governorate of Lebanon. The Project's surrounding land-use is shown in Figure 1.

Physical Environment

Climate and Meteorology

Like the rest of Lebanon, Zahle enjoys a typically eastern Mediterranean climate characterized by hot and dry summers, and mild to cool winters where most of the precipitation is concentrated. The climate in Zahle features however some continental characteristics due to the town's altitude and inland location, in the rain shadow of the Lebanon Mountains.

Ambient Air Quality

The literature review revealed a lack of ambient air quality data for the Project site. Since the greater Zahle area is rural, the main potential sources of pollution are traffic (knowing that the study area is not congested) and private generators; air pollution levels are expected to be within applicable standards.

<u>Noise</u>

The noise baseline study consisted of determining and quantifying the existing baseline sound environment and noise sources. Ambient sound pressure levels were measured at 15 locations at along the network route and at nearby receptors that will potentially be affected by the construction and operation phases. Periods of measurement included only daytime conditions, representing the construction working hours during the Project execution. The recorded Leq, exceeded applicable standards for rural residential areas and industrial areas.

Executive Summary

CDR

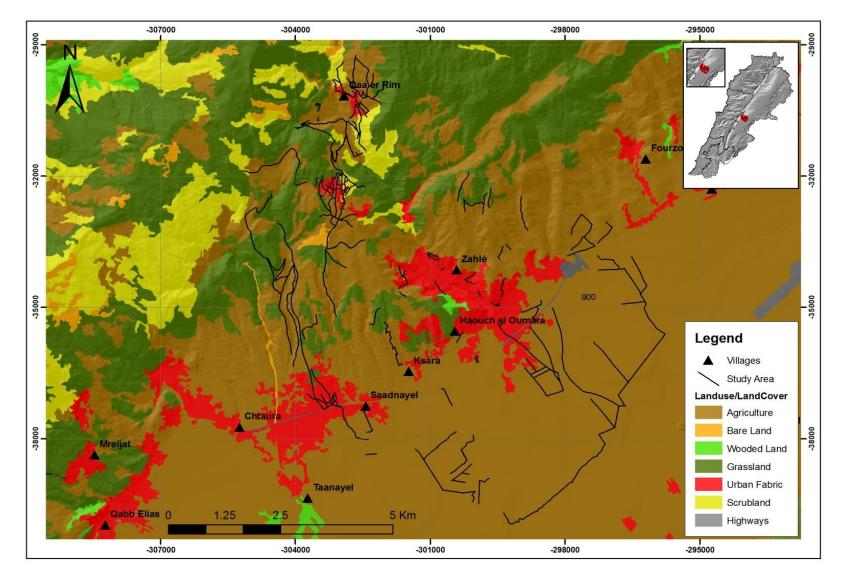


Figure 1 Land Use Map of the Project Area

<u>Biological Environment</u>

The rapid ecological survey was conducted on August 29, 2014 to document baseline conditions. No significant or endangered floral species (i.e. herbal, wood or vegetative cover) were identified along the planned network route.

<u>Geology</u>

The study area is located in Bekaa at around 40km inland from the Mediterranean Sea. It is situated in the cadastral boundaries of Zahle. The geology of the project area was studied over an extent of around 286 km².

<u>Hydrogeology</u>

Each of the formations in the study area exhibits different hydrogeological characteristics. The major aquifers in the study area are the Kesrouane Jurassic Formation (J4), the Sannine-Maameltein Cretaceous Formation (C4-C5), the Eocene Limestone Formation (e2b), the Miocene Limestone Formation (mL) and the Quaternary-Neogene deposits (Q-cg). These formations are fractured in nature with groundwater flowing mainly through the fractures.

The study area has about two (2) rivers and 167 springs, forming the main source of fresh water in the area.

Tectonics and Seismicity

The Study Area lies to the east of the Yammouneh Fault and west of the Rashaya Fault which are the closest faults to the study area.

Socio-economic Environment

The project area falls under the jurisdiction of Zahle, Qaa El Reem, Hazzerta, Ferzol, Taalabaya, Saadnayel, and Qabb Elias municipalities, in the caza of Zahle.

The description of the project area is presented in Table 1

Name of Village	Administrative Setup and Description of the Project Area
Hezzerta	Hezzerta covers an area of 6,778,335 m ² (60% agricultural area and 40% residential area) and is located at an altitude of 1,380 m. The total number of residents is 8,980 residents amongst which 4500 are permanent and 4480 are seasonal residents.
Kaa El Rim	Kaa El Rim is located at an altitude estimated between 1200 and 1900 m and covers an area of 30,000,000 m ² . The total number of residents is 2600 amongst which 2000 are permanent and 600 are seasonal residents.

Table 1 Project Area Description

Name of Village	Administrative Setup and Description of the Project Area
Saadnayel	Saadnayel covers an area of 5,000,000 m ² is located at an altitude of 950 m and is part of the Union of Municipalities of Zahle Caza. The total number of residents is 20,000 amongst which 15,000 are permanent and 5000 are seasonal residents.
Taalabaya	Taablaya, located at an altitude of 900 m, covers an area of 5,000,000 m2 and is part of the Union of Municipalities of Zahle Caza. The total number of residents is about 45,000 amongst which 44,000 are permanent and 1,000 are seasonal residents.
Ferzol	Ferzol, located at an altitude of 900-1000 m, covers an area of 18,000,000 m ² and is part of the Union of Municipalities of Zahle Caza. The total number of residents varies between 6000-7,000.
Zahle	Zahlé is located at an altitude of 1010 m and covers an area of 700000000 m ² . The total number of residents is 220000 amongst which 180000 are permanent and 40000 are seasonal residents.
Qabb Elias	Qabb Elias, located at an altitude of 950 m, covers an area of 32,000,000 m2 and is part of the Union of Municipalities of Central Bekaa in Zahle Caza. The total number of residents is 55,000 amongst which 40,000 are permanent and 15,000 are seasonal residents.

XI. ENVIRONMENTAL IMPACT ASSESSMENT

A summary of environmental impacts before and after implementation of mitigation measures is provided in Table 2 and Table 3.

Table 2	Impact Summary Table with No Mitigation Measures in Place
	impact sommary table will no mingation measures in thace

		Receptors						
Activity / source of the impact		Sound Quality	Ecology	Soil and Groundwater	Surface Water	Socio-Economy	Traffic	Occupational and Public H&S
Construction Phase								
General Construction Activities	2C							
Exhaust and dust emissions	2C							
Site Levelling, Excavation and Soil Compaction Activities	2C	3C	2A	2C		4B	3B	
Preparation of access roads in the valleys					3C			
Accidental Spills of Fuel and Oil and Chemicals			2A	3C	3C			
Inadequate storage of wastewater and solid wastes			2A	3C	3C			

Executive Summary

	Receptors							
Activity / source of the impact	Ambient air quality	Sound Quality	Ecology	Soil and Groundwater	Surface Water	Socio-Economy	Traffic	Occupational and Public H&S
Land acquisition for pipelines construction						4B		
Movement of vehicles to transport people and materials pipeline crossing through the different villages of the project							ЗB	
Job creation						6C		
Increased pressure on existing infrastructure						2A		
Injuries to the public and workers								3B
Operation Phase								
Traffic								
Site Levelling, Excavation, material transportation, and compaction activities		3A				4A		
Change in soil topography				2C				
Accidental Spills of Fuel and Oil and Chemicals				ЗB	2B			
Leakage from pipelines			ЗB	ЗB	2B			
Beneficial impact of providing new sewer networks, and rehabilitation of old network parts						6B		
Excavation of paved roads		ЗA					2A	
Emissions due to Energy and Fuel Consumption	2A							
Increased health and safety risks due to traffic related accidents and open trenches during pipes repair								ЗB
Stop wastewater pollution from connected villages						6B		

LEGEND						
Consequences		Likelihood	Acceptability			
1 – Negligible	4 – Major	A – Low	Beneficial			
2 – Minor	5 – Catastrophic	B – Medium	Negligible with minor mitigation			
3 – Moderate	6– Beneficial	C – High	Acceptable with EMS in place			
			Unacceptable			

EXECUTIVE SUMMARY

				Recept	ors			
Activity / source of the impact	Ambient air quality	Sound Quality	Ecology	Soil And Groundwater	Surface Water	Socio-Economy	Traffic	Occupational and Public H&S
Construction Phase								
General Construction Activities	1C							
Exhaust and dust emissions	1C							
Site Levelling, Excavation, material transportation, and compaction activities	1C	2B	1A	2B			2A	
Preparation of access roads in the valleys					2B			
Accidental Spills of Fuel and Oil and Chemicals			1A	2A	2B			
Inadequate storage of wastewater and solid wastes			1A	2A	2B			
Land acquisition for pipelines construction						ЗB		
Movement of vehicles to transport people and materials pipeline crossing through the different villages of the project							2A	
Injuries to the public and workers								2A
Operation Phase								
Traffic								
Site Levelling, Excavation and Soil Compaction Activities for maintenance		2A						
Change in soil topography				2B				
Accidental Spills of Fuel and Oil and Chemicals				2B	2A			
Leakage from pipelines			3A	2B	2A			
Emissions due to Energy and Fuel Consumption	1A							
Increased health and safety risks due to traffic related accidents and open trenches during pipes repair								2A

Table 3 Impact Summary Table with Mitigation Measures in Place

LEGEND							
Consequences		Likelihood	Acceptability				
1 – Negligible	4 – Major	A – Low	Beneficial				
2 – Minor	5 – Catastrophic	B – Medium	Negligible with minor mitigation				
3 – Moderate	6– Beneficial	C – High	Acceptable with EMS in place				
			Unacceptable				

Proposed mitigations for construction and operation impacts are summarized in Table 4 and Table 5 respectively. The cost of implementing the EMP is roughly estimated around \$100,000.

Component	Impact/source	Mitigation Measures	Indicative Cost	Responsibility
Air Quality	Exhaust emissions from vehicular transport and construction equipment operation	 Inspect all equipment and vehicles to be used for the project prior to their deployment to the site as well as at regular intervals during the construction sequence to identify any emerging leakage incidents during construction; Continually use properly designed, maintained and operated equipment/vehicles by the construction contractor, proper engine fuel mixtures, regularly serviced exhaust emission systems and proper engine tuning. These precautionary measures contribute significantly to a reduction in identified air pollutant emissions; Investigate the environmental benefits of employing environmentally friendly equipment by the contractor, such as machinery with higher fuel efficiency or those equipped with air pollution control devices to minimize exhaust emissions; Avoid idling vehicles and equipment engines that are left running unnecessarily; and Maintain and report monthly fuel consumption records to ensure that the vehicles are running properly and leading to excessive gaseous emissions to air. 	No additional cost	 Contractor's mechanical engineer and environmen tal officer Supervision consultant appointed by CDR Municipality Engineer
	Dust generation from soil disturbance during site excavation and site preparation	 Install sandbags or other erosion control measures to prevent silt runoff to public roadways where applicable; Minimize handling of dusty materials and drop heights for materials transfer to lorries; Ensure site roads are kept regularly damped down, compacted or suitably surfaced to minimize dust emissions 	5000 USD cost of sheets and water for spraying	 Contractor's civil engineer and environmen tal officer Supervision

Table 4 Construction Phase Environmental Management Plan

Executive Summary

Component	Impact/source	Mitigation Measures	Indicative Cost	Responsibility
		 from vehicle use; Implement approved water-spraying procedures as needed; Enforce a maximum speed limit of 20 km/h throughout the work sites; When possible delay compaction activities until the beginning of the wet season or when more water is available; Maintain stockpiles (if any) at minimum heights and forming long-term stockpiles into the optimal shape to reduce wind erosion; and 		consultant appointed by CDR • Municipality Engineer
Noise	Increase in noise level from construction activities	 Cover all incoming and outgoing trucks from the site. Use the quietest available equipment where possible; Equip all internal combustion engine driven equipment with intake and exhaust mufflers that are in good condition and appropriate for the equipment; Operate and maintain all equipment to be used in accordance with manufacturer's instructions for low noise operation. Engine covers will be used at all times; Switch off engines when not in use; Site noisy equipment away from noise sensitive areas and position them behind stockpiles or other barriers to provide acoustic screening; Properly plan deliveries to and from the sites to minimize impacts; Prior to initiating the works near to noise sensitive receivers, notify residents of the plans, including expected duration; Inform staff and workers onsite on the impact of noise and the regulatory requirements; and Control the speed of vehicle movement on site and in the surrounding area. 	10,000 USD (mufflers)	 Contractor's HSE officer Supervision consultant appointed by CDR Municipality Engineer

Executive Summary

Component	Impact/source	Mitigation Measures	Indicative Cost	Responsibility
Ecology	Impacts on biodiversity	 Design a landscape plan that enhances the landscape aesthetic value using local and native population flora; When detected, sensitive species or habitats should be conserved; All waste resulting from construction works, land reclamation, or any other activity should be collected and disposed properly in an allocated disposal site. Littering in the project area and surrounding areas should be prevented; and All affected areas must be replanted with indigenous species appropriate to the respective sites, by agreement with ecological experts. 	1000 USD/month (part time ecological expert during construction phase)	 Contractor's environmen tal officer Supervision consultant appointed by CDR Municipality Engineer
	Temporary or permanent change in topography, soil erosion and collapse from grading, trenching, or excavation	 Dispose of surplus material at designated waste locations; Segregate wastes that can be salvaged and store them temporarily for later use; 		
		 Direct materials that cannot be reclaimed or re-used is to designated dumping areas; Place clear markers indicating the limits of the construction trenches and stockpiling area of excavated materials to restrict the equipment and personnel movement limiting the physical disturbance to land and soils in adjacent areas; 		 Contractor's civil engineer and foreman Supervision consultant appointed by CDR Municipality
Soil and groundwater		 Stabilize the soils in trenches directly after completion of each stage of works where fill should avoid pockets of segregated materials, it should use well-graded materials, and it should be compacted to recognized standards; 		
		 Avoid executing excavation works under aggressive weather conditions; and Erect erosion control barriers around work site during site preparation and construction. 		Engineer
	Change in soil and groundwater quality from poor waste management, and accidental spills and leaks of fuel and Oil	 Store and handle hazardous wastes in appropriate storage facilities; (tanks/containers) and sites; Prepare procedures for storage and handling of hazardous wastes and raw materials (e.g. batteries, chemicals, fuel) as part of the Contractor's Waste Management Plan; 	About 5,000 USD for transportatio n of wastes to the	Contractor's civil engineer and environmen

Executive Summary

Component	Impact/source	Mitigation Measures	Indicative Cost	Responsibility
		 Provide collection trays and absorbent material on site in case of accidental spills; 	designated places	tal officer • Supervision
		 Carry out maintenance, refueling and cleaning of vehicles and equipment at designated sites with adequate leakage prevention (e.g. impermeable surface); 		consultant appointed by CDR
		 In case of any contamination, remove contaminated soil and treat it or disposed of it in a manner appropriate to the type of contamination present; 		Municipality Engineer
		 Prohibit leaving material stockpiled on-site during the rainy season without being covered; 		
		• Execute concrete batching, if required, in designated place where the wastes are contained and transferred to the proper disposal place;		
		 Clean concrete ready-mix vehicles on site in special prepared place where the concrete wastes are contained and disposed in the approved places; 		
		 Provide garbage bins on site for workers to dispose their refuse. Wastes shall be collected regularly and disposed of according to the municipalities' requirements; 		
		 Prepare a hydrotest management plan and get it approved prior to start of Hydrotesting; 		
		 Discharge hydrotest water away from the stockpiled excavation or bedding material in a way that will not cause damage to the adjacent locations; 		
		 Contain wastewater generated by workers during the construction period in septic tanks to be pumped and discharged later into the appropriate designated place; 		
		• Conduct routine inspection and maintenance of equipment for risk minimization;		
		• Store and handle fuels and lubricants within containment facilities (e.g. bunded areas, leak proof trays, etc.) designed to prevent the release of spilled substances to the soil and groundwater environment, and these facilities should be maintained and kept drained of rainwater;		

Executive Summary

Component	Impact/source	Mitigation Measures	Indicative Cost	Responsibility
		 Ensure the presence of trained employees capable of dealing with small scale spill hazards; and 		
		• Ensure the total diversion of the sewer flow before removing old networks pipelines.		

Mitigation Measures

Environmental Assessment Report

Component Impact/source

Surface water

Change in surface water and sediments quality from possible leakage of fuel/ oil/ chemicals and inadequate storage and disposal of wastewater, solid waste (domestic waste and construction waste) and hazardous waste that will be generated from the construction activities.

- Prevent run-off from cleared or disturbed areas into rivers, streams or surface water bodies by using sediment control methods, such as, silt fences, sandbags, hay bales, drop down structures, detention basins, diversion banks, gabions, etc. All erosion and sediment control structures are to be regularly inspected and maintained, whereby the sieving shall be removed and disposed at a designated site;
- Place all spoil from water body crossings in the construction right-of-way at least three (3) meters from the water's edge, or in additional extra work areas. Use sediment barriers to prevent the flow of spoil or heavily silt-laden water into any water body;
- Prohibit leaving trenches through canals that are dry or contain non-moving water at the time of crossing open for more than 24 hours;
- Carry out the pipelines and manholes installation of seasonal streams preferably in the dry season;
- Notify downstream users of water canals of works 10 days prior to the diversion activities if needed;
- Complete streambed and bank stabilization before returning flow to the water body channel; and
- If hydro testing water is to be discharged into water bodies, ensure that the water quality conforms to the applicable guidelines in MoE Decision No. 8/1/2001 (National Standards for Environmental Quality).

 Contractor's civil engineer and environmen tal officer

- Supervision consultant appointed by CDR
- Municipality Engineer

Prepared by ELARD

EXECUTIVE SUMMARY

Indicative Cost Responsibility

Executive Summary

Component	Impact/source	Mitigation Measures	Indicative Cost	Responsibility
Socio economic	Damage to the Existing Infrastructure and Potential Water Pollution	 Trial pits shall be executed along the network route to locate the existing infrastructure components; Sewer lines shall be installed at least 3 meters horizontally from and 0.3 meters lower than existing water main lines; Where the separation requirements cannot be met due to topography, inadequate right-of-way easements, or conflicts with other provisions of these regulations, lesser separation is permissible if: The water main and the sewer are located as far apart as feasible within the conditions listed above; The water main and the sewer are not installed within the same trench; and The sewer line is appropriately constructed to prevent contamination of the water in the main by sewer leakage. 		 Contractor's civil engineer and environmen tal officer Supervision consultant appointed by CDR Municipality Engineer
	Land Acquisition for Pipelines Installation	 contact with a sewer manhole Preparation of a resettlement policy framework (RPF) that: Sets up the criteria of eligibility for compensation and for the different categories of losses and affected persons, Describes the methods used for valuing the eligible assets, Describes institutional arrangements, roles of different institutions involved in resettlement planning, implementation and monitoring, and Describes the methodology for consulting with Project Affected Persons (PAP) Preparation of a resettlement action plan (RAP) to be approved by the CDR and the World Bank. 	20,000 USD 10,000 USD per RAP	• CDR

Executive Summary

Component	Impact/source	Mitigation Measures	Indicative Cost	Responsibility
Traffic	Increase in traffic due to	• Keep traffic to designated roads, position necessary diversion signs, schedule transport of workers and materials to avoid peak hours		 Contractor's HSE officer Supervision consultant appointed by CDR Municipality Engineer
		 Prepare an HSE procedure in accordance with the applicable standards; Prohibit keeping trenches open till the next working day. If this 		 Contractor's HSE officer Supervision consultant appointed by CDR Municipality Engineer
		is deemed necessary, install barriers to avoid falls into the trenches;		
		 Fence off all construction sites to prevent unauthorized access to hazardous areas; 		
Occupational and Public		 Communicate identified hazards to crew members during the site specific orientation at the start of the job and train them on medical emergency response; 	3,000 USD/month (HSE officer) 15,000 USD (Training of the construction team)	
and Public Health		 Post adequate signs throughout the Project area, in visible locations, indicating type of operation and other information and appropriate medical / emergency action response. The signs should be in Arabic; 		
		Keep the site clean and tidy at all times;		
		 Take appropriate measures for the storage, handling, transportation and disposal of all waste material; 		
		 Provide basic training in construction, health and safety, first aid and the environment to the construction team; 		
		During construction activities, take all the necessary measures		

CDR

Executive Summary

Component	Impact/source	Mitigation Measures	Indicative Cost	Responsibility
		 to prevent accidents with awareness training, defining clear procedures and mandating the use of personal protection equipment (PPE), including eye protection, dust masks, hard hats, gloves, high visibility jackets, hearing protection equipment, proper clothing, safety boots, safe ladders, etc.; Reinstate all disturbed services and facilities in a time that will 		
		 cause the least disturbance possible to the community; Develop guidelines for site safety where any excavation, material dumps, soil dumps or other obstructions that are likely to cause injury to any person should be suitably fenced off and at night protected by red warning lights; 		
		 Develop guidelines for the safe transportation, use, and storage of construction vehicles and equipment; 		
		 Handle, store, use and process branded materials in accordance with manufacturer's instructions and recommendations; 		
		 Properly maintain PPE, including cleaning it when dirty and replacing damaged or worn-out equipment. Proper use of PPE should be part of the recurrent training programs for employees and laborers; and 		
		• Ensure that qualified first-aid can be provided at all times. Properly equipped first-aid stations should be easily accessible throughout the work sites.		

Component	Impact/source	Mitigation Measures	Indicative Cost	Responsibility	
Noise	Increase in noise level from maintenance activities	 Prior to initiating the works near to noise sensitive receivers, notify residents of the plans, including expected duration; Switch off equipment and generators when not in use; and Equip all internal combustion engine driven equipment with intake and exhaust mufflers that are in good condition and appropriate for the equipment. 	No additional cost	• MoEW/BWE representative	
Ecology	Impacts on biodiversity from possible leaks in pipelines installed in the valleys	 Continuous monitoring of visible leaks along the pipelines routes in the valleys; and In case of any contamination, stop directly the flow and manage the spill. 	2000 USD /month	 MoEW/BWE representative 	
Soil and groundwater	Temporary or permanent change in topography, soil erosion and collapse from grading, trenching, or excavation	 Stabilize the soils in trenches directly after completion of each stage of works where fill should avoid pockets of segregated materials, it should use well-graded materials, and it should be compacted to recognized standards; and Avoid executing excavation works under aggressive weather conditions. 	No additional cost	 MoEW/BWE representative 	

Table 5 Operation Phase Environmental Management Plan

Executive Summary

CDR EXECUTIVE SUMMARY

Component	Impact/source	Mitigation Measures	Indicative Cost	Responsibility
	Change in soil and groundwater quality from poor waste management, accidental spills and leaks of fuel and oil, and potential spills of raw wastewater from pipelines.	 Continuous monitoring of visible leaks along the pipelines routes; In case of any contamination, remove contaminated soil and treat it or disposed of it in a manner appropriate to the type of contamination present; and Prohibit leaving material stockpiled on-site during the rainy season without being covered. 	2000 USD/.month	• MoEW/BWE representative
Surface water	Change in surface water and sediments quality from possible leakage of fuel/ oil/ wastewater.	 Prevent run-off from cleared or disturbed areas into rivers, streams or surface water bodies by using sediment control methods, such as, silt fences, sandbags, hay bales, drop down structures, detention basins, diversion banks, gabions, etc. All erosion and sediment control structures are to be regularly inspected and maintained, whereby the sieving shall be removed and disposed at a designated site. 	1000 USD/month	• MoEW/BWE representative

XII. CONSULTATION ON THE EMP/IEE

A consultation meeting was held on September 13, 2014 in Chtaura to discuss the findings of the EMP/IEE. Table 6 summarizes the proceedings of the meeting.

CDR

Environmental Assessment Report

Executive Summary

Table 6	Concerns Raised during the Public Consultation Meeting
---------	--

Name	Party	Comment/Question	Answer	Integration of Comments in the Study
Kassem Mathloom	Alkhyara Municipality and Union of Municipalities of the Plain	Some of the presented impacts on groundwater are negative whereas wastewater projects are known to have positive impacts	The overall project impact on groundwater is positive, however, the impacts mentioned in the presentation were related to construction activities and potential leakage of wastewater during operation	
Lawyer Toufik Al Hindi	Zahle and Bekaa Chamber of Commerce and Industry	Now, water networks are being implemented and installed on public roads and in the next phase wastewater networks will be implemented and excavations will be executed again on public roads. There should be a coordination mechanism to avoid re-excavating the roads	bads and in the next s will be implemented executed again on d be a coordination	
Lawyer Nathrat Andokian	Anjar Municipality	• The study doesn't mention the mechanism for coordination with municipalities.	• The main aim of this workshop is to coordinate with municipalities, unions, and organizations, to take their comments and opinions and include them in the study.	The report describes the role of municipalities in implementing the environmental and social management and monitoring plan especially during the construction phase of the project (Section Error! Reference source not found.).
Ibrahim Nasrallah Melhem	Union of Municipalities of Zahle Caza	There is an area in Ferzol that cannot be connected to Ferzol WWTP due to topographical reasons and could be connected to Zahle WWTP. There is an area in Ferzol that is not connected to	The deisgn consultant will visit the area and investigate the possibility of connecting it to Zahle network	The area will be included in the EMP
Fayez Ghoson	Ferzol Ferzol WWTP, and needs to be conne Municipality Zahle WWTP			
Osama Ibrahim	Al Salam Organization	 Salam Organization has had a lot of activities last year and now through 18 environmental committee of the civil society distributed in the villages (USAID Fund) it is working on 	The support of the local NGOs is needed during the implementation of the project and the workshop aim is to involve these NGOs; however, the legal mechanism that	

LAKE QARAOUN POLLUTION PREVENTION PROJECT - EXPANSION OF ZAHLE SEWAGE NETWORKS

Environmental Assessment Report

Executive Summary

Name	Party	Comment/Question	Answer	Integration of Comments in the Study
		environmental files. Therefore the organization would like to be part in this project in promoting awareness	describes the engagement methods during the execution of the project is not available at this stage.	

1 INTRODUCTION

1.1 GENERAL OVERVIEW

Earth Link and Advanced Resources Development s.a.l. (ELARD) has prepared an Initial Environmental Examination (IEE) and Environmental Management Plan (EMP) for component 1 – package 1 of the Lake Qaraoun Pollution Prevention Project that aims at expanding the sewage collection in Zahle to connect to Zahle Wastewater Treatment Plant (WWTP) (the "Project").

This project aims at implementing certain components of the Business Plan to Combat Pollution at the Qaraoun Lake that was prepared by the Ministry of Environment. As a result of this plan, a follow-up Committee led by the Litani River Authority (LRA) was assigned by the government to follow-up implementation of the plan. The government has requested financial assistance from the World Bank, which is supporting the implementation of the following components:

- 1. Component 1- Improve the collection of municipal sewage
- 2. Component 2- Feasibility Studies in Solid Waste Management
- 3. Component 3- Improve the quality of agricultural runoff
- 4. Component 4- Capacity Building and Project Management

This study addresses the impacts of Package 1 (expansion of sewage collection to connect to Zahle WWTP, which is expected to become operational in February 2015) under Component 1.

This project requires an EMP to be submitted to the World Bank as per its Operational Policy 4.01 on environmental assessment and an IEE to be submitted to the Ministry of Environment (MoE) as per decree 8633/2012. In compliance with the Environmental and Social Management Framework (ESMF) prepared for this project, and as agreed with the WB and the MoE, one report that combines the EMP and IEE including the most stringent requirements of both has been prepared. The IEE structure, which is inclusive of EMP outline, has been adopted and the study includes the EMP requirements such as the need for public consultation and disclosure. This report is subsequently referred to as Environmental Assessment (EA) report

The EMP/IEE aims to identify and assess possible impacts resulting from the Project and to propose measures to minimize the significance of negative impacts and maximize the benefits of positive ones.

1.2 EA REPORT OBJECTIVES

The EA is an important decision-making tool to ensure that the environmental hazards and effects of the Project are identified and evaluated prior to its commencement and that appropriate control measures are implemented in a timely manner.

INTRODUCTION

The objectives of this EA study are to:

- Identify applicable Lebanese legislations, policies, standards as well as international treaties, agreements, industry standards and guidelines relevant to the Project;
- Provide a detailed description of Project activities;
- Describe the environmental baseline conditions of the Study Area covering the physical, biological, and socio-economic elements likely to be affected by the proposed Project activities;
- Identify and assess the potential impacts of Project activities on environmental and social resources;
- Identify the nature and extent of any significant potential environmental and social impacts be they positive (beneficial) or negative (adverse), temporary or permanent. This shall include routine (planned) operations and non-routine/accidental (unplanned) events;
- Identify any significant cumulative impacts related to the Project;
- Propose appropriate mitigation measures to minimize the significance of the identified impacts;
- Identify any residual impacts following application of mitigation;
- Identify, assess and specify methods, measures and standards to be included in the detailed design, operation and handover of the Project, which are necessary to mitigate these impacts and reduce them to acceptable levels; and
- Conduct and report on public consultation.

1.3 THE PROJECT PROPONENTS

1.3.1 The World Bank

The World Bank is providing financial assistance to the project. A total of 50 million USD have been allocated to implement the four components of the project, out of which 45 million USD are allocated for Component 1 to improve the collection of municipal sewage. The World Bank shall also provide technical assistance and backstop the implementation of the project.

1.3.2 The Council for Development and Reconstruction (CDR)

The CDR is leading the execution of the project and provides procurement, engineering and supervision services. The CDR shall ensure that the recommendations of this EA study for Zahle wastewater networks are included in the Terms of Reference (TOR) of the contractors executing the construction activities.

The CDR will be also responsible for the expropriation procedures if resettlement is needed during the execution of the project's activities. In addition to that, the CDR will prepare the necessary reports to be submitted to the World Bank (WB) as part of the financing agreement.

1.3.3 The Ministry of Energy and Water (MoEW) and Bekaa Water Establishment (BWE)

MoEW is an institutional partner responsible for water and wastewater management in the country. It shall provide, through the BWE, overall supervision of the implementation of the works and ensure the project is implemented in line with national strategies and plans related to the sector.

1.3.4 The Ministry of Environment (MoE)

The Ministry of Environment shall ensure that environmental safeguards are implemented throughout design, construction and operation of the project. MoE shall ensure that the requirements of Decree 8633/2012 are duly complied with, including reviewing the quality of the EA study and the implementation of the EMP.

1.3.5 Engineering Consultant

Rafik El Khoury and Partners (RELK) consultancy has been assigned by the CDR to provide engineering services to this project and prepare detailed engineering, Bill of Quantity and tender documents for the implementation of the Zahle sewage networks. RELK shall integrated the findings of the EA study into the detailed design; the EMP shall be an integral part of the tender documents.

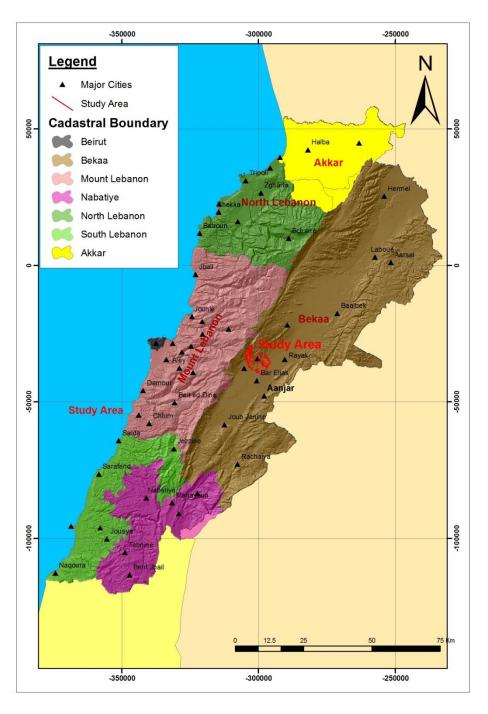
1.3.6 EA Practitioner

ELARD has been assigned by the CDR to act as the environmental and social safeguard consultant for this project. ELARD has prepared the EA study in close coordination with project proponents and other stakeholders.

1.4 BACKGROUND INFORMATION

1.4.1 Project Location

Zahle Wastewater Treatment Plant (WWTP) is currently under construction with funding from the Italian Protocol. The plant is expected to become operational in February 2015 and is designed to serve about 214,000 persons equivalent in 2015 and 300,000 in 2030. The estimated daily average flow for 2015 is 38,000 m³ and 56,000 m³ 2030. The plant will connect to an existing network of about 300 km. The project intends to finance the construction of 109 km of new sewerage network, the rehabilitation of part of the old network, and 6,000 house connections. The project will also construct the main pipeline that connects Qabb Elias to the planned WWTP in EL Marej. The area that will be covered is Greater Zahlé (including Karak and Ksara), Saadnayel; Quaa El Rim; Taalabaya, Ferzol, Hezzerta, and Qabb Elias (Figure 1-1).





1.4.2 Project Need and Objectives

The Litani River is the principal artery of Lebanon, exceeding 170 km in length, and its major water structure is the Qaraoun dam, which forms the Qaraoun Lake (or reservoir). In 1959, the Qaraoun Lake, the largest artificial Lake in Lebanon, was built to produce hydropower, and provide water for irrigation and potable water supply.

The Lake is situated in the West Bekaa at an altitude of 800 m and covers an area of 12 km². The Lake has a capacity to hold 220 million m³. Approximately 70-80% of its storage capacity is used for irrigation and hydropower. The Lake's waters irrigate about 30% of the country's

irrigated land with 1,400 hectares (ha) of the agricultural area in the Bekaa valley and 36,000 ha in the South of Lebanon, and generate electricity in the Markaba (34 Mega Watt (MW)), Awali (108 MW) and Joun (48 MW) hydropower plants.

Pollution is however a serious problem affecting the quality of the Litani River and the Qaraoun lake. Despite the current water uses, the Litani River and the Qaraoun Lake are polluted by four major sources, i.e., municipal wastewater, industrial wastewater, solid waste and agricultural chemicals including non-degradable pesticides. Pollution from the above sources led to deterioration of water quality in the Litani River and Qaraoun Lake which are now contaminated with high concentrations of ammonia, nitrites and fecal coliforms, urban runoff (TPH) and organic industrial pollution, such as phenols and TPH. Lake Qaraoun was found to exceed the world average concentrations in lakes with regard to metals such as Arsenic (As), Cadmium (Cd), Mercury (Hg) and Vanadium (V) which has resulted in making the lake unsuitable for drinking and contact water sports, and fit for irrigation only with restrictions (ELARD 2011).

To address this critical situation, the Ministry of Environment of the Government of Lebanon (GoL) has completed a Business Plan which identifies the major sources of pollution in the Qaraoun Lake and recommends appropriate solutions including detailed prioritized investments for each polluting sector. The GoL has requested the WB to provide financial and technical assistance for some activities of the business plan.

1.5 EA REPORT STRUCTURE

The EMP/IEE report consists of the following sections:

- Introduction;
- Institutional and Regulatory Framework;
- Project Description;
- Environmental Baseline Study;
- Public Participation;
- Environmental and Social Impact Assessment;
- Environmental Management Plan;
- References; and
- Appendices.

2 LEGAL AND INSTITUTIONAL FRAMEWORK

2.1 INTRODUCTION

This section presents an overview of public and private institutional stakeholders relevant to the Project, as well as applicable legislation, policies, standards and international treaties and agreements setting the regulatory environmental requirements associated with the Project.

The objective is to ensure compliance not only with Lebanese environmental laws and regulations, but also with relevant international agreements of which Lebanon is signatory and to observe non-statutory corporate standards and good practice guidance.

2.2 INSTITUTIONAL FRAMEWORK RELEVANT TO THE PROTECTION OF THE ENVIRONMENT

Various governmental institutions play a role in the permitting and supervision of the Project. These include the Council for Development and Reconstruction (CDR), Ministries of Public Works and Transport (MoPWT), Environment (MoE), Energy and Water (MoEW), Interior and Municipalities (MoIM), in addition to the Bekaa Water Establishment (BWE). Furthermore, the Litani River Authority (LRA) and the members of the Qaraoun Committee created to followup on the implementation of the business plan to combat pollution will provide oversight to the implementation of the project activities.

At a local level, the municipalities of Zahle, Qaa El Reem, Hazzerta, Taalbaya, Ferzol, and Saadnayel are primary stakeholders in this specific project. The role of the different institutions with a particular focus on environmental protection is summarized in Table 2-1.

Public Administration	Prerogatives	
Council for Development and Reconstruction (CDR)	The CDR will lead the execution of the project and designate competent parties to implement them. The CDR will also supervise the implementation of the Environmental Management and Monitoring Plan (EMMP) and will make sure that the recommendations are included in the Terms of Reference (TOR) of the contractors executing the construction activities.	
	The CDR will be also responsible for the expropriation procedures if resettlement is needed during the execution of component 1 activities. In addition to that, the CDR will prepare the necessary reports to be submitted to the World Bank.	
	MoE is the national competent authority responsible for the protection of the environment in Lebanon.	
Ministry of Environment (MoE)	MoE is responsible for reviewing the IEE report for the Project and for issuing the conditions for approval of the Project. Upon approval of the IEE, MoE is responsible to enforce and supervise the implementation of the Environmental Management and Monitoring Plan (EMMP).	

Legal and Institutional Framework

Public Administration	Prerogatives	
Ministry of Energy and Water (MoEW)/ Bekaa Water Establishment (BWE)	The MoEW, through the Bekaa Water and Wastewater Establishment (BWE), is responsible for wastewater and potable water management. The MoEW will be responsible for approving the design of wastewater networks, and other matters related to water resources management. The BWE will monitor the EMP/IEE recommendations for the project activities during the operation phase.	
Ministry of Interior and Municipalities (MoIM)	MoIM manages the affairs of Municipalities and Unions of Municipalities and stops all kinds of infractions and violations, and oversees local authorities' affairs and operations.	
Ministry of Public Works and Transportation (MoPWT)	According to Decree 13379/1998, the Directorate General of Roads and Buildings of the MoPWT is responsible for the inspection of sewage networks. Moreover, public roads fall under the MoPWT's authority. Consequently, it is important to coordinate with the MoPWT when implementing the project.	
Municipalities concerned by	The Municipalities will supervise the implementation of the EMMP and particularly the EMP/IEE recommendations related to the activities of the current project.	
the project	The municipality is responsible to manage complaints from local residents and may be involved if complaints are received during Project implementation.	
Litani River Authority (LRA)	LRA has overall responsibility for the management of the Litani River and the Qaraoun lake. It shall oversee the implementation of this project which contributes to the protection of the quality of the river and the lake.	

2.3 RELEVANT LEBANESE REGULATIONS AND STANDARDS

2.3.1 Overview of the Legal Framework in Lebanon

The Lebanese Constitution represents the strongest legislative text in Lebanon and when in contradiction with the Constitution, a proposed legislation(s) cannot be issued. International treaties/agreements ratified by Lebanon have the second priority in the Lebanese legislative framework. The legal structure in Lebanon is shown in Figure 2-1.

LEGAL AND INSTITUTIONAL FRAMEWORK

Constitution

International Treaties/ Agreements

Laws:

Laws are passed by the Lebanese Parliament. The Council of Ministers or deputies propose a project of law that is discussed by the appropriate parliamentary committees prior to being promulgated in a plenary parliamentary session. Environmental legislations are generally reviewed and assessed by the Parliamentary committees dealing with Agriculture, Tourism, Environment, and Municipalities as well as Public Works, Transportation, Energy and Water, and Planning and Development.

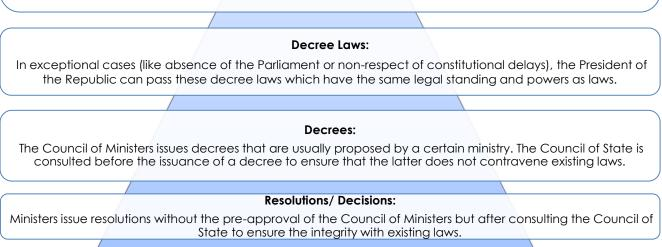


Figure 2-1 Hierarchy of Legislation in Lebanon

2.3.2 Synopsis of the Legislative Framework for Environmental Protection

Until 2012, Lebanese environmental regulations were generally scarce with some dating back several decades. In 2012, 4 laws and 4 decrees drafted in the past decade were approved by the Council of Ministers, and laws are currently being studied by relevant parliamentary committees. Table 2-2 presents an overview of the main environmental legislations found in Lebanon dealing with the management of water resources, solid waste and wastewater as well as air quality and pollution control; these legislations are listed in reverse chronological order.

Table 2-2 Summary of Relevant Environmental Legislations

2014Law 251Designating General Attorneys and Judges for investigating environmental lingation cases2012Environmental Prosecutor Draft LawEstablishing an Environmental Prosecutor2012Air Act Draft LawProtection of Air Quality2012Decree 8157Establishing the National Council for the Environmental appearing its mandates and organization2012Decree 8633Establishing the National Council for the Environmental appearing its mandates and organization2012Decree 8633Strategic Environmental Assessment of Policies, Plans and Programs in the public sector2011Circular 10/1Monitoring the operation and exploitation of generators2009Decree 8213Strategic Environmental Assessment of Policies, Plans and Programs in the public sector2010Decree 8213Strategic Environmental Assessment of Policies, Plans and Programs in the public sector2009Decree 2275Is divisions and departments.2000Decree 2275Is divisions and departments.2001Law 640Construction Law - Amendment of the Decree-law 148/832002Law 640Construction Law - Amendment of the Decree-law 148/832003Law 58Environmental Innit Values for Air and Water1994MoE Decision 5/1Review of "Initial Environmental Quality and the Environmental Limit Values for Air and Water1995Law 58Explorigring the National Standards for Environmental Quality and the Environmental Limit Values for Air and Water1995Law 640Decree-Law 702006Decree-Law 70Specifying	Year	Law / Decree	Relevant Provisions		
2012 Prosecutor Draft Law Establishing on Environmental Prosecutor 2012 Air Act Draft Law Protection of Air Quality 2012 Decree 8157 Establishing the National Council for the Environment and specifying its manadates and organization 2012 Decree 8633 The EIA decree is under the Framework of Environmental Law. It sipulates the EIA procedures and regulations related to all development Projects that have a potential impact on the environment. 2011 Decree 8213 Strategic Environmental Assessment of Policies, Plans and Programs in the public sector 2011 Circular 10/1 Monitoring the operation and exploitation of generators 2009 Decree 2275 Application Decree on the Organization and mandates of the MoE, its divisions and departments. 2004 Law 690 Construction Law - Amendments and norms for the protection of coastal zone, river beds and different water resources taking into account the protection Law - Amendment of the Decree-law 148/83 2002 Law 444 Environment Protection Law 2003 MoE Decision 5/1 Review of "Initial Environmental Quality 2014 Law 58 Expropridition tow winch was modified later on by the Law enacted on 12/08/2006 2020 Law 646 Construction Law - Amendmental Examination" report	2014	Law 251			
2012 Decree 8157 Establishing the National Council for the Environment and specifying its mandates and organization 2012 Decree 8633 The EIA decree is under the Framework of Environmental Law. It stipulates the EIA procedures and regulations related to all development Projects that have a potential impact on the environment. 2012 Decree 8633 Strategic Environmental Assessment of Policies, Plans and Programs in the public sector 2011 Circular 10/1 Monitoring the operation and exploitation of generators 2009 Decree 2275 Application Decree on the Organization and mandates of the MoE, its divisions and departments. 2005 Law 690 Carcount the organization of the environment and the conservation of its natural resources. 2004 Law 646 Construction Law – Amendment of the Decree-law 148/83 2005 Law 646 Construction Law – Amendment of the Decree-law 148/83 2001 MoE Decision 8/1 National Standards for Environmental Quality 2019 MoE Decision 5/1 Review of "Initial Environmental Quality 2019 Law 58 Expropriation law which was modified later on by the Law enacted on 1/2/08/2006 2011 MoE Decision 52/1 Specifying the National Standards for Environmental Quality and the Environmental Quality and the Environmental Qua	2012		Establishing an Environmental Prosecutor		
2012 Decree 8137 its mandates and organization 2012 Decree 8633 The EIA decree is under the Framework of Environmental Law. It stipulates the EIA procedures and regulations related to all development Projects that have a potential impact on the environment. 2012 Decree 8213 Strategic Environmental Assessment of Policies, Plans and Programs in the public sector 2011 Circular 10/1 Monitoring the operation and exploitation of generators 2009 Decree 2275 Application Decree on the Organization and mandates of the MoE, its divisions and departments. 2005 Law 690 Law on the Organization of the MoE. The Law gives the MoE the prerogative to set the standards and norms for the protection of coastal zone, river beds and different water resources taking into account the protection Law 2004 Law 646 Construction Law – Amendment of the Decree-law 148/63 2001 MoE Decision 5/1 Review of "Initial Environmental Quality 1996 MoE Decision 52/1 Specifying the National Standards for Environmental Quality and the Environmental Unal Unal Values for Air and Water 1991 Law 58 Expropriation law which was modified later on by the Law enacted on PL/2006 1983 Decree-Law 69 Decree-law of ultages, restructuring of old neighborhoods and field neighborhoods and those destroyed by disasters 1983 Decree-Law 68 Corganizing dilling to extend lines of public services in roads cycleral laxel law for give and envin built-up ar	2012	Air Act Draft Law	Protection of Air Quality		
2012Decree 8633stipulates the EIA procedures and regulations related to all development Projects that have a potential impact on the environment.2012Decree 8213Strategic Environmental Assessment of Policies, Plans and Programs in the public sector2011Circular 10/1Monitoring the operation and exploitation of generators2009Decree 2275Application Decree on the Organization and mandates of the MoE, its divisions and departments.2005Law 690Law on the Organization of the MoE. The Law gives the MoE the proregative to set the standards and norms for the protection of costal zone, river beds and different water resources taking into account the protection of the environment and the conservation of its natural resources.2004Law 646Construction Law - Amendment of the Decree-law 148/832005Law 644Environment Protection Law2006Decision 5/1Review of "Initial Environmental Examination" report2007MoE Decision 52/1Specifying the National Standards for Environmental Quality2018Law 58Expropriotion law which was modified later on by the Law enacted on 12/08/20062019Decree-Law 70Related to land use planning, including allotment and conjunction or expansion of cities and vilages, restructuring of old neighborhoods and new built-up areas for aesthetic or sanitary purposes, rehabilitation of old neighborhoods and those destroyed by disasters2018Decree-Law 68Organizing dilling to extend lines of public services in roads and new built-up areas for aesthetic or sanitary purposes, rehabilitation of old neighborhoods and those destroyed by disasters	2012	Decree 8157			
2012Decree 8213in the public sector2011Circular 10/1Monitoring the operation and exploitation of generators2009Decree 2275Application Decree on the Organization and mandates of the MoE, its divisions and departments.2005Law 690Law on the Organization of the MoE. The Law gives the MoE the prerogative to set the standards and norms for the protection of coastal zone, river beds and different water resources taking into account the protection of the environment and the conservation of its natural resources.2004Law 646Construction Law – Amendment of the Decree-law 148/832002Law 444Environment Protection Law2003MoE Decision 5/1Review of "Initial Environmental Examination" report2004MoE Decision 5/1Specifying the National Standards for Environmental Quality2019MoE Decision 52/1Specifying the National Standards for Environmental Quality and the Environmental Limit Values for Air and Water2019Law 58Expropriation law which was modified later on by the Law enacted on 12/08/20061983Decree-Law 70Related to land use planning, including allotment and conjunction (ist, ex, etc) of and in residential areas, guidelines for landscaping, expansion of cities and villages, restructuring of old neighborhoods and new built-up areas for aesthetic or sanitary purposes, rehabilitation of old neighborhoods and those destroyed by disasters1983Decree-Law 68Organizing drilling to extend lines of public services in roads and new built-up areas for aesthetic or sanitary purposes, rehabilitation of old neighborhoods and those destroyed by disasters1983	2012	Decree 8633	stipulates the EIA procedures and regulations related to all development Projects that have a potential impact on the		
2009Decree 2275Application Decree on the Organization and mandates of the MoE, its divisions and departments.2005Law 690Law on the Organization of the MoE. The Law gives the MoE the prerogative to set the standards and norms for the protection of coastal zone, river beds and different water resources taking into account the protection of the environment and the conservation of its natural resources.2004Law 646Construction Law – Amendment of the Decree-law 148/832002Law 444Environment Protection Law2003Decision 5/1Review of "Initial Environmental Examination" report2004MoE Decision 8/1National Standards for Environmental Quality1996MoE Decision 52/1Specifying the National Standards for Environmental Quality and the Environmental Limit Values for Air and Water1991Law 58Expropriation law which was modified later on by the Law enacted on 12/08/20061983Decree-Law 70Related to land use planning, including allotment and conjunction (if expansion of cities and villages, restructuring of old neighborhoods and new built-up areas for aesthetic or sanitary purposes, rehabilitation of old neighborhoods and new built-up areas for aesthetic or sanitary purposes, rehabilitation of old neighborhoods and new built-up areas for aesthetic or sanitary purposes, rehabilitation of old neighborhoods and new built-up areas for aesthetic or sanitary purposes, rehabilitation of old neighborhoods and those destroyed by disasters1983Decree-Law 68Organizing dilling to extend lines of public services in roads ard new built-up areas for aesthetic or sanitary purposes, rehabilitation of old neighborhoods and those destroyed by disas	2012	Decree 8213			
2009Decree 22/3its divisions and departments.2005Law 690Law on the Organization of the MoE. The Law gives the MoE the prerogative to set the standards and norms for the protection of coastal zone, river beds and different water resources taking into account the protection of the environment and the conservation of its natural resources.2004Law 646Construction Law – Amendment of the Decree-law 148/832002Law 444Environment Protection Law2003Decision 5/1Review of "Initial Environmental Examination" report2004MoE Decision 8/1National Standards for Environmental Quality1996MoE Decision 52/1Specifying the National Standards for Environmental Quality and the Environmental Limit Values for Air and Water1991Law 58Expropriation law which was modified later on by the Law enacted on 12/08/20061983Decree-Law 70Related to land use planning, including allotment and conjunction expansion of cities and villages, restructuring of old neighborhoods and new built-up areas for aesthetic or sanitary purposes, rehabilitation of old neighborhoods and those destroyed by disasters1983Decree-Law 68Organizing drilling to extend lines of public services in roads late_i state_i late_i state_i	2011	Circular 10/1	Monitoring the operation and exploitation of generators		
2005Law 690prerogative to set the standards and norms for the protection of coastal zone, river beds and different water resources taking into account the protection of the environment and the conservation of its natural resources.2004Law 646Construction Law – Amendment of the Decree-law 148/832002Law 444Environment Protection Law2003Decision 5/1Review of "Initial Environmental Examination" report2004MoE Decision 8/1National Standards for Environmental Quality1996MoE Decision 52/1Specifying the National Standards for Environmental Quality and the Environmental Limit Values for Air and Water1991Law 58Expropriation law which was modified later on by the Law enacted on 12/08/20061983Decree-Law 70Related to land use planning, including allotment and conjunction (expansion of cities and villages, restructuring of old neighborhoods and new built-up areas for aesthetic or sanitary purposes, rehabilitation of old neighborhoods and those destroyed by disasters1983Decree-Law 68Organizing drilling to extend lines of public services in roads Lixel, excluding cities of using including to extend public water pipes1977Law 118 article 74License for digging roads to extend public water pipes	2009	Decree 2275			
2002Law 444Environment Protection Law2002Decision 5/1Review of "Initial Environmental Examination" report2001MoE Decision 8/1National Standards for Environmental Quality1996MoE Decision 52/1Specifying the National Standards for Environmental Quality and the Environmental Limit Values for Air and Water1991Law 58Expropriation law which was modified later on by the Law enacted on 12/08/20061983Decree-Law 70Related to land use planning, including allotment and conjunction (نجم وقرز)1983Decree-Law 69Decree-law on urban planning1983Decree-Law 68Organizing drilling to extend lines of public services in roads taiting including to extend lines of public services in roads taiting including extend lines of public services in roads1987Law 118 article 74License for digging roads to extend public water pipes	2005	Law 690	prerogative to set the standards and norms for the protection of coastal zone, river beds and different water resources taking into account the protection of the environment and the conservation of		
2002Decision 5/1Review of "Initial Environmental Examination" report2001MoE Decision 8/1National Standards for Environmental Quality1996MoE Decision 52/1Specifying the National Standards for Environmental Quality and the Environmental Limit Values for Air and Water1991Law 58Expropriation law which was modified later on by the Law enacted on 12/08/20061983Decree-Law 70Related to land use planning, including allotment and conjunction expansion of cities and villages, restructuring of old neighborhoods and new built-up areas for aesthetic or sanitary purposes, rehabilitation of old neighborhoods and those destroyed by disasters1983Decree-Law 69Decree-law on urban planning1983Decree-Law 68Organizing drilling to extend lines of public services in roads urd built-up areas for allow on urban planning1983Decree-Law 68License for digging roads to extend public water pipes	2004	Law 646	Construction Law – Amendment of the Decree-law 148/83		
2001MoE Decision 8/1National Standards for Environmental Quality1996MoE Decision 52/1Specifying the National Standards for Environmental Quality and the Environmental Limit Values for Air and Water1991Law 58Expropriation law which was modified later on by the Law enacted on 12/08/20061983Decree-Law 70Related to land use planning, including allotment and conjunction (غمر وفرز) of land in residential areas, guidelines for landscaping, expansion of cities and villages, restructuring of old neighborhoods and new built-up areas for aesthetic or sanitary purposes, rehabilitation of old neighborhoods and those destroyed by disasters1983Decree-Law 69Decree-law on urban planning1983Decree-Law 68Organizing drilling to extend lines of public services in roads zi ظرم أشغال الحفر ليد خطوط الخدمات العامة في الطرق وبر احتها1977Law 118 article 74License for digging roads to extend public water pipes	2002	Law 444	Environment Protection Law		
1996MoE Decision 52/1Specifying the National Standards for Environmental Quality and the Environmental Limit Values for Air and Water1991Law 58Expropriation law which was modified later on by the Law enacted on 12/08/20061983Decree-Law 70Related to land use planning, including allotment and conjunction (cima etc.)1983Decree-Law 69Decree-law on urban planning1983Decree-Law 68Organizing drilling to extend lines of public services in roads rate, etc.)1983Law 118 article 74License for digging roads to extend public water pipes	2002	Decision 5/1	Review of "Initial Environmental Examination" report		
1996Moe Decision 52/1Environmental Limit Values for Air and Water1991Law 58Expropriation law which was modified later on by the Law enacted on 12/08/20061983Decree-Law 70Related to land use planning, including allotment and conjunction (نضم وفرز) of land in residential areas, guidelines for landscaping, expansion of cities and villages, restructuring of old neighborhoods and new built-up areas for aesthetic or sanitary purposes, rehabilitation of old neighborhoods and those destroyed by disasters1983Decree-Law 69Decree-law on urban planning1983Decree-Law 68Organizing drilling to extend lines of public services in roads urclawing explanation law for diagong roads to extend public water pipes	2001	MoE Decision 8/1	National Standards for Environmental Quality		
1991Ldw 58on 12/08/20061983Decree-Law 70Related to land use planning, including allotment and conjunction (ضم وفرز) of land in residential areas, guidelines for landscaping, expansion of cities and villages, restructuring of old neighborhoods and new built-up areas for aesthetic or sanitary purposes, rehabilitation of old neighborhoods and those destroyed by disasters1983Decree-Law 69Decree-law on urban planning1983Decree-Law 68Organizing drilling to extend lines of public services in roads litation enclosed litation of old neighborhoods and those destroyed by disasters1983Decree-Law 68License for digging roads to extend public water pipes	1996	MoE Decision 52/1			
1983Decree-Law 70(متم وفرز) expansion of cities and villages, restructuring of old neighborhoods and new built-up areas for aesthetic or sanitary purposes, rehabilitation of old neighborhoods and those destroyed by disasters1983Decree-Law 69Decree-law on urban planning1983Decree-Law 69Organizing drilling to extend lines of public services in roads العامة في الطرق وبراحتها1983Decree-Law 68Circanizing drilling to extend lines of public services in roads لي الطرق وبراحتها1977Law 118 article 74License for digging roads to extend public water pipes	1991	Law 58			
1983 Decree-Law 68Organizing drilling to extend lines of public services in roads لتظيم أشغال الحفر لمد خطوط الخدمات العامة في الطرق وبراحتها1977 Law 118 article 74License for digging roads to extend public water pipes	1983	Decree-Law 70	(ضم وفرز) of land in residential areas, guidelines for landscaping, expansion of cities and villages, restructuring of old neighborhoods and new built-up areas for aesthetic or sanitary purposes,		
1983 Decree-Law 68 تنظيم أشغال الحفر لمد خطوط الخدمات العامة في الطرق وبراحتها 1977 Law 118 article 74 License for digging roads to extend public water pipes	1983	Decree-Law 69	Decree-law on urban planning		
	1983	Decree-Law 68			
1977 Law 118 article 51 Regulate traffic and public transport	1977	Law 118 article 74	License for digging roads to extend public water pipes		
	1977	Law 118 article 51	Regulate traffic and public transport		

CDR

Legal and Institutional Framework

Year	Law / Decree	Relevant Provisions
1974	Decree 8735	Protection against pollution from solid and liquid waste (prohibiting the digging of wells for the disposal of raw sewage, banning sewage infiltration from septic tanks and the use of untreated sewage for the irrigation of vegetables and some fruit trees), and assigning solid waste management to municipalities
1951	Law 9/11/1951	Soil conservation, reforestation and protection from grazing animals
1943	Decree Law 22	Natural Sites and Landscapes
1939	Law	Protection of Natural Sites and Landscapes in Lebanon
1933	Decree 2761	Provides guidelines related to Wastewater Management and Disposal; related to the pollution caused by the discharge of liquid waste, emphasizes the prohibition of direct or indirect wastewater discharges and waste disposal into water streams.
1932	Decree law 16 L	Mandates the establishment of buffer zones for the protection of all surface and groundwater resources from any type of activity/potential source of pollution. Requirements for buffering are found in Decision 320/26
1926	Decision 320	Related to the protection and use of water bodies belonging to the public domain

2.3.3 EIA Decree and Project Relevance to Environmental Protection Law

The Project is governed by Lebanon's main Environmental Framework Law (Law 444/2002 on Environmental Protection). Law 444 lists different environmental receptors and resources and proposes means for their protection.

The EIA decree 8633/2012 abides by specifications and standard criteria for environmental standards and requirements and sets principles and measures necessary to assess the environmental impact of development Projects. The EIA decree lists all the activities for which EIA or permit conditions are mandatory, and those that require an IEE such as the current Project (refer to Appendices 1, 2 and 3 of EIA decree). The main steps of the EA Implementation Process in Lebanon are summarized in the schematic diagram of Figure 2-2 as described in Appendix 9 of the EIA Decree.

The Country Environmental Analysis of Lebanon (CEA)³ conducted an assessment of the Lebanese national EIA system and determined the similarities and difference between the national EIA system and the World Bank operational policy OP 4.01 on environmental assessment and the European Commission (EC) EIA Regulations no. 97/11. The assessment showed that the features of the Lebanese EIA system are compatible with most of the World Bank EA Policy (OP 4.01) and the EC EIA regulations.

³ The Country Environment Analysis (CEA) of Lebanon, the World Bank, April 2011

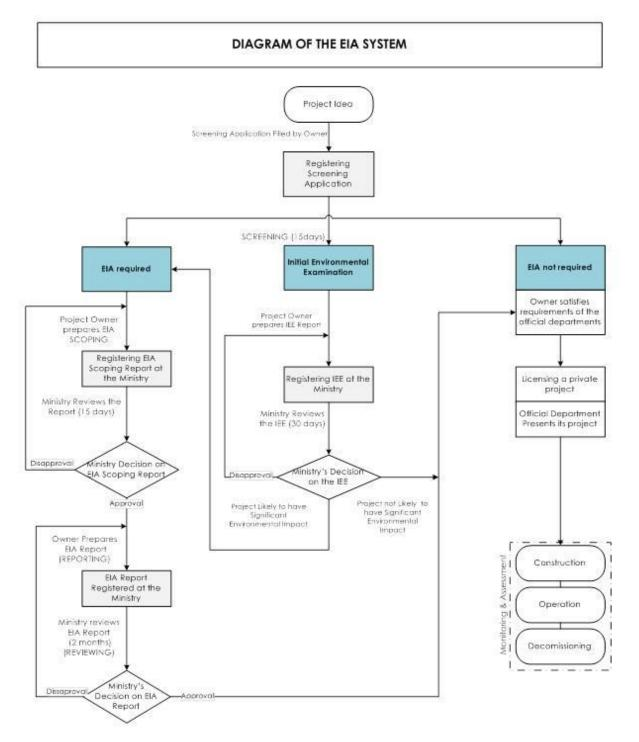


Figure 2-2 Schematic Diagram of the EA Licensing Procedure

2.3.4 Relevant National Environmental Standards

The main legislative texts that stipulate environmental standards in Lebanon are listed in Table 2-3. National emission and discharge standards were established by the MoE in Decision 52/1 dated 1996 and later updated in the Ministerial Decision 8/1 dated 2001. Decree 1039 of 1999 sets permissible standards for drinking water parameters. The relevant national standards are detailed in APPENDIX B and grouped into the following:

- Ambient Air Quality and Stack Emissions;
- Noise;
- Drinking Water Standards;
- Wastewater Emissions and Wastewater Reuse.

Table 2-3 Relevant National Environmental Standards

Relevant Standards*			
Ministerial Dec 52/1 MoE	cision No.	29/7/1996	National Standards for Environmental Quality and Environmental Limit Values for Air, Noise, Water and Soil
Ministerial Dec 8/1, MoE	cision No.	30/1/2001	Updates/replaces Decision 52/1 by developing National Standards for Environmental Quality (NSEQ) related to air pollutants and liquid waste emitted from classified establishments and wastewater treatment plants into receiving water bodies.

2.4 INTERNATIONAL AGREEMENTS, TREATIES, GUIDELINES, AND STANDARDS

2.4.1 International Agreements and Treaties

Lebanon has ratified 50 International Conventions (48 actually in force). Those treaties and conventions which are most relevant to the proposed Project activities are in Table 2-4.

Agreement	Objective	Relevance to Project	
Convention on Biological Diversity, Rio de Janeiro - 1992 Ratified by Lebanon in 1994	 To conserve biological diversity; To use biological diversity in a sustainable way; and To share the benefits of biological diversity fairly and equitably. 	Protection and conservation of biodiversity during construction and operation activities	
Convention to Combat Desertification - 1994 Ratified by Lebanon in 1994	To combat desertification	Control land clearance and Project footprint size	
The Framework Convention on Climate Change, or Global Warming Convention (UNFCCC)– 1992 Ratified by Lebanon in 1994	To achieve stabilization of greenhouse gas concentrations in the atmosphere in order to prevent dangerous anthropogenic interference with climate system	Reduce greenhouse gas emissions from construction and operation activities	

Table 2-4 Ratified or Signed International Agreements Relevant to the Project

CDR

Legal and Institutional Framework

Agreement	Objective	Relevance to Project
Vienna Convention for the Protection of the Ozone Layer – 1985 Montreal protocol on ozone- depleting substances - 1987 and its amendments Ratified by Lebanon between 1993 and 1999	To protect human health and the environment from any activity that modifies the ozone layer Adopt measures to control human activities found to have adverse impact on the ozone layer	Regulate the use of ODS (ozone depleting substances) during all phases of the Project
International Labour Convention No. 139, 120 and 136 Lebanon has ratified 50 International Labor Conventions (48 actually in force)	To prevent vocational risks ensuing from cancer causing materials and tools Deals with sanitation in offices To protect workers against the risks of intoxication ensuing from benzene	Protect workers' health and ensures proper sanitation and hygiene for base camps, work environment and offices

2.4.2 International Guidelines and Standards

The IEE report first refers to national legislation and international conventions ratified by Lebanon. Whenever confronted with a lack of relevant national legislation, international standards are referred to (particularly International Finance Corporation (IFC)/World Bank and European Union (EU) standards). The relevant ambient air quality standards, noise guidelines and Indicative Values for Treated Sanitary Sewage Discharges are provided in APPENDIX B as described in the IFC General EHS Guidelines (2007)⁴.

⁴ International Finance Corporation, (2007), Environmental, Health and Safety Guidelines. General EHS Guidelines, Washington, 2007, pp4.

PROJECT DESCRIPTION

3 PROJECT DESCRIPTION

3.1 PROJECT SITE

The proposed project is aiming at constructing about 109 Km of sewer networks in Zahle (including Karak and Ksara), Saadnayel; Quaa El Rim; Taalabaya, Ferzol, and Hezzerta, along the public roads to connect these villages to Zahle's WWTP which is currently under construction (expected to be completed in February 2015). The project includes also the rehabilitation of part of the old network, and the establishment of 6,000 house connections. The project will construct also about 10 km of the main collector that connects the village of Qabb Elias to the planned WWTP in El Marej.

3.2 PROJECT COMPONENTS

The project includes the construction of 120 km of new sewerage network, 6,000 house connections, and the rehabilitation of part of the old network (Figure 3-1).

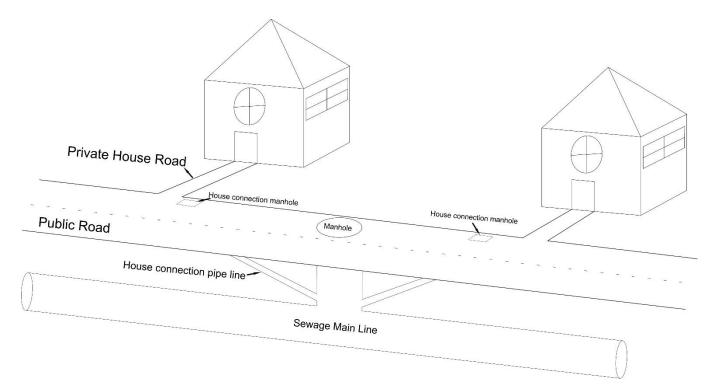


Figure 3-1 Project Components

3.3 CONSTRUCTION PHASE

3.3.1 Construction Schedule and Main Activities

The duration of construction activities for the sewage networks is detailed in Table 3-1.

Project Description

Activity	Duration
Mobilization, materials delivery to site	2 months
Excavation, sand bedding, pipe laying, hydrotesting, backfilling, and reinstatement	20 months
Commissioning	2 months
Total Period	24 months

Table 3-1 Construction Schedule for Sewage Networks

3.3.2 Construction Material

The raw materials that will be used during the construction phase of the project include the following:

- Manhole covers and fittings;
- UPVC/GRP pipes and fittings;
- Reinforced concrete manholes;
- Bedding materials (gravel, sand...);
- Bitumen for asphalt; and
- Lubricants, oil, grease.

Sourcing of bedding materials will be from duly permitted sites; these have not yet been defined and will be defined once the contractor is selected.

3.3.3 Construction Equipment

The quantity of equipment and machinery to be used during the construction phase of the Project is not available at this stage; however, a list of the type of the equipment and machinery to be needed is shown in Table 3-2.

Table 3-2 List of Equipment and Machinery to be used during Construction

Equipment/Machinery
Asphalt saw
Excavator
Bulldozer
Jack hammer
Generator
Air compressor
Roller compactor
Plate compactor
Concrete vibrator
Dump truck

PROJECT DESCRIPTION

Water tanker Fuel tanker Concrete mixer truck	
Concrete mixer truck	
Truck mounted concrete pump + boom arm	
Trencher	
Mobile crane	
Backhoe loader	
Skid steer loader	
Asphalt spreaders/pavers	
Dumper	
Mechanical trowels	
Pickups with Telescopic crane	
Pickups/canters	
4x4 and small cars	
Welding machines (for HDPE, Arc Welding for stee	əl)

3.3.4 Power Supply and Energy Consumption

During the construction phase of the project, power will be needed for:

- Temporary site premises; and
- Concrete vibrators, welding machines.

For each construction site, the needed electricity will be supplied by Electricité Du Liban/Zahle (EDL/Z) and a 60 KVA generator for site offices and two 12 KVA generators that will be moved on site along the excavation corridors will be required.

The fuel consumption during the construction phase is presented in Table 3-3.

Table 3-3 Estimated Fuel Quantities

Item	Quantity (I/day)
60 KVA generator for site premises	107
12 KVA generator for site tools (concrete vibrators, , welding machines)	29.7

The fuel consumption of the equipment and machinery is not available at this stage.

Fuel for the 60 KVA generator will be stored in a 1500 L diesel fuel tank, whereas fuel for the equipment, machines and 12 kVA generators will not be stored on-site and will be outsourced on need-basis.

3.3.5 Water Supply

The water during construction will be needed for concrete batching activities, hydrotesting, compaction and daily domestic use of workers. A 22,000 Liters Polyethylene (PE) tank or two PE tanks each of Size 10,000 L both manufactured locally will be available on site for domestic use, while tankers will supply water from providers in the area for the other activities. It is estimated that the housed 20 workers in addition to the other 25 workers/employees will consume about 4,000 L /day per construction site (each village).

1,500 L/day of water will be consumed for compaction activities in each village. Water consumption quantities for concrete batching activities and hydrotesting are not available at this stage and will be estimated by the selected contractor.

3.3.6 Wastewater Generation during Construction

The domestic wastewater generated during construction is estimated to be 3200 L/day per construction site (each village). Wastewater will be discharged into a septic tank that will be constructed prior to the start of works and will be regularly emptied by service providers.

3.3.7 Solid Waste Management during Construction

A reduce, re-use, recycle strategy will be adopted during construction. Domestic waste generated during this phase will be disposed of along with municipal waste in Zahle's sanitary landfill.

Construction and demolition waste and debris which cannot be recycled will be appropriately disposed of at a location approved by the involved municipalities.

Residual oils from the generator will be recycled. No waste will be left on-site after the completion of construction works. Hazardous wastes from the maintenance activities and use of chemicals (oil grease, bitumen...) shall be disposed in locations to be duly defined in close coordination with the relevant municipalities and the MoE.

3.3.8 Manpower, Transportation, and Security

The number of workers needed varies between 40 and 50 across the construction activities. The average manpower required is 45 workers/day for 24 months. A labor camp will be located on site. There is still a lack of data on the location of the labor camp at this stage of the EA as no contractor has been assigned.

Raw material and generated wastes will be transported to and from the site by dump trucks.

In order to ensure worker health and safety, the Health, Safety and Environmental protection manual of the Supervising consultant will be included in the TORs of the Contractor to be followed during construction.

3.4 OPERATION PHASE

During the operation phase the employees and maintenance teams of the BWE will carry out daily operation and maintenance activities of the wastewater network.

3.4.1 Power Supply and Energy Efficiency Measures

The wastewater network will serve the Zahle (including Karak and Ksara), Saadnayel; Quaa El Rim, Hezzerta and part of Ferzol. For the operation phase, no power will be needed.

3.4.2 Water Supply

No water is needed for the operation and maintenance phase.

3.4.3 Wastewater Management

No wastewater will be generated during the operation/ maintenance phase except in the case of leakage from pipelines. This is further discussed in subsequent sections of the report.

3.4.4 Solid Waste Management

Solid wastes will be generated during maintenance when there will be excavation of the trenches to fix the pipes. Surplus backfilling material shall be transported to designated places to landfills in Zahle.

DESCRIPTION OF THE ENVIRONMENT

CDR

4 DESCRIPTION OF THE ENVIRONMENT

4.1 PROJECT BOUNDARIES / DEFINITION OF THE STUDY AREA

The sewer networks are going to be constructed in Zahle (including Karak and Ksara), Saadnayel, Quaa El Rim, Taalabaya, Hezzerta, Qabb Elias, and part of Ferzol. These villages are located in the caza of Zahle, Bekaa Governorate of Lebanon. An identification of the Project's surrounding land-use is shown in Figure 4-1.

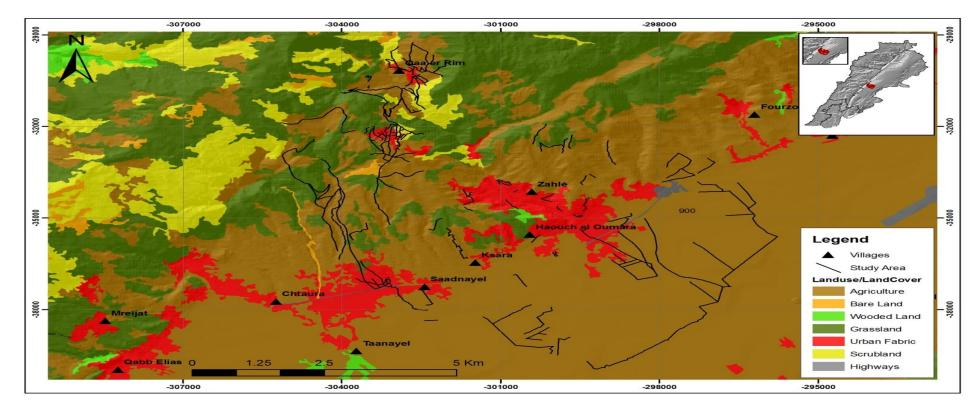


Figure 4-1 Land Use Map in the Project's Area (Source: LNCSR-LMoA, 2002)

CDR

Project's existing pollution sources are shown in Table 4-1. Sensitive receptors include the housing units along the network route, commercial buildings, agricultural plots, Berdawni River, and Litani River.

Pollution Source/ Industry	Approximate shortest distance to the project(m)	Number	Village
Chocolate and sweets	6-10	2	Qaa El Rim
Plastic bottles	90-120	2	Qaa El Rim
Sanitary paper & Corrugated Board	19	1	Qaa El Rim
Alcohol	43	1	Qaa El Rim
Dairy products	9	1	Qaa El Rim
Paper & Cardboard	10-18	2	Qaa El Rim
Quarry	3	1	Zahle
Winery	240	1	Zahle
Ready mix concrete	33-46	2	Zahle
Pepper and grains	22	1	Zahle
Agricultural Machines	10	1	Zahle
Halawa, Tahineh & Turkish delight	16	1	Zahle
Farms Equipment & Steel	15	1	Zahle
Plastic products	15-60	5	Zahle
Natural Juices	59	1	Zahle
Paper	39	1	Zahle
Olive oil Mill and Artificial coal	22	1	Zahle
Metallic products	12-23	5	Zahle
Ice cream	26	1	Zahle
Rock Cutting	31	1	Zahle
Dairy products	14-51	2	Zahle
Farm	47	1	Zahle

Table 4-1 Pollution Sources Surrounding the Project Site

4.2 PHYSICAL ENVIRONMENT

4.2.1 Climate and Meteorology

Zahle enjoys a typically eastern Mediterranean climate characterized by hot and dry summers, and mild to cool winters where most of the precipitation is concentrated. The climate in Zahle features however some continental characteristics due to the town's altitude and inland location, in the rain shadow of the Lebanon Mountains. Data presented below were collected at Houch El Omara Weather Station and Tel Amara Weather Station.

4.2.1.1 <u>Temperature</u>

The study area features more extreme temperatures (i.e. hotter summers and cooler winters) than coastal areas. Average minimal and maximal temperatures recorded between January 2009 and January 2012 are presented in Figure 4-2. Average monthly temperatures ranged between a minimum of 5.39°C in January 2009 and a maximum of 36 °C in August 2010. Peaks of over 30 °C occurred on a few days each summer (July - August).

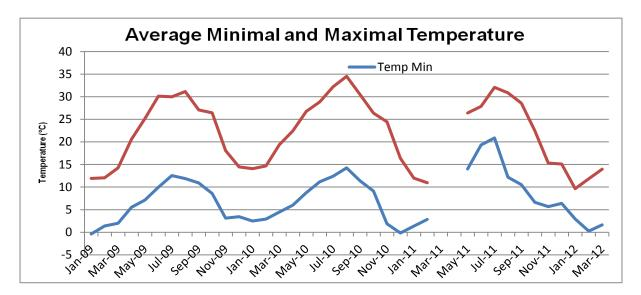


Figure 4-2 Minimum and Maximum Temperatures in Houch el Omara Weather Station (Jan 2009- Jan 2012)

4.2.1.2 <u>Wind</u>

The maximum wind speed reported at the Tel Amara weather station for the period between January 2009 and January 2012 ranged between 3.38 m/sec in November 2010 and 8.46 m/sec in February 2009, while average speed ranged between 0.97m/sec in November 2010 and 2.46 m/sec in June 2010, as illustrated in Figure 4-3Figure 4-3 Average and maximum wind speeds in Tal Amara Weather Station (Jan 2009 – Jan 2012)

CDR

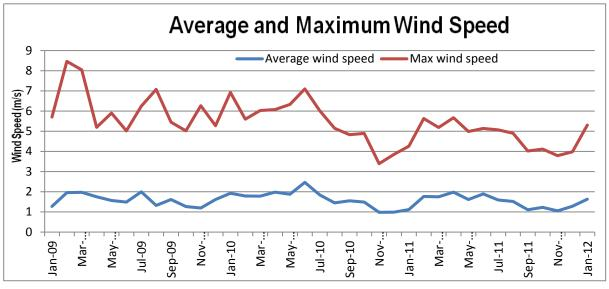


Figure 4-3 Average and maximum wind speeds in Tal Amara Weather Station (Jan 2009 – Jan 2012)

Wind direction results revealed a prevailing yearly average wind blowing from the southwest and northwest almost equally in Zahle area (Figure 4-4).

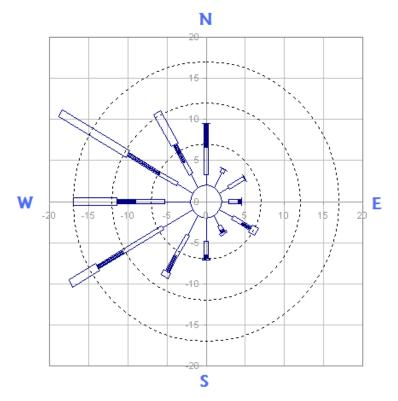


Figure 4-4 Wind Direction at Zahle (Source: MOEW/UNDP/CEDRO, 2011. The National Wind Atlas of Lebanon)

A rainfall map of the Study Area is provided in Figure 4-5, showing that the average yearly precipitation in Zahle is ranging between 500 and 1400 mm/year.

DESCRIPTION OF THE ENVIRONMENT

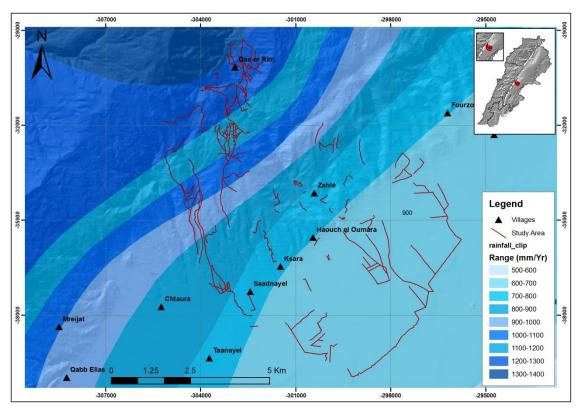


Figure 4-5 Rainfall Map of the Study Area (Source: Plassard, J., 1972)

4.2.2 Ambient Air Quality

Air pollution is defined as the modification of the natural characteristics of the atmosphere by any chemical, physical or biological contaminant such as Particulate Matter (PM), Carbon Monoxide (CO), Ozone, Nitrogen Dioxide (NO₂) and Sulphur Dioxide (SO₂) (WHO, 2011).

Sources of pressures on ambient air quality in Lebanon can be natural phenomena or anthropogenic activities such as transportation (vehicles), energy production (power plants, private generators and gas stations), industrial manufacturing processes, construction, quarries, fireworks, burning tires, open dumping and wars (MoE/UNDP/ECODIT, 2011). The cost of environmental degradation from air pollution related problems in Lebanon is estimated at \$170 million/year (1.02% of the GDP) (World Bank, 2004).

Private cars are excessively used by the Lebanese population for daily commuting, thus, the transportation sector is one of the leading sources of air pollution in the country. Fuels and lubricants used in vehicles are a major source of Particulate Matter (PM), sulphur dioxide (SO₂), Nitrogen Oxides (NO_x), Carbon Monoxide (CO), and carbonyls emissions (Afif et al., 2009; Kouyoumjian & Saliba, 2006; Moussa et al., 2006; Saliba et al., 2006, 2007). Those air pollutants are identified for the risk they represent through long-term or short-term exposure, for their toxicity, or even for their environmental interference.

The literature review revealed a lack of ambient air quality data for the Project site. Since the greater Zahle area is rural, the main potential sources of pollution are traffic (knowing that the study area is not congested) and private generators, air pollution levels are expected to be within applicable standards.

4.2.3 Noise

4.2.3.1 <u>Survey Strategy</u>

Noise measurements were carried out on August 27, 28, and 29 2014 in the project area along the network path during day time to be representative of the working hours of the project construction. The Type 1 sound level meter used complies with the latest IEC standards and American National Standards Institute (ANSI). It was factory-calibrated in April 2013. It was also calibrated before and after each set of measurements according to the manufacturer's guidelines.

The monitoring locations for the noise measurements were selected to be representative of the studied area and away from being influenced by interferences such as wind, impulsive sounds and electromagnetic radiation from high voltage transmission lines. The noise measurement locations are shown in and described in Figure 4-6 and described in Table 4-2.

DESCRIPTION OF THE ENVIRONMENT

CDR

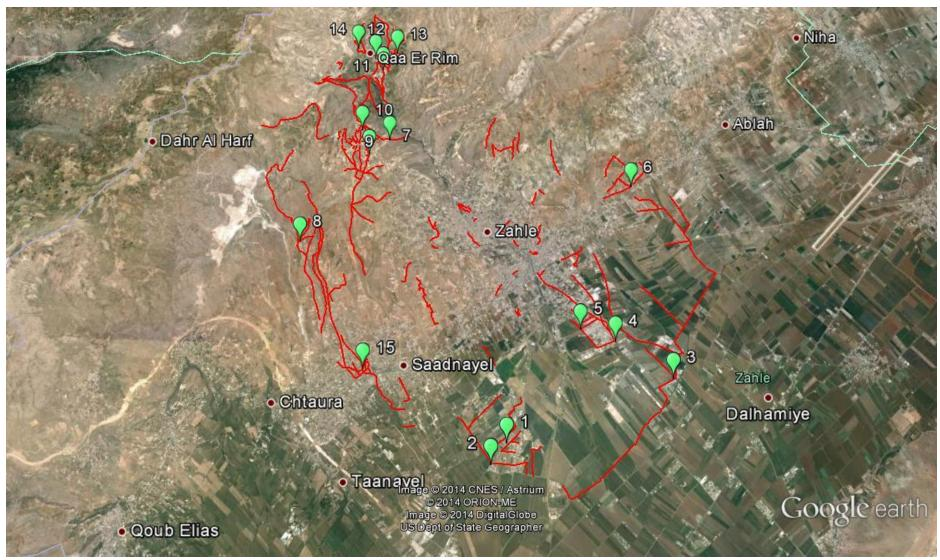


Figure 4-6 Noise Measurement Locations

Monitoring	Coord	dinates		Nearby sources and				
location	Latitude	Longitude	Village	sensitive receptors				
Location 1	33°48'25.23"N	35°54'16.02''E	Saadnayel	Rural residential units				
Location 2	33°48'12.03"N	35°54'3.17''E	Saadnayel	Rural residential units				
Location 3	33°49'3.49"N	35°56'29.20''E	Zahle	Agricultural area				
Location 4	33°49'29.18"N	35°55'46.06''E	Zahle	Industrial area				
Location 5	33°49'38.95"N	35°55'19.81"E	Zahle	Industrial area				
Location 6	33°51'17.96"N	35°56'8.90''E	Zahle	Agricultural area				
Location 7	33°51'54.91"N	35°52'47.80''E	Hazzerta	Rural area/no residents				
Location 8	33°50'44.15"N	35°51'32.96"E	Zahle	Rural residential area				
Location 9	33°51'44.37''N	35°52'30.83''E	Hazzerta	Rural residential units				
Location 10	33°52'2.46"N	35°52'25.10''E	Hazzerta	Rural residential units				
Location 11	33°52'50.74"N	35°52'42.00''E	Qaa El Reem	Rural residential units				
Location 12	33°53'0.10''N	35°52'35.76"E	Qaa El Reem	Rural residential units/school/church				
Location 13	33°52'59.84"N	35°52'55.27''E	Qaa El Reem	Agricultural area				
Location 14	33°53'8.80''N	35°52'20.62''E	Qaa El Reem	Rural residential units				
Location 15	33°49'16.49"N	35°52'24.13''E	Saadnayel	Residential units				

Table 4-2 Description of the Noise Monitoring Locations

4.2.3.2 Sound Monitoring Results

A summary of noise monitoring results is provided in Table 4-3. The measured sound pressure levels were compared to the Lebanese standards for environmental noise as per MoE Decision No. 52/1/1996. The exceedances can be attributed to traffic.

DESCRIPTION OF THE ENVIRONMENT

CDR

				Limit For Ambient	Sound Level Value	es in dB(A)*
Location	Time/Period	Sampling Date (2014)	Area type	Noise Levels dB(A) in Selected Regions (Decision 52/1)	LEQ	Lmax
Location 1	Day Time (7:0018:00)	28-8-2014	Residential areas with some construction sites or commercial activities or located near a road	50 - 60	47.20	73.60
Location 2	Day Time (7:0018:00)	28-8-2014	Residential areas with some construction sites or commercial activities or located near a road	50 - 60	59.00	101.70
Location 3	Day Time (7:0018:00)	29-8-2014	Rural residential area	35 - 45	56.90	95.00
Location 4	Day Time (7:0018:00)	29-8-2014	Industrial	60 - 70	66.20	84.40
Location 5	Day Time (7:0018:00)	28-8-2014	Industrial	60 - 70	51.70	97.70
Location 6	Day Time (7:0018:00)	29-8-2014	Residential areas with some construction sites or commercial activities or located near a road	50 - 60	52.90	67.10
Location 7	Day Time (7:0018:00)	28-8-2014	Rural residential area	35 - 45	51.20	63.00
Location 8	Day Time (7:0018:00)	29-8-2014	Rural residential area	35 - 45	47.50	59.30
Location 9	Day Time (7:0018:00)	29-8-2014	Rural residential area	35 - 45	47.40	57.10
Location 10	Day Time (7:0018:00)	27-8-2014	Rural residential area	35 - 45	68.60	85.50
Location 11	Day Time (7:0018:00)	28-8-2014	Rural residential area	35 - 45	56.70	76.50
Location 12	Day Time (7:0018:00)	27-8-2014	Rural residential area	35 - 45	57.10	74.30
Location 13	Day Time (7:0018:00)	27-8-2014	Rural residential area	35 - 45	53.70	77.00
Location 14	Day Time (7:0018:00)	27-8-2014	Rural residential area	35 - 45	60.20	88.40
Location 15	Day Time (7:0018:00)	29-8-2014	Residential areas with some construction sites or commercial activities or located near a road	50 - 60	50.70	91.70

Table 4-3 Summary of Measured Baseline Sound Level

* Exceedances to the standards are highlighted in bold

4.2.4 Biological Environment

The ecological survey was conducted on August 29, 2014 to document baseline conditions. No significant or endangered floral species (*i.e.* herbal, wood or vegetative cover) were identified along the planned network route. The planned network will be placed along the paved roads and in parallel to the Berdaouni and Litani River. A section of the network (about 8 km) will be installed in seasonal streams.

Flora Species

No 'area of special concern' is located along the planned network route. Areas of special concern include areas designated as having national or international importance, i.e. world heritage sites, wetlands, biosphere reserves, wildlife refuges, or protected areas. No endangered or endemic species, or even critical ecosystems or habitats were recorded during the field visit (Figure 4-7).

The main flora species identified in the Project area and are indicators of site degradation are Calicotome villosa (Vahl) Link, Origanum syriacum L., Poterium spinosum L., Smilax aspera L., Capparis spinosa L., Asparagus acutifolius L., Rhus coriaria L., Salvia fruticosa Miller, Teucrium polium L., Spartium junceum L., Echinops viscosus Reichenb., Sambucus ebulus L.



Figure 4-7 Ecological Survey General Sites Overview

Fauna

No traces of fauna species of high ecological value were observed along the planned network route.

4.2.5 Geological Setting

4.2.5.1 <u>Geology</u>

The study area is located in Bekaa at around 40km inland from the Mediterranean Sea. It is situated in the cadastral boundaries of Zahle. The geology of the project area was studied over an extent of around 286 km² (Figure 4-8 and Figure 4-9).

CDR

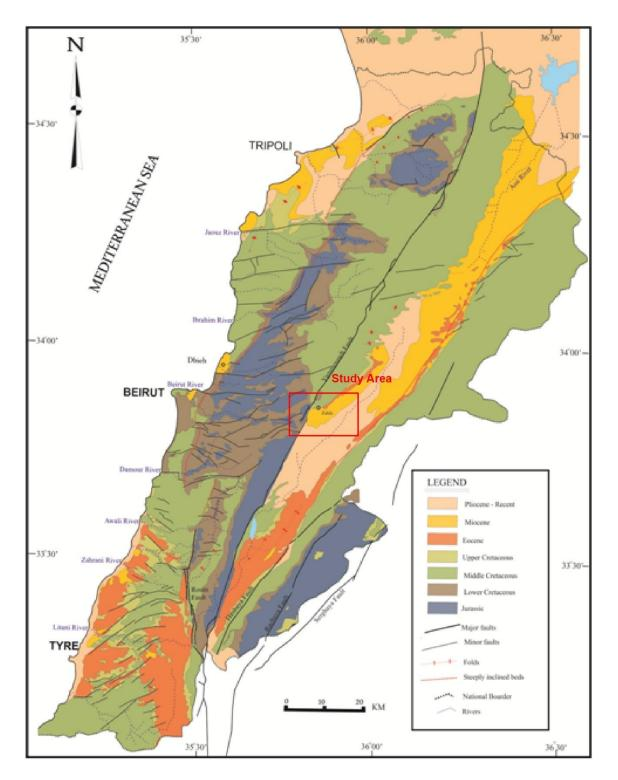


Figure 4-8 General Geological and Tectonic Map of Lebanon Showing the Study Area (Adapted from Dubertret 1/200,000 Map. 1945)

DESCRIPTION OF THE ENVIRONMENT

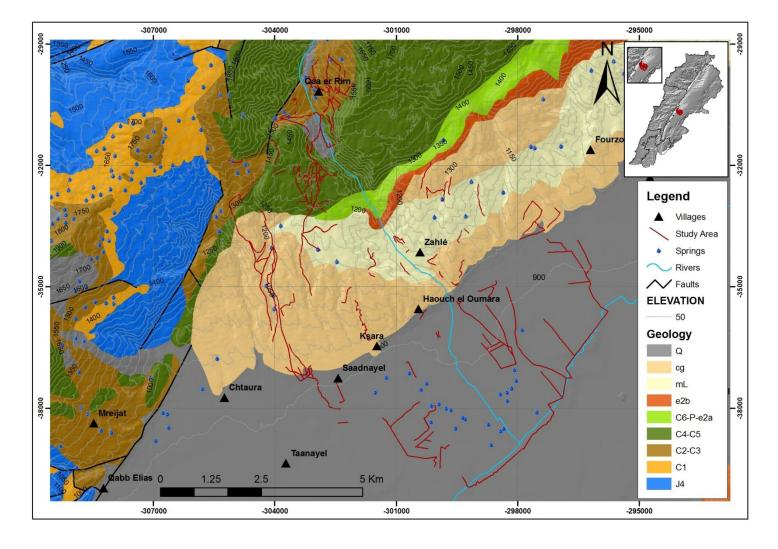


Figure 4-9 Geological Map of the Study Area

(Adapted from Dubertret 1/50,000 Map. 1951)

4.2.5.2 <u>Stratigraphy</u>

Different geological formations are outcropping within the study area, mainly the Quaternary Deposits (Q), the Neogene Conglomerates (cg), the Miocene Limestone (mL), the Eocene Limestone (e2b), the Chekka Formation (C6-P-e2a), the Chouf sandstone (C1), the Aptain-Albian Limestone Formation (C2-C3), the Cretaceous Limestone (Sannine-Maameltein Formation-C4-C5) and the Jurassic Limestone (Kesrouane Formation-J4). The project extend over five (5) different geologic formations; the Quaternary Deposits (Q), the Neogene Conglomerates (cg), the Miocene Limestone Formation (mL), the Sannine-Maameltein Cretaceous Formation (C4-C5) and the Aptain-Albian Limestone Formation (C2-C3).

The lithological characteristics of the above-mentioned formations in the study area are described in the following paragraphs:

The Quaternary-Neogene Deposits (Q-cg) in the study area are composed of two separate distinctive layers: The first is the Neogene conglomerates with calcareous cement and the second is the Quaternary non-consolidated deposits with a clay matrix and silt. This is the most exposed formation in the central and southern part on the study area. The thickness ranges from several tens of meters at the peripheries to more than 1km in the central parts close to the axis of the Bekaa syncline.

The Miocene Limestone (mL) in the study area is mainly composed of marls, Lacustrine marls (continental succession), lacustrine limestone and conglomerates. The thickness of this formation is estimated to reach a maximum of 200m at the core of the syncline.

The Eocene Limestone Formation (e2b) in the study area is mainly composed of Brecia and marly limestone. The thickness of this formation is estimated to range between several tens of meters at the peripheries to around 350-400m towards the core of the Bekaa syncline.

The Chekka Formation (C6) in the study area is composed of white chalk and marly chalk. It lies above the Sannine-Maamiltain Formation and estimated to be around 500m in thickness.

The Sannine-Maameltein Formation (C4-C5) in the study area is composed of well bedded limestone and dolomitic limestone with occasional calcareous shale intercalation, with alternating sequence of limestone and marly. The C4-C5 formation is highly jointed and karstified with an estimated thickness ranging between 700 to 900m. The Sannine-Maamiltain Formation is outcropping in the northern part of the study area.

The Hammana-Mdeirej Formation (C2-C3) is composed of massive fractured cliff forming limestone (C2), and green marls, carbonates with local basalts (C3). It is estimated to be around 300m in thickness.

The Chouf Sandstone Formation (C1) is composed is coarse to fine sandstone with quartz, clay, coal and local volcanic. It is estimated to be around 50m in thickness, mainly outcropping in the western part of the map.

The Kesrouane Jurassic Formation (J4) is primarily composed of karstified, massive to medium bedded limestone units with horizons of dolomitic limestone, thin marly limestone and chert

nodules. It mainly outcrops in the western part of the study area. The thickness of the Kesrouane Jurassic formation is estimated to be around 1000 m.

4.2.5.3 <u>Hydrogeology</u>

Each of the formations exhibits different hydrogeological characteristics. The major aquifers in the study area are the Kesrouane Jurassic Formation (J4), the Sannine-Maameltein Cretaceous Formation (C4-C5), the Eocene Limestone Formation (e2b), the Miocene Limestone Formation (mL) and the Quaternary-Neogene deposits (Q-cg) (Table 4-4). These formations are fractured in nature with groundwater flowing mainly through the fractures.

The study area has about two (2) rivers and 167 springs, forming the main source of fresh water in the area.

Formation Name/ Code	Aquifer Type	Description/Karstification
Quaternary Deposits (Q)	Semi Aquifer	Major porous medium semi-Aquifer. Groundwater might percolate to and from the underlying aquifers.
Neogene Conglomerates (cg)	Semi Aquifer	The conglomerates form a porous medium aquifer where water might leak from the underlying Aquifer
Miocene Limestone (mL)	Aquifer	Acts as an important karstic aquifer under favorable conditions. Groundwater is stored and transmitted in fractures and conduits.
Eocene Limestone (e2b)	Aquifer	Acts as an important aquifer with major karsitification and high recharge. It is mainly present in south Lebanon
Sannine-Maameltein (C4-C5)	Aquifer	These limestone formations represent the major water towers in Lebanon; they are widely exposed and highly karstified. Major recharge of this aquifer is from snow.
Kesrouane Jurassic (J4)	Aquifer	One of the major water towers of Lebanon. It is deeply karstified to the lower units. It is one of the widest exposed units in Lebanon with a thickness of 1000m. Groundwater is stored and transmitted in fractures and conduits

Table 4-4Table showing the major hydrogeological units in the study area

4.2.5.4 <u>Tectonics and Seismicity</u>

Lebanon is located on the eastern coast of the Mediterranean Sea, along the Dead Sea Transform Fault system. The Dead Sea Transform Fault system in Lebanon has several surface expressions, represented in major faults (Yammouneh, Roum, Hasbaya, Rachaya and Serghaya faults), in uplifts as high mountainous terrain (Mount Lebanon and Anti Lebanon), and from the seismic activity record. Recent work has categorized the Lebanese section of the Dead Sea Transform Fault as being a strong seismic activity zone (Khair et al., 2000).

CDR

The Study Area lies to the east of the Yammouneh Fault and west of the Rashaya Fault which are the closest faults to the study area.

In terms of seismicity and according to the United States Geological Survey (USGS) earthquake hazard program, the two recent earthquakes occurred in Lebanon. The first was in off shore Jbail on Sunday May 25, 2014 at 15:22 pm UTC. This earthquake had a magnitude of 3.8 on the Richter scale and occurred at a depth of 22.5 km below the surface. The second took place in Saida area south Lebanon on July 6, 2014 it had a magnitude of 4.0 on Richter scale and occurred at a depth of 9km. (Figure 4-10 and Figure 4-11).

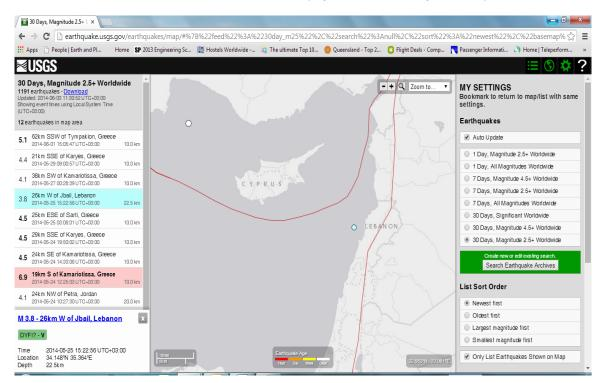
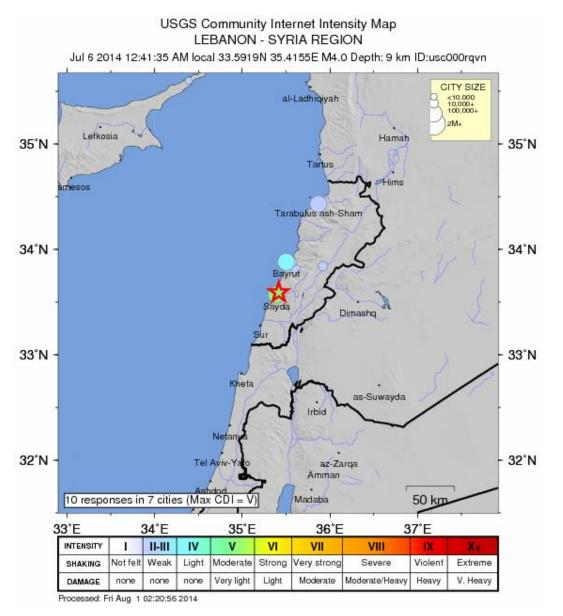


Figure 4-10 Map Showing the Most Recent Earthquake in Lebanon

(source: http://earthquake.usgs.gov)

CDR





(source: http://earthquake.usgs.gov)

A historical seismicity map and a seismic hazard map of the region are presented in Figure 4-12 and Figure 4-12 and respectively.

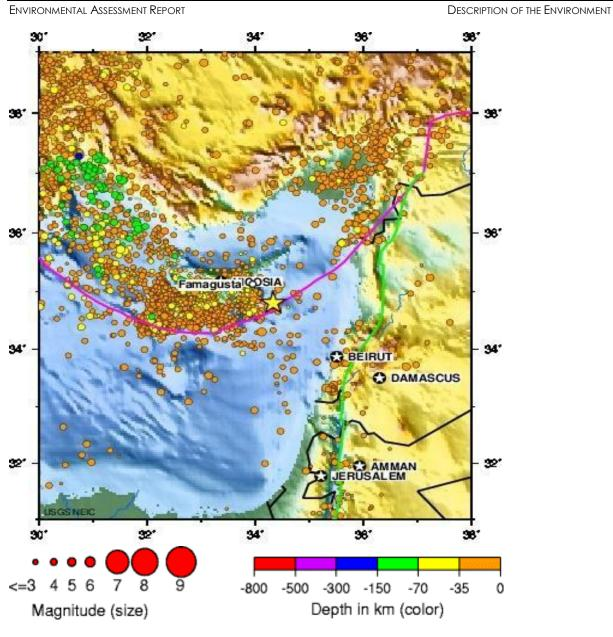
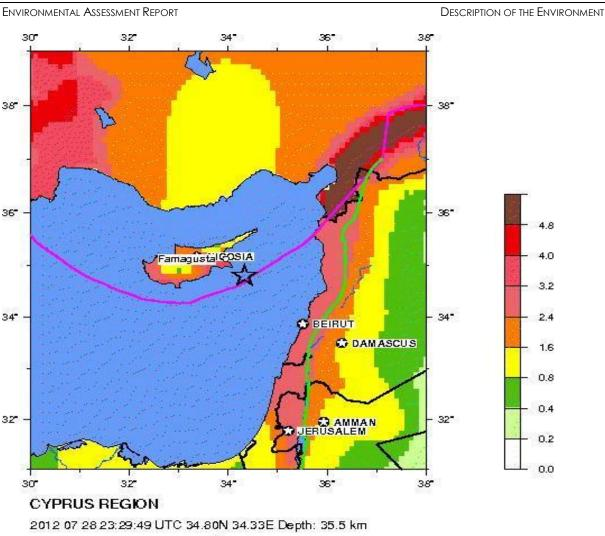


Figure 4-12 Historical Seismicity of the Region (1990 to Present) (Source: http://earthquake.usgs.gov)



Peak Ground Acceleration (m/s²) with 10% Probability of Exceedance in 50 Years

Figure 4-13 Seismic Hazard Map (Source: http://earthquake.usgs.gov)

4.2.6 Socio-Economic Environment

Information about the villages related to this project were obtained through an extensive desk review of databases which hold socio-economic data on the villages, and through field surveys for various IEEs, EIAs in Zahle area that ELARD has prepared.

4.2.6.1 Administrative Setup and Description of the Project Area

The project area falls under the jurisdiction of Zahle, Qaa El Reem, Hazzerta, Taalabaya, Ferzol, Saadnayel, and Qabb Elias municipalities, in the caza of Zahle.

The description of the project area is presented in Table 4-5.

DESCRIPTION OF THE ENVIRONMENT

Name of Village	Administrative Setup and Description of the Project Area							
Hezzerta	Hezzerta covers an area of 6,778,335 m ² (60% agricultural area and 40% residential area) and is located at an altitude of 1,380 m. The total number of residents is 8,980 residents amongst which 4500 are permanent and 4480 are seasonal residents.							
Kaa El Rim	Kaa El Rim is located at an altitude estimated between 1200 and 1900 m and covers an area of 30,000,000 m ² . The total number of residents is 2600 amongst which 2000 are permanent and 600 are seasonal residents.							
Saadnayel	Saadnayel covers an area of 5,000,000 m ² is located at an altitude of 950 m and is part of the Union of Municipalities of Zahle Caza. The total number of residents is 20,000 amongst which 15,000 are permanent and 5000 are seasonal residents.							
Taalabaya	Taablaya, located at an altitude of 900 m, covers an area of 5,000,000 m2 and is part of the Union of Municipalities of Zahle Caza. The total number of residents is about 45,000 amongst which 44,000 are permanent and 1,000 are seasonal residents.							
Ferzol	Ferzol, located at an altitude of 900-1000 m, covers an area of 18,000,000 m ² and is part of the Union of Municipalities of Zahle Caza. The total number of residents varies between 6000-7,000.							
Zahle	Zahlé is located at an altitude of 1010 m and covers an area of 700000000 m ² . The total number of residents is 220000 amongst which 180000 are permanent and 40000 are seasonal residents.							
Qabb Elias	Qabb Elias, located at an altitude of 950 m, covers an area of 32,000,000 m2 and is part of the Union of Municipalities of Central Bekaa in Zahle Caza. The total number of residents is 55,000 amongst which 40,000 are permanent and 15,000 are seasonal residents.							

Table 4-5 Project Area Description

4.2.6.2 <u>Water Supply and Wastewater in the Project Area</u>

The water supply and wastewater infrastructure of the project area is presented in Table 4-6.

Table 4-6 Project Area Water Supply and Wastewater

Name of Village	Water Supply and Waste Water
	Hazzerta's water supply is from 2 public wells located at the boundary of the village and El Berdaouni spring situated in Kaa El Rim, in addition to private water wells.
Hazzerta	Hazzerta has a good sewerage system established in 1997 funded by the state and partially rehabilitated in 2010. Only 70% of the units are connected due to the geographical topography. The sewage is discharged in the Berdaouni River.

Environmental Assessment Report	
---------------------------------	--

Name of Village	Water Supply and Waste Water
Kaa El Rim	Kaa El Rim's water supply is ensured by spring water (El Berdawni spring) located at the North West of the village. The current existing sewage network collects wastewater and dispose it in the Berdawni River.
	Saadnayel's drinking water source is mainly spring water from "Jdita Springs" and private water wells.
Saadnayel	Saadnayel has a good sewerage system established in 1980 funded by the residents and partially rehabilitated in 1998. About 80% of the housing units are connected and the sewage is discharged in the Litani River.
Table	Taablaya's water supply is mainly from spring water (Jdita Springs) and private water wells.
Taalabaya	As for the sanitation service, the sewerage system is in a bad condition and the sewage is directly discharged in the Berdawni River.
	El Ferzol's water supply is from two public wells and a spring (EL Habiss Spring).
Ferzol	Approximately 50% of the houses in EL Ferzol are connected to sewer network where domestic wastewater is diverted into a small WWTP before being discharged in the Litani River.
Zahlé	Zahle's water supply is ensured by 7 public wells, spring water (El Berdaouni spring), and private water wells. Domestic wastewater is collected by means of a sewage network that covers about 90% of the housing units and discharged in the Berdaouni River. Rapid growth of the city requires the rehabilitation of old network pipelines to handle the increasing flow.
	Qabb Elias' water supply is from two public wells, spring water from Ra'ess El Ain, and private water wells.
Qabb Elias	About 90% of the housing units are connected to a sewage network that discharges wastewater into the Litani River.

4.2.6.3 Solid Waste

The waste management infrastructure of the project area is described in Table 4-7.

Name of Village	Waste Management					
Hazzerta	Solid wastes are discharged in a dumping site located in the village, on the internal main road					
Kaa El Rim	Solid wastes are collected by hydraulic trucks then disposed in Zahle's sanitary landfill					

Table 4-7 Project Area Waste Management

DESCRIPTION OF THE ENVIRONMENT

Name of Village	Waste Management						
Saadnayel	Solid wastes are discharged in Zahle's landfill						
Taalabaya	aya The generated solid wastes are disposed in Zahle's sanitary landfill.						
Ferzol	The generated solid wastes are disposed in Zahle's sanitary landfill.						
Zahle	Solid wastes are collected by hydraulic trucks and then disposed in Zahle's sanitary landfill.						
Qabb Elias	The generated solid wastes are disposed in Qabb Elias dump.						

CDR

5 ENVIRONMENTAL IMPACT ASSESSMENT

5.1 IMPACT IDENTIFICATION AND ASSESSMENT METHODOLOGY

5.1.1 Impact Identification

The identification and analysis of impacts consists of appraising the information submitted by the Project Proponent, in conjunction with the baseline information of the site. Impacts from similar projects, as cited by literature, and as documented by ELARD for other similar projects conducted elsewhere, were also examined so as to identify potentially significant impacts on the environment and surrounding communities. After identifying the Project impacts, the IEE evaluates their significance and determines mitigation measures to eliminate/minimize these impacts.

The Leopold matrix was developed to summarize all identified impacts during project construction and operation phases (refer to Table 5-1). The matrix describes the potential impacts through identifying the sources/activities that might have a positive or negative effects.

$\overline{\ }$		PHYS		ENVIRC	ONMENT							BIOLO		L ENVI	RONME	NT						SOCIA		RONME	NT					
Environmental Component Project Component		Agricultural Land	Soil Erosion	Slope Stability	Energy/Mineral Resources	Surface Water Quantity	Surface Water Quality	Groundwater Quantity	Soil & Groundwater Quality	Air Quality	Noise	Aquatic Ecosystems	Wetland Ecosystems	Terrestrial Ecosystems	Endangered Species	Migratory Species	Beneficial Plants	Beneficial Animals	Pest Plants	Pest Animals	Disease Vectors	Public Health	Resource/ Land use	Distribution Systems	Employment	At Risk Population	Migrant Population	Community Stability	Cultural/Religious Values	Tourism/ Recreation
	Excavation and backfilling for pipelines on public roads		-L	-L					-M	-L	-м											-L	-L	-L	+L					
Construction	Compaction									-M	-н											-L			+L					
	Service road preparation, excavation and installation of pipelines in the valleys					-M	-M							-L											+L					
Ŭ	Reinstatement		+L	+L					-L	+M	-н											-L			+M					
	Expropriation for pipelines																											-H		
eration	Operation of pipelines						+H		+H													+H			+M			+H		
Ope	Maintenance of pipelines						-L		-L													-L			+L					

Impact Identification Matrix for the Construction and Operation Phases

5.1.2 Environmental Impact Screening and Assessment

Impact screening involves the examination and evaluation of the change inflicted on the baseline environment as a result of construction and operation activities.

The evaluation approach implemented in this study is a Receptor-Specific Analysis approach addressing the various sources of impacts from the Project's different implementation phases.

The identified impacts are assessed in terms of their significance, reversibility, likelihood of occurrence and geographical and temporal extents. They are classified based on various types of impacts as outlined in Table 5-2.

Direct impacts	Those that arise from activities that form an integral part of the project (e.g. new infrastructure)						
Indirect/ Secondary Impacts	Those that arise from activities not explicitly forming part of the Project (e.g. impacts on nearby residents resulting from a deterioration of water quality due to the operation of the project)						
Cumulative Impacts	Those that result from the incremental impact of an action added to other actions						
Short Term Impacts	Those that last over a relatively brief period						
Long Term Impacts	Those that occur over a fairly prolonged period						
Residual Impacts	Those that will continue to occur even after the implementation of suitable mitigation measures						
Temporary Impacts	Those that persist for a limited period only (reversible), due for example to particular site preparation activities (e.g. noise from excavation works)						
Permanent Impacts	Those that result from an irreversible change to the baseline environment (e.g. land-take for facility operation) or which persist for the foreseeable future (e.g. air emissions from process units operation)						
Positive Impacts	Those that have a beneficial influence						
Negative Impacts Those that have a minor, moderate or major negative influence							

Table 5-2 Impact Classification

5.1.3 Impact Assessment Criteria

Consequence criteria are ranked into six levels of significance as listed in Table 5-3. The likelihood of the occurrence of the impact is then rated according to the criteria outlined in Table 5-4. Based on the level of significance and likelihood of occurrence, the significant risks (impact severities) are identified.

Environmental Impact Assessment

Table 5-3	Consequence	Rating Criteria
-----------	-------------	------------------------

Criteria	Consequence Rating
• Changes that result in a net positive effect to an ecosystem, environment or population	6. Beneficial
 Effect leading to regulatory/high level government intervention; Negative Direction; High magnitude: Severe effect on ecosystem or human receptors; Massive effect over a large area; destruction of sensitive environmental features; Long-term or permanent effect: measurable effect on the livelihood of those using a resource over a period of years; Irreversible effect resulting in extensive, potentially irreparable damage to an environmental or socio-economic component or a site of social or cultural importance. 	5. Catastrophic
 Effect likely to result in regulatory intervention/action; Negative Direction; High magnitude: area of effect is extensive and/or encompasses an area that supports a statistically significant proportion of a population or ecosystem; Impact of regional significance on sensitive environmental features; Long-term or continuous effect resulting in substantial adverse changes in an environmental or socio-economic component well outside the range of natural variation; has a measurable effect on the livelihood of those using a resource over a period of months; Reversible; however unassisted recovery could be protracted. Significant damage/ effect to a site of social or cultural importance. 	4. Major
 Effect leading to regulatory investigation; Negative Direction; Moderate magnitude: Moderate adverse changes in a Component or area that supports a population. Changes may exceed the range of natural variation though potential for recovery within a few years without intervention is good; Area of effect encompasses an area that supports either a moderate or minor proportion of a population or ecosystem; Long-term (1 to 3 years) changes over an area which is not considered to be a component relevant to the assessment; has a measurable effect on the livelihood of those using a resource over a period of weeks; Short-term effect on sensitive environmental features; Reversible, moderate damage to a site of social or cultural importance. 	3. Moderate
 Immediate regulatory notification required; Negative Direction; Low magnitude: Minor adverse changes in an environmental or socio-economic component. Changes will be noticeable but fall within the range of normal variation and be typically short-lived, with unassisted recovery possible in the near term. However, it is recognized that a low level of effect may remain. Effect on flora, fauna or habitat but no negative effects on ecosystem; Medium term effect (up to 1 year) in an area that does not encompass a component relevant to the assessment or whose effect is highly localized within a component. Long-term effect over a discrete, small area which does not support a component relevant to the assessment; May be noticed but does not affect the livelihood of those utilizing a resource; Reversible minor effect to a site of social or cultural importance. 	2. Minor

LAKE QARAOUN POLLUTION PREVENTION PROJECT - EXPANSION OF ZAHLE SEWAGE NETWORKS

Criteria	Consequence Rating
 Incident reporting according to routine protocols; Negative Direction; Low magnitude: Negligible effect on flora, fauna, habitat, aquatic ecosystem or water resources; Area of effect is restricted to the immediate vicinity of the source; Short-term changes in an ecosystem that are unlikely to be noticeable (i.e. fall within the scope of natural variation); has no discernible effect on the environmental resource as a whole and is likely to go unnoticed by those who already use it; Reversible negligible effect to a site of social or cultural importance. 	1. Negligible

Table 5-4 Likelihood Evaluation Criteria

Likelihood to Occur	Category	Score
Impact is highly likely or certain to occur under normal conditions	High	С
Impact may possibly occur under normal conditions	Medium	В
Impact is unlikely to occur under normal conditions but may occur in exceptional circumstances	Low	A

The scoring of impact severity is conducted by different methods: (1) round table scoring exercise by a team of experts, (2) results from analyses and calculations, and (3) scientific predictions based on experience in the field and from similar projects. Impact rating scores are assigned according to the Likelihood of Occurrence (A. High, B. Medium and C. Low) cross-tabulated with the Consequence Rating Criteria including the consequence and significance levels. The scale illustrated in Table 5-5 is used during the assessment.

Table 5-5 Environmental Impact Assessment Management Matrix

(Consequence and Significance versus Likelihood of Occurrence)

		Likelihood Rating		
		Α	В	С
	1	1A	1B	1C
uence ng	2	2A	2B	2C
Consequer Rating	3	3A	ЗВ	3C
nse Rc	4	4A	4B	4C 5C
ပိ	5	5A	5B	5C
	6	6A	6B	6C

LEGEND				
Consequences		Likelihood	Accepto	ıbility
1 – Negligible	4 – Major	A – Low		Beneficial
2 – Minor	5 – Catastrophic	B – Medium		Negligible with minor mitigation
3 – Moderate	6– Beneficial	C – High		Acceptable with EMS in place
				Unacceptable

5.2 PRE-SCREENING OF POTENTIAL ENVIRONMENTAL IMPACT AND PATHWAYS

Based on the methodology described above, the various impacts of the project were prescreened according to the phase of the project activity as well as the pathway of the impact.

The results of the pre-screening process are summarized in Table 5-6. The preliminary findings are representative of the potential adverse and beneficial environmental and socio-economic impacts that could result from the Project.

Receptor / Media	Phase	Potential Impact		
Construction Air Quality		 Increase in air pollutants due to vehicle and truck movement during mobilization and procurement; in addition to the operation of diesel-operated construction machinery (i.e. power generator, loader, bulldozer, dump trucks); Dust emissions from excavation and backfilling activities and movement of vehicles on unpaved roads, which may impact local ambient air quality. 		
	Operation	No significant impacts are anticipated during operation		
	Construction	 Increase in ambient noise levels from: Mobilization, site clearance, grading and excavation activities; Movement of vehicles to transport people and materials; and Operation of equipment and machinery on-site. 		
Noise Quality	Operation	 Increased noise levels due to usage of equipment during the maintenance period of the wastewater network. This will depend on the type of work needed and the extent of the network damage. Excavation to expose the damaged pipe is expected in addition to the backfilling, compaction and reinstatement of the excavated road 		
Soil and Groundwater	Construction	 Temporary or permanent change in topography, soil erosion and collapse from grading, trenching, or excavation; Change in soil and groundwater quality from: Improper management and storage of fuel, lubrication oil, gear oil and transmission oil and bitumen material used for asphalting activities; Improper solid wastes and wastewater management; Spills of potentially contaminating materials such as glues, solvents, or lubricants that are used or stored onsite for pipes installation; and Accidental spills from refueling operation; 		
		 Temporary change in topography, soil erosion and collapse from excavation activities during maintenance; 		
	Operation	 Change in soil and groundwater quality from: Spills of potentially contaminating materials such as glues, solvents, or lubricants that are used onsite for pipes maintenance; 		

 Table 5-6 Summary of Pre-Screened Potential Environmental & Socio-Economic Impacts

Receptor / Media	Phase	Potential Impact		
		- Potential spills of raw wastewater from pipelines.		
		Change in surface water and sediments quality from:		
Surface Water	Construction	 Possible leakage of fuel/ oil/ chemicals. Inadequate storage and disposal of wastewater, solid waste (domestic waste and construction waste) and hazardous waste that will be generated from the construction activities. 		
		Change in surface water and sediments quality from:		
		Wastewater leakage along all the pipeline route;		
	Operation	 Network maintenance activities; 		
Construction		 Habitat loss or destruction, altered abiotic/site factors, mortality of individuals, habitat fragmentation, disturbance, and vegetation loss due to: Excavation for pipes in the valleys; Accidental spills (fuels/chemicals) during construction; and Inadequate disposal of solid waste and surplus material 		
	Operation	Habitat loss or destruction, altered abiotic/site factors, mortality of individuals, habitat fragmentation, disturbance, and vegetation loss due toWastewater leakage along all the pipeline route in the valleys.		
	Construction	 Increase in traffic volume due to the deployment of construction vehicles, transport vehicles and equipment; and 		
Traffic		 Increased travel times for drivers passing through the Project area due to partial or total closure of the roads adjacent to the installed pipelines. 		
	Operation	Traffic disturbance from maintenance activities		
	Construction	Land acquisition for pipelines installation		
Socio-Economy Operation		 Beneficial Impact of providing new sewer networks and rehabilitation of old network parts 		
		Injuries to the public and workers from:		
Occupational and Public Health and Safety		 Open trenches, openly stored or moving construction materials, moving construction equipment and redirected traffic; and 		
	Construction	 General and construction and pipes installation activities that will increase the workers and public exposed to noise, dust and occupational hazards which will increase the potential accidents 		
	Operation	 Increased health and safety risks due to traffic related accidents and open trenches during pipes repair and spill management. 		

5.3 SOURCES OF CUMULATIVE IMPACTS

Potential cumulative sources of impacts around the Project Site include the following:

- Existing traffic and related vehicular air and noise emissions along adjacent roads;
- Air pollutant emissions from existing generators in the area;
- Dust and air pollutants emissions from existing nearby construction sites; and
- Existing industrial effluents in the project area whereby all wastewater are disposed into the Berdawni and Litani Rivers.

Whenever applicable, the effect of these potential cumulative impacts on the different receptors will be taken into consideration as part of the sub-sequent assessment of project-related impacts.

5.4 IMPACTS ON AMBIENT AIR QUALITY

5.4.1 Sources of Potential Impact

The primary sources of air pollutants from the various Project activities are listed in Table 5-7.

Source of Change (Project Activities)	Cumulative Impact	Sources	of
CONSTRUCTION			
 Increase in air pollutants due to vehicle and truck movement during mobilization and procurement; in addition to the operation of diesel-operated construction machinery (i.e. power generator, loader, bulldozer, dump trucks); Dust emissions from excavation and backfilling activities, temporary storage of excavated soil near the construction 	• Exh fron nec	n vehicles po	ssions assing
OPERATION			
No significant impacts are expected during operation phase			

Table 5-7 Potential Air Quality Impacts

5.4.2 Impacts during the Construction Phase

5.4.2.1 <u>Combustion and Exhaust Emissions</u>

Vehicle and truck movement during mobilization and procurement, in addition to the operation of diesel-operated construction machinery (i.e. power generator, loader, bulldozer, dump trucks), shall generate exhaust emissions. Diesel emissions count about 40 hazardous air pollutants (HAP) as reported by the Environmental Protection Agency (EPA) (2002). However, the main air pollutants likely to be associated with these emission sources include: Oxides of Nitrogen (NO_x), Sulfur Dioxide (SO₂), Carbon Dioxide (CO₂), Carbon Monoxide (CO), and Particulate Matter (PM). The impacts associated with potential air emissions are summarized in Table 5-8.

Emission	Environmental Impact
Oxides of Nitrogen – NO _x	NO_2 is a toxic gas, even at relatively low concentrations. NO_X also contributes to the formation of acidic species, which can be deposited by wet and dry processes. NO_X can also increase the formation of ozone at ground level when mixed with VOCs in the sunlight atmosphere. NO is a relatively innocuous species, but is of interest as a precursor for NO_2 .
Sulfur Dioxide – SO2	SO ₂ is a toxic gas, and is known to contribute to acid rain deposition (wet SO ₂ and dry), which may impact ecosystems (soil, water bodies). Direct health effects potentially causing respiratory illness.
Particulates – PM10	Particulate matter is a complex mixture of organic and inorganic substances present in the atmosphere in either solid or liquid form. Particulate matter is inhaled and deposited within the respiratory pathways, leading to a variety of health effects.
	PM_{10} (i.e. particulate matter with a diameter of less than 10 μ m) is able to penetrate deeply into the lungs. An association has been established between elevated concentrations of PM_{10} and excess short term mortality and morbidity rates.
Carbon Monoxide – CO	Carbon monoxide (CO) is a colorless, odorless gas that is slightly less dense than air. When inhaled, the gas is absorbed into the bloodstream and combines with hemoglobin in the blood to form carboxyhemoglobin (COHb).
	The affinity of hemoglobin for CO is more than 200 times greater than for oxygen. The result is that CO acts as a poison by reducing the amount of O_2 that can combine with hemoglobin.
	Carbon dioxide is an odorless and colorless gas of greenhouse effect known to contribute to global warming.
Carbon Dioxide – CO2	Prolonged exposure to moderate concentrations to CO ₂ can cause acidosis and adverse effects on calcium phosphorus metabolism resulting in increased calcium deposits in soft tissue. Carbon dioxide is toxic to the heart and causes diminished contractile force.

Table 5-8 Environmental Impacts of Major Air pollutants from Combustion Sources

Exhaust emissions are inevitable during normal operation of combustion sources. However, lack of maintenance, poor quality fuel, unnecessary idling periods, long operation periods and absence of exhaust emission control units will result in the increase of pollutants emissions.

The emissions associated with construction activities and vehicular exhaust are expected to be of a **Minor effect**. This impact is of a **high likelihood**, yet of a medium to short-term duration (restricted to the construction period) and reversible nature. Accordingly, with no mitigation measures in place, this activity is **likely to have a Minor impact (2C)** on the overall air quality within the project area.

Therefore, it is recommended that various mitigation measures be adopted to further reduce the significance of potential impacts; these include:

- Inspect all equipment and vehicles to be used for the project prior to their deployment to the site as well as at regular intervals during the construction sequence to identify any emerging leakage incidents during construction;
- Continually use properly designed, maintained and operated equipment/vehicles by the construction contractor, proper engine fuel mixtures, regularly serviced exhaust emission systems and proper engine tuning. These precautionary measures contribute significantly to a reduction in identified air pollutant emissions;
- Investigate the environmental benefits of employing environmentally friendly equipment by the contractor, such as machinery with higher fuel efficiency or those equipped with air pollution control devices to minimize exhaust emissions;
- Avoid idling vehicles and equipment engines that are left running unnecessarily;
- Maintain and report monthly fuel consumption records to ensure that the vehicles are running properly and leading to excessive gaseous emissions to air.

An implementation of the above mentioned mitigation measures is likely to reduce the effect of exhaust and combustion emissions during site preparation and transport to negligible **with high likelihood of occurrence** (1C) on the overall air quality within the Project Area

5.4.2.2 <u>Dust Emissions</u>

Increase in dust levels is also expected from excavation and backfilling activities, temporary storage of excavated soil near the construction trench as well as from the movement of vehicles on unpaved roads, which may impact local ambient air quality. Under normal meteorological conditions, dust impacts will be limited to within several tens to hundred meters from the disturbance area. The main environmental and health concerns associated with dust generation include:

- Potential nuisance impacts on receptors in close vicinity of the proposed site, which include: the nearby residential houses, agricultural lands and motorists along the nearby street; and
- Occupational health risk and irritation to construction workers.

The duration of main soil disturbance activities (i.e. excavation and land grading works) is relatively short and of limited extent, such that it is unlikely that the dust emissions will be of major concern.

Dust emissions from construction activities are expected to have a **Minor effect**. This impact is expected to be of a high **likelihood**, yet of a **medium to short-term duration** (restricted to the construction period) and reversible nature. Accordingly, with no mitigation measures in place, dust emissions are likely to have a **Minor impact** (2C) on the overall air quality within the project area.

Minimization of dust generation can be further accomplished through dust control/suppression measures, including the following:

LAKE QARAOUN POLLUTION PREVENTION PROJECT - EXPANSION OF ZAHLE SEWAGE NETWORKS

Environmental Assessment Report

- Install sandbags or other erosion control measures to prevent silt runoff to public roadways where applicable;
- Minimize handling of dusty materials and drop heights for materials transfer to lorries;
- Ensure site roads are kept regularly damped down, compacted or suitably surfaced to minimize dust emissions from vehicle use;
- Implement approved water-spraying procedures as needed;
- Enforce a maximum speed limit of 20 km/h throughout the work sites;
- When possible delay compaction activities until the beginning of the wet season or when more water is available;
- Maintain stockpiles (if any) at minimum heights and forming long-term stockpiles into the optimal shape to reduce wind erosion; and
- Cover all incoming and outgoing trucks from the site.

By applying those recommendations, the potential impacts from dust generation during excavation and construction are expected to have **negligible consequence with high likelihood** (1C), and to be of **short-term and reversible nature**.

5.4.3 Impacts during the Operation Phase

No impacts on air quality are expected during the operation phase of the project.

5.5 IMPACTS ON AMBIENT NOISE QUALITY

5.5.1 Sources of Potential Impact

The primary sources of noise from the various project activities are shown in Table 5-9.

Source of Change (Project Activities)	Cumulative Sources of Impact			
CONSTRUCTION				
Increase in ambient noise levels from:				
 Mobilization, site clearance, grading and excavation fo pipelines activities; 	r			
 Movement of vehicles to transport people and materials and Operation of equipment and machinery on-site. 	; Existing traffic and nearby construction activities			
 Increased noise levels due to usage of equipment during the maintenance period of the wastewater network. This will depend on the type of work needed and the exten- of the network damage. Excavation to expose the damaged pipe is expected in addition to the backfilling compaction and reinstatement of the excavated road 	s t e			

5.5.2 Impacts during the Construction Phase

Noise impacts during the construction phase are considered temporary in nature. Their sources comprise activities caused by the operation of earth moving and excavation equipment (excavators, bulldozers...) during site levelling and excavation, the transportation of equipment, materials and people and the use of small generators. Typical sound level pressures recorded from the equipment anticipated to be used at the construction site are illustrated in Table 5-10 for indicative purposes.

Equipment/Machinery	Noise Level (DBA. LA _{eq} at 10 m)
Asphalt saw	91
Excavator	74
Bulldozer	86
Jack hammer	90
Generator for site cabins	74
Air compressor	95
Roller compactor	84
Plate compactor	63
Concrete vibrator	78
Dump truck	79
Water tanker	79

Table 5-10 Typical Sound Pressure Levels Reported from Construction (BS 5228-1 2009)

Environmental Impact Assessment

Equipment/Machinery	Noise Level (DBA. LA _{eq} at 10 m)
Fuel tanker	79
Concrete mixer truck	80
Truck mounted concrete pump + boom arm	80
Mobile crane	70
Backhoe loader	67
Skid steer loader	84
Asphalt spreaders/pavers	75
Dumper	79
Pickups with Telescopic crane	79
Pickups/canters	79
Generator for welding	66
Welding machines (for HDPE, Arc Welding for steel)	73

Noise levels of 63 to 95 dBA are expected close to the main activity areas. However, these levels would be reduced as the distance from the point source of noise increases. Noise levels will only affect potential receptors (especially surrounding agricultural lands and the closest residential units) for a relatively short period of time and intermittently. This may result in people being able to hear noise in their gardens or outdoor space. Noise insulation from a typical residential dwelling will offer in the region of 25-35 dB(A) noise reduction (BS 8233: 1999), this is however with all windows closed, if a window is partially open the level of noise reduction will fall to within the region of 10- 15 dB(A) (BS 8233: 1999). A noise reduction of 10 dB(A) would mean that the noise level would be less audible to the local residents when indoor.

The likelihood for noise impacts to occur is **High**. With no control measures in place, the noise impacts associated with this phase will be short-term and of Moderate effect (3C).

The following measures can be considered in order to control and/ or minimize noise impacts during construction:

- Use the quietest available equipment where possible;
- Equip all internal combustion engine driven equipment with intake and exhaust mufflers that are in good condition and appropriate for the equipment;
- Operate and maintain all equipment to be used in accordance with manufacturer's instructions for low noise operation. Engine covers will be used at all times;
- Switch off engines when not in use;
- Site noisy equipment away from noise sensitive areas and position them behind stockpiles or other barriers to provide acoustic screening;

CDR

- Properly plan deliveries to and from the sites to minimize impacts;
- Prior to initiating the works near to noise sensitive receivers, notify residents of the plans, including expected duration;
- Inform staff and workers onsite on the impact of noise and the regulatory requirements; and
- Control the speed of vehicle movement on site and in the surrounding area.

The implementation of the above-proposed mitigation measures would reduce the noise impact to be **Mino**r in consequence with a **medium likelihood** of occurrence **(2B)**.

5.5.3 Impacts during the Operation Phase

During the operation phase, the noise will be generated from usage of equipment during the maintenance period of the wastewater network and will depend on the type of work needed and the extent of the network damage. Excavation to expose the damaged pipes is expected in addition to the backfilling, compaction and reinstatement of the excavated road.

The likelihood for increased noise levels due to usage of equipment during the maintenance period of the wastewater network to occur is **Low**. With no control measures in place, the noise impacts associated with this phase will be with **short-term** and of Minor effect **(2A)**.

The following mitigation measures shall be adapted to minimize the impacts:

- Prior to initiating the works near to noise sensitive receivers, notify residents of the plans, including expected duration;
- Switch off equipment and generators when not in use; and
- Equip all internal combustion engine driven equipment with intake and exhaust mufflers that are in good condition and appropriate for the equipment.

•

By adopting the above-proposed mitigation measures, the noise impact is expected to become **Negligible** in consequence with a **low likelihood** of occurrence **(1A)**.

5.6 IMPACTS ON ECOLOGY

5.6.1 Sources of Potential Impacts

Source of Change (Project Activities)	Cumulative Sources of Impact
 CONSTRUCTION Site clearance, grading, access road preparation in the valleys; Excavation for pipes and reservoir foundation; Accidental spills (fuels/chemicals) during construction; and Inadequate disposal of solid waste and surplus material. OPERATION 	• None
 Potential spills of raw wastewater from pipelines. 	

5.6.2 Impacts during the Construction Phase

The sources of impact on biological resources during Project construction are:

- Site clearance, grading, access road preparation in the valleys;
- Excavation for pipes;
- Accidental spills (fuels/chemicals) during construction; and
- Inadequate disposal of solid waste and surplus material.

The potential impacts on flora and fauna from those activities may lead to:

- Habitat loss or destruction;
- Altered abiotic/site factors;
- Mortality of individuals;
- Habitat fragmentation;
- Disturbance; and
- Vegetation loss.

Based on the description of the biological environment in Section 4.2.4, the anticipated Project will not lead to significant negative impacts on biological resources. The main construction activities having negative results on biodiversity are the construction of the network in the seasonal streams.

Therefore, the impacts during construction on biodiversity are evaluated as **minor consequence** and **low** likelihood of occurrence **(2A)**.

The mitigation measures that are proposed to be applied are:

- Design a landscape plan that enhances the landscape aesthetic value using local and native population flora;
- When detected, sensitive species or habitats should be conserved;
- All waste resulting from construction works, land reclamation, or any other activity should be collected and disposed properly in an allocated disposal site. Littering in the project area and surrounding areas should be avoided; and
- All affected areas must be replanted with indigenous species appropriate to the respective sites, by agreement with ecological experts.

With the above proposed measures in place, the potential impacts during construction are expected to have **negligible consequence and low likelihood (1A)** and hence are of low significance.

5.6.3 Impacts during the Operation phase

The impacts during the operation phase are mainly related to possible leakage from the pipelines installed in the valley.

Therefore, the impacts during operation on the ecological system is evaluated as **short-term**, of **moderate consequence** and **medium** likelihood of occurrence **(3B)**.

The mitigation measures that should be applied are:

- Continuous monitoring of visible leaks along the pipelines routes in the valleys; and
- In case of any contamination, stop directly the flow and clean-up the spill/leakage.

With the above proposed measures in place, the potential impacts during operation are expected to have **minor consequence and be of low likelihood (2A)**.

Environmental Impact Assessment

5.7 IMPACTS ON SOIL AND GROUNDWATER

5.7.1 Sources of Potential Impact

The potential impacts on Soil and groundwater are shown in Table 5-11.

Table 5-11 Potential Impacts on Soil and Groundwater

Source of	Change (Project Activities)	Cumulative Sources of Impact
CONSTRU	CTION	
g	 emporary or permanent change in topography, soil erosion and collapse from rading, trenching, or excavation; change in soil and groundwater quality from: leakage of fuel, lubrication oil, gear oil and transmission oil to the exposed and excavated soil unearthed in the excavation process from construction/haulage vehicles and equipment Inadequate storage and disposal of lubrication oil, gear oil and transmission oil 	
	 used for equipment maintenance; Inadequate storage and disposal of bitumen material used for asphalting activities; Spills of potentially contaminating materials such as glues, solvents, or lubricants that are used or stored onsite for pipes installation. The spills can affect the 	
	 excavated or exposed soil; Accidental spills from refueling operation; Improper disposal of concrete wastes resulting from onsite concrete batching or cleaning of ready-mix concrete vehicles; Surface run-off water that comes into contact with concrete, onsite stockpiled sand and gravel and open excavated trenches during rainy days; Discharged hydrotest water that come into contact with excavated soils stockpiled along the trenches; Inadequate disposal of solid wastes and wastewater generated during construction from workers; and Leakage from old networks during rehabilitation. 	Waste disposal practice and other projects
OPERATIC	N	
	emporary change in topography, soil erosion and collapse from excavation activities Juring maintenance;	
• C	Change in soil and groundwater quality from:	
	 leakage of fuel, lubrication oil, gear oil and transmission oil to the exposed and excavated soil unearthed in the excavation process; Inadequate storage and disposal of bitumen material used for asphalting activities; Spills of potentially contaminating materials such as glues, solvents, or lubricants that are used onsite for pipes installation. The spills can affect the excavated or exposed soil; and Potential spills of raw wastewater from pipelines. 	

5.7.2 Impacts during the Construction Phase

5.7.2.1 <u>Temporary or permanent change in topography, soil erosion and collapse from</u> <u>grading, trenching, or excavation</u>

Trenching and excavation will be performed to install the project pipes segments and complete house connections. During construction, excavated earth and gravel will be temporarily stored along the trenches and will be used for the backfill after pipe installation. Sand or suitable material will be imported for pipe bedding. This will result in temporary or permanent change to the topography of excavated roads in addition to possible soil erosion and collapse.

Thus the impact is expected to be **long-term** and **irreversible in nature**, **highly likely** to occur under normal conditions, and the impact severity is considered to be **minor (2C)**.

Further mitigation measures can be adopted to reduce the significance of potential impacts; these include:

- Dispose of surplus material at designated waste locations;
- Segregate wastes that can be salvaged and store them temporarily for later use;
- Direct materials that cannot be reclaimed or re-used is to designated dumping areas;
- Place clear markers indicating the limits of the construction trenches and stockpiling area of excavated materials to restrict the equipment and personnel movement limiting the physical disturbance to land and soils in adjacent areas;
- Stabilize the soils in trenches directly after completion of each stage of works where fill should avoid pockets of segregated materials, it should use well-graded materials, and it should be compacted to recognized standards;
- Avoid executing excavation works under aggressive weather conditions; and
- Erect erosion control barriers around work site during site preparation and construction.

By applying these recommendations, the potential impacts from excavation, trenching and grading are expected to have **minor consequence** and **moderate likelihood (2B)**.

5.7.2.2 Change in soil and groundwater quality

The sources of potential contamination to soil and groundwater are:

- Leakage of fuel, lubrication oil, gear oil and transmission oil to the exposed and excavated soil unearthed in the excavation process from construction/haulage vehicles and equipment;
- Inadequate storage and disposal of lubrication oil, gear oil and transmission oil used for equipment maintenance;
- Inadequate storage and disposal of bitumen material used for asphalting activities;
- Spills of potentially contaminating materials such as glues, solvents, or lubricants that are used or stored onsite for pipes installation. The spills can affect the excavated or exposed soil;

- Accidental spills from refueling operation;
- Improper disposal of concrete wastes resulting from onsite concrete batching or cleaning of ready-mix concrete vehicles;
- Surface run-off water that comes into contact with concrete, onsite stockpiled sand and gravel and open excavated trenches during rainy days;
- Discharged hydrotest water that come into contact with excavated soils stockpiled along the trenches;
- Inadequate disposal of solid wastes and wastewater generated during construction from workers; and
- Leakage from old networks during rehabilitation activities.

The identified types of potential sources or contamination are expected to affect mainly the soil since the groundwater table is not shallow in that area and excavations will not exceed 5 meters; however, these impacts are considered minimal in extent of impact. Methods for mitigation and prevention of these risks will be included in the construction phase of the project and ensured by means of contractually obliged precautionary practices to be included in the agreement between CDR and the Contractor.

The impact on soil and groundwater is thus evaluated to be of **moderate consequence** and **medium** likelihood of occurrence **(3B)**.

The potential impacts could be minimized, if not prevented, by the following general measures:

- Store and handle hazardous wastes in appropriate storage facilities; (tanks/containers) and sites;
- Prepare procedures for storage and handling of hazardous wastes and raw materials (e.g. batteries, chemicals, fuel) as part of the Contractor's Waste Management Plan;
- Provide collection trays and absorbent material on site in case of accidental spills;
- Carry out maintenance, refueling and cleaning of vehicles and equipment at designated sites with adequate leakage prevention (e.g. impermeable surface);
- In case of any contamination, remove contaminated soil and treat it or disposed of it in a manner appropriate to the type of contamination present;
- Prohibit leaving material stockpiled on-site during the rainy season without being covered;
- Execute concrete batching, if required, in designated place where the wastes are contained and transferred to the proper disposal place;
- Clean concrete ready-mix vehicles on site in special prepared place where the concrete wastes are contained and disposed in the approved places;
- Provide garbage bins on site for workers to dispose their refuse. Wastes shall be collected regularly and disposed of according to the municipalities' requirements;
- Prepare a hydrotest management plan and get it approved prior to start of Hydrotesting;

CDR

- Discharge hydrotest water away from the stockpiled excavation or bedding material in a way that will not cause damage to the adjacent locations;
- Contain wastewater generated by workers during the construction period in septic tanks to be pumped and discharged later into the appropriate designated place;
- Conduct routine inspection and maintenance of equipment for risk minimization;
- Store and handle fuels and lubricants within containment facilities (e.g. bunded areas, leak proof trays, etc.) designed to prevent the release of spilled substances to the soil and groundwater environment, and these facilities should be maintained and kept drained of rainwater;
- Ensure the presence of trained employees capable of dealing with small scale spill hazards; and
- Ensure the total diversion of the sewer flow before removing old networks pipelines.

With the above mentioned mitigation measures, the impact is unlikely to occur under normal conditions but may occur in exceptional circumstances. The impact consequence **is minor with low likelihood of occurrence (2A).**

5.7.3 Impacts during the Operation Phase

5.7.3.1 <u>Temporary or permanent change in topography, soil erosion and collapse from</u> <u>grading, trenching, or excavation</u>

During operation, the main activities are the repair of a leaking pipe, where excavation could take place to expose the pipe and fix the leak.

The impact is expected to be **of minor consequence and high likelihood** under normal conditions, and the impact significance is considered to be **(2C)**.

The following mitigation measures shall be applied to minimize the impacts:

- Stabilize the soils in trenches directly after completion of each stage of works where fill should avoid pockets of segregated materials, it should use well-graded materials, and it should be compacted to recognized standards; and
- Avoid executing excavation works under aggressive weather conditions.

By applying these recommendations, the potential impacts from excavation, trenching and grading are expected to have **Minor consequence** and **moderate likelihood (2B)**.

5.7.3.2 Change in soil and groundwater quality

The sources of potential contamination to soil and groundwater during operation are:

- Leakage of raw sewer from pipelines;
- ٠

CDR

- Leakage of fuel, lubrication oil, gear oil and transmission oil to the exposed and excavated soil unearthed in the excavation process;
- Inadequate storage and disposal of bitumen material used for asphalting activities; and
- Spills of potentially contaminating materials such as glues, solvents, or lubricants that are used onsite for pipes installation. The spills can affect the excavated or exposed soil.

The impact of is evaluated as **long-term**, of **moderate consequence** and **high** likelihood of occurrence **(3C)**.

These impacts can be mitigated by implementing the following measures:

- Continuous monitoring of visible leaks along the pipelines routes;
- In case of any contamination, remove contaminated soil and treat it or disposed of it in a manner appropriate to the type of contamination present; and
- Prohibit leaving material stockpiled on-site during the rainy season without being covered.

With the above mentioned mitigation measures, the impact is unlikely to occur under normal conditions but may occur in exceptional circumstances. Accordingly, the impact consequence **is minor with medium likelihood of occurrence (2B).**

5.8 IMPACTS ON SURFACE WATER

The potential impacts on surface water are shown in Table 5-12.

Source of Change (Project Activities)	Cumulative Sources of Impact
CONSTRUCTION	
Change in surface water and sediments quality from:	
 Possible leakage of fuel/ oil/ chemicals from: Machinery used during construction and haulage; Generators; and Refueling operations and routine inspection. Inadequate storage and disposal of wastewater, solid waste (domestic waste and construction waste) and hazardous waste that will be generated from the construction activities: Earthworks and construction of access roads in the valleys; Pipeline Installation / Trenching and backfilling; Hydrotesting; and Chemicals disposal during maintenance of machinery, generators and equipment. 	 Existing practices of discharging domestic and industrial wastewater to the Berdawni and Litani Rivers
OPERATION	
Change in surface water and sediments quality from:	
 Wastewater leakage along all the pipeline route; and 	
 Network maintenance activities; 	

5.8.1 Impacts during the Construction Phase

The planned network will be placed along paved and non-paved roads and in parallel to the Berdaouni and Litani Rivers, and in some sections the pipelines will be laid in the valleys. The pipes that will run in the valleys will be surrounded by a mass of concrete.

The following activities may result in water pollution and reduction of water availability to downstream users:

- Possible leakage of fuel/ oil/ chemicals;
- Inadequate storage and disposal of wastewater, solid waste (domestic waste and construction waste) and hazardous waste that will be generated from the construction activities;
- Run-off from cleared or disturbed areas into rivers, streams or surface water features;
- Inadequate management of spoil from water body crossings;
- Keeping trenches open;
- Machinery and equipment entering the channel; and
- Inadequate discharge of hydro testing water.

Methods for mitigation and prevention of these risks will be included in the construction and operation phase of the Project and ensured by means of contractually obliged precautionary practices to be included in the agreement between CDR and the Contractor and enforced by the CDR appointed supervising consultant.

The impacts on surface water resources during construction are evaluated as **Moderate**, and of **High likelihood** to occur under normal conditions. Therefore impact significance is rated as **Medium (3C)**.

Minimization of impact on water bodies can be accomplished through the measures described in section 5.7.2.2, in addition to the following:

- Prevent run-off from cleared or disturbed areas into rivers, streams or surface water bodies by using sediment control methods, such as, silt fences, sandbags, hay bales, drop down structures, detention basins, diversion banks, gabions, etc. All erosion and sediment control structures are to be regularly inspected and maintained, whereby the sieving shall be removed and disposed at a designated site;
- Place all spoil from water body crossings in the construction right-of-way at least three (3) meters from the water's edge, or in additional extra work areas. Use sediment barriers to prevent the flow of spoil or heavily silt-laden water into any water body;
- Prohibit leaving trenches through canals that are dry or contain non-moving water at the time of crossing open for more than 24 hours;
- Carry out the pipelines and manholes installation of seasonal streams preferably in the dry season;
- Notify downstream users of water canals of works 10 days prior to the diversion activities if needed;
- Complete streambed and bank stabilization before returning flow to the water body channel; and
- If hydro testing water is to be discharged into water bodies, ensure that the water quality conforms to the applicable guidelines in MoE Decision No. 8/1/2001 (National Standards for Environmental Quality).

By applying these recommendations, the consequence rating can be considered as **Minor** and the likelihood of occurrence as **Medium** – as such the significance rating is reduced to **Medium** (2B).

5.8.2 Impacts during the Operation phase

During operation, change in surface water and sediments quality could result from:

- Wastewater leakage along all the pipeline route; and
- Wastewater network maintenance activities.
- •

• .

The impacts on surface water resources resulting from maintenance activities and pipelines leakage, during operation phase are expected to have a **Minor** consequence, and to be of **Medium** likelihood of occurrence. The significance rating is **Medium (2B)**.

Minimization of impact on water bodies can be accomplished through measures, including the following:

 Prevent run-off from cleared or disturbed areas into rivers, streams or surface water bodies by using sediment control methods, such as, silt fences, sandbags, hay bales, drop down structures, detention basins, diversion banks, gabions, etc. All erosion and sediment control structures are to be regularly inspected and maintained, whereby the sieving shall be removed and disposed at a designated site.

With the proposed mitigation measures, the impact is unlikely to occur under normal conditions but may occur in exceptional circumstances. Accordingly, the impact consequence is **Minor** with a **Low** likelihood of occurrence. The impact significance is reduced to **Low (2A)**.

Environmental Impact Assessment

5.9 IMPACTS ON SOCIO-ECONOMY

5.9.1 Sources of Potential Impact

The potential sources of socio-economy impacts are listed in Table 5-13.

Table 5-13 Potential sources of socio-economy impacts

Source of Change (Project Activities)	Cumulative Sources of Impact
 CONSTRUCTION Job creation during construction activities Nuisance to the public due to damage of existing infrastructure components during excavation Incdreased pressure on the existing infrastructure due solid waste and wastewater generation Non comfort during land aquisition process for pipelines installation 	Existing residential area and socio-economic activities
 OPERATION Enhancement of sewage collection systems in the area Stop wastewater pollution caused by the connected villages domestic wastewater discharge into the Berdawni and Litani Rivers 	

5.9.2 Impacts during the Construction Phase

5.9.2.1 Job Creation

The construction phase will lead to the creation of temporary job opportunities and indirect positive impacts on socio-economy through the increase in purchase of domestic goods and construction material.

The construction of the sewer networks will lead to short-term positive socio-economic impacts with a **High** likelihood and **Beneficial** consequences **(6C)**.

5.9.2.2 Damage to the Existing Infrastructure and Potential Water Pollution

The network pipelines will be installed in the same roads as existing water networks and telephone lines. Potential damage to existing water pipelines, electricity power cables, and telephones lines during construction are possible as a result of inadequate Project Design. Cross contamination of potable water during rehabilitation of the old sewer networks is also a potential impact.

With no mitigation measures in place, the potential cross contamination of water due to inadequate design can be considered to be of **Major** consequence and **Medium** likelihood of occurrence, and therefore the impact significance is rated as Medium (**4B**).

Mitigation measures include:

- Trial pits shall be executed along the network route to locate the existing infrastructure components;
- Sewer lines shall be installed at least⁵ 3 meters horizontally from and 0.3 meters lower than existing water main lines;
- Where the separation requirements cannot be met due to topography, inadequate right-of-way easements, or conflicts with other provisions of these regulations, lesser separation is permissible if:
 - The water main and the sewer are located as far apart as feasible within the conditions listed above;
 - The water main and the sewer are not installed within the same trench; and
 - The sewer line is appropriately constructed to prevent contamination of the water in the main by sewer leakage.
- No water main lines should pass through or come into contact with a sewer manhole.

With the above mentioned mitigation measure, the impact consequence is **Major** and its likelihood of occurrence is reduced to **Low** and hence its residual significance can be reduced to **Medium (4A)**.

5.9.2.3 Increased Pressure on the Existing Infrastructure

The generation of wastewater and solid waste during the construction phase might lead to an increased pressure on the existing infrastructure.

The wastewater generated by the Project will be collected in a septic tank which will be emptied as needed in a location approved by the Municipality.

The domestic waste generated from the construction activities is negligible when compared to the waste generated by the villages where the project is being executed.

Construction waste and surplus material will be disposed of in a construction and demolition waste dump approved by the municipalities.

Negative impacts of the Project on the existing infrastructure is expected to be of **Minor** consequence and Low likelihood (2A).

⁵Separation distances specified shall be measured from the nearest outside edges of the facilities.

5.9.2.4 Land Acquisition for Pipelines Installation

The construction of the sewer networks necessitates the acquisition of private lands to install the pipelines. The impacts of expropriation during construction phase are strongly negative, long-term, and irreversible.

The socio-economy impacts during construction phase are irreversible with a long-term effect and a **high** severity ranking with a **medium likelihood** of occurrence **(4B)**.

The mitigation measures to mitigate the impacts will include:

- Preparation of a resettlement policy framework (RPF); and
- Preparation of a resettlement action plan (RAP) to be approved by the CDR and the World Bank before implementation.

After applying the mitigation measures, the consequences of the impacts are expected to become **moderate** with a **medium likelihood of occurrence (3B)**.

5.9.3 Impacts during the Operation Phase

The impacts during operation phase are rather positive with a **medium likelihood occurrence** (6B)

5.10 IMPACTS ON TRAFFIC

5.10.1 Sources of Potential Impact

The primary sources of traffic during the various Project activities are shown in Table 5-14

Source of Change (Project Activities)	Cumulative Sources of Impact
CONSTRUCTION	
 Movement of vehicles to transport people and materials; Pipeline crossing through the different villages of the project. 	Existing traffic in concerned villages
Excavation of the paved roads within the project villages neighborhoods for	
maintenance purposes	

Table 5-14Primary sources of traffic

5.10.2 Impacts during the Construction Phase

The construction phase requires the transport of heavy construction materials in addition to the workforce. Vehicles transporting the materials may need several trips to the site per day, which

shall increase the traffic volume on the road leading to the site. Areas in the direct vicinity of the Project site will experience an increase in traffic volume due to the deployment of construction vehicles, transport vehicles and equipment. All roads adjacent to the installed pipelines will be subject to partial or total closure for the duration of construction period and may cause increased travel times for commuters traveling through the Project area.

The impacts of the construction activities on the traffic are **short-term**, with **moderate** significance and **medium** likelihood of occurrence **(3B)**. These impacts will cease once the construction period is completed.

The proposed mitigation measures to minimize the impacts are:

- Keep all traffic to designated roads;
- Limit speed on the route to 20 km/h unless otherwise advised, and adopt careful logistical and route planning to combine trips;
- Position any necessary traffic diversion signs and devices correctly. Signs and devices shall be positioned laterally and clearly displayed in the Arabic and English language. Temporary traffic signals and signs should be employed to warn of hazards and provide directions to motorists, especially on narrow one-lane roads;
- Coordinate with the municipality the organization and scheduling of the construction works including the material delivery schedule during construction, trucks movement and other machinery operations in order to limit the disruption to the neighborhood and traffic flow and to minimize noise and dust. Timetables and eventual traffic diversion schedules at the Project site must be agreed on;
- Follow a specific schedule for transport of to avoid interference with peak traffic hours and minimise disturbance/delay to commuters at rush hours on the roads leading to the Project;
- Immediately upon completion of any part of the works, fill up all holes and trenches, and level all mounds and heaps of earth which have been excavated or made in connection with the works.

An implementation of the above mentioned mitigation measures is likely to reduce the impacts on traffic during the construction phase to Minor **with low likelihood of occurrence** (2A)

5.10.3 Impacts during the Operation Phase

During the operation phase it is likely that malfunction occurs and leakage of sewage water is expected. Maintenance activities are likely to generate traffic disturbance given that the location of the damage pipeline would have to be excavated for it to be fixed.

However, the works will be limited to a small area and over a **short-term** period. The impacts are expected to have **Minor** Significance and **Low likelihood (2A)**.

Environmental Impact Assessment

5.11 IMPACTS ON OCCUPATIONAL AND PUBLIC HEALTH AND SAFETY

5.11.1 Sources of Potential Impact

The potential impacts on occupational hygiene are shown in Table 5-15.

Table 5-15 Potential Impacts on Occupational and Public Health and Safety

Source of Change (Project Activities)	Cumulative Sources of Impact
CONSTRUCTION	
Injuries to the public and workers from:	
- Open trenches, openly stored or moving construction materials, moving construction equipment and redirected traffic; and	
- General and construction and pipes installation activities that will increase the workers and public exposed to noise, dust and occupational hazards which will increase the potential accidents	Other ongoing projects in the villages
OPERATION	
Increased health and safety risks due to traffic related accidents and open trenches	
during pipes repair and spill management	

5.11.2 Impacts during the Construction Phase

Working on a construction project entails several health and safety risk factors that need to be addressed ahead of the influx of the construction workers. Risk Hazards include:

- Tripping;
- Vibration exposure;
- Exposure to dust;
- Exposure to noise;
- Other injuries; and
- Deaths.

With no mitigation measures in place, the impacts on the occupational health and safety from the construction phase are of **short term**, mostly **reversible** nature, **moderate** effect and **medium** likelihood of occurrence **(3B)**.

Mitigation and prevention of safety hazards will be incorporated into the Project implementation program addressing the following items:

- Prepare an HSE procedure in accordance with the applicable standards;
- Prohibit keeping trenches open till the next working day. If this is deemed necessary, install barriers to avoid falls into the trenches;
- Fence off all construction sites to prevent unauthorized access to hazardous areas;

- Communicate identified hazards to crew members during the site specific orientation at the start of the job and train them on medical emergency response;
- Post adequate signs throughout the Project area, in visible locations, indicating type of operation and other information and appropriate medical / emergency action response. The signs should be in Arabic;
- Keep the site clean and tidy at all times;
- Take appropriate measures for the storage, handling, transportation and disposal of all waste material;
- Provide basic training in construction, health and safety, first aid and the environment to the construction team;
- During construction activities, take all the necessary measures to prevent accidents with awareness training, defining clear procedures and mandating the use of personal protection equipment (PPE), including eye protection, dust masks, hard hats, gloves, high visibility jackets, hearing protection equipment, proper clothing, safety boots, safe ladders, etc.;
- Reinstate all disturbed services and facilities in a time that will cause the least disturbance possible to the community;
- Develop guidelines for site safety where any excavation, material dumps, soil dumps or other obstructions that are likely to cause injury to any person should be suitably fenced off and at night protected by red warning lights;
- Develop guidelines for the safe transportation, use, and storage of construction vehicles and equipment;
- Handle, store, use and process branded materials in accordance with manufacturer's instructions and recommendations;
- Properly maintain PPE, including cleaning it when dirty and replacing damaged or wornout equipment. Proper use of PPE should be part of the recurrent training programs for employees and laborers; and
- Ensure that qualified first-aid can be provided at all times. Properly equipped first-aid stations should be easily accessible throughout the work sites.

By adopting the above proposed mitigation measures, impacts on occupational health and safety are predicted to become **Minor** with **Low** likelihood of occurrence (**2A**).

5.11.3 Impacts during the Operation Phase

During operation phase it is likely that the pipeline may be damaged and need maintenance by excavating the paved roads covering the damaged pipeline.

The workers who will be in charge of the maintenance of the network will be exposed to gases, odors, and microbiological hazards as well as potential fall or injury.

Adopting the proposed mitigation measures in Section 5.11.2, will reduce the impacts on occupational health and safety to **minor** with **low** likelihood of occurrence **(2A)**.

5.12 SUMMARY OF ENVIRONMENTAL IMPACTS BEFORE AND AFTER IMPLEMENTATION OF MITIGATION MEASURES

A summary of environmental impacts before and after implementation of mitigation measures are provided in Table 5-16 and Table 5-17.

Table 5-16 Impact Summary table with No Mitigation Measures in Place

				Rece	ptors			
Activity / source of the impact		Sound Quality	Ecology	Soil and Groundwater	Surface Water	Socio-Economy	Traffic	Occupational and Public H&S
Construction Phase					1			
General Construction Activities	2C							
Exhaust and dust emissions	2C							
Site Levelling, Excavation and Soil Compaction Activities	2C	3C	2A	2C		4B	ЗB	
Preparation of access roads in the valleys					3C			
Accidental Spills of Fuel and Oil and Chemicals			2A	3C	3C			
Inadequate storage of wastewater and solid wastes			2A	3C	3C			
Land acquisition for pipelines construction						4B		
Movement of vehicles to transport people and materials pipeline crossing through the different villages of the project							ЗB	
Job creation						6C		
Increased pressure on existing infrastructure						2A		
Injuries to the public and workers								ЗB
Operation Phase								
Traffic								
Site Levelling, Excavation, material transportation, and compaction activities		3A				4A		
Change in soil topography				2C				
Accidental Spills of Fuel and Oil and Chemicals				ЗB	2B			
Leakage from pipelines			3B	ЗB	2B			
Beneficial impact of providing new sewer networks, and rehabilitation of old network parts						6B		
Excavation of paved roads		3A					2A	
Emissions due to Energy and Fuel Consumption	2A							

Environmental Assessment Report				Envirg	ONMENT	al Impac	ct Asse	SSMENT
		Receptors						
Activity / source of the impact	Ambient air quality Sound Quality Ecology Soil and Groundwater Surface Water Sorfo-Economy				Traffic	Occupational and Public H&S		
Increased health and safety risks due to traffic related accidents and open trenches during pipes repair								ЗB
Stop wastewater pollution from connected villages						6B		

CDR

	-							
				Recepte	ors			
Activity / source of the impact	Ambient air quality	Sound Quality	Ecology	Soil And Groundwater	Surface Water	Socio-Economy	Traffic	Occupational and Public H&S
Construction Phase								
General Construction Activities	1C							
Exhaust and dust emissions	1C							
Site Levelling, Excavation, material transportation, and compaction activities	1C	2B	1A	2В			2A	
Preparation of access roads in the valleys					2B			
Accidental Spills of Fuel and Oil and Chemicals			1A	2A	2B			
Inadequate storage of wastewater and solid wastes			1A	2A	2B			
Land acquisition for pipelines construction						ЗB		
Movement of vehicles to transport people and materials pipeline crossing through the different villages of the project							2A	
Injuries to the public and workers								2A
Operation Phase		1		1				
Traffic								
Site Levelling, Excavation and Soil Compaction Activities for maintenance		2A						
Change in soil topography				2B				
Accidental Spills of Fuel and Oil and Chemicals				2B	2A			
Leakage from pipelines			ЗA	2B	2A			
Emissions due to Energy and Fuel Consumption	1A							
Increased health and safety risks due to traffic related accidents and open trenches during pipes repair								2A

Table 5-17 Impact Summary table after Mitigation Measures were Put in Place

ENVIRONMENTAL MANAGEMENT PLAN

6 ENVIRONMENTAL MANAGEMENT PLAN

This chapter presents the proposed Environmental Management Plan (EMP) for the construction of wastewater networks. The EMP will highlight the main impacts and control measures that were identified in the Environmental Impact Assessment section, particularly:

- Mitigation measures to be implemented during the construction and operation phases;
- Waste Stream Management and disposal methods;
- References to control guidelines and standards;
- Responsibilities for the implementation of the plan;
- Verification, monitoring and training requirements; and
- Record keeping and documentation requirements.

The overall objectives of the EMP are 1) to ensure the Project's compliance with Lebanese legislation; 2) to provide a basis to carry out monitoring activities and compliance inspection programs; and 3) to support the Contractor and relevant stakeholders in the implementation of mitigation and monitoring plans. The EMP may be subject to updates and modifications throughout the Project lifetime.

6.1 ENVIRONMENTAL MITIGATION AND MONITORING PLAN

This section comprises a priority list of the most important measures that the project proponent should adopt to ensure a practical, cost-effective and appropriate approach to impact mitigation.

Proposed mitigations for construction and operation impacts are summarized in Table 6-1 and Table 6-2, respectively.

The cost to implement the EMP is roughly estimated at \$100,000

Component	Impact/source	Mitigation Measures	Indicative Cost	Responsibility
Air Quality	Exhaust emissions from vehicular transport and construction equipment operation	 Inspect all equipment and vehicles to be used for the project prior to their deployment to the site as well as at regular intervals during the construction sequence to identify any emerging leakage incidents during construction; Continually use properly designed, maintained and operated equipment/vehicles by the construction contractor, proper engine fuel mixtures, regularly serviced exhaust emission systems and proper engine tuning. These precautionary measures contribute significantly to a reduction in identified air pollutant emissions; Investigate the environmental benefits of employing environmentally friendly equipment by the contractor, such as machinery with higher fuel efficiency or those equipped with air pollution control devices to minimize exhaust emissions; Avoid idling vehicles and equipment engines that are left running unnecessarily; and Maintain and report monthly fuel consumption records to ensure that the vehicles are running properly and leading to excessive gaseous emissions to air. 	No additional cost	 Contractor's mechanical engineer and environmental officer Supervision consultant appointed by CDR Municipality Engineer
	Dust generation from soil disturbance during site excavation and site preparation	 Install sandbags or other erosion control measures to prevent silt runoff to public roadways where applicable; Minimize handling of dusty materials and drop heights for materials transfer to lorries; Ensure site roads are kept regularly damped down, compacted or suitably surfaced to minimize dust emissions from vehicle use; Implement approved water-spraying procedures as needed; Enforce a maximum speed limit of 20 km/h throughout the work sites; 	5000 USD cost of sheets and water for spraying	 Contractor's civil engineer and environmental officer Supervision consultant appointed by CDR Municipality

Table 6-1 Construction Phase Environmental Management Plan

Component	Impact/source	Mitigation Measures	Indicative Cost	Responsibility
		 When possible delay compaction activities until the beginning of the wet season or when more water is available; 		Engineer
		 Maintain stockpiles (if any) at minimum heights and forming long- term stockpiles into the optimal shape to reduce wind erosion; and 		
		Cover all incoming and outgoing trucks from the site.		
		• Use the quietest available equipment where possible;		
		• Equip all internal combustion engine driven equipment with intake and exhaust mufflers that are in good condition and appropriate for the equipment;		
		 Operate and maintain all equipment to be used in accordance with manufacturer's instructions for low noise operation. Engine covers will be used at all times; 		Contractor's HSE officer
		• Switch off engines when not in use;	10,000	Supervision
Noise	Increase in noise level from construction activities	 Site noisy equipment away from noise sensitive areas and position them behind stockpiles or other barriers to provide acoustic screening; 	USD (mufflers)	consultant appointed by CDR
		 Properly plan deliveries to and from the sites to minimize impacts; 	,	Municipality
		• Prior to initiating the works near to noise sensitive receivers, notify residents of the plans, including expected duration;		Engineer
		 Inform staff and workers onsite on the impact of noise and the regulatory requirements; and 		
		 Control the speed of vehicle movement on site and in the surrounding area. 		
Ecology Impac	value using local and native population flora;		1000 USD/month (part time	Contractor's environmental officer
		ecological expert during	 Supervision consultant appointed by 	

Environmental Management Plan

CDR

Component	Impact/source	Mitigation Measures	Indicative Cost	Responsibility
		 All affected areas must be replanted with indigenous species appropriate to the respective sites, by agreement with ecological experts. 	construction phase)	CDR • Municipality Engineer
Soil and groundwater	Temporary or permanent change in topography, soil erosion and collapse from grading, trenching, or excavation	 Dispose of surplus material at designated waste locations; Segregate wastes that can be salvaged and store them temporarily for later use; Direct materials that cannot be reclaimed or re-used is to designated dumping areas; Place clear markers indicating the limits of the construction trenches and stockpiling area of excavated materials to restrict the equipment and personnel movement limiting the physical disturbance to land and soils in adjacent areas; Stabilize the soils in trenches directly after completion of each stage of works where fill should avoid pockets of segregated materials, it should use well-graded materials, and it should be compacted to recognized standards; Avoid executing excavation works under aggressive weather conditions; and Erect erosion control barriers around work site during site preparation and construction. 		 Contractor's civil engineer and foreman Supervision consultant appointed by CDR Municipality Engineer
	Change in soil and groundwater quality from poor waste management, and accidental spills and leaks of fuel and Oil	 Store and handle hazardous wastes in appropriate storage facilities; (tanks/containers) and sites; Prepare procedures for storage and handling of hazardous wastes and raw materials (e.g. batteries, chemicals, fuel) as part of the Contractor's Waste Management Plan; Provide collection trays and absorbent material on site in case of accidental spills; Carry out maintenance, refueling and cleaning of vehicles and equipment at designated sites with adequate leakage prevention (e.g. impermeable surface); 	About 5,000 USD for transportati on of wastes to the designated places	 Contractor's civil engineer and environmental officer Supervision consultant appointed by CDR Municipality

Component	Impact/source	Mitigation Measures	Indicative Cost	Responsibility
		 In case of any contamination, remove contaminated soil and treat it or disposed of it in a manner appropriate to the type of contamination present; 		Engineer
		 Prohibit leaving material stockpiled on-site during the rainy season without being covered; 		
		• Execute concrete batching, if required, in designated place where the wastes are contained and transferred to the proper disposal place;		
		• Clean concrete ready-mix vehicles on site in special prepared place where the concrete wastes are contained and disposed in the approved places;		
		• Provide garbage bins on site for workers to dispose their refuse. Wastes shall be collected regularly and disposed of according to the municipalities' requirements;		
		 Prepare a hydrotest management plan and get it approved prior to start of Hydrotesting; 		
		 Discharge hydrotest water away from the stockpiled excavation or bedding material in a way that will not cause damage to the adjacent locations; 		
		• Contain wastewater generated by workers during the construction period in septic tanks to be pumped and discharged later into the appropriate designated place;		
		• Conduct routine inspection and maintenance of equipment for risk minimization;		
		• Store and handle fuels and lubricants within containment facilities (e.g. bunded areas, leak proof trays, etc.) designed to prevent the release of spilled substances to the soil and groundwater environment, and these facilities should be maintained and kept drained of rainwater;		
		 Ensure the presence of trained employees capable of dealing with small scale spill hazards; and 		
		• Ensure the total diversion of the sewer flow before removing old networks pipelines.		

Mitigation Measures

Environmental Assessment Report

Impact/source

Component

CDR

Environmental Management Plan

Indicative Cost Re

Responsibility

Surface water	Change in surface water and sediments quality from possible leakage of fuel/ oil/ chemicals and inadequate storage and disposal of wastewater, solid waste (domestic waste and construction waste) and hazardous waste that will be generated from the construction activities.	 Prevent run-off from cleared or disturbed areas into rivers, streams or surface water bodies by using sediment control methods, such as, silt fences, sandbags, hay bales, drop down structures, detention basins, diversion banks, gabions, etc. All erosion and sediment control structures are to be regularly inspected and maintained, whereby the sieving shall be removed and disposed at a designated site; Place all spoil from water body crossings in the construction right-of-way at least three (3) meters from the water's edge, or in additional extra work areas. Use sediment barriers to prevent the flow of spoil or heavily silt-laden water into any water body; Prohibit leaving trenches through canals that are dry or contain non-moving water at the time of crossing open for more than 24 -hours; Carry out the pipelines and manholes installation of seasonal streams preferably in the dry season; Notify downstream users of water canals of works 10 days prior to the diversion activities if needed; Complete streambed and bank stabilization before returning flow to the water body channel; and If hydro testing water is to be discharged into water bodies, ensure that the water quality conforms to the applicable guidelines in MoE Decision No. 8/1/2001 (National Standards for Environmental Quality). 	 Contractor's civil engineer and environmental officer Supervision consultant appointed by CDR Municipality Engineer
---------------	---	--	---

Environmental Management Plan

CDR

Component	Impact/source	Mitigation Measures	Indicative Cost	Responsibility
Component	Damage to the Existing Infrastructure and Potential Water Pollution	 Trial pits shall be executed along the network route to locate the existing infrastructure components; Sewer lines shall be installed at least 3 meters horizontally from and 0.3 meters lower than existing water main lines; Where the separation requirements cannot be met due to topography, inadequate right-of-way easements, or conflicts with other provisions of these regulations, lesser separation is permissible if: The water main and the sewer are located as far 		 Contractor's civil engineer and environmental officer Supervision consultant appointed by CDR Municipality Engineer
		 No water main lines should pass through or come into contact with a sewer manhole 		
	Land Acquisition for Pipelines Installation	 Preparation of a resettlement policy framework (RPF) that: Sets up the criteria of eligibility for compensation and for the different categories of losses and affected persons, Describes the methods used for valuing the eligible assets, Describes institutional arrangements, roles of different institutions involved in resettlement planning, implementation and monitoring, and Describes the methodology for consulting with Project Affected Persons (PAP) Preparation of a resettlement action plan (RAP) to be approved by the 	20,000 USD 10,000 USD per RAP	• CDR

Lake Qaraoun Pollution Prevention Project - Expansion of Zahle Sewage Networks

Environmental Assessment Report

Component	Impact/source	Mitigation Measures	Indicative Cost	Responsibility
		CDR and the World Bank.		
Traffic	Increase in traffic due to	• Keep traffic to designated roads, position necessary diversion signs, schedule transport of workers and materials to avoid peak hours		 Contractor's HSE officer Supervision consultant appointed by CDR Municipality Engineer
		 Prepare an HSE procedure in accordance with the applicable standards; 		
	c Nuisance to workers	 Prohibit keeping trenches open till the next working day. If this is deemed necessary, install barriers to avoid falls into the trenches; 		
		 Fence off all construction sites to prevent unauthorized access to hazardous areas; 	3,000 USD/month (HSE officer) 15,000 USD (Training of the construction team)	
Occupational		 Communicate identified hazards to crew members during the site specific orientation at the start of the job and train them on medical emergency response; 		 Contractor's HSE officer Supervision consultant
and Public Health		 Post adequate signs throughout the Project area, in visible locations, indicating type of operation and other information and appropriate medical / emergency action response. The signs should be in Arabic; 		appointed by CDR • Municipality Engineer
		Keep the site clean and tidy at all times;		
		 Take appropriate measures for the storage, handling, transportation and disposal of all waste material; 		
		 Provide basic training in construction, health and safety, first aid and the environment to the construction team; 		

Component	Impact/source	Mitigation Measures	Indicative Cost	Responsibility
		 During construction activities, take all the necessary measures to prevent accidents with awareness training, defining clear procedures and mandating the use of personal protection equipment (PPE), including eye protection, dust masks, hard hats, gloves, high visibility jackets, hearing protection equipment, proper clothing, safety boots, safe ladders, etc.; 		
		• Reinstate all disturbed services and facilities in a time that will cause the least disturbance possible to the community;		
		 Develop guidelines for site safety where any excavation, material dumps, soil dumps or other obstructions that are likely to cause injury to any person should be suitably fenced off and at night protected by red warning lights; 		
		 Develop guidelines for the safe transportation, use, and storage of construction vehicles and equipment; 		
		 Handle, store, use and process branded materials in accordance with manufacturer's instructions and recommendations; 		
		• Properly maintain PPE, including cleaning it when dirty and replacing damaged or worn-out equipment. Proper use of PPE should be part of the recurrent training programs for employees and laborers; and		
		• Ensure that qualified first-aid can be provided at all times. Properly equipped first-aid stations should be easily accessible throughout the work sites.		

Component Impact/source **Mitigation Measures** Indicative Cost Responsibility Prior to initiating the works near to noise sensitive ٠ receivers, notify residents of the plans, including expected duration; Switch off equipment and generators when not in ٠ No Increase in noise level from MOEW/BWE • Noise additional use: and maintenance activities representative cost Equip all internal combustion engine driven ٠ equipment with intake and exhaust mufflers that are in good condition and appropriate for the equipment. Continuous monitoring of visible leaks along the ٠ Impacts on biodiversity from pipelines routes in the valleys; and 2000 USD MOEW/BWE • possible leaks in Ecology pipelines In case of any contamination, stop directly the flow • /month representative installed in the valleys and manage the spill. • Stabilize the soils in trenches directly after completion of each stage of works where fill should avoid pockets of permanent Temporary or change in topography, soil segregated materials, it should use well-graded materials, No Soil and MOEW/BWE erosion and collapse from and it should be compacted to recognized standards; additional groundwater representative grading, trenching, or and cost excavation Avoid executing excavation works under aggressive ٠ weather conditions.

Table 6-2 Operation Phase Environmental Management Plan

Component	Impact/source Mitigation Measures		Indicative Cost	Responsibility
	Change in soil and groundwater quality from poor waste management, accidental spills and leaks of fuel and oil, and potential spills of raw wastewater from pipelines.	 Continuous monitoring of visible leaks along the pipelines routes; In case of any contamination, remove contaminated soil and treat it or disposed of it in a manner appropriate to the type of contamination present; and Prohibit leaving material stockpiled on-site during the rainy season without being covered. 	2000 USD/.month	• MoEW/BWE representative
Surface water	Change in surface water and sediments quality from possible leakage of fuel/ oil/ wastewater.	 Prevent run-off from cleared or disturbed areas into rivers, streams or surface water bodies by using sediment control methods, such as, silt fences, sandbags, hay bales, drop down structures, detention basins, diversion banks, gabions, etc. All erosion and sediment control structures are to be regularly inspected and maintained, whereby the sieving shall be removed and disposed at a designated site. 	1000 USD/month	• MoEW/BWE representative

6.2 IMPLEMENTATION OF THE EMP

6.2.1 Roles and Responsibilities

Roles and responsibilities of the different institutions involved in the construction and operation of the project with respect to the implementation of the EMP are summarized in Table 6-3.

Institution/Body	Roles and Responsibilities
CDR	 Overall responsibility over the EMP Implementation during construction
CDK	 As part of the project bi annual progress report; a section will be dedicated to report on the implementation of the EMP.
	Reviews and approves CEMP prepared by contractor
MoE	 Ultimately approve EMP implementation reports
	Conduct site audits as needed to check implementation of EMP
MoEW/BWE	 Overall responsibility over the EMP Implementation during operation
Litani River Authority	General oversight of implementation of the project
World Bank	Review and approval of EMP implementation reports
Contractor	 Prepare a Construction Environmental Management Plan (CEMP) that details how the contractor shall implement the provisions of the EMP; CEMP
	Provide a field HSE officer to ensure implementation of the CEMP
	 Immediately report to the site HSE Officer in case of accidents, spills or other events which have health, safety or environmental implications (and to MoE and/ or MoPH as applicable) in case of serious accidents, spills or other events).
	 In case of incidents, the contractor should fill an incident records form, including how the incident is planned to be addressed.
Supervision consultant(s)	Review CEMP prepared by Contractor;
	Review and approve Contractor's EMP implementation reports;
	 Supervise the Contractor's implementation of CEMP;
	 Prepare a checklist to be used to supervise Contractor's works;
	 Coordinate with CDR to ensure appropriate reporting of EMP implementation;
	 Identify training needs of concerned parties to ensure EMMP requirements are well-understood and can be implemented.
Municipalities	• Follow up on the EMP implementation during construction phase

Table 6-3	EMP Implementation	Plan
-----------	---------------------------	------

6.2.2 Capacity Building Needs

6.2.2.1 <u>Training Needs during Construction Phase</u>

In order to ensure a proper and effective implementation of the EMP, It is particularly important to undertake a training program for the contractor regarding its preparation and implementation. Training sessions for the contractor should be conducted prior to the commencement of the construction works and shall focus on the following topics:

- Understanding of contents of EMP and general obligations of the contractor;
- Preparation of a Method Statement for the Implementation of the EMP;
- Reporting requirements as part of EMP implementation.

6.2.2.2 <u>Training Needs during Operation Phase</u>

It is recommended to train the BWE on the following:

- Contents of EMP during operation phase;
- Preparation of an Operation Environmental Management Plan for the project; and
- Reporting requirements.

The total cost estimate for training during construction and operation phase is estimated at US\$15,000

6.2.3 Environmental Monitoring Plan

Compliance monitoring should be conducted to ensure the environmental soundness of the project. It shall be the responsibility of the designated site HSE Officer during the Construction phase and the administration of the Project (MoEW/BWE) during the operation phase. The proposed monitoring plan for the project is summarized in Table 6-4.

Environmental Management Plan

CDR

ltem	Monitoring Purpose	Monitoring Parameters	Existing conditions	Location	Monitoring Frequency	Indicative Monitoring Costs	Responsibility
Construction F	Phase						
Air quality	Visual identification and elimination of sources of nuisance and pollution (water spraying, working hours, idle equipment, etc.)	Dust Exhaust from vehicles and equipment Traffic Working hours	Cumulative sources shall be identified during the construction period	Construction site	Daily	N.A.	- Contractor's HSE officer
Noise level	Compliance with national ambient noise levels	Leq, Lmax, Lmin, L90 dB(A)	Ambient noise levels are exceeding the national standards	Sensitive receptors	 Three times daily during grading and excavation; Once daily during concrete pouring, walls construction and exterior wall finishing 	Cost of noise meter (USD5,700)	- Contractor's HSE officer
Solid Waste & Wastewater	Ensure proper cleaning, storage and disposal of waste & wastewater	 Waste types Waste generation rates (kg or tons/day) Waste reused Waste transported for offsite reuse/recycle Waste disposed of Wastewater collection tanks Wastewater disposal 	Solid wastes are being disposed in Zahle landfill Wastewater is being discharged into the Berdawni and Litani Rivers	Construction site	Daily	N.A.	- Contractor's HSE officer

Table 6-4 Environmental Monitoring Plan during Construction and Operation

Environmental Management Plan

ltem	Monitoring Purpose	Monitoring Parameters	Existing conditions	Location	Monitoring Frequency	Indicative Monitoring Costs	Responsibility
Soil and ground water	Identify possible soil and groundwater pollution sources	 Visual inspection of the excavation activities Visual inspection to identify soil stains and location of spills, if any Inspection of soil erosion from the site Tally of residents' complaints Tally of municipalities complaints 	Public groundwater wells in the study area are being used to supply potable water for the villages in the Project area	Network route	Daily Monthly	N.A	- Contractor's HSE officer
Surface water	Monitoring of changes in surface water and sediments characteristics during the construction activities near Berdawni and Litani Rivers	Surface water and sediments characteristics (physico- chemical parameters, including turbidity, COD, BOD5, TPH, TDS and heavy metals)	Berdawni and Litani rivers polluted by domestic and industrial wastewater discharges	Berdawni and Litani Rivers sections close to the construction sites	Prior to construction and every 3 months	400 USD per sample	- Contractor's HSE officer
Traffic	Detect traffic disturbances	Speed limit and road safety signs on site roads Compliance with safety standards and the proper positioning of any necessary traffic diversion sign, especially near schools Number of complaints from the municipalities Number of complaints from the residents/schools/commercial premises	Roads in general are accommodati ng the existing traffic	Construction sites on public roads	Daily	N.A.	- Contractor's HSE officer

CDR

CDR

Item	Monitoring Purpose	Monitoring Parameters	Existing conditions	Location	Monitoring Frequency	Indicative Monitoring Costs	Responsibility
Health, safety, environment and Hygiene	Identify and eliminate sources of hazards	Proper PPE use Number /cause of accidents		Construction site	Continuous	N.A.	Contractor's HSE officer
Operation Pha							
Surface water	Monitoring of changes in surface water characteristics following leakage of pipes near the rivers	 Surface water and sediments characteristics (physico-chemical parameters, including turbidity, COD, BOD₅, TDS and heavy metals); and River flow 	Berdawni and Litani rivers polluted by domestic and industrial wastewater discharges	Berdawni river downstream the discharge location of the overflow pipeline	Following diversion/leakage of raw wastewater to Berdawni River and Litani.	400 USD per water sample	MoEW/BWE
	Monitor the effluent wastewater quality from Zahle WWTP for compliance with the relevant standards	Wastewater characteristics as per the Lebanese decision 8/1 2001 for the discharge of wastewater into surface water bodies	Litani river polluted by domestic and industrial wastewater discharges	Litani downstream of treated wastewater discharge location	Monthly	700 USD per wastewater sample	MoEW/BWE
Soil	Monitor the sludge quality before disposal	Sludge TCLP test (toxicity characteristic leveling procedure) and the Point Filter test	Existing soil in the area may be polluted by solid wastes discharge practices and agricultural activities	Sludge disposal locations	Monthly	1000 USD per sample	MoEW/BWE

Environmental Management Plan

ltem	Monitoring Purpose	Monitoring Parameters	Existing conditions	Location	Monitoring Frequency	Indicative Monitoring Costs	Responsibility
Public safety	Identify and eliminate sources of hazard	Number /cause of accidents		Community susceptible to be affected from maintenance activities	When needed	Maintenan ce cost	MoEW/BWE

CDR

Environmental and Social Management Procedures

7 CONSULTATION ON THE EMP/IEE

The WB requires also that stakeholder consultations be carried out during planning, implementation and operation phases of the project.

A consultation meeting was held on September 13, 2014 in Chtaura to discuss the findings of the EMP/IEE. Consultation was conducted in accordance with the following international guidance documents:

- IFC Performance Standard 1- Assessment and Management of Environmental and Social Risks and Impacts , 2012;
- IFC, "Stakeholder Engagement: A Good Practice Handbook for Companies Doing Business in Emerging Markets"; 2007; and
- IFC, "Good Practice Note: Addressing the Social Dimensions of Private Sector Projects", 2003.

A photographic documentation of the meeting is provided in Figure 7-1.



Arrival and registration of the participants



Introductory/welcoming speech

Environmental and Social Management Procedures



Presentation



Overview of participants



Figure 7-1 Photos from the Public Consultation Meeting

Environmental and Social Management Procedures

The workshop attendees represented the following main affiliations (the list of workshop participants is available in Appendix C):

- Ministry of Environment
- Council of Development and
 Reconstruction
- Municipalities (Alkhyara, Ferzol, Kaa El Reem, Bar Elias, and Aanjar)
- Union of Municipalities(Zahle, Plain)
- Bekaa Water Establishment
- Zahle and Bekaa Chamber of Commerce
 and Industry

- Ministry of Public Health
- Ministry of Interior and
 Municipalities
- Caritas Lebanon
- Salam Organization
- Université Saint-Joseph
- Lebanese University

Table 7-1 summarizes the proceedings of the meeting.

20

CDR

Name	Party	Comment/Question	Answer	Integration of Comments in the Study
Kassem Mathloom	Alkhyara Municipality and Union of Municipalities of the Plain	Some of the presented impacts on groundwater are negative whereas wastewater projects are known to have positive impacts	The overall project impact on groundwater is positive, however, the impacts mentioned in the presentation were related to construction activities and potential leakage of wastewater during operation	
Lawyer Toufik Al Hindi	Zahle and Bekaa Chamber of Commerce and Industry	Now, water networks are being implemented and installed on public roads and in the next phase wastewater networks will be implemented and excavations will be executed again on public roads. There should be a coordination mechanism to avoid re-excavating the roads	Projects are implemented based on the financing availability which makes the coordination difficult	
Lawyer Nathrat Andokian	Anjar Municipality	• The study doesn't mention the mechanism for coordination with municipalities.	• The main aim of this workshop is to coordinate with municipalities, unions, and organizations, to take their comments and opinions and include them in the study.	The report describes the role of municipalities in implementing the environmental and social management and monitoring plan especially during the construction phase of the project (Section Error! Reference source not found.).
Ibrahim Nasrallah	Union of Municipalities of Zahle Caza	There is an area in Ferzol that cannot be connected to Ferzol WWTP due to topographical reasons and could be connected to Zahle WWTP.	ected to Ferzol WWTP due to topographical The deisan consultant will visit the area and	
Melhem Fayez Ghoson	Ferzol Municipality	There is an area in Ferzol that is not connected to Ferzol WWTP, and needs to be connected to Zahle WWTP	Zahle network	included in the EMP
Osama Ibrahim	Al Salam Organization	• Salam Organization has had a lot of activities last year and now through 18 environmental committee of the civil society distributed in	The support of the local NGOs is needed during the implementation of the project and the workshop aim is to involve these	

Table 7-1 Concerns Raised during the Public Consultation Meeting

ENVIRONMENTAL AND SOCIAL MANAGEMENT FRAMEWORK

ENVIRONMENTAL AND SOCIAL MANAGEMENT PROCEDURES

Name	Party	Comment/Question	Answer	Integration of Comments in the Study
		the villages (USAID Fund) it is working on environmental files. Therefore the organization would like to be part in this project in promoting awareness	NGOs; however, the legal mechanism that describes the engagement methods during the execution of the project is not available at this stage.	

The general comments received through the distributed evaluation forms are:

- Industrial wastewater and industrial solid wastes must be considered as the main sources of pollution of the Qaraoun Lake and the Litani River. Short and long-term solutions must be suggested to solve this issue.
- Sewer networks must be installed as far as possible from potable water networks.
- The role of the institutions and the organizations of the civil society must be activated in order to raise people's awareness regarding the environment. The Association "Al Salam" created environmental committees that work to reduce pollution and raise awareness in the 18 towns surrounding the Litani River.

References

8 REFERENCES

Dubertret, L. (1951). Carte géologique détaillée au 1/50,000 du Liban, feuille de Zahle. Délégation générale de France au Levant

Dubertret, L. 1945. Carte Geologique Du Liban 1/250000.

- Earth Link and Advanced Resources Development S.A.R.L. (ELARD). (2011). Business Plan for combatting pollution of the Qaraoun Lake
- Khair, K., Karakaisis, G. F. and Papadimitriou, E.E. (2000). Seismic Zonation of the Dead Sea Transform Fault area. *Annales Geophysicae*, **43**(1): 61-79.

Leb-anese National Council for Scientific Research and Lebanese Ministry of Agriculture-LNCSR-LMoA. (2002). Land Cover/Use Map of Lebanon at a Scale of 1:20.000

MOEW/UNDP/CEDRO. (2011). The National Wind Atlas of Lebanon.

Plassard, J. (1972). Carte pluviométrique du Liban à l'échelle de 1/200 000. République Libanaise. Ministère des travaux publics. Direction Générale de l'Aviation Civile.

United States Geological Survey (USGS): http://earthquake.usgs.gov

World Bank. (2011). Republic of Lebanon Country Environmental Analysis**Error! Hyperlink** reference not valid.

9 APPENDICES

Ricardo KHOURY, M.E.	Project Director Senior Environmental Engineer	
Mahmoud Taleb, B.Sc.	Project Manager Environmental Consultant	
Marc Beirouthy, PhD.	Biodiversity Specialist	
Rachad GHANEM, M.Sc.	Senior Geologist / Hydrogeologist	
Shafic GHRAIZI, B.Sc.	Geologist, GIS Specialist	
Tarek Mashtoub	Geologist, Field Surveyor	
Nayla Abu Habib, B.Sc.	Environmental Specialist	
Anthony Harb. B.Sc.	Environmental Specialist	
Farid KARAM, PhD	Senior Water Resources Expert	

APPENDIX B: NATIONAL AND INTERNATIONAL STANDARDS RELEVANT TO THE PROJECT

CONTENTS:

Appendix B1: National Environmental Standards Relevant To The Project

Ambient Air Quality and Stack Emissions

Wastewater Discharges

Appendix B2: International Environmental Standards

APPENDIX B1: RELEVANT NATIONAL ENVIRONMENTAL STANDARDS

Ambient Air Quality and Stack Emissions

The maximum allowable limits of atmospheric ambient air pollutants (Decision 52/1) are shown in Table B 1.

Pollutant	Maximum Allowable Concentration (in $\mu g/m^3$)	Averaging Period
	350	1 hour
Sulfur Dioxide (SO ₂)	120	24 hours
	80	1 year
	200	1 hour
Nitrogen Dioxide (NO ₂)	150	24 hours
	100	1 year
Ozone (O3)	150	1 hour
	100	8 hours
Carloon Manavida (CO)	30,000	1 hour
Carbon Monoxide (CO)	10,000	8 hours
Total Suspended Particulate (TSP)	120	24 hours
Particulate Matter (PM-10)	80	24 hours
Lead	1.0	1 year
Benzene	5 ppb	1 year

Table B 1 Maximum Allowable Limits for Ambient Air Pollutants (MoE Decision 52/1)

In addition to the above-mentioned, Decision 8/1 gives specific regulations for stack emissions.. The Environmental Limit Values (ELV) for power generators operated with fuel having a thermal capacity greater than 0.5 MW are presented in Table B 2.

Table B 2 Maximum Limits for Power Generation Emissions (MoE Decision 8/1)			
Parameter	ELV for New Facilities	ELV for Existing Facilities	Remark
O ₂ correction	5%	5%	
	20	20	Using soot filter
Dust (mg/m³)	150	150	Diesel fuel
	250	250	Other fuel
CO (mg/m³)	800	1,500	

D. O. M. suring und Lingthe for De war Concration Englacions (MoE Decision 0/1)

CDR

Appendix B

Environmental Ass	essment Report	
-------------------	----------------	--

Parameter	ELV for New Facilities	ELV for Existing Facilities	Remark
NO _x (calculated to NO ₂) (mg/m ³) <3MW/ > 3MW thermal capacity	4,000 / 2,000	6,000	
SO _x (calculated to SO ₂) (mg/m ³)	-	-	
If diesel fuel (European standard)	To be determined in later stages	To be determined in later stages	
If other type of fuel			

According to the Decision 8/1, a minimum stack height has to be kept for the release of exhaust gases in order to ensure the dispersion of pollutants. This method can be used instead of applying the ELVs for generators. This means that an operator of a plant can choose whether he meets the ELVs on one hand or installs a capacity correlated stack height on the other hand to fulfill the demands related to the necessary dilution of the emissions.

The formula required is:

H= h + 0.2√kVA	

Where

H = Total stack height in meters

h = Height of neighboring building in meters

kVA = Total generator capacity of the set in kVA = kW, i.e. the total capacity which is determined by the maximum fuel (energy) input

<u>Noise</u>

The National Maximum allowable noise level and the permissible occupational Noise Exposure standards according to Decision 52/1 are presented in Table B 3 and Table B 4, respectively.

	Limit for Noise Level dB(A)		
Region Type	Day Time (7 a.m 6 p.m.)	Evening Time (6 p.m 10 p.m.)	Night Time (10 p.m 7a.m.)
Residential areas with some construction sites or commercial activities or located near a road	50-60	45-55	40-50
Urban residential areas	45-55	40-50	35-45

Table B 3 Permissible Ambient Noise Levels in Selected Regions

Lake Qaraoun Pollution Prevention Project - Expai	CDR
Environmental Assessment Report	APPENDIX B
Industrial areas	50-60
Rural residential areas	25 – 35

Table B 4 National Occupational Noise Exposure Standards in Work Areas

Duration per Day (hrs)	Sound Level dB(A)
8	90
4	95
2	100
1	105
1/2	110
1/4	115

Wastewater Discharges

New standards for discharge into receiving water bodies are presented in Decision no. 8/1, to update similar standards set by Decision 52/1 (Table B 5).

Table B 5 Maximum Limits for Wastewater Discharge into Receiving Water Bodies (Decision 8/1)

Maximum Allowable Limits For Receiving Water Bodies			Water Bodies
Substance	Sewerage System	Surface Water	Sea
Color	none	none	none
рН	6-9	6-9	6-9
Temperature	35°C	30 °C	35°C
BOD (5 day, 20°C)	125 mg/l	25 mg/l	25 mg/l
COD (dichromate)	500 mg/l	125 mg/l	125 mg/l
Total Phosphorus	10 mg/l	10 mg/l	10 mg/l
Total Nitrogen ⁶	60 mg/l	30 mg/l	30 mg/l
Suspended solids	600 mg/l	60 mg/l	60 mg/l
AOX	5	5	5
Detergents	-	3 mg/l	3 mg/l
Coliform Bacteria 370 C in 100 ml ⁷	-	2,000	2,000
Salmonellae	Absence	Absence	Absence
Hydrocarbons	20 mg/l	20 mg/l	20 mg/l
Phenol Index	5 mg/l	0.3 mg/l	0.3 mg/l
Oil and grease	50 mg/l	30 mg/l	30 mg/l
Total Organic Carbon (TOC)	750 mg/l	75 mg/l	75 mg/l
Ammonia (NH4+)	-	10 mg/l	10 mg/l
Silver (Ag)	0.1 mg/l	0.1mg/l	0.1 mg/l
Aluminum (Al)	10 mg/l	10 mg/l	10 mg/l
Arsenic (As)	0.1 mg/l	0.1 mg/l	0.1 mg/l
Barium (Ba)	2 mg/l	2 mg/l	2 mg/l
Cadmium (Cd)	0.2 mg/l	0.2 mg/l	0.2 mg/l
Cobalt (Co)	1 mg/l	0.5 mg/l	0.5 mg/l
Chromium total (Cr)	2 mg/l	2 mg/l	2 mg/l
Hexavalent Chromium (Cr VI+)	0.2 mg/l	0.2 mg/l	0.2 mg/l

⁶ Sum of Kjeldahl-N(organic N + NH3),NO3-N, NO2-N

⁷ For discharges in close distance to bathing water, a stricter environmental limit value could be necessary

LAKE QARAOUN POLLUTION PREVENTION PROJECT - EXPANSION OF ZAHLE SEWAGE NETWORKS

Environmental Assessment Report

Appendix B

CDR

	Maximum Allowable Limits For Receiving Water Bodies		
Substance	Sewerage System	Surface Water	Sea
Copper total (Cu)	1 mg/l	0.5 mg/l	1.5 mg/l
Iron total (Fe)	5 mg/l	5 mg/l	5 mg/l
Mercury total (Hg)	0.05 mg/l	0.05 mg/l	0.05 mg/l
Manganese (Mn)	1 mg/l	1 mg/l	1 mg/l
Nickel total (Ni)	2 mg/l	0.5 mg/l	0.5 mg/l
Lead total (Pb)	1 mg/l	0.5 mg/l	0.5 mg/l
Antimony (Sb)	0.3mg/l	0.3mg/l	0.3mg/l
Tin total (Sn)	2 mg/l	2 mg/l	2 mg/l
Zinc total (Zn)	10 mg/l	5 mg/l	5 mg/l
Active (Cl ₂)	-	1 mg/l	1 mg/l
Cyanides (CN [.])	1 mg/l	0.1mg/l	0.1mg/l
Fluorides (F)	15 mg/l	25 mg/l	25 mg/l
Nitrate (NO3 ⁻)	-	90 mg/l	90 mg/l
Phosphate (PO43-)	-	5 mg/l	5 mg/l
Sulphate (SO4 ²⁻)	1,000 mg/l	1,000 mg/l	1,000 mg/l
Sulphide (S ²⁻)	1 mg/l	1 mg/l	1 mg/l

APPENDIX B2: INTERNATIONAL ENVIRONMENTAL STANDARDS RELEVANT TO THE PROJECT

The IFC General EHS Guidelines (2007)⁸ state that in the absence of applicable national ambient air quality standards, internationally recognized standards should be applied. EU ambient air quality standards⁹ are cited in the IFC General EHS Guidance as recognized international standards (Table B 6).

Parameter	Averaging Period	EU Ambient Air Quality Standard ⁽³⁾ (µg/m³)	Permitted Number of Exceedances per Year
$\sum_{i=1}^{n} \sum_{j=1}^{n} \sum_{i=1}^{n} \sum_{j=1}^{n} \sum_{i$	1 hour	350	24
Sulphur dioxide (SO ₂)	24 hours	125	3
Carbon monoxide (CO)	8 hours	10,000	N/A
	1 hour	200	18
Nitrogen dioxide (NO2)	Annual	40	N/A
Ozone (O3)	8 hours	120	25
	24 hours	50	35
PM_{10}^{1}	Annual	40	N/A
PM _{2.5} ²	Annual	25	N/A

Table B 6 EU Ambient Air Quality Standards

Notes:

1: PM₁₀ denotes particulate matter of less than 10 microns in diameter

2: PM_{2.5} denotes particulate matter of less than 2.5 microns in diameter

3: EU air quality requirements from Directive 2008/50/EC of the European Parliament and of the Council of 21 May 2008 on ambient air quality and cleaner air for Europe

The maximum permissible ambient noise levels in the different environmental settings set by the IFC guidelines are presented in Table B 7. The guidelines also state that noise impacts should not result in a maximum increase in background levels of 3 dB at the nearest receptor location off-site (IFC/WB, 2007).

Receptor	One Hour LAeq In dB(A)			
		Day (07:00-22:00)	Night (22:00-07:00)	
Residential, institutional, educational	55		45	
Industrial, commercial	70		70	

Table B 7 Noise Levels Guidelines (IFC/WB, 2007)

⁸ International Finance Corporation, (2007), Environmental, Health and Safety Guidelines. General EHS Guidelines, Washington, 2007,pp4.

⁹ EU air quality requirements from Directive 2008/50/EC of the European Parliament and of the Council of 21 May 2008 on ambient air quality and cleaner air for Europe

CDR

APPENDIX C

APPENDIX C: PARTICIPANTS LIST

Name	Position	Organization-Occupation	Phone Number	Email
Elie Noureyyi	Notary Public / University Instructor	Saint-Joseph University	03-748086	_
Khaled Abou Chahine	Representative of the director general of Municipalities	Ministry of Interior and Municipalities	70-929492	_
Kassem Mathlom	Head of Alkhyara Municipality and Representative of Union of Municipalities of the Plain	Alkhyara Municipality and Union of Municipalities of the Plain	03-670412	<u>k_mazloum@ostarholdings.com</u>
Manal Msallem	Project Manager / Consultant	Ministry of Environment/UNDP	01-981854	_
Issam Akiki	Baladi Program Employee	Caritas Lebanon	01-901733	_
Hajar Samaha	Public Health Officer	MoPH "Representing Head of Bekaa Health Department"	70-164137	hajarsamaha@hotmail.com
Ibrahim Nasralla	Head of Union of Municipalities pf Zahle Caza	Zahle Union of Municipalities	03-774908	ittihadzahle@gmail.com
Ghassan Jarrah	Member of BWE Administration Board/Lawyer	Bekaa Water Establishment	03-607878	_
Charbel Abi Abdallah	Project Engineer	Rafik El Khoury and Partners	71-498805	Charbel.abiabdallah@rafikelkhoury.com
May Assaad	Baladi Program Manager	Caritas Lebanon	03-703670	may.assaad@caritas-baladi.com
Osama Ibrahim	Manager of Bekaa Branch of Al Salam Organization	Salam Organization	03-284478	osama221077@hotmail.com
Sanaa Hamzo	MoPH-IRD	МоРН	70-525727	<u>sanaahamzo@hotmail.com</u>

Lake Qaraoun Pollution Prevention Project - Expansion of Zahle Sewage Networks

Environmental Assessment Report

CDR Appendix C

Name	Position	Organization-Occupation	Phone Number	Email
Melhem Fayez Ghassan	Head Of Municipality	Ferzoul Municipality	08-950129 03-802555	_
Mazen Makki	Head of Environment Department	Rafik El Khoury and Partners	03-370426	mazen.makki@rafikelkhoury.com
Dr.Ghassan Zalaket	Head of Bekaa Health Authority	Bekaa Health Authority-MoPH	03-802020	ghazzanzalaket@hotmail.com
Dani Alforn	Head of Municipality Representative	Kaa Al Reem Municipality	70-945956	dany@mimosa.com.lb
Assem Fidawi	Project Manager	CDR	01-981375	assemf@cdr.gov.lb
Maroun Daher	Project Manager	CDR	01-981375	mdaher@cdr.gov.lb
Roukouz Asmar	Consultant Engineer	Rafik El Khoury and Partners	03-860125	<u>roukosasmar@yahoo.com</u>
Toufik Rashid Alhindi	Legal Advisor	Zahle and Bekaa Chamber	03-354482	toufic@cciaz.org.lb
Saad Aldin Maita	Head of Municipality	Bar Elias Municipality	03-376280	_
Lawyer Nathrat Andokian	Lawyer	Anjar Municipality	03-182949	_
Dr.Ilham Saliba	Assistant Professor	Lebanese University	08-930253	_

CDR

Appendix C

مشروع وقاية بحيرة القرعون من التلوث

Lake Qaraoun Pollution Prevention Project

Email بريد إلكتروني	Phone Number رقم الهاتف	Organization- Occupation المؤسسة- المهنة	Position الصفة	Name الإسم
	-× 122	الجا بقالي وحد	Vis Cit	المحسين
	v facacac	مرزرة الراحلية رالبد	ينل بري من البديت يوزرة الرافلية	جالانع - جن
Km226um20572rholdings.	+Y-7V.510	of it is it a sure of	is ant	Kelke The
	21-981854	منزرة السبكا - سماع المزم الاسترى الرحادي	هدیر مشتردی- مستمار	pe dis
	01/901733	مرياس برنابي بتري	<u>ع</u> ود این	Steeples
hajarsamaka@ hot al	70/164137.	2121 23 20 2 1 2 1 2 2 2 2 2 2 2 2 2 2 2 2 2 2	Public Health Officer	هاجرحامة
ittehod zahle 8 meil	1×/129.1	C =10,3 6 = 0 / 1/2 2/51	معادر مله معادر مله	-2N12'EP:-1
	031607878	Eleviana des	من مناه مرد من مناه مرد من مناه	21,2000
charled abiabdalleh @ rafike1khowyes	71-498205	Rafik Elkhorny & Partners	Project Engineer	ستردن (بي كبال



1

CDR Appendix C

مشروع وقاية بحيرة القرعون من التلوث

Lake Qaraoun Pollution Prevention Project

Email بريد إلكتروني	Phone Number رقم الهاتف	Organization- Occupation المؤسسة- المهنة	Position الصفة	Name الاسم
any ears und écuites - bolade org	03/703670	تارشلى لنبان	the the	in ter
oscina 221077@ hat mail.com	03-284478	21 - inel.	عدير بركزا ليقاي	21/01/1
Sanasharuzo a hormail.com	20/525727	وزارة المحقة	TUPH IRD.	s's sli
	08/950129 03/802555		الفي بديد	مالم فاز دف ن
mazen.mattai rafikathoury.	03-370426	Rafik el Khoury & Partners	Head of Environ Department	meMazen Makki
ghas an Eulapett	03/802020	asd " 6,127	selfasesi,	د. عان زاره
dangerminera.com.16-	70/945956.	بلدية قار الرم	مثل رثب باریه قار اربع	لرأمي الغرت
assend Cochronils	01-181375	1841.EN 200	[2 120	ello ello
matahet Ocdr. gr	6-1-981 ?? 5	1 5 4	5 4	Sp Corb



10

CDR Appendix C

مشروع وقاية بحيرة القرعون من التلوث

Lake Qaraoun Pollution Prevention Project

Email بريد إلكتروني	Phone Number رقم الهاتف	Organization- Occupation المؤسسة- المهنة	Position الصفة	Name الاسم
for Kosesmana Jahoo. com	03/860125	Rafik el Konny R PARTNER	SIL'El Ving	/ YI "Sar
toufid cciar, ory L	08/354482	جرفه المحالة والعاكي	6,6,000	Sind hill and 5
	そ/やいってい.		بلاية بالا	Line instre
	03/182949	to be	the Joint	المامى تظرى المتكليك
	08/930253	The LAViae CSI	15051	د. الهمام طلب
			-1	



11